

Central Coast Council

Ordinary Council Meeting

Attachments Provided Under Separate Cover

Monday 27 April 2020

Central Coast Council

Attachments Provided Under Separate Cover to the

Ordinary Council Meeting

to be held remotely - online on Monday 27 April 2020, commencing at 6:30pm

INDEX

Planning Reports

3.1 DA/803/2019 - 48 McLachlan Avenue, Long		48 McLachlan Avenue, Long Jetty - Boarding House	
	Attachment 1:	State Environmental Planning Policy (Affordable Rental Housir 2009 - Compliance Table	U .
	Attachment 2:	Wyong Development Control Plan 2013, Chapter 2.3 Dual Occupancy Compliance Table	13
	Attachment 3:	Architectural plans	17
	Attachment 4:	Conditions of Development Consent	28
3.3	Planning Propo Bay	osal Application - RZ/3/2019 - 45 Mulloway Road Chain Vall	ey
	Attachment 1:	Proposal Summary	39
	Attachment 2:	Strategic Assessment RZ32019	40
3.4	Greater Lake M	unmorah Structure Plan - Results of public consultation	
	Attachment 1:	Summary of Submissions	67
	Attachment 2:	Draft Greater Lake Munmorah Structure Plan	138
3.5		Report - Proposed Residential and Conservation Zoning fo Highway Lake Munmorah	r
	Attachment 2:	Planning Proposal Summary	287
	Attachment 3:	Strategic Assessment Table D13864631	288
3.6	Supplementary Valley	Report - Amended Planning Proposal Request - Glenworth	
	Attachment 2:	Planning Proposal Summary	311
	Attachment 3:	Former Gosford City Council Resolution to Prepare Planning Proposal (17 December 2013)	314
	Attachment 4:	Former Gosford City Council Resolution to Prepare Planning Proposal (10 June 2014)	317
	Attachment 5:	Former GCC CEO Approval under Delegated Authority - 27 June 2014 (Glenworth Valley)	
	Attachment 6:	Strategic Assessment	319

3.7	Planning Proposal - Doyalson Wyee RSL Club - Pacific Hwy, Doyalson		
	Attachment 1:	Proposal Summary Doyalson Wyee RSL Club	339
	Attachment 2:	Strategic Assessment Doyalson Wyee RSL Club	340
Genera	l Reports		
4.3		of Independent Audit Risk and Improvement Committee provision of the 2019 ARIC Annual Report	
	Attachment 1:	ARIC Annual Report 2019	376
4.5	Borrowings 202	20	
	Attachment 1:	Debt Management Policy - STRATEGIC	393
4.6	Investment Rep	ort for February and March 2020	
	Attachment 1:	Summary of Investments by Type at 29 February 2020	399
	Attachment 2:	Investment Report for February 2020 - Graph 1, 2 & 3	400
	Attachment 3:	Summary of Investments by Type at 31 March 2020	403
	Attachment 4:	Summary of Proposed Restrictions at 31 March 2020	404
	Attachment 5:	Investment Report for March 2020 - Graph 1, 2 & 3	405
4.7	Dredging on th	e Central Coast	
	Attachment 1:	Dredging Report	408
	Attachment 2:	Historical Aerial Photos Brisbane Water and Tuggerah Lakes Entrance Channel at The Entrance	420
	Attachment 3:	Adam Crouch MP Letter re Closure Iconic Entrance Boatshed	435
	Attachment 4:	The Entrance Channel Dredging Operations Feasibility Review GHD Final (Aug 2019)	

Information Reports

5.1	Update on Notice of Motion - Protection of Porters Creek Wetland		
	Attachment 1:	Map 1 CA boundary as per resolution4	84

Attachment 2:	Map 2 Airport OLS Resolution 2015/19	.485
Attachment 3:	Approved Pre Development Minutes	.486

State Environmental Planning Policy (Affordable Rental Housing) 2009 – Compliance Assessment against Division 3 – Boarding Houses

Clause 27 Development to which this division applies

Clause 27 of SEPP states:

(1) This Division applies to development, on land to which this Division applies, for the purposes of boarding houses.

(2) Despite subclause (1), clauses 29, 30 and 30A do not apply to development on land within Zone R2 Low Density Residential or within a land use zone that is equivalent to that zone in the Sydney region unless the land is within an accessible area.

(3) Despite subclause (1), clauses 29, 30 and 30A do not apply to development on land within Zone R2 Low Density Residential or within a land use zone that is equivalent to that zone that is not in the Sydney region unless all or part of the development is within 400 metres walking distance of land within Zone B2 Local Centre or Zone B4 Mixed Use or within a land use zone that is equivalent to any of those zones.

Comment:

The former Wyong Local Government Area is located in the Sydney Region (as defined by the SEPP ARH). Subclause 2 applies in this instance.

The definition of 'accessible area' under the SEPP ARH is as follows:

accessible area means land that is within:

(a) 800 metres walking distance of a public entrance to a railway station or a wharf from which a Sydney Ferries ferry service operates, or

(b) 400 metres walking distance of a public entrance to a light rail station or, in the case of a light rail station with no entrance, 400 metres walking distance of a platform of the light rail station, or

(c) 400 metres walking distance of a bus stop used by a regular bus service (within the meaning of the Passenger Transport Act 1990) that has at least one bus per hour servicing the bus stop between 06.00 and 21.00 each day from Monday to Friday (both days inclusive) and between 08.00 and 18.00 on each Saturday and Sunday.

Comment:

The subject site is located within 100 metres walking distance to two bus tops on Lindsay Avenue as shown in figure 1 below. The bus stops are serviced by regular bus services (Red Bus Routes 15, 24 and 25) which operate between The Entrance and Wyong town centres.

The Statement of Environmental Effects dated November 2019 submitted with the application has demonstrated that at least one bus per hour services the bus stops providing bus services in each direction between The Entrance and Wyong.

It is considered that the subject site is located in a compliant accessible area as required under Clause 27(2) of the SEPP ARH.



Figure 1 – Existing bus stops on Lindsay Avenue

Clause 29 Standards that cannot be used to refuse consent

Clause 29 of SEPP ARH contains development standards that cannot be used to refuse development consent. These development standards apply to the development as the subject site is located within an accessible area.

Development Standard	Proposal	Compliance
(1) A consent authority must not refuse consent to development to which this Division applies on the grounds of density or scale if the density and scale of the buildings when expressed as a floor space ratio are not more than:	The site is subject to a mapped floor space ratio (FSR) standard under WLEP 2013 of 0.5:1. The proposed FSR is 0.5:1 and complies with subclause 1(a).	Yes
(a) the existing maximum floor space ratio (FSR) for any form of residential		

The proposal has been assessed against the merits of these standards as follows:

		Compliance Table
Development Standard	Proposal	Compliance
accommodation permitted on the land, or		
(b) if the development is on land within a zone in which no residential accommodation is permitted - the existing maximum floor space ratio for any form of development permitted on the land, or		
(c) if the development is on land within a zone in which residential flat buildings are permitted and the land does not contain a heritage item that is identified in an environmental planning instrument or an interim heritage order or on the State Heritage Register—the existing maximum floor space ratio for any form of residential accommodation permitted on the land, plus:		
(i) 0.5:1, if the existing maximum floor space ratio is 2.5:1 or less, or		
(ii) 20% of the existing maximum floor space ratio, if the existing maximum floor space ratio is greater than 2.5:1.		
(2)(a) building height if the building height of all proposed buildings is not more than the maximum building height permitted	The site is mapped as being subject to a maximum building height under WLEP 2013 of 9.5m.	Yes

Compliance Table		
Development Standard	Proposal	Compliance
under another environmental planning instrument for any building on the land.	The proposed building height is 7.9m.	
(b) landscaped area if the landscape treatment of the front setback area is compatible with the streetscape in which the building is located,	The proposed landscape treatment for the development is compatible with the surrounding streetscape.	Yes
(c) solar access where the development provides for one or more communal living rooms, if at least one of those rooms receives a minimum of 3 hours direct sunlight between 9am and 3pm in mid-winter,	The proposal includes a communal living room adjacent to the western and southern boundaries which will receive more than three hours of direct sunlight from 11am to 3pm in mid-winter.	Yes
 (d) private open space if at least the following private open space areas are provided (other than the front setback area): (i) one area of at least 20 square metres with a minimum dimension of 3 metres is provided for the use of the lodgers, (ii) if accommodation is provided on site for a boarding house manager— one area of at least 8 square metres with a minimum 	A communal private open space area is proposed off the western boundary with an area of 20m ² and a minimum dimension of 3m (shown hatched on the architectural plans. This area of the site is not located within the front setback. The front setback applies to the southern boundary off McLachlan Avenue.	Yes

Compliance Table		
Development Standard	Proposal	Compliance
dimension of 2.5 metres is provided adjacent to that accommodation,	Accommodation is not proposed on site for a boarding house manager.	
 (e) parking if: (i) in the case of development carried out by or on behalf of a social housing provider—at least 0.2 parking spaces are provided for each boarding room, and (ii) in the case of development carried out by or on behalf of a social housing provider not in an accessible area—at least 0.4 parking spaces are provided for each boarding room, and 	The development is not carried out by or on behalf of a social housing provider and 0.5 parking spaces are required for each boarding room = 4 parking spaces are required and proposed. There is no employee who is resident on site and no additional parking is required for employees.	Yes
(iia) in the case of any development not carried out by or on behalf of a social housing provider — at least 0.5 parking spaces are provided for each boarding room,		
(iii) in the case of any development – not more than 1 parking space is provided for each person employed in connection with the development and who is resident on the site.		
(f) accommodation size if each boarding room has a gross floor area (excluding any area used for the purposes of private kitchen or	The GFA (excluding bath and kitchen) of each boarding room is: Room 1 – 22m ²	Yes

Development Standard	Proposal	Compliance	
athroom facilities) of at	Room 2 – 16m ²		
east:	Room 3 – 20m ²		
i) 12 square metres in the ase of a boarding room	Room 4 – 20m ²		
ntended to be used by a	Room 5 – 20m ²		
ingle lodger, or	Room 6 – 20m ²		
ii) 16 square metres in any ther case.	Room 7 – 20m ²		
	Room 8 - 24m ²		
	As there is no DCP control		
	for boarding houses, the		
	accommodation size has		
	been assessed against the		
	SEPP ARH provisions.		
3) A boarding house may	All rooms have private	Yes	
ave private kitchen or	kitchen and bathroom		
athroom facilities in each	facilities.		
oarding room but is not			
acilities in any boarding			
oom.			
oarding room but is not equired to have those acilities in any boarding			

Clause 30 Standards for Boarding Houses

Clause 30 of SEPP ARH sets out additional standards for boarding houses. In the absence of a development control plan for boarding houses the proposal has been assessed against the merits of these standards as follows:

Development Standard	Proposal	Compliance
 (1) A consent authority must not consent to development to which this Division applies unless it is satisfied of each of the following: (a) if a boarding house has 5 or more boarding rooms, at 	 (a) The boarding house has 8 rooms and a common living room is provided. (b) No boarding house room exceeds 24m². 	Yes

	-	Compliance Table
Development Standard	Proposal	Compliance
Development Standard least one communal living room will be provided, (b) no boarding room will have a gross floor area (excluding any area used for the purposes of private kitchen or bathroom facilities) of more than 25 square metres, (c) no boarding room will be occupied by more than 2 adult lodgers, (d) adequate bathroom and kitchen facilities will be available within the boarding house for the use of each lodger, (e) if the boarding house has capacity to accommodate 20 or more lodgers, a boarding	Proposal (c) No boarding rooms will be occupied by more than two lodgers. (d) Each boarding room has bathroom and kitchen facilities. (e) The proposed boarding house has a capacity to accommodate 16 lodgers however, the application is proposing a maximum of 12 adult lodgers which will be conditioned should the application be approved. No on-site manager is required. (g) NA (h) Storage space for 2 bikes is proposed. Two spaces are provided for motorbikes	Compliance
room or on site dwelling will be provided for a boarding house manager,	within the car park area.	
(f) (Repealed)		
(g) if the boarding house is on land zoned primarily for commercial purposes, no part of the ground floor of the boarding house that fronts a street will be used for residential purposes unless another environmental planning instrument permits such a use,		
(h) at least one parking space will be provided for a		

		Compliance Table
Development Standard	Proposal	Compliance
bicycle, and one will be provided for a motorcycle, for every 5 boarding rooms.		
Clause 30AA - A consent authority must not grant development consent to a boarding house on land within Zone R2 Low Density Residential or within a land use zone that is equivalent to that zone unless it is satisfied that the boarding house has no more than 12 boarding rooms.	The proposal is for 8 rooms and satisfies this clause.	Yes
Clause 30A - A consent authority must not consent to development to which this Division applies unless it has taken into consideration whether the design of the development is compatible with the character of the local area.	An assessment of Character is provided below.	Yes

Attachment 1	State Environmental Planning Policy (Affordable Rental Housing) 2009 -
	Compliance Table

Clause 30A – Character of Local Area

Clause 30A of SEPP ARH requires the consent authority to consider whether the design of the development is compatible with the character of the local area.

The character can be described as an established low-density residential neighbourhood on predominantly flat land cleared of original vegetation but planted with occasional low trees and shrubs. Situated on suburban lots, are a variety of dwellings from original cottages to mid-Twentieth century bungalows, and emerging newer or renovated houses. Older homes are modestly-scaled single storey timber-framed buildings clad in boards or sheets and capped by hipped roofs of tile or corrugated metal. Newer homes are brick or weatherboard of either one or two storeys with pitched tile roofs. Facing the street, buildings display consistent front and side setbacks, with gardens that are relatively open, occasionally planted with shady trees. Garages are detached from the main dwelling in older homes and incorporated into the building in newer ones.

Attachment 1 State Environmental Planning Policy (Affordable Rental Housing) 2009 Compliance Table

The streetscape in the locality typically contains single and two storey dwelling houses to the north and east of the subject site. To the west and south, in addition to dwelling houses, the surrounding area contains some single storey dual occupancy developments. The locality is best described as having a mixed character of old and new low-density residential development and has maintained that character for a number of years.

Both McLachlan Avenue and Lindsay Street are characterised by a wide carriageway width with a round-a-bout at the intersection of both roads. Existing residential development typically displays consistent front and side setbacks with open gardens that are landscaped.

The adjoining dwelling to the east of the subject site in McLachlan Avenue, and its associated detached garage, has a front setback of 6.0 metres. This six metre front setback pattern continues to the east for a considerable distance.

The proposed boarding house building is set back 6.0 metres from the front boundary in McLachlan Avenue and is therefore respectful of the front setback pattern established in the street. Suitable landscape plantings are proposed within the front setback to provide consistency in streetscape presentation.

The proposed boarding house has architectural features that are domestic in style and scale and have been used to articulate the building and reduce the bulk and scale of the development. Window openings, balconies and verandahs are easily visible and legible to the passing public. The choice of materials is in harmony with the surrounding residential buildings. Setbacks are appropriate to the surrounding residential development and consistent with Wyong Development Control Plan 2013. The landscaped setbacks contribute to the overall compatibility with the existing streetscape.

The existing built form on the site will be replaced with a new built form that is more consistent and in harmony with the existing streetscape and will positively contribute to the character of the local area. Therefore, the proposed boarding house is considered to be compatible with the character of the local area and satisfies Clause 30A of SEPP ARH.

Wyong Development Control Plan 2013, Chapter 2.3 Dual Occupancy Compliance Table

Wyong Development Control Plan 2013 – Chapter 2.3 Dual Occupancy - Compliance Table

Requirement	Proposal	Complies ?
2.0 Context		•
Submission of a suitable site analysis to be provided with the development	A suitable site analysis was submitted with the application.	Yes
application (s2.1.1)		
4.0 Built Form		
4.1 Construction and Appearance of I	Development	
Scale, function and visual appearance	The scale, function and visual	Yes
to be compatible with objectives of	appearance is compatible with the	
the zone and be of high architectural	objectives of the R2 Low Density	
quality. (s4.1.1)	Residential zone under WLEP 2013.	
Buildings facades to be articulated in	The boarding house contains suitable	Yes
length and height, monotonous and	articulation. There are no facades	
unbroken lengths of wall >10.0m in	which exceed 10.0m in length and	
length and >3.0m in height not	3.0m in height without articulation.	
permitted. Visual interest to be		
provided for two storey designs.		
(s4.1.1)		
Roof design to be related to the built	The roof design positively relates to	Yes
form and size and scale of the	the size and scale of the building.	
building. (s4.1.2)		
4.2 Cut and Fill		1
Cut and fill considerations	The proposed cut and fill achieves	Yes
	compliance with the DCP controls.	
4.3 Building Lines		
Front setback:	McLachlan Ave is a Category B road,	Yes
Category A: 7.5m	therefore, a 6.0m setback is required.	
Category B: 6.0m		
Category C: 4.5m or 6.0m (s4.3.1)	The proposed front setback is 6.0m.	
Side setbacks: 0.9m (s4.3.2)	The proposed side boundary setbacks	Yes
	to the north and east are 0.9m.	
Garages: 6.0m when direct access from	The proposed entry to the car parking	Yes
road OR 7.5m for Category A roads	area is set back 6.0m from McLachlan	
(s4.3.2)	Ave.	
Corner Allotments: 2.0m on side street	Lindsay Street is the side street. A	Yes
	2.0m setback is proposed.	
No building to be erected within	The building is located outside the	Yes
triangle of sight preservation lines of	sight preservation lines.	
12.0m along primary road frontage		
and 6.0m along terminating road		
frontage at intersection of the two		
street boundary lines (s4.3.1g)		

Wyong Development Control Plan 2013, Chapter 2.3 Dual O	ccupancy
Compliar	ice Table

	· · ·	ance Table
Requirement	Proposal	Complies?
4.5 Vehicular Access Design		1
Driveways not to be continuous	The driveway is off-set by landscaping.	Yes
straight lines and be offset by		
landscaping. (s4.5.2)		
Minimum pavement width of 3.0m.	The minimum pavement width for the	Yes
Minimum pavement width of 5.5m for	driveway is achieved.	
first 6.0m on category A roads. (s4.5.2)		
Driveway to be offset a minimum 2.0m	The driveway to the car parking area is	Yes
at front boundary and taper to 0.5m at	suitably landscaped to the front	
front building line. This area to be	building line.	
suitably landscaped. (s4.5.2)		
6.0 Amenity		
6.3 Privacy		
Direct overlooking of internal living	Having regard for the extent of	Yes
areas and private open space to	landscaping and privacy protection	
surrounding dwellings shall be	measures proposed that include solid	
minimised. (s6.3.1)	balustrades to the first floor level	
	balconies and privacy screens, there is	
	no unreasonable direct overlooking of	
	internal living and private open space	
	area of the surrounding properties.	
	Refer to the assessment report for	
	further discussion.	
6.4 Views	1	1
Developments should be designed to	The proposal does not result in any	Yes
minimise view loss from adjoining and	view loss.	
adjacent properties. (s6.4)		
7.0 Services	1	1
Details of services available and	Details of services and impacts on	Yes
impacts on existing to be provided	existing services have been provided.	
(s7.1)		
Kerb and guttering to be provided	There is an existing concrete footpath	Yes
along the street frontage, unless	on McLachlan Ave. A footpath is	
unreasonable (s7.2)	required on Lindsay Street for the full	
	frontage of the site and will be	
	conditioned.	
8.0 Stormwater		1
Stormwater runoff to be disposed of	A suitable stormwater management	Yes
via a gravity fed system into inter-	plan was submitted with the	
allotment or street stormwater system.	application, which depicts stormwater	
No charged systems (8.0)	disposal to on-site detention (OSD)	
	and to the existing underground	
	stormwater drainage pit in Lindsay	
	Street. A 4,000 litre rainwater reuse	

```
Attachment 2
```

Wyong Development Control Plan 2013, Chapter 2.3 Dual Occupancy
Compliance Table

Requirement	Proposal	Complies?
	tank has been proposed to collect roof	
	water.	
9.1 Landscaping		Γ
A Landscape plan prepared by a	A suitable landscaping plan was	Yes
suitably qualified consultant to be	submitted with the application.	
submitted with the development		
application. (s9.1.1)		
Two semi-advanced trees per 15	Street trees are considered impractical	N/A
metre frontage to be provided, details	due to the location of the subject site	
to be provided as part of landscape	being on a corner where sight	
plan. (s9.1.2)	distances are to be retained.	
11.0 Aesthetics		
11.1 Fencing		
Details of material, height, type and	Details of front and boundary fencing	Yes
extent of all proposed fencing shall be	is shown on the architectural plans.	
shown on development application		
plans. (s11.1.1)		
Courtyard fencing - maximum 1.8m	There is no courtyard fencing	N/A
high permitted in front setback on	proposed.	,
Category A road (noise attenuation)	proposed.	
and Category B road (to optimise solar		
access). Fence must be setback 1.5m		
from front boundary alignment and		
landscaped.		
Decorative fencing may be provided	Front boundary fencing is 1.0m to	Yes
along the front boundary with a	1.2m high open picket style fencing.	165
maximum height of 1.2m. (s11.1.1)	1.211 high open picket style rending.	
	The frent fence and landscaping does	Vac
No structures or landscaping >1m in	The front fence and landscaping does	Yes
height to be located within sight lines.	not exceed 1m in height within the	
(s11.1.2)	sight distance area.	
11.2 Streetscape	The proposal is apprinted with the	Vee
Developments to enhance the	The proposal is consistent with the	Yes
streetscape and compliment the	objectives of this clause, in that, the	
surrounding built form, landscape and	building avoids blank unrelieved walls	
environmental conditions. (s11.2)	and is compatible and consistent with	
	the established built form with regards	
	to setbacks, building height, and floor	
	space ratio. Proposed landscaping	
	compliments the building and	
	enhances the corner of the site which	
	currently contains a flat roof two	
	storey building that has no articulation	
	in the façade and encroaches the sites	
	front boundaries to McLachlan Ave	
	and Lindsay St which is undesirable.	

```
Attachment 2
```

Wyong Development Control Plan 2013, Chapter 2.3 Dual Oc	cupancy
Complian	ce Table

Requirement	Proposal	Complies?
	The proposal enhances the streetscape and the surrounding existing built form and is compatible with the character of the local area.	
Building design to be compatible with the themes within the surrounding locality. (s11.2)	The proposed building design; its roof profile; colours and materials to be used are compatible with the surrounding local area and will set a high precedent for future developments.	Yes
Developments shall be designed to address the street and contribute positively to the area. (s11.2)	The proposed boarding house addresses the street. The building entry point off McLachlan Ave is emphasised by a pergola and pathway leading to the front entry door that contains landscaped borders. The proposal provides a positive contribution to the streetscape.	Yes



PROPOSED BOARDING HOUSE

48 MCLACHLAN AVE, LONG JETTY, NSW

LOT 502 / DP 214228

Rev. Description Data Dar Cite Second Data Second Data Dar Cite 19_007 Rev. Description Data Data Dar Cite 19_007 Rev. Description Data Data Data Cite Second Data Data Data Data Data Data Data Dat	ARCH	ITECTURAL DRAWIN GS			Diewing Title	DA SUBMISS		Project Number
ADVA EXEMPTING MARK AL OTEO SLEPNING MARK ORE IS AVIA STEPLAN AL OTEO SLEPNING MARK SEE IS AND STEPLAN Control web of the Step IS Is to Research web of the Step IS Control web of the Step IS AND STEPLAN Control web of the Step IS Control web of the Step IS Control web of the Step IS AND STEPLAN Control web of the Step IS Control web of the Step IS Control web of the Step IS AND Step IS Control web of the Step IS Control web of the Step IS Step IS AND STEP IS Tetransmitted Step IS Step IS Step IS AND STEP IS Tetransmitted Step IS Step IS Step IS	401	CONCEPT DATA.		CENNINAL STADE, ACLAR ACCESS CONFLIANCE, DRUTHIN	COVER PAGE	Rev. Description	Date Day City	19_007
and 2005 R.Am. All Hondow_This ART REARTINGS - Constraints - State: I magain ART REARTINGS - Constraints - State: I magain	400 Sec.	EXETING FLOOR FLOW STEPLAN		GEDES SULDING AREA - ESILENG CLASSINS		8 DA SUSAISSICH SSLE	65.65 (5	Coordinator : Aures
	AUS AUT	ROF RUN ELEVITOR	AL2	REPORTED INC.				-





Rev

С

A00

Checked : Oracler Data Partied: Michael Hatare

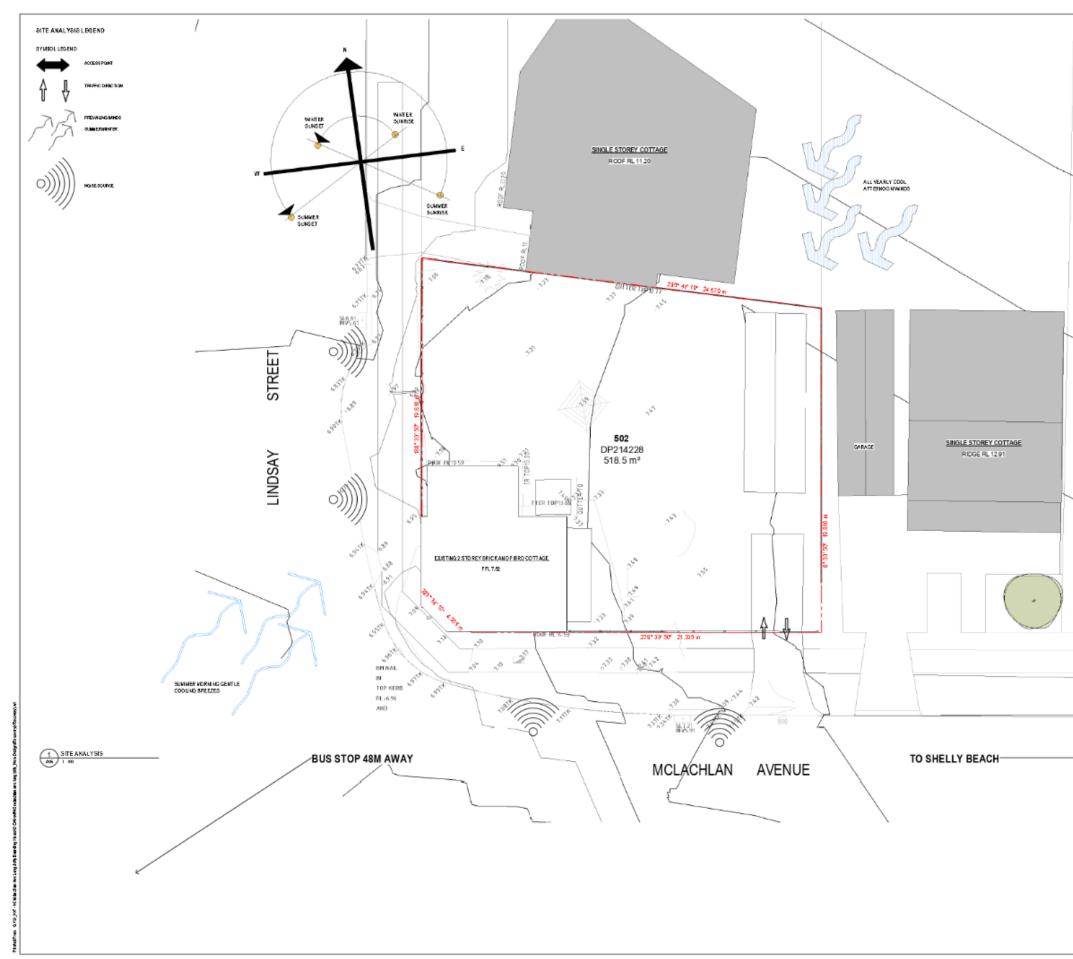




E CONSTRAINTS					LOCATION PLAN		ACCESSIBLE AREA
AREA:	518.5m ³						Accessibility requires one of the R2 Les Dentify care x Evening in yook are generative in R2 Les Dentify Care x and a les in Leaders duce to pair is tereaut service
ING:	R2						ing Senier Negon I Métric in seining de nor d'a baartep sond registrép de évent fan and ép si kanday's Frénz,
	Permitted with consent BOARDING HOUSES						region by a version team and up to a decay to relate, and dans to dans weakersta.
HT:	9.5 M						and Strenger of Strenger
	0.5:1					The second s	Academent of the second s
DECAPINE:	25% (129.5 m ³)					See 2 in the second second	A strain and a st
RONNENT:	acid sulfate soils die	ss 3				And the second second second second	Testing -
BACKS:						The second s	in a second seco
	FRONT: 6M 73m C SIDE: 0.9m	ORNER				and the second of the second second	inter and a second large and and a second large and a second large and a second large and a second large and a
	REAR: 4.5W						
PARKING					1 Martine 2 and a series		Contraction and the second sec
	0.5 PER ROOM 1.X MOTORCYCLE				ASSISTED DITING		Lawry Contractor
	1 X BICYCLE PER	5 ROOWS				A REPORT OF THE REPORT OF	a
						L'AND AND AND AND AND AND AND AND AND AND	A CONTRACTOR OF A CONTRACTOR O
							· Onnun
						State of the second second	10 M 60 M
ARDING	HOUSE PRO	POSAL					
IG LEP AND DA	OP REQUIREMENTS				A HSEPP CONPLAINCE	PROPOSED	BAGIX C CHNITMENTS
					FLOOR SPACE RATIO	FLOOR SPACE RATIO	
					(1) A consult authority must not refuse consert to development to which this Division applies	PROPOSED PSR 0.401	
UND	7564	2 10 045			on the grounds of density or scale if the density and scale of the buildings when expressed as a floor space refix are not more them		Centificate no. 0094127631
EL 1	15184	6 10 040			(a) the delating maximum from space ratio for any form of real derival accommodation permitted on the hand		Assessor Name Podraig Healy
		0110000				MAPPED HEIGHT	5.4 Acceptation no. 101026 Centificate date. 16 Aug 2010
	259m²	4 ROOMS			KAPPED HEGHT	BUILDING IS BELOWD & METRES	NATIONWOR HOUSE Covering Address: 40 McLachtan Avenue
					(2) A constant authority must not refuse consert to development to which this Division applies on any of the following grounds:		76.0 turns 2261
		PERMISSIBLE	PROPOSED	COMPLIANCE	(a) building height if the building height of all proposed buildings is not note thanking explorum building height permitted under another environmental planning instrument for any		www.nathers.gov.as
					building on the land	LANDSCAPE	
		0.5:1	0.49:1	YES	LANDSCAPE	THE PROPOSED PROVIDES 34% SOFT LANDSCARING OVERSITE THERE	
		9.5M	2 STOREYS	YES	(b) Landscaped area if the LandscapeOrestment or the nort settance area is compatible with the streetscape in which the building is located,	IS A PROPOSED PHONES SHE SOFT EXHIBITING WERKING THE HERKING IS A PROPOSED SOFT EAHDSCARING ANTER TO ROTH STREET FRONTAGES REFER TO CONCEPT EAHDSCAPE PLAN FOR FURTHER	
COVERAGE			10%		······	DETAILS.	
PARKING		4 CAR BPACEB	4 SPACES	768	SO LAR ACCESS	SO LAR ADDESS	
		2 NO TORBIKE SPACES	2 SPACES	100	(c) solar access where the development provides for one or more communal living rooms, if	THECOMMUNAL SPACE RECEIVES \$140 URS OF SQLARACCESS IN MID-	
		2 BICYCLE SPACES	2 SPACES	788	at test, one or trace rooms receives a minimum or 3 hours direct surright between sam and Spring interview	WINTER, REPER TO DRAWING ASS FOR SOLAR ACCESS DAGRAMS	
DBCAPING		25% BOFT LAND&CAPING	32%	YEA- 17 m *	-gen an andreas or a	205	
					POS-	2004 OF PDS, WITH MINI 3M DIMENSIONIS PROVIDED TO THE PROVIDE	
RDING ROOM S	PACE CON PLIANCE	TABLE			(d) private open space in at least the totaking private open space areas are provided jother than the front selbac Larea);	STE, WITH LANDSCAPE TREATMENTS FOR THE LODGERS	
E NO.	ADE A				 (i) one area or at reast to square metres with a minimum diversion of 3 metres is provided for the use of the lodgers, 		
AE NO.	AREA						
C ADAPTABA					PARIMG REQUIREMENTS (v) pa digit	PARKING REQUIREMENTS	
	211				(iii) in the case of development not conied out by or an behalf of a social housing provider—	PROPOSED 4 CAR SPACES, REQUIRED 4.	
4	21 M 21 M				at least 0.5 parking spaces are provided for each to a ding room, and (ii) in the case of any development—not more than 1 parking space is provided for each	13. AC CESSBLE PROVIDED	
2 2	24				person employed in correction with the development and who is resident on site,		
					AMENTY	AMENITY	
TE GENERATIO	N				(f) accommodation size if each boarding room has a gross foor area (sectuding any area used for the purposes of private vitchen or betwoom/epilities) of etileest.	ALL ROOMS HAVE A MINIMUM OF 16% OF SPACE EXCLUDING THE NTCHEN AND BATHROOM PACILITIES	
e op	Wassegeneration	Recyclable issaerial generation			 (i) 12 square invites in the case of a boarding room intended to be used by a single lodger, or (ii) 16 square metres in any other case. 		
ng riouse	60u/occupanikees	20 ulocsupenikves			(3) A boarding house may have private sitchen or battroom isolities in each boarding room but is not required to have those facilities in any boarding room.		
pe	BinType						
pe.	360ur				 Standards for branching below A consert authority must not consert to development to which this Division applies unless 	30 Standardo for holarding house o	
im occupants	12 lodgers				it is satisfied of each of the following:		
WASTE GENERAT					(e) if a boarding house has 5 or more boarding rooms, et least one communal living norm will be provided,	(8) A CO MINUNAL SPACE IS PROVIDED, 2016	
	Waste generation 720L/week	Recyclable staterial generation 240 Lineer.			(b) no boarding room will have a gross from area (cookeding any area used for the purposes of reliands, difference between in this set of a new time of a new protect.	(b) ALL BOARDING ROOMS ARE 25/17 OF LESS, NOTINGLUDING SELF- COMPANIED EXCEPTERS	
		4001/ Portignity			ol privide vitation or bathroom/azilities) of more than 26 square metres,	CONTRINEDFACILITIES	
EQUIRED:	Wategereration	Recyclable material generation	Green tin		(c) no boarding room will be coupled by more from 2 adult lodgers, (c) action the tradeours and clother is differently be available within the tradeours are not explored.	(c) REFER TO KANNGEWENT PLAN	
	2 X 360 LTR	1 X 360 LTR 1 X 260 LTR	1 x 240 ETR		 (d) extra view between and victors is difficiently be available within the boarding house for the use of each lodger, 	(I) ALL REGME ARE SELF CONTAINED WITH BATHROOMS AND NTCHENETTIES.	
		n a arre s (B.	TOTAL		(e) if the boarding house has expactly to accommodite 20or more lodgets, a boarding room	(c) THE BOARDING ROOM WOUNDMICAPACITY IS 12 LODG ERS, A HOLSE	
			3 X 380 LT R 2 X 240 LT R		or onsite decling will be provided for aboarding to use manager,	MANAGERIS NOT REQUIRED	
			-0.000 kt B		(h) atleast the parting space will be provided for a boydig and one will be provided for a subtocycle, for every 6 boarding mores.	(h) 23. BCYCLESTO RASE SPACES HAVE BEEN PROVIDED 2 MOTORCYCLESTINCES HAVE BEEN PROVIDED.	
					30AA Beading houses in Zone 82 Low Density Residential	30AA Bearding to use in Zone R2 Low Density Residential	
					2044 - Belaidding housedd in 2016 is2 caw Denory Receild Hail A consent authol ly must not glant devergment consent to aboarding Touse on and within	3044 Bearding to use in 2 one to Low Denory Recipiential THE PROPOSAL IS FOR STOOMS	
					Zone R2 like Density Residential or within eland use zone hid is equivalent to that zone unless it is satisfied that the boarding rouse has no incretten 12 boarding rooms.	304. Physical and ann	
					Zone R2 low Density Residential or within a land use zone induits equivalent to that zone	304. Character of local area A CHARACTER STATE HEAT ING BEEN PROVIDED WITH THIS DA APPLICATION	

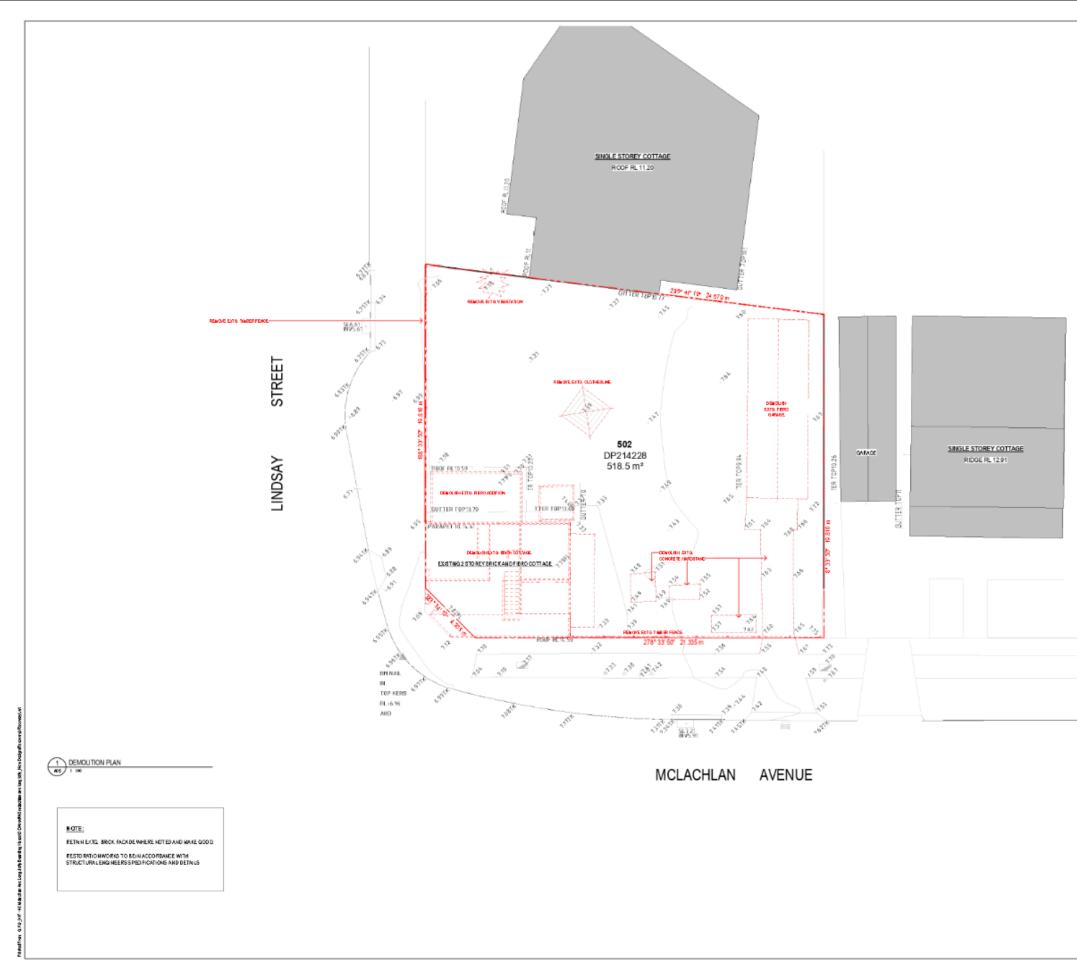
DA SUBMISSION					
HOT TOBEU	NED DURING CONNT	RUCHON			
Rev. Description		Date 02.02.10	Drex	Cn	
G AMENCED DA SUSMIS		06.11.19			
Client					
ELLISONS CAP	1TAL PART	NER	S P/L	-	
Praget					
BOARDING HO	DUSE				
ser nomo n					
48 MCLACHLA 2261	N AVE, LO	NG JE	TT۱	ſ	
A.A. V -					
Dewing Title					
CONCEPT DAT	TA .			_	
CONCEPT DAT	4				
Project Number		ber .		ev	
19_007	A01		(С	
Coordinator: Approve					
Scale: 1:100 g at File Name:	Date Proted:	101103	0 tet 6	PN	
nin näittä:					
				_	
ADC	3 arc	hite	ec	ts	
_	1				
Tal na H Janeta, Minister Galaxa (Janeta), Minister Hana Marka Talahar G Ganas Bol XII atalah Shin atal Kalana A Dagang Athenticana			Mer Aus Inst Aud		





Dhawk, bit wata alki tokwe nde anno 19 de wata da wata sheke yan a ku ma 19 de wata da wata sheke yan a ku ma		
DA SUBMIS	DA SUBMISSION	
Rev. Description	Date Drw Chi	
 Excelentiation road G AMENDED DE SUSM ROADN 	05.02.19 04.11.19	
Client		
ELLISONS CAPITAL PAI	RTNERS P/L	
Praect		
BOARDING HOUSE		
Controlled in Color		
48 MCLACHLAN AVE, L	ONG JETTY	
2261		
Distancy Table		
Distances Table SITE ANALYSIS		
	Ť.	
	Ť	
	nber Rev	
SITE ANALYSIS Project Newster Drowing His		
SITE ANALYSIS Project Neimber Drowing Hu 19_007 A02	2 C	
SITE ANALYSIS Project Number Drawing Ho 19_007 A02 Coordinator: againer Ch	2 C	
SITE ANALYSIS Project Neimber Drowing Hu 19_007 A02	2 C	
SITE ANALYSIS Project Number Drawing Ho 19_007 A02 Constituedon: Assess Ch Scale: 1 100g A1 Date Parts	2 C	
SITE ANALYSIS Project Number Drawing Ho 19_007 A02 Constituedon: Assess Ch Scale: 1 100g A1 Date Parts	2 C	
SITE ANALYSIS Proport Namber Drewing Hu 19_007 A02 Coordinator: assures Ca Sodie: 1 mog at Date Preta File Name:	2 C ecled : Gream ed: Thereaso recision	
SITE ANALYSIS Proport Namber Drewing Hu 19_007 A02 Coordinator: assures Ca Sodie: 1 mog at Date Preta File Name:	2 C	
SITE ANALYSIS Proport Namber Drewing Hu 19_007 A02 Coordinator: assures Ca Sodie: 1 mog at Date Preta File Name:	2 C ecled : Gream ed: Thereaso recision	





tend and antige the special statements the set base to be the statement of the statement of the statement of the statement of the statement of the base of the statement of the statement of the state statement			
DA SUBMI	SSION		
Rev. Description	Date	Drev	Chk
E CASLEMBRICHISSLE G AMERICED DA SUM ROOM	05.02.19 06.11.19		
ta - Garanti - Garanti - Garanti - Garanti			
CCCCC II-General Community			
10 M M AN 3			
Cleant ELLISONS CAPITAL PA	ARTNER	S P/L	
Praject			
BOARDING HOUSE			
			,
48 MCLACHLAN AVE, 2261	LONG JE	-114	
Diswing Title			
DEMOLITION PLAN			
		×	h
	1	+)
		1	
Project Number Drawing		R	
19_007 A0)3	(С
	Thecked : a		
Sodie: i kogik i Date Pav File Name:	ited: for ios	D ERE D	PM
AD <u>G</u> a	rchite	ec	ts
inter a productor and any			
	¥ ^ -	Merri	ther malium
		Andh	theuts




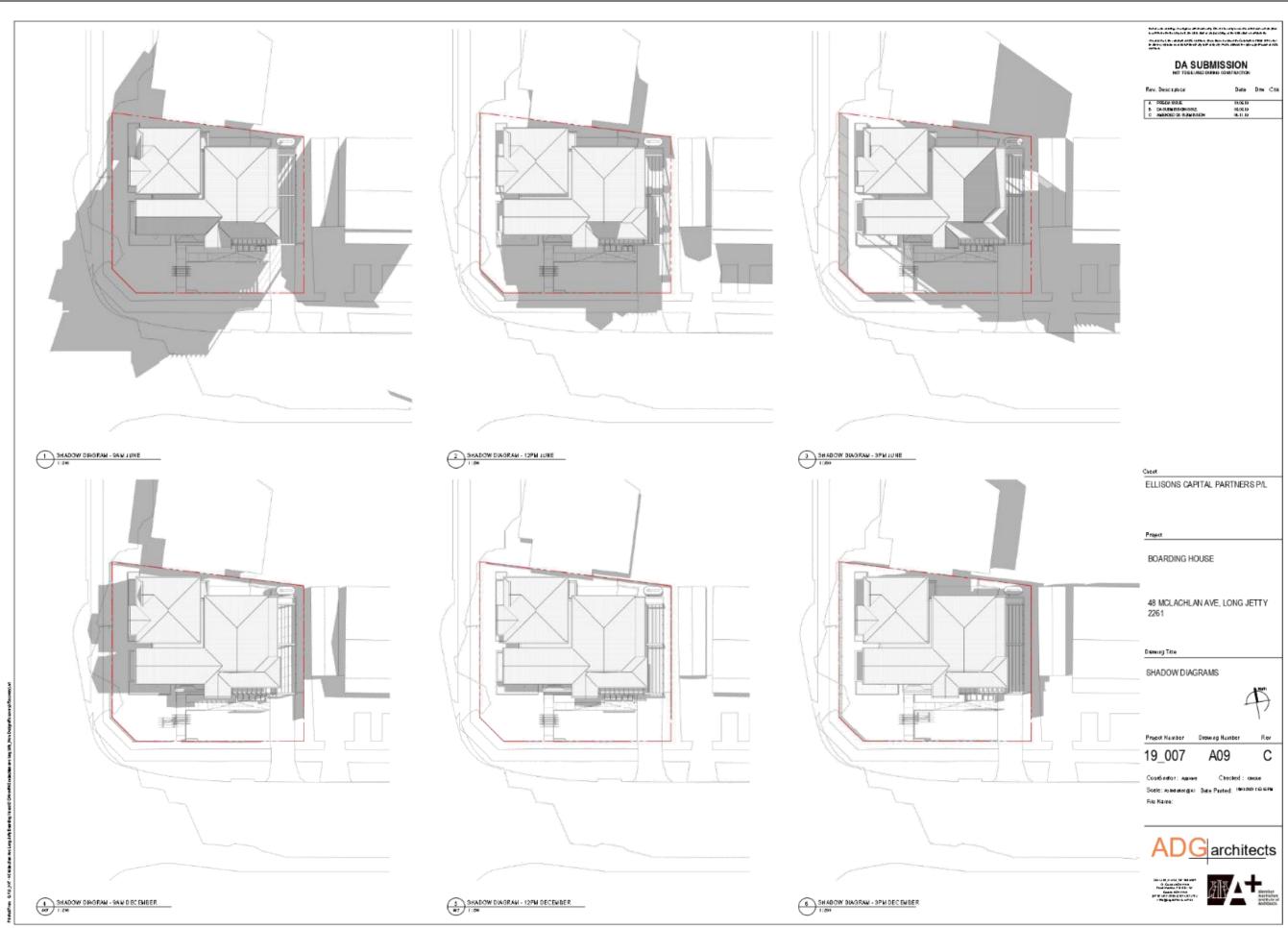


tera da atang kangan atanan yang ina ta at barta barta da atan da da da atan da barta da atan barta barta da da da atan barta barta barta da barta da	and an and a state of the second s		
Rev. Description	Date Drw ⊂nx		
A PRECASOLE B DAGLEMISSICHIGGLE	10.05.10		
C AMERICAD DA SURMISSION	06.11.10		
UZIENO D Dovers			
DP DEARMENT M 33 GL COMPANISCUP REAR			
Circut ELLISONS CAPITAL PART	INFOR DA		
ELLIGONG GAFITAL FAR	INERGFIL		
Praect			
- 1 Mgr 41			
BOARDING HOUSE			
48 MCLACHLAN AVE, LO	NGJETTY		
46 MULAURLAN AVE, LO 2261	NO VENT		
Diswing Title			
ROOF PLAN			
	\bigwedge		
	7		
Project Namber Drowing Num	ber Rev		
19 007 A06	C		
19_007 A06	C		
	ked : caeser		
Sonie: I: nog al Date Panted: File Name:	100 12520 E 82 8 PM		
ADGlarg	hitects		
A CALIFORNIA BAR	4		
Find Value (1993) OF	Australian		























Diewing Title	DA SUBMISSION		Project Number	
PERSPECTIVE	Rev. Description	Date Dev Chit	19_007	
	B DA SUBMOSIDA SULL C AMENDED DA SUBMISSION	60.60 IS 66.11.15	Coordinator: eure Scale: 1:100 gau File Nome:	

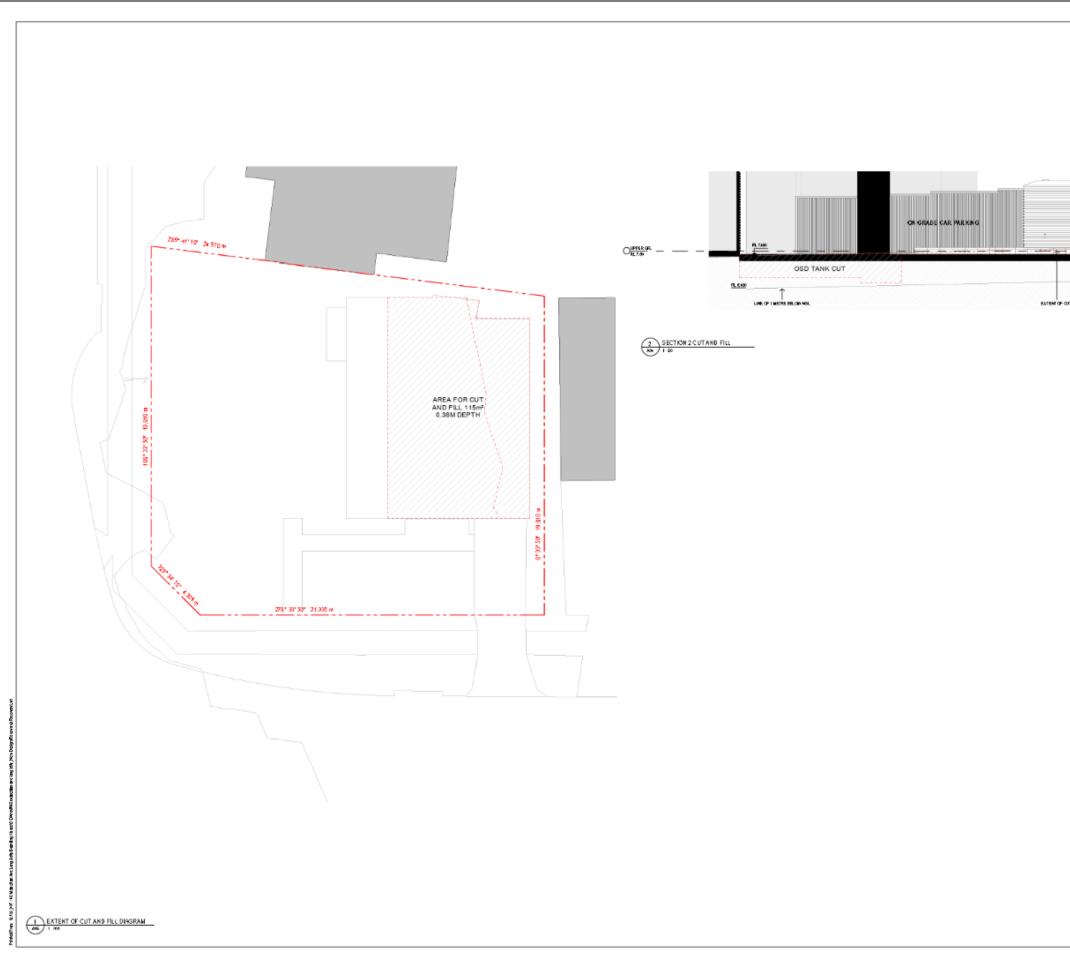















Conditions of Development Consent

1. PARAMETERS OF THIS CONSENT

1.1. Implement the development substantially in accordance with the plans and supporting documents listed below as submitted by the applicant and to which is affixed a Council stamp "Development Consent" unless modified by any following condition.

Drawing	Description	Sheets	Issue	Date
A01	Concept Data	-	С	4.11.19
A02	Site Analysis	-	С	4.11.19
A03	Demolition Plan	-	С	4.11.19
A003a	Existing Floor Plan	-	С	4.11.19
A04	Site Plan	-	С	4.11.19
A05	Floor Plans	-	С	4.11.19
A06	Roof Plan	-	С	4.11.19
A07	Elevations	-	С	4.11.19
A08	Sections	-	С	4.11.19
A10	Concept Landscape Plan	-	С	4.11.19
A14	Cut and Fill Diagram	-	С	4.11.19

Architectural Plans by: ADG Architects

Supporting Documentation

Document	Prepared By	Date
Shadow Diagrams Drawing A09 and A09s Revision C	ADG Architects	4.11.19
Perspectives Drawing A00, A12 and A13 Revision C	ADG Architects	4.11.19
BASIX Certificate No. 1039148S_04	Credwell Energy	3 February 2020
Plan of Management V2	Laurie Elliss (Ellisons Capital Partners)	19 January 2020
Social Impact Assessment	Sarah George Consulting	January 2020
Disability Access Report Ref: LP_19161	Lindsay Perry Access	16 January 2020
Environmental Noise Impact Assessment Report Ref: 190702-2 Rev A	DK Acoustics Pty Ltd	7 November 2019
Stormwater Management Plans D1 to D3 Issue C	Stormcivil	5.11.19
Sediment and Erosion Control Plan E1 Issue C	Stormcivil	5.11.19
Waste Management Plan Rev 1.4 th November 2019	ADG Architects	14 August 2019

1.2. Carry out all building works in accordance with the Building Code of Australia.

Attachment 4

Conditions of Development Consent

- 1.3. Comply with all commitments listed in BASIX Certificate as required under clause 97A of the *Environmental Planning and Assessment Regulation 2000*.
- 1.4. A Construction Certificate is to be issued by the Principal Certifying Authority prior to commencement of any construction works. The application for this Certificate is to satisfy all of the requirements of the Environmental Planning and Assessment Regulation 2000.
- 1.5. Prior to the occupation or use of the building/structure, an application for an Occupation Certificate for the development must be submitted to and approved by the Principal Certifying Authority.

2. PRIOR TO ISSUE OF ANY CONSTRUCTION CERTIFICATE

- 2.1. All conditions under this section must be met prior to the issue of any Construction Certificate.
- 2.2. Submit an application to Council under section 305 of the *Water Management Act 2000* for a section 307 certificate. The *Application form* can be found on Council's website <u>www.centralcoast.nsw.gov.au</u>. Early application is recommended.

The application will result in a section 306 letter of requirements which must be obtained prior to the issue of any Construction Certificate.

2.3. Obtain a Roads Act Works Approval by submitting an application to Council for a section 138 Roads Act Works Approval for all works required within the road reserve. The application is to be lodged using an *Application for Subdivision Works Certificate or Construction Certificate, Roads Act Works Approval and other Development related Civil Works* form.

The application is to be accompanied by detailed design drawings, reports and other documentation prepared by a suitably experienced qualified professional in accordance with Council's *Civil Works Specifications*.

Fees, in accordance with Council's Fees and Charges, will be invoiced to the applicant following lodgement of the application. Fees must be paid prior to Council commencing assessment of the application.

Design drawings, reports and documentation will be required to address the following works within the road reserve:

a) Construction of concrete footpath 1.5 metres wide for the full street frontage of the development in Lindsay Street. Extend the concrete footpath to connect to the existing pram ramp provided in Lindsay Street.

Attachment 4

Conditions of Development Consent

- b) Construction of a residential vehicle access crossing that has a width of 3.0 metres at the road gutter crossing and a maximum of 5.0 metres at the property boundary including construction of a gutter crossing and road pavement adjacent to the gutter crossing.
- c) Removal of all redundant vehicle gutter crossings / laybacks and replacement with kerb.
- d) Removal and replacement of all damaged kerb and gutter with new kerb and channel.
- e) Removal of all redundant vehicular access crossings. The road verge/footway formation is to be reinstated and stabilised with topsoil and turf from top of kerb to property boundary. Concrete path to be constructed if required.
- f) Construction of any works required to transition new works into existing infrastructure and the surrounding land formation.
- g) Installation of road signage and pavement marking in accordance with Austroads guides, Transport for NSW Roads and Maritime Services Supplements and Australian Standards.
- h) Construction of a storm water drainage connection from the development site to Council's storm water drainage system within the road reserve.

The section 138 Roads Act Works Approval must be issued by Council and all conditions of that approval must be addressed prior to occupying and commencing any works in the road reserve.

- 2.4. Submit to Council a dilapidation report detailing the condition of all Council assets within the vicinity of the development. The report must document and provide photographs that clearly depict any existing damage to the road, kerb, gutter, footpath, driveways, street trees, street signs, street lights or any other Council assets in the vicinity of the development. The dilapidation report will be required to be submitted to Council prior to the issue of the Section 138 Roads Act Works approval or the issue of any construction certificate for works on the site. The dilapidation report may be updated with the approval of Council prior to the commencement of works. The report will be used by Council to establish damage to Council's assets resulting from the development works.
- 2.5. Obtain a Section 68 Local Government Act Works Approval for Stormwater Drainage works by submitting an application to Council for a 'Section 68 Local Government Act Works Approval stormwater drainage' for storm water drainage works connecting to or within Council's storm water system using an *Application for Subdivision Works*

Attachment 4

Conditions of Development Consent

Certificate or Construction Certificate, Roads Act Works Approval and other Development related Civil Works form.

The application is to be accompanied by detailed design drawings, reports and other documentation prepared by a suitably experienced qualified professional in accordance with Council's *Civil Works Specifications*.

Fees, in accordance with Council's Fees and Charges, will be invoiced to the applicant following lodgement of the application. Fees must be paid prior to Council commencing assessment of the application.

Design drawings, reports and documentation will be required to address the following works:

a) Construction of the connection of all piped and collected stormwater runoff from within the development site to Council's stormwater system located in Lindsay Street.

The Section 68 Local Government Act Works Approval – stormwater drainage must be issued and all conditions of that approval addressed prior to commencing any works that are the subject of the approval.

- 2.6. Submit to the Accredited Certifier responsible for issuing the construction certificate for works within the development site detailed design drawings and design reports for the following engineering works:
 - a) Construction of driveways, ramps and car parking areas in accordance with the requirements of the current edition Australian Standard AS/NZS 2890: Parking Facilities and other applicable Australian Standards.
 - b) Construction of a stormwater detention system. Design in accordance with Council's *Civil Works Specifications*. The stormwater detention system must limit post development peak flows from the proposed development to less than or equal to predevelopment peak flows for all storms events up to and including the 1% Annual Exceedance Probability (AEP) storm event. A runoff routing model/method must be used. An on-site stormwater detention report including an operation and maintenance plan must accompany the design. On-site stormwater detention is not permitted within private courtyards, drainage easements, and / or secondary flow paths.
 - c) Construction stormwater drainage collection and piping of all stormwater runoff from areas within the site via an on-site stormwater detention facility to the approved connection with Council's drainage system located in Lindsay Street.

Detailed design drawings and design reports acceptable to the Accredited Certifier must be included in the Construction Certificate documentation.

Attachment 4

Conditions of Development Consent

- 2.7. All recommendations specified in the Environmental Noise Impact Assessment Proposed Boarding House 48 McLachlan Avenue, Long Jetty prepared by DK Acoustic Pty Ltd dated 7 November 2019, Project ref: 190702 are to be incorporated into the design of the building prior to the issue of any construction certificate.
- 2.8. An Unexpected Finds Management Plan must be developed and implemented prior to the issue of any Construction Certificate for the discovery of any asbestos fragments, or any other unexpected contamination during any future construction works at the site.
- 2.9. Pay developer contributions to Council as calculated in the formula below:

Developer contribution = \$7,628.03 X Current CPI ÷ Base CPI

where "Current CPI" is the Consumer Price Index (All Groups Index) for Sydney as published by the Australian Statistician at the time of payment of developer contributions pursuant to this condition, and "Base CPI" is the Consumer Price Index (All Groups Index) for Sydney as published by the Australian Statistician at the date of this consent.

This condition is imposed pursuant to Section 7.12 of the *Environmental Planning and* Assessment Act 1979.

Note: Any works required for the development that are also identified in the relevant Contributions Plan may be subject to a credit in accordance with that Plan. Any request for a credit for works to be carried out in accordance with the Plan must be requested and agreed to by Council via a Works-in-Kind Agreement prior to the commencement of any works.

3. PRIOR TO COMMENCEMENT OF ANY WORKS

- 3.1. All conditions under this section must be met prior to the commencement of any works.
- 3.2. No activity is to be carried out on-site until the Construction Certificate has been issued, other than:
 - a) Site investigation for the preparation of the construction, and / or
 - b) Implementation of environmental protection measures, such as erosion control and the like that are required by this consent
 - c) Demolition approved by this consent.
- 3.3. Appoint a Principal Certifying Authority for the building work:

Conditions of Development Consent

- a) The Principal Certifying Authority (if not Council) is to notify Council of their appointment and notify the person having the benefit of the development consent of any critical stage inspections and other inspections that are to be carried out in respect of the building work no later than two (2) days before the building work commences.
- b) Submit to Council a Notice of Commencement of Building Works or Notice of Commencement of Subdivision Works form giving at least two (2) days' notice of the intention to commence building or subdivision work. The forms can be found on Council's website: <u>www.centralcoast.nsw.gov.au</u>
- 3.4. Erect a sign in a prominent position on any work site on which building, subdivision or demolition work is being carried out. The sign must indicate:
 - a) The name, address and telephone number of the Principal Certifying Authority for the work; and
 - b) The name of the principal contractor and a telephone number at which that person can be contacted outside of working hours; and
 - c) That unauthorised entry to the work site is prohibited.
 - d) Remove the sign when the work has been completed.
- 3.5. Submit to Council a completed *Notice of Intention to Commence Subdivision, Roads and Stormwater Drainage Works* Form with supporting documentation prior to the commencement of any Subdivision Works Certificate works, Roads Act Works Approval works, or Section 68 Local Government Act Stormwater Drainage Works Approval works. These works are not to commence until a pre-commencement site meeting has been held with Council.
- 3.6. Disconnect, seal and make safe all existing site services prior to the commencement of any demolition on the site. Sewer and water services must be disconnected by a licensed plumber and drainer with a Start Work Docket submitted to Council's Plumbing and Drainage Inspector as the Water and Sewer Authority.
- 3.7. Erect a temporary hoarding or temporary construction site fence between the work site and adjoining lands before the works begin and must be kept in place until after the completion of the works, if the works:
 - a) could cause a danger, obstruction or inconvenience to pedestrian or vehicular traffic, or
 - b) could cause damage to adjoining lands by falling objects, or
 - c) involve the enclosure of a public place or part of a public place.

Attachment 4

Conditions of Development Consent

Note 1: A structure on public land or on or over a public road requires the prior approval of the relevant authority under the *Local Government Act 1993* or the *Roads Act 1993*, respectively.

Note 2: The Work Health and Safety Act 2011 and Work Health and Safety Regulation 2011 contain provisions relating to scaffolds, hoardings and other temporary structures.

3.8. Provide or make available toilet facilities at the work site before works begin and maintain the facilities until the works are completed at a ratio of one toilet plus one additional toilet for every twenty (20) persons employed at the site.

Each toilet must:

- a) be a standard flushing toilet connected to a public sewer, or
- b) have an on-site effluent disposal system approved under the *Local Government Act 1993*, or
- c) be a temporary chemical closet approved under the *Local Government Act* 1993.
- 3.9. Undertake any demolition involving asbestos in accordance with the *Work Health and Safety Act 2011*.

The person having the benefit of this consent must ensure that the removal of:

- a) more than 10m² of non-friable asbestos or asbestos containing material is carried out by a licensed non-friable (Class B) or a friable (Class A) asbestos removalist, and
- b) friable asbestos of any quantity is removed by a licensed removalist with a friable (Class A) asbestos removal licence

The licensed asbestos removalist must give notice to the regulator before work commences in accordance with Clause 466 of the *Work Health and Safety Regulation 2011*.

3.10. Prior to the commencement of any works, the Applicant shall prepare a Construction Traffic Management Plan for the development. The plan shall include Traffic Control Plans prepared by a suitably qualified and experienced consultant with necessary construction management measures identified during the excavation, delivery and construction phases. All works must ensure the safety of all vehicles and pedestrians.

Attachment 4

Conditions of Development Consent

4. DURING WORKS

- 4.1. All conditions under this section must be met during works.
- 4.2. Carry out construction or demolition works during the construction phase of the development only between the hours as follows:

7.00am and 5.00pm Monday to Saturday

No construction or demolition works associated with the development are permitted to be carried out at any time on a Sunday or a public holiday.

- 4.3. During the construction phase of the development, if any Aboriginal object (including evidence of habitation or remains), is discovered during the course of the work:
 - a) All excavation or disturbance of the area must stop immediately in that area, and
 - b) The Office of Environment and Heritage must be advised of the discovery in accordance with section 89A of the *National Parks and Wildlife Act 1974*.

Note: If an Aboriginal object is discovered, an Aboriginal heritage impact permit may be required under the *National Parks and Wildlife Act 1974*.

- 4.4. Implement and maintain all erosion and sediment control measures at or above design capacity for the duration of the construction works and until such time as all ground disturbed by the works has been stabilised and rehabilitated so that it no longer acts as a source of sediment.
- 4.5. Keep a copy of the stamped approved plans on-site for the duration of site works and make the plans available upon request to either the Principal Certifying Authority or an officer of Council.
- 4.6. Arrange with the relevant service provider / Authority (eg. Ausgrid, Jemena, NBN or other communications provider) for the supply of services concurrently with the engineering works required by this consent. Arrangements must include, where required, any relocation of existing mains and services, and dedication of easements for mains and services.
- 4.7. Demolish all buildings and / or building components in a safe and systematic manner in accordance with Australian Standard AS 2601-2001: *The demolition of structures*. Waste materials must be disposed of at a waste management facility.
- 4.8. After all demolition works have been completed a "Clearance Certificate" from a suitably qualified occupational hygienist must be obtained, which demonstrates that all the asbestos material has been successfully removed from off the property.

Conditions of Development Consent

4.9. Re-use, recycle or dispose of all building materials during the demolition and construction phase of the development in accordance with the Waste Management Plan signed by ADG Architects, dated 14 August 2019, Revision 1. Dated 4 November 2019.

5. PRIOR TO ISSUE OF ANY OCCUPATION CERTIFICATE

- 5.1. All conditions under this section must be met prior to the issue of any Occupation Certificate.
- 5.2. Construct any additional civil works, where required by Council, to ensure satisfactory transitions to existing site formations and pavements where designs contained in the Roads Act Works Approval do not adequately address transition works.
- 5.3. Complete construction of the stormwater management system in accordance with the Stormwater Management Plan and Australian Standard AS 3500.3-*Stormwater drainage systems*. Certification of the construction by a suitably qualified consultant must be provided to the Principal Certifier.
- 5.4. Complete construction of all works within the road reserve in accordance with the Roads Act Works Approval. Completion of works includes the submission and acceptance by Council of all work as executed drawings plus other construction compliance documentation and payment of a maintenance/defects bond to Council in accordance with Council's Fees and Charges.
- 5.5. Repair any damage to Council's infrastructure and road reserve as agreed with Council. Damage not shown in the dilapidation report submitted to Council before the development works had commenced will be assumed to have been caused by the development works unless the Developer can prove otherwise.
- 5.6. Complete construction of all works approved in the Local Government Act Section 68 Stormwater Drainage Works Approval. Completion include the submission and acceptance by Council of all work as executed drawings plus other construction compliance documentation and payment of a maintenance/defects bond to Council in accordance with Council's adopted fees and charges.
- 5.7. Complete the civil engineering works within the development site in accordance with the detailed design drawings and design reports plans within the construction certificate.
- 5.8. Complete Construction of driveways, ramps and car parking areas in accordance with the requirements of the current edition Australian Standard AS/NZS 2890: *Parking Facilities*, other applicable Australian Standards and the detailed designs and design reports within the construction certificate. Certification by a suitably qualified person that construction is complete is to be provided to the Principal Certifier.

3.1 DA/803/2019 - 48 McLachlan Avenue, Long Jetty - Boarding House

Attachment 4

Conditions of Development Consent

- 5.9. An acoustic compliance certificate must be provided to the Principal Certifying Authority, which demonstrates that the construction of the boarding house complies with AS 2107:2000 Acoustics - Recommended design sound levels and reverberation times for building interiors and Australian Standard AS3671 'Acoustics – Road traffic noise intrusion – Building siting and construction' is required.
- 5.10. Complete the landscaping works.
- 5.11. Provide the Principal Certifier with written certification from a qualified landscape designer certifying that landscaping has been implemented in accordance with the approved landscape plan as amended by any conditions of this consent.
- 5.12. Revegetate and stabilise all areas disturbed by construction activities associated with the development so as to prevent erosion and dust nuisance occurring.
- 5.13. Prior to the issue of an Occupation Certificate, the boarding house shall be registered in accordance with the *Boarding Houses Act 2012*.

6. ONGOING

- 6.1. Undertake the operation and management of the boarding house in accordance with the Plan of Management prepared by Laurie Elliss (Ellisons Capital Partners) dated 19 January 2020, and the recommendations specified in the Environmental Noise Impact Assessment prepared by DK Acoustic Pty Ltd dated 7 November 2019, Project ref: 190702.
- 6.2. The use of the communal outdoor area is restricted to between 8.00am and 10.00pm daily.
- 6.3. Store all waste generated on the premises in a manner so that it does not pollute the environment.
- 6.4. Transport all waste generated on the premises to a facility which is licensed to receive that material.
- 6.5. No obstructions to the wheel out of the waste bins are permitted including grills, speed humps, barrier kerbs, etc.
- 6.6. Comply with all commitments as detailed in the Waste Management Plan signed by ADG Architects, dated 14 August 2019, Revision 1. Dated 4 November 2019.
- 6.7. Locate the approved waste (bin) storage area as indicated on approved Drawing Number A05, Revision C, dated 4 November 2019, prepared by ADG Architects.

3.1 DA/803/2019 - 48 McLachlan Avenue, Long Jetty - Boarding House

Attachment 4 Conditions of Development Consent

- 6.8. Do not place or store waste material, waste product or waste packaging outside the approved waste storage enclosure.
- 6.9. Place the mobile garbage/recycling/green waste containers at a suitable location at the kerbside no earlier than the evening prior to the collection day and return to the approved, screened waste bin storage enclosure as soon as possible after service, no later than the evening on collection day. The residents, caretaker, owner, managing agent etc are responsible for the placement and return of the mobile waste containers.
- 6.10. Maintain all perimeter fencing and external sound barrier walls for the life of the development in the approved location.
- 6.11. Maintain the site landscaping for the life of the development.
- 6.12. Operate and maintain all external lighting so as not to impact on any adjoining property.
- 6.13. The boarding house shall operate with 8 boarding rooms with a maximum of 12 lodgers permitted within the building.
- 6.14. The boarding house shall operate in accordance with the *Boarding Houses Act 2012*.
- 6.15. All stormwater treatment devices (including drainage systems, sumps and traps) must be regularly maintained in order to remain effective.

Attachment 1

Zoning

Proposal Summary

Proposal Summary

E3 Environmental

Management

Provisions	Existing Provision		Proposed Amendment	Outcome (Supported/Not Supported)
Proposed Amendments – Wyong Local Environmental Plan 2013 / Central Coast Local Environmental Plan			ral Coast Local	
Existing Use		Rural residential dwelling and ancillary		
Site Area		10.61 Ha		
Description of Land subject of planning proposal		Property Description: 45 Mulloway Road Chain Valley Bay Legal Description: Lot 5 DP 1228880		
Application Number		RZ/3/2019		
Owner		Ms Carol Richardson		
Applicant		Vivacity Property Pty Ltd		

RE2 Private

Recreation/E2

Environmental

Attachment 2

Strategic Assessment RZ32019

Strategic Planning Context

Central Coast Regional Plan Assessment

	Direction	Applicable	Assessment/Comment
1.	Grow Gosford City Centre as the region's capital	N/A	The subject site is not located in the proximity of Gosford City Centre
2.	Focus economic development in the Southern and Northern Growth Corridors	N/A	The proposal seeks to rezone the subject site from E3 Environmental Management to RE2 Private Recreation and E2 Environmental Conservation. The subject proposal does not conflict with the location of economic development.
3.	Support priority economic sectors	N/A	The proposal does not conflict with priority economic sectors.
4.	Strengthen inter- regional and intra- regional connections for business	N/A	The proposal does not include any business related uses or zones.
5.	Support new and expanded industrial activity	N/A	The proposal does not include any industrial activity or zone.
6.	Strengthen the economic self- determination of Aboriginal communities	N/A	If a Gateway Determination is issued for this proposal the local aboriginal land council will be requested to comment on the proposal.
7.	Increase job containment in the region	N/A	The proposal does not relate to job containment
8.	Recognise the cultural landscape of the Central Coast	Yes	The subject site contains land with environmental value suitable for retention. The vegetation at the rear of the site presents high amenity and environmental value. The proposal is considered to respect the cultural value of the area. An Aboriginal Cultural Heritage Assessment ACHA has been provided and indicates that there are no archaeological sites in the project area.

Attachment 2

	Direction	Applicable	Assessment/Comment
9.	Protect and enhance productive agricultural land	N/A	The site is not within the proximity to, or identified as, productive agricultural land.
10.	Secure the productivity and capacity of resource lands	Yes	The subject site is covered by a Consolidated Coal Lease and has been subject to underground mining. Both DPIE – Division of Resource and Geoscience and Subsidence Advisory NSW have provided conditional support for the proposal and are likely to be identified for further consultation if a Gateway Determination is issued.
11.	Sustain and balance productive landscapes west of the M1	N/A	The subject site is not located to the west of the M1 Motorway.
12.	Protect and manage environmental values	Yes	The proposal seeks to rezone land from E3 Environmental Management to RE2 Private Recreation and apply the E2 Environmental Conservation zone to land with high environmental value. This ensures the retention of existing connectivity to other surrounding land of high environmental value. Impacts of any vegetation loss to facilitate the proposal will need to be addressed in accordance with the <i>Biodiversity</i> <i>Conservation Act 2016</i> .
13.	Sustain water quality and security	N/A	The site is not located within a drinking water catchment. Any proposal will be required to address all applicable stormwater quality controls.
14.	Protect the coast and manage natural hazards and climate change	Yes	The site is not susceptible to coastal hazards. Land in the area of the creek line to the south of the site located below the probable maximum flood level is proposed to be zoned E2 Environmental Conservation and will not be developed.

Attachment 2	

Direction	Applicable	Assessment/Comment
		Subsidence Advisory NSW have provided conditional support for the proposal and are likely to be further consulted if a Gateway Determination is issued.
		A Phase 1 Contaminated Lands Assessment has been undertaken by a suitably qualified geotechnical engineer to demonstrate compliance with the requirements of SEPP 55. The findings of this contamination assessment recommends that a detailed contamination assessment be undertaken with remedial actions, where necessary. It has been determined that if all "Areas of Concern" are addressed the land can be remediated to a suitable condition for residential use.
15. Create a well- planned, compact settlement pattern	Yes	The site is located within an identified development precinct under the State Government endorsed North Wyong Shire Structure Plan. Servicing for this and surrounding precincts has been identified as a priority by Council and is currently being considered through the completion of the Greater Lake Munmorah Structure Plan
settlement pattern		 The Central Coast Council's Draft Greater Lake Munmorah Structure Plan will set a coherent framework for development, facilitating the future growth and prosperity of the area, and will identify: Appropriate development footprints for new residential and employment land, and any

Attachment 2

	Direction	Applicable	Assessment/Comment
16.	Grow investment opportunities in the	N/A	relevant staging requirements; and • Appropriate transport, environmental and open space networks to cater for expected population growth. The proposal is for residential development and the site is not
17	region's centres Align land use and infrastructure planning	Applicability	located within a centre. The proposal is located within an identified development precinct and would be subject to developer Contributions under the Northern Districts Section (7.11) 94 Contribution plan. Any road upgrades required as a result of this development would be subject to a Planning Agreement between the land owner Council or Transport for NSW depending of the
18.	Create places that are inclusive, well- designed and offer attractive lifestyles	Yes	works needed. The primary purpose of the proposed rezoning is to facilitate the development of a Manufactured Housing Estate (MHE) which provides for a lifestyle that is in demand and considered attractive to a growing section of the community.
19.	Accelerate housing supply and improve housing choice	Yes	The primary purpose of the proposed rezoning is to facilitate the development of a MHE which provides for a lifestyle that is in demand and considered attractive to a growing section of the community. Any development for such a purpose would be subject to appropriate State and local development controls.
20.	Grow housing choice in and around local centres	Yes	The site is located within an identified development precinct under the NSW State Government endorsed North Wyong Shire Structure Plan and is identified for residential development in the draft Greater Lake Munmorah Structure Plan.

Strategic Assessment RZ32019

	Direction	Applicable	Assessment/Comment
			The primary purpose of the proposed rezoning is to facilitate the development of a MHE which provides for a lifestyle that is in demand and considered attractive to a growing section of the community.
21.	Provide housing choice to meet community needs	Yes	The primary purpose of the proposed rezoning is to facilitate the development of a MHE which provides for a lifestyle that is in demand and considered attractive to a growing section of the community.
22.	Deliver housing in new release areas that are best suited to building new communities	Yes	The site is located within an identified development precinct under the NSW State Government endorsed North Wyong Shire Structure Plan. The primary purpose of the proposed rezoning is to facilitate the development of a MHE which provides for a lifestyle that is in demand and considered attractive to a growing section of the community.
23.	Manage rural lifestyles	N/A	The proposal does not relate to rural lifestyles.

State and Sydney Region Environmental Planning Policy Assessment

State/Sydney Region Environmental Planning Policy	Comment	
SREP 8 – Central Coast Plateau Areas		
	Not applicable to this proposal	
	The site is not located in the Central Coast Plateau Areas.	
SREP 20 - Hawkesbury Nepean River (No 2 – 1997)		
	Not applicable to this proposal.	

Attachment 2	Strategic Assessment RZ32019
State/Sydney Region Environmental Planning Policy	Comment
SEPP No. 19 – Bushland in Urban Areas	
	This SEPP does not apply in the former Wyong Shire area of the Central Coast Local Government Area.
	Not applicable to the subject site.
SEPP No. 21 – Caravan Parks	
 Aims to encourage: (a) the orderly and economic use and development of land used or intended to be used as a caravan park catering exclusively or predominantly for short-term residents (such as tourists) or for long-term residents, or catering for both, and (b) the proper management and development of land so used, for the purpose of promoting the social and economic welfare of the community, and (c) the provision of community facilities for land so used, and (d) the protection of the environment of, and in the vicinity of, land so used. 	The proposal does not relate to caravan park development. Development for the purposes of a MHE may be carried out pursuant to this Policy on any land on which development for the purposes of a caravan park may be carried out.
SEPP No. 36 – Manufactured Home Estates	
 (1) The aims of this Policy are: (a) to facilitate the establishment of manufactured home estates as a contemporary form of medium density residential development that provides an alternative to traditional housing arrangements, and (b) to provide immediate development opportunities for manufactured home estates on the commencement of this Policy, and 	The SEPP provides controls that help to ensure that the considerations of issues such as layout and environmental impact are adequately considered in the design of MHEs. The proposal demonstrates that consistency with the SEPP can be achieved though an appropriate development application.

Attachment 2	Strategic Assessment RZ32019
State/Sydney Region Environmental Planning Policy	Comment
(c) to encourage the provision of affordable housing in well designed estates, and	
 (d) to ensure that manufactured home estates are situated only in suitable locations and not on land having important resources or having landscape, scenic or ecological qualities that should be preserved, and 	
(e) to ensure that manufactured home estates are adequately serviced and have access to essential community facilities and services, and	
(f) to protect the environment surrounding manufactured home estates, and	
(g) to provide measures which will facilitate security of tenure for residents of manufactured home estates.	
SEPP No. 44 – Koala Habitat	
 Aims to encourage the proper conservation and management of areas of natural vegetation that provide habitat for koalas to ensure a permanent free-living population over their present range and reverse the current trend of koala population decline: (a) by requiring the preparation of plans of management before development consent can be granted in relation to areas of core koala habitat, and (b) by encouraging the identification of areas of 	Koala feed trees Scribbly Gum (<i>Eucalyptus haemastoma</i>) and Swamp Mahogany (<i>Eucalyptus robusta</i>) make up the only eucalypt trees on site and comprise more than 15% of trees within the Coastal Woodland and Riparian Forest communities respectively. Therefore these communities comprise Potential Koala Habitat (PKH) under the definitions of SEPP 44. The ecological report provided in support of the application indicates that koalas have not been
 (c) by encouraging the inclusion of areas of core koala habitat, and (c) by encouraging the inclusion of areas of core koala habitat in environment protection zones 	recorded during survey to date and are considered with an unlikely potential to occur. Further targeted Koala survey incorporating scat searches will be undertaken during future, to provide a final conclusion on if the site comprises Core Koala Habitat under the definitions of SEPP 44. If so, restrictions may be applied to the development footprint.
	The information provided is consistent with the requirements of SEPP 44, has been considered

Attachment 2	Strategic Assessment RZ32019
State/Sydney Region Environmental Planning Policy	Comment
	by Council's Ecologist and indicates that the proposal can be progressed.
SEPP 55 – Remediation of Land	
Aims to promote the remediation of contaminated land for the purpose of reducing the risk of harm to human health or any other aspect of the environment	A Phase 1 Contaminated Lands Assessment has been undertaken by a suitably qualified geotechnical engineer to demonstrate compliance with the requirements of SEPP 55.
(a) by specifying when consent is required, and when it is not required, for a remediation work, and(b) by specifying certain considerations that are	The findings of this contamination assessment recommends that a detailed contamination assessment be undertaken with remedial actions, where necessary.
relevant in rezoning land and in determining development applications in general and development applications for consent to carry out a remediation work in particular, and	It has been determined that if all "Areas of Concern" are addressed the land can be remediated to a suitable condition for residential use and that the information provided indicates
(c) by requiring that a remediation work meet certain standards and notification requirements.	that the proposal can be advanced.
SEPP 62 – Sustainable Aquaculture	
	Not applicable to this proposal
SEPP 64 – Advertising and Signage	
This Policy aims:	The proposed use as a manufactured home
(a) to ensure that signage (including advertising):	estate may require some signage and the provisions of the SEPP will apply. This SEPP will be considered in detail when a development
 (i) is compatible with the desired amenity and visual character of an area, and 	application involving signage is lodged.
(ii) provides effective communication in suitable locations, and	
(iii) is of high quality design and finish, and	
(b) to regulate signage (but not content) under Part 4 of the Act, and	
(c) to provide time-limited consents for the display of certain advertisements, and	

Attachment 2	Strategic Assessment RZ32019
State/Sydney Region Environmental Planning Policy	Comment
(d) to regulate the display of advertisements in transport corridors, and	
(e) to ensure that public benefits may be derived from advertising in and adjacent to transport corridors.	
SEPP (Coastal Management) 2018	
Aims: The aim of this Policy is to promote an integrated and co-ordinated approach to land use planning in the coastal zone in a manner consistent with objects of the <i>Coastal Management Act 2016</i> , including the management objectives for each coastal management area, by:	The site is not within the Coastal Zone as defined under SEPP Coastal Management. The extent of the Coastal Zone abuts the western boundary of the site. No coastal wetlands or rainforests are identified as occurring on this site.
(a) managing development in the coastal zone and protecting the environmental assets of the coast, and	
(b) establishing a framework for land use planning to guide and decision-making in the coastal zone, and	
(c) mapping the 4 coastal management areas that comprise the NSW coastal zone for the purpose of the definitions in the Coastal Management Act 2016.	
SEPP – (Mining, Petroleum & Extractive Indust	ries) 2007
 Aims: (a) to provide for the proper management and development of mineral, petroleum and extractive material resources for the purpose of promoting the social and economic welfare of the State, and (b) to facilitate the orderly and economic use and development of land containing mineral, petroleum and extractive material resources, and 	The subject site is covered by a Consolidated Coal Lease and has been subject to underground mining. Both DPIE – Division of Resource and Geoscience and Subsidence Advisory NSW have provided conditional support for the proposal and are likely to be further consulted if a Gateway Determination is issued.
(b1)to promote the development of significant mineral resources, and	

Attachment 2	Strategic Assessment RZ32019
State/Sydney Region Environmental Planning Policy	Comment
(c) to establish appropriate planning controls to encourage ecologically sustainable development through the environmental assessment, and sustainable management, of development of mineral, petroleum and extractive material resources, and	
(d) to establish a gateway assessment process for certain mining and petroleum (oil and gas) development:	
(i) to recognise the importance of agricultural resources, and	
(ii) to ensure protection of strategic agricultural land and water resources, and	
(iii)to ensure a balanced use of land by potentially competing industries, and	
(iv) to provide for the sustainable growth of mining, petroleum and agricultural industries.	
SEPP (Vegetation in Non-Rural Areas) 2017	
The aims of this Policy are— (a) to protect the biodiversity values of trees and	In accordance with Cl.5(1)(b) this Policy applies to land zoned E3 – Environmental Management.
other vegetation in non-rural areas of the State, and (b) to preserve the amenity of non-rural areas of	Clearing of vegetation would be required to facilitate the proposed development of the site for a MHE.
the State through the preservation of trees and other vegetation	While vegetation removal would generally occur as part of a development application process that would follow the completion of the planning proposal, Council must be satisfied that the proposal can reasonably meet the requirements of the SEPP and the <i>Biodiversity Conservation Act</i> 2016.
	The proposal seeks to impact on approximately 0.32 ha of Swamp Sclerophyll Forest EEC and 0.92 ha of Narrabeen Doyalson Coastal Woodland. The vegetated southern end of the site is highlighted on the biodiversity values (BV) map published by the NSW Office of Environment and Heritage and the proposal

Attachment 2	Strategic Assessment RZ32019
State/Sydney Region Environmental Planning Policy	Comment
	layout may impact on areas highlighted on the map. Thus, the proposal triggers entry into the Biodiversity Offset Scheme (BOS) via impacting areas highlighted on the BV map and exceeding the area clearing threshold.
	The subject site is located in close proximity to the CCRP biodiversity corridor which connects the coast to the foothills and provides inter- regional landscape connectivity. The site is partially nominated as a green corridor and habitat network by the NWSSP. That portion of the site proposed to be zoned E2 Environmental Conservation closely aligns with the high level mapped boundary of the green corridor.
	As the development site is not densely vegetated it is reasonable that required offsetting or redesign can be undertaken and the proposal can meet the requirement of the SEPP. Additional information on how the requirements of the SEPP will be achieved may
	be required following Gateway Determination.

Attachment 2

Strategic Assessment RZ32019

Ministerial Section 9.1 Directions

Comment
Not Applicable
Subject area is not within an existing or proposed industrial or business zone.
Not Applicable
ries
Applicable The subject site is covered by a Consolidated Coal Lease and has been subject to underground mining. Both DPIE – Division of Resource and Geoscience and Subsidence Advisory NSW have provided conditional support for the proposal and will be further consulted in accordance with any Gateway Determination.
Not Applicable
Not Applicable This Direction does not apply to the Central Coast Local Government Area (or former Wyong or Gosford LGAs).

Attachment 2 Strategic Assessment RZ32019	
Direction	Comment
2.1 Environmental Protection Zones	
Aims to protect and conserve environmentally sensitive areas.	Applicable
Applies when the relevant planning authority prepares a planning proposal.What a relevant planning authority must do if this direction applies:A planning proposal must include provisions that	The proposal is potentially inconsistent with this Direction as the site is zoned E3 Environmental Management and the proposal is to rezone the majority of the site to RE2 Private Recreation.
 facilitate the protection and conservation of environmentally sensitive areas. A planning proposal that applies to land within an environment protection zone or land otherwise 	The subject site is identified as a development precinct under the NSW State Government endorsed North Wyong Shire Structure Plan (NWSSP).
identified for environment protection purposes in a LEP must not reduce the environmental protection standards that apply to the land (including by modifying development standards that apply to the land). This requirement does not apply to a change to a development standard for minimum lot size for a dwelling in accordance with clause (5) of Direction 1.5 "Rural Lands"	The subject site is located in close proximity to the CCRP biodiversity corridor which connects the coast to the foothills and provides an inter-regional landscape break and connectivity. The site is partially nominated as a green corridor and habitat network by the NWSSP. That portion of the site proposed to be zoned E2 Environmental Conservation closely aligns with the high level mapped boundary of the green corridor.
A planning proposal may be inconsistent with the terms of this direction only if the relevant planning authority can satisfy the Director-General of the Department of Planning that the provisions of the planning proposal that are inconsistent are: (a) justified by a strategy which: (i) gives consideration to the objectives of this direction, (ii) identifies the land which is the subject of the planning proposal (if the planning proposal relates to a particular site or sites), and (iii) is approved by the Director-General of the Department of Planning, or (b) justified by a study prepared in support of the planning proposal which gives consideration to the objectives of this direction, or (c) in accordance with the relevant Regional Strategy,	The proposal seeks to impact on approximately 0.32 ha of Swamp Sclerophyll Forest EEC and 0.92 ha of Narrabeen Doyalson Coastal Woodland. The vegetated southern end of the site is highlighted on the biodiversity values (BV) map published by the NSW Office of Environment and Heritage and the proposal layout appears to impact on areas highlighted on the map. Thus, the proposal triggers entry into the Biodiversity Offset Scheme (BOS) via impacting areas highlighted on the BV map and exceeding the area clearing threshold. As the development site is not densely vegetated it is reasonable that required offsetting or redesign can be undertaken without affecting the viability of this proposal.
Regional Plan or Sub-Regional Strategy prepared by the Department of Planning which gives consideration to the objective of this direction, or (d) is of minor significance	

Attachment 2	Strategic Assessment RZ32019
Direction	Comment
2.2 Coastal Management	
Aims to implement the principles in the NSW Coastal	Not Applicable
Policy.	The site is not within the Coastal Zone
Applies when a planning proposal applies to land in the	
Coastal Zone.	
2.3 Heritage Conservation	
Aims to conserve items, areas, objects and places of	Applicable
environmental heritage significance and indigenous heritage significance.	There are no items of European heritage identified on the site.
Applies when the relevant planning authority prepares a	An Aboriginal Cultural Heritage Assessment ACHA
planning proposal.	has been provided and indicates that there are no
	archaeological sites in the project area.
2.4 Recreational Vehicle Areas	
Aims to protect sensitive land or land with significant	Applicable
conservation values from adverse impacts from	It is not proposed to enable the land to be developed
recreational vehicles.	for the purpose of a recreation area.
Applies when the relevant planning authority prepares a planning proposal.	
2.5 Application of E2 and E3 Zones and Environmental (Overlays in Far North Coast LEPs
Aims to ensure that a balanced and consistent approach is	-
taken when applying environmental protection zones and	Not Applicable
overlays to land on the NSW Far North Coast.	
Housing, Infrastructure and Urban Development	
3.1 Residential Zones	
Aims to encourage a variety and choice of housing types	Applicable
to provide for existing and future housing needs, to make	The proposal seeks to facilitate a Mobile Home
efficient use of existing infrastructure and services and	Estate which provides for a form a housing that is
ensure that new housing has appropriate access to infrastructure and services, and to minimise the impact of	considered to be in demand and provides for a
residential development on the environmental and	relatively dense form of detached housing.
resource lands.	
Applies when a planning proposal affects land within an	The satisfactory servicing of the land will need to be
existing or proposed residential zone, and any other zone	arranged to the satisfaction of Council and other
in which significant residential development is permitted	relevant authorities through the planning proposa assessment process.
or proposed to be permitted.	
3.2 Caravan Parks and Manufactured Home Estates	
Aims to provide for a variety of housing types and provide	Applicable – see individual considerations below:
opportunities for caravan parks and manufactured home estates.	
ບວເຜເບວ.	

Attachment 2	Strategic Assessment RZ32019
Direction	Comment
Applies when the relevant planning authority prepares a planning proposal.(5) In identifying suitable zones, locations and provisions for manufactured home estates (MHEs) in a planning proposal, the relevant planning authority must:	
(a) take into account the categories of land set out in Schedule 2 of SEPP 36 as to where MHEs should not be located,	In general the SEPP looks to restrict the development of MHEs on environmentally sensitive land or land identified for another strategic planning purpose. The site is identified within a development precinct under the North Wyong Shire Structure Plan.
b) take into account the principles listed in clause 9 of SEPP 36 (which relevant planning authorities are required to consider when assessing and determining the development and subdivision proposals),	In general the SEPP looks to ensure that land to be developed for a MHE is adequality serviced. The satisfactory servicing of the land will need to be arranged to the satisfaction of Council and other relevant authorities through the planning proposal assessment process.
(c) include provisions that the subdivision of MHEs by long term lease of up to 20 years or under the Community Land Development Act 1989 be permissible with consent.	The relevant LEP does not restrict leasing arrangements nor restrict Community Title Subdivision in the proposed RE2 Private Recreation zone and subdivision of MHEs is provided for under Cl. 8 of SEPP 36.
3.3 Home Occupations	
Aims to encourage the carrying out of low impact small business in dwelling houses. Applies when the relevant planning authority prepares a planning proposal. If this Direction applies - Planning proposals must permit home occupations to be carried out in dwelling houses without the need for development consent.	Applicable Dwelling houses are not permissible in the RE2 – Private Recreation Zone.
3.4 Integrating Land Use & Transport	I
Aims to ensure that urban structures, building forms, land use locations, development designs, subdivision and street layouts to achieve: improving access to housing, jobs and services by walking, cycling and public transport; increasing choice of available transport and reducing transport on cars; reducing travel demand; supporting efficient and viable public transport services; and provide for efficient movement of freight. Applies when a planning proposal creates alters or moves a zone or provision relating to urban land, including land	Applicable The site is located within a development precinct identified in the North Wyong Shire Structure Plan and will provide for access to public transport. The draft Greater Lake Munmorah Structure Plan identifies transportation improvements for the area in response to the predicted population growth for this locality.

Attachment 2 Strategic Assessment RZ32019 Direction Comment zoned for residential, business, industrial, village or tourist purposes. 3.5 Development Near Licensed Aerodromes Aims to ensure the effective and safe operation of Not Applicable aerodromes, their operation is not compromised by The site is not in the vicinity of a licenced aerodrome. development which constitutes an obstruction, hazard or potential hazard to aircraft flying in the vicinity, development for residential purposes or human occupation (within the ANEF contours between 20 & 25) incorporates appropriate mitigation measures so that the development is not adversely affected by aircraft noise. Applies when a planning proposal creates, alters or removes a zone or provision relating to land in the vicinity of a licensed aerodrome. 3.6 Shooting Ranges Aims to maintain appropriate levels of public safety and Not Applicable amenity when rezoning land adjacent to an existing Subject site is not adjacent to and/or adjoining an shooting range, to reduce land use conflict arising existing shooting range. between existing shooting ranges and rezoning of adjacent land, and to identify issues that must be addressed when giving consideration to rezoning land adjacent to an existing shooting range. Applies when a relevant planning authority prepares a planning proposal that will affect, create, alter or remove a zone or a provision relating to land adjacent to and/ or adjoining an existing shooting range. 3.7 Reduction in non- hosted short term rental accommodation period Not Applicable Applies to Byron Bay Shire Council Hazard & Risk

4.1 Acid Sulfate Soils

Aims to avoid significant adverse environmental impacts from the use of land that has a probability of containing acid sulfate soils. Applies when a planning proposal applies to land having a probability of containing acid sulfate soils on the Acid Sulfate Soils Planning Maps.	Applicable Part of the subject site is identified in Council's Acid Sulfate Soils Map. In the <i>Preliminary Site Investigation</i> provided with the application it is indicated that the site is located in an area having no known occurrence of acid sulfate soils (ASS) and if ASS are found to be present they can be effectively managed through investigation and a site specific acid sulfate soil management plan (ASSMP).
--	--

4.2 Mine Subsidence & Unstable Land

Attachment 2	Strategic Assessment RZ32019	
Direction	Comment	
Aims to prevent damage to life, property and the environmental on land identified as unstable or potentially subject to mine subsidence.	The site is identified as being within the Swansea North Entrance Mines Subsidence District.	
Applies when a planning proposal permits development on land which is within a mine subsidence district or identified as unstable in a study or assessment undertaken by or on behalf of the relevant planning authority or other public authority and provided to the relevant planning authority.	The subject site is covered by a Consolidated Coal Lease and has been subject to underground mining. Both DPIE – Division of Resource and Geoscience and Subsidence Advisory NSW have provided conditional support for the proposal and are likely to be further consulted if a Gateway Determination is issued.	
4.3 Flood Prone Land		
Aims to ensure: development on flood prone land is consistent with NSW Government's Flood Prone Land Policy and principles of the Floodplain Development Manual 2005; and provisions of an LEP on flood prone land are commensurate with flood hazard and include consideration of the potential flood impacts both on and	Applicable Council's existing flood mapping does not extend to this site exemplified by the fact that the existing creek at the rear of the site is not identified on the existing flood maps. Draft Flood Mapping for Lake Macquarie identifies that the limit of the Probable	
off the subject land. Applies when a planning proposal creates, removes or	Maximum Flood (PMF) generally aligns with land proposed to be preserved under the E2 zoning.	
alters a zone or provision that affects flood prone land.	As the proposal does not rezone land within a flood planning area to the proposed special use zone it is considered consistent with this Direction.	
4.4 Planning for Bushfire Protection	1	
Aims to protect life, property and the environment from	Applicable	
bushfire hazards, and encourage sound management of bushfire prone areas. Applies when a planning proposal affects or is in proximity to land mapped as bushfire prone land.	The subject land is mapped as bushfire prone land. A draft bushfire report has been submitted with the planning proposal. As required by the direction, consultation will occur with the NSW Rural Fire Service following issue of a Gateway determination.	
Regional Planning		
5.2 Sydney Drinking Water Catchments		
Aims to protect water quality in the hydrological	Not Applicable.	
catchment. Applies when a relevant planning authority prepares a planning proposal that applies to Sydney's hydrological catchment.	This Direction does not apply to the Central Coast Local Government Area (or former Wyong or Gosford LGAs).	
5.3 Farmland of State and Regional Significance on the	NSW Far North Coast	
Applies to Ballina, Byron, Kyogle, and Tweed Shire Councils, Lismore City Council and Richmond Valley Council.	Not Applicable.	

Attachment 2 Direction	Strategic Assessment RZ32019
	Comment
5.4 Commercial and Retail Development along the Pacing	fic Highway, North Coast
Applies to all councils between and inclusive of Port Stephens and Tweed Shire Councils.	Not Applicable.
5.8 Second Sydney Airport: Badgerys Creek	
	Not Applicable.
5.9 North West Rail Link Corridor Strategy	·
Applies to the This Direction applies to Hornsby Shire Council, The Hills Shire Council and Blacktown City Council.	Not Applicable
5.10 Implementation of Regional Plans	1
Aims to give legal effect to the vision, land use strategy, goals, directions and actions contained within Regional Plans. Applies when the relevant planning authority prepares a planning proposal.	Applicable A full assessment of this proposal against the considerations of the Central Coast Regional Plan 2036 is contained within this Strategic Assessment document. The proposal is considered to be consistent with the Regional Plan.
5.11 Development of Aboriginal Land Council Land	
Aims to provide for the consideration of development delivery plans prepared under the State Environmental Planning Policy (Aboriginal Land) 2019. Applies when the relevant planning authority prepares a planning proposal for land shown on the Land Application Map of the SEPP (Aboriginal Lands) 2019.	Not applicable
Local Plan Making	
6.1 Approval and Referral Requirements	
Aims to ensure that LEP provisions encourage the efficient and appropriate assessment of development. Applies when the relevant planning authority prepares a planning proposal.	The proposal does not seek to introduce any referral or concurrence provisions and is consistent with the provisions of the direction.
6.2 Reserving Land for Public Purposes	
Aims to facilitate the provision of public services and facilities by reserving land for public purposes and facilitate the removal of reservations of land for public purposes where land is no longer required for acquisition. Applies when the relevant planning authority prepares a planning proposal.	Applicable The proposal does not create, alter or reduce existing zonings or reservations of land for public purposes
6.3 Site Specific Provisions	
Aims to discourage unnecessarily restrictive site specific planning controls.	Applicable

Attachment 2	Strategic Assessment RZ32019
Direction	Comment
Applies when the relevant planning authority prepares a planning proposal to allow particular development to be carried out.	The proposal does not require the implementation of site specific controls. Required controls can be provided through appropriate zoning and lot size controls and existing controls applying to the land use.
Metropolitan Planning	
7.1 Implementation of A Plan for Growing Sydney	
Aims to give legal effect to the planning principles, directions and priorities for sub regions, strategic centres and transport gateways contained in A Plan for Growing Sydney 7.2 Implementation of Greater Macarthur Land Release	Not Applicable. This Direction does not apply to the Central Coast Local Government Area (or former Wyong or Gosford LGAs). Investigations
	Not Applicable.
7.3 Parramatta Road Corridor Urban Transformation St	rategy
	Not Applicable.
7.4 Implementation of North West Priority Growth Area Plan	
Aims to facilitate development within the Parramatta Road Corridor	Not Applicable.
7.5 Implementation of Greater Parramatta Priority Grov and Infrastructure Implementation Plan	vth Area Interim Land Use
	Not Applicable.
7.6 Implementation of Wilton Priority Growth Area Inter Plan	erim Land Use and Infrastructure Implementation
	Not Applicable.
7.7 Implementation of Glenfield to Macarthur Urban Re	enewal Corridor
	Not Applicable.
7.8 Implementation of Western Sydney Aerotropolis Int Plan	terim Land Use and Infrastructure Implementation
This direction applies to Liverpool, Penrith Blue Mountains, Blacktown Campbelltown City Council and Fairfield City Councils, Camden Council and Wollondilly Shire Council.	Not Applicable.
7.9 Implementation of Bayside West Precincts 2036 Plan	n
This direction applies to land within the Bayside local government area.	Not Applicable.
7.10 Implementation of Planning Principles for the Coo	ks Cove Precinct
	Not Applicable.

Objective/Requirement	Comment
 The objectives of the North Wyong Shire Structure Plan (NWSSP) are to: Identify sufficient land for regional greenfield housing and employment targets to be met, as a minimum; Identify and protect important environmental assets, landscape values and natural resources; Provide greater certainty for the community, local government, industry groups and commerce on the location of future development and conservation areas; and Consider key infrastructure requirements to support new precincts and ensure that new urban land release contributes to infrastructure costs. It is noted that the Wyong Shire Settlement Strategy (2013) reflects the NWSSP with regard to this site. 	 The proposal relies on its consistency with the NWSSP in so far as the site is identified within the Chain Valley East (Residential) Precinct. The area was originally designated as a long-term development precinct based on mining and servicing constraints. Since the development of the NWSSP these issues have been addressed and development in this area has accelerated. This is reflected in the draft Greater Lake Munmorah Structure Plan (GLMSP) which envisages the development of the subject land for residential purposes. The GLMSP will assist in achieving the objectives of the NWSSP by setting a coherent framework for development, facilitating the future growth and prosperity of the area. The GLMSP will identify: Appropriate development footprints for new residential and employment land, and any relevant staging requirements; and Appropriate transport, environmental and open space networks to cater for expected population growth.

Wyong Shire Settlement Strategy/Gosford Residential Strategy/Gosford City Centre Strategy Assessment/North Wyong Shire Structure Plan

Community Strategic Plan Assessment

Objective/Requirement		Comment	
BELONGING			
OUR COMMUNITY SPIRIT IS OUR STRENGTH			
	A1 Work within our communities to connect people, build capacity and create local solutions and initiatives	If initially supported by Council and DPIE, public consultation with respect to this proposal will be conducted	
	A2 Celebrate and continue to create opportunities for inclusion where all people feel welcome and participate in community life	Not Applicable	

A	ttachment 2	Strategic Assessment RZ32019	
Ob	jective/Requirement	Comment	
	A3 Work together to solve a range of social and health issues that may impact community wellbeing and vulnerable people	Not Applicable	
	A4 Enhance community safety within neighbourhoods, public spaces and places	Not Applicable	
CR	EATIVITY, CONNECTION AND LOCAL IDENTITY		
	B1 Support reconciliation through the celebration of Aboriginal and Torres Strait Islander cultures	Not Applicable	
	B2 Promote and provide more sporting, community and cultural events and festivals, day and night, throughout the year	Not Applicable	
	B3 Foster creative and performing arts through theatres, galleries and creative spaces, by integrating art and performance into public life	Not Applicable	
	B4 Activate spaces and places to complement activity	Should the proposal proceed as	
	around town centres, foreshores, lakes and green	intended, development contributions	
	spaces for families, community and visitors	will be required to be paid which will	
		be used to embellish the local area.	
SN	IART		
A	GROWING AND COMPETITIVE REGION		
	C1 Target economic development in growth areas and major centres and provide incentives to attract	Not Applicable	
	businesses to the Central Coast		
	C2 Revitalise Gosford City Centre, Gosford Waterfront and town centres as key destinations and attractors for businesses, local residents, visitors and tourists	Not Applicable	
	C3 Facilitate economic development to increase local employment opportunities and provide a range of jobs for all residents	The proposal will provide local job opportunities in construction as well as generate 12-15 ongoing operational jobs	
	C4 Promote and grow tourism that celebrates the	Not Applicable	
	natural and cultural assets of the Central Coast in a way		
	that is accessible, sustainable and eco-friendly		
A	PLACE OF OPPORTUNITY FOR PEOPLE		
	D1 Foster innovation and partnerships to develop local	Not Applicable	
	entrepreneurs and support start-ups		
	D2 Support local business growth by providing	Not Applicable	
	incentives, streamlining processes and encouraging		
	social enterprises		

Attachment 2 Strategic Assessment R	
Objective/Requirement	Comment
D3 Invest in broadening local education and learning pathways linking industry with Universities, TAFE and other training providers	Not Applicable
D4 Support businesses and local leaders to mentor young people in skills development through traineeships, apprenticeships and volunteering	Not Applicable
GREEN	
ENVIRONMENTAL RESOURCES FOR THE FUTURE	
E1 Educate the community on the value and importance of natural areas and biodiversity and encourage community involvement in caring for our natural environment	Not Applicable
 E2 Improve water quality for beaches, lakes and waterways including minimising pollutants and preventing litter entering our waterways E3 Reduce littering, minimise waste to landfill and educate to strengthen positive environmental 	Any proposal will be required not to have a negative impact on waterways Not Applicable
behavioursE4 Incorporate renewable energy and energy efficiencyin future design and planning and ensure responsibleuse of water and other resources	Not Applicable
CHERISHED AND PROTECTED NATURAL BEAUTY	
F1 Protect our rich environmental heritage by conserving beaches, waterways, bushland, wildlife corridors and inland areas and the diversity of local native species	The proposal will be required to maintain land of high environmental value.
F2 Promote greening and ensure the wellbeing of communities through the protection of local bushland, urban trees, tree canopies and expansion of the Coastal Open Space System (COSS)	The proposal will be required to maintain land of high environmental value.
F3 Improve enforcement for all types of environmental non-compliance including littering and illegal dumping and encourage excellence in industry practices to protect and enhance environmental health	Not Applicable
F4 Address climate change and its impacts through collaborative strategic planning and responsible land management and consider targets and actions	Not Applicable
RESPONSIBLE	

GOOD GOVERNANCE AND GREAT PARTNERSHIPS

Attachment 2 Strategic Assessment RZ3201	
Objective/Requirement	Comment
G1 Build strong relationships and ensure our partners and community share the responsibilities and benefits of putting plans into practice	Not Applicable
G2 Communicate openly and honestly with the community to build a relationship based on transparency, understanding, trust and respect	Applicable The proposal will be publicly exhibited for the appropriate time period, providing the community with an opportunity to comment.
G3 Engage with the community in meaningful dialogue and demonstrate how community participation is being used to inform decisions	Applicable See above.
G4 Serve the community by providing great customer experience, value for money and quality services	Not Applicable
DELIVERING ESSENTIAL INFRASTRUCTURE	
H1 Solve road and drainage problem areas and partner with the State Government to improve road conditions across the region	For the proposal to advance there will be requirement to contribute to improvement of local and State roads in the locality.
H2 Improve pedestrian movement safety, speed and vehicle congestion around schools, town centres, neighbourhoods, and community facilities	Not Applicable
H3 Create parking options and solutions that address the needs of residents, visitors and businesses whilst keeping in mind near future technologies including fully autonomous vehicles	Not Applicable
H4 Plan for adequate and sustainable infrastructure to meet future demand for transport, energy, telecommunications and a secure supply of drinking water	Applicable Part of the assessment of the proposal is to ensure that adequate infrastructure is provided.
BALANCED AND SUSTAINABLE DEVELOPMENT	
I1 Preserve local character and protect our drinking water catchments, heritage and rural areas by concentrating development along transport corridors and town centres east of the M1	Applicable The site is located to the east of the M1 within an identified development precinct.
 I2 Ensure all new developments are well planned with good access to public transport, green space and community facilities and support active transport I3 Ensure land use planning and development is 	The proposal will be specifically designed for the proposed use as an MHE. The proposal maintains important
sustainable and environmentally sound and considers	environmental land on the site and

Attachment 2	Strategic Assessment RZ32019	
Objective/Requirement	Comment	
the importance of local habitat, green corridors, energy efficiency and stormwater management	will be required to meet applicable standards for energy efficiency and stormwater management.	
I4 Provide a range of housing options to meet the diverse and changing needs of the community including adequate affordable housing	The proposal responds to demand for MHE living.	
LIVABLE		
RELIABLE PUBLIC TRANSPORT AND CONNECTIONS		
J1 Create adequate, reliable and accessible train services and facilities to accommodate current and future passengers	Not applicable	
J2 Address commuter parking, drop-off zones, access and movement around transport hubs to support and increase use of public transport	Not applicable	
J3 Improve bus and ferry frequency and ensure networks link with train services to minimise journey times	Not applicable	
J4 Design long-term, innovative and sustainable transport management options for population growth and expansion	Not applicable	
OUT AND ABOUT IN THE FRESH AIR		
K1 Create a regional network of interconnected shared pathways and cycle ways to maximise access to key destinations and facilities	Not applicable	
K2 Design and deliver pathways, walking trails and other pedestrian movement infrastructure to maximise access, inclusion and mobility to meet the needs of all community members	Not applicable	
K3 Provide signage, public facilities, amenities and playgrounds to encourage usage and enjoyment of public areas	Not applicable	
K4 Repair and maintain wharves, jetties, boat ramps and ocean baths to increase ease of access to and enjoyment of natural waterways and foreshores	Not applicable	
HEALTHY LIFESTYLES FOR A GROWING COMMUNITY		
L1 Promote healthy living and ensure sport, leisure, recreation and aquatic facilities and open spaces are well maintained and activated	Not applicable	

Ob	jective/Requirement	Comment
	L2 Invest in health care solutions including	Not applicable
	infrastructure, services and preventative programs to	
	keep people well for longer	
	L3 Cultivate a love of learning and knowledge by	Not applicable
	providing facilities to support lifelong learning	
	opportunities	
	L4 Provide equitable, affordable, flexible and co-located	Not applicable
	community facilities based on community needs	

Environmental, Social and Economic Impact Ecology

Attachment 2

Clearing of vegetation would be required to facilitate the proposed development of the site for a MHE.

While vegetation removal would generally occur as part of a development application process that would follow the completion of the planning proposal, Council must be satisfied that the proposal can reasonably meet the requirements of the SEPP and the *Biodiversity Conservation Act 2016*.

The proposal seeks to impact on approximately 0.32 ha of Swamp Sclerophyll Forest EEC and 0.92 ha of Narrabeen Doyalson Coastal Woodland. The vegetated southern end of the site is highlighted on the biodiversity values (BV) map published by the NSW Office of Environment and Heritage and the proposal layout appears to impact on areas highlighted on the map. Thus, the proposal triggers entry into the Biodiversity Offset Scheme (BOS) via impacting areas highlighted on the BV map and exceeding the area clearing threshold.

The subject site is located in close proximity to the CCRP biodiversity corridor which connects the coast to the foothills and provides an inter-regional landscape linkage. The site is partially nominated as a green corridor and habitat network by the NWSSP. That portion of the site proposed to be zoned E2 Environmental Conservation closely aligns with the high level mapped boundary of the green corridor.

As the area of the site over which development is proposed is not densely vegetated it is reasonable that required offsetting or redesign can be undertaken and the proposal can meet the requirement of the SEPP. Additional information on how the requirements of the SEPP will be achieved may be required following Gateway Determination.

Bushfire

The subject land is mapped as bushfire prone land. A draft bushfire report has been submitted with the planning proposal. As required by the direction, consultation will occur with the NSW Rural Fire Service following issue of a Gateway determination. It is unlikely that bushfire issues will preclude the development of the site for a MHE.

Natural Resources

No impact on agriculture or drinking water catchments. Both DPIE – Division of Resource and Geoscience and Subsidence Advisory NSW have provided conditional support for the proposal and are likely to be further consulted if a Gateway Determination is issued.

Attachment 2

Indigenous and Non-Indigenous Cultural Heritage Items

There are no items of non-indigenous heritage identified on the site.

An Aboriginal Cultural Heritage Assessment ACHA has been provided and indicates that there are no archaeological sites in the project area. Further consideration of Aboriginal Cultural Heritage will be undertaken in accordance with the Gateway Determination.

Contaminated Land and Acid Sulfate Soils

A Phase 1 Contaminated Lands Assessment has been undertaken by a suitably qualified geotechnical engineer to demonstrate compliance with the requirements of SEPP 55. The findings of this contamination assessment recommends that a detailed contamination assessment be undertaken with remedial actions, where necessary. It has been determined that if all "Areas of Concern" are addressed the land can be remediated to a suitable condition for residential use.

Part of the subject site is identified in Council's Acid Sulfate Soils Map. In the *Preliminary Site Investigation by Douglas Partners* provided with the application it is indicated that the site is located in an area mapped as having no known occurrence of acid sulfate soils (ASS). It is indicated that if ASS are found to be present they can be effectively managed through investigation and a site specific acid sulfate soil management plan (ASSMP).

Flooding and Drainage

Council's existing flood mapping does not extend to this site exemplified by the fact that the existing creek at the rear of the site is not identified on the existing flood maps. Draft Flood Mapping for Lake Macquarie identifies that the limit of the Probable Maximum Flood (PMF) generally aligns with land proposed to be preserved under the E2 zoning.

Mine Subsidence

The site is located within a Mines Subsidence District. Both DPIE – Division of Resource and Geoscience and Subsidence Advisory NSW have provided conditional support for the proposal and are likely to be further consulted if a Gateway Determination is issued.

Has the planning proposal adequately addressed any social and economic impacts?

Social Issues

It has been identified that the area is currently quite poorly serviced and is not equipped to accommodate the increase in population envisaged by the development of this type.

It is noted that the draft Lake Munmorah Structure Plan envisages the development of this site and surrounding sites and provides for improved servicing of the area.

Economic Impacts

It is likely that the proposal will have a positive economic impact through construction and ongoing employment and an increase in local spending.

Attachment 2

Strategic Assessment RZ32019

State and Commonwealth Interests Traffic

It has been acknowledged that the intersection of Pacific Highway and Chain Valley Road is already at capacity and requires a significant upgrade. The Roads and Maritime Services (RMS) will not support the creation of additional lots requiring access to this intersection until the intersection has been upgraded. There are several planning proposals concurrently being considered in this area and all parties are to contribute to the completion of the required works though agreement with Transport for NSW.

Water

The site is connected to mains water supply. There may be a requirement for infrastructure upgrade depending on the eventual scale of development.

Sewer

The site is connected to a nearby sewer main and pumping station. There may be a requirement for infrastructure upgrade depending on the eventual scale of development.

Electricity and Gas

There is currently power to the site.

Internet/NBN

The site is noted as being connected to the NBN.

Summary of Submissions

ATTACHMENT 1 – SUMMARY OF SUBMISSIONS

1. Written Submissions

	TRIM doc no.	Issues Raised (Summary)	Response
1.	D13505050	 Exhibition: Structure Plan should be undertaken in conjunction with Budgewoi Lake and Tuggerah Lake for a bigger vision and coordinated response. 	 The Structure Plan study area was limited to the current size due to practical constraints and is already large. Incorporating further areas would complicate the intent of the Structure Plan, which was to refine future land uses for this part of the LGA only.
2.	D13509970	 Roads and Transport (Carters Road to Tall Timbers Road): 1. Object to the road that is proposed to run behind properties on Deakin Avenue, for the purpose of joining Tall Timbers Road to Carters Road to support "Higher Traffic Volume". Considers that if the proposed low-density residential land in this precinct is approved and development is completed, the existing Pacific Highway can not only handle the additional traffic volume as the main arterial road, the Pacific Highway itself could and should be considered for upgrade before placing a road through a green corridor. 2. Connecting Tall Timbers Road to Carters Road seems to achieve a small traffic improvement in return for significant heartache: Reduced quality of life for residents, due to the immediate noise and air pollution. Flora and fauna impacts. Properties less attractive and therefore potentially lowering the value of the properties. Safety concerns as the rear of the properties will become more exposed. 3. My family and I wanted a home that backed on to nature (not another road), and all the other residents in this street wanted the same. It would be terribly saddening for Central Coast Council to renege on yet another green corridor in favour of infrastructure, when "Green" is a major topic of your 2019-2020 plan toward the future of our great area. 	 Noted. Practically, it may not be possible to construct a connector road as currently proposed within the Structure Plan, due to the presence of an electricity easement, electrical transmission lines, and land ownership issues. It is therefore proposed to amend the Structure Plan to relocate this road connection to Tall Timbers Road through Chisholm Avenue, Lake Munmorah.

	TRIM doc no.	Issues Raised (Summary)	Response
3.	D13510441	Flooding:1. Concerned about the flood mapping contained within the draft Structure Plan. Would like more information.	 The Flood Mapping provided in the Structure Plan is the best available information that Council currently holds. It is Council's responsibility to utilise best available information when preparing plans such as this Structure Plan, to avoid making recommendations that are inappropriate for the true constraints applicable to certain land.
4.	D13510442	 Roads and Transport (Carters Road to Tall Timbers Road): 1. Concerned about traffic from new residential subdivision cutting through Deakin Avenue, Lake Munmorah. 	 Noted. Practically, it may not be possible to construct a connector road as currently proposed within the Structure Plan, due to the presence of an electricity easement, electrical transmission lines, and land ownership issues. It is therefore proposed to amend the Structure Plan to relocate this road connection to Tall Timbers Road through Chisholm Avenue, Lake Munmorah. No decision has yet been made in this regard, however the subdivision pattern of these roads indicates an eventual intention to extend these roads into the adjoining land. Landowners will be consulted about this proposal if a decision is made to align the road through either of these roads.
5.	D13510564	 Electrical Easement (Carters Road, Lake Munmorah) 1. The easement is redundant and should be removed as a consideration within the plan. 	- Advice previously received from TransGrid indicates that the full 100m easement, whilst not required at this width at present, will be retained. However, follow up advice was sought in relation to this easement, and TransGrid has advised Council that the unused easement east of Carters Road can be extinguished as TransGrid is unlikely to require transmission lines in this easterly direction in the future. The area previously sterilised from development can now be incorporated into the development areas for the study area. However, formal extinguishment of the easement is still required.
		 Mapping 1. The mapping appears to indicate that Darkinjung Local Aboriginal Land Council will take over our land. 	 There is no intention or mechanism in place for the Darkinjung Local Aboriginal Land Council to take over privately owned land. The reference to the potential residential subdivision applies to the land adjacent to your property, and is the subject of a current Planning Proposal.
		Drainage	 The drainage corridor follows the natural drainage line that is mapped within Council's Geographic Information System. The Structure Plan

	TRIM doc no.	Issues Raised (Summary)	Response
		 The drainage corridor is very wide and question whether this width is necessary. 	mapping is indicative only and will be refined as part of a future Planning Proposal process that will be required to rezone the land for its intended future use.
		 Community TAFE NSW should be approached again to discuss locating a TAFE precinct in Carters Road in the future. 	 TAFE NSW have been approached and indicated that there is no plan to provide a facility in the study area for at least the next 20 years.
6.	D13513614	 Environment: Strongly support the Biodiversity Corridor as being of high value to the health of Lake Macquarie and the flora and fauna of this area. This area is unique for Blandfordia (NSW Christmas Bells), Wallabies, Goannas and Echidnas. We are privileged to have this environment on our doorstep. Why is the Biodiversity Corridor not highlighted on the Precinct 7 - Chain Valley Bay map? 	- Strong support for Biodiversity Corridor is noted. The Biodiversity Corridor is not highlighted on the Precinct 7 - Chain Valley Bay map as the corridor is not part of this Precinct. The Biodiversity Corridor is Precinct 1 and is identified on the Precinct 1 map.
		 Exhibition: 1. As the shopping centre on the corner of the Pacific Highway and Tall Timbers Road is now the busy hub for the comings and goings of the community in the area, why did not Council consider placing a general exhibition of the Draft Greater Lake Munmorah Structure Plan there, but instead Lake Haven? 	- Feedback in relation to utilising the Lake Munmorah Shopping Centre instead of the Lake Munmorah Bowling Club as part of exhibition activities will be forwarded to the Communications Unit of Council for consideration. In terms of exhibition material, Council policy is to utilise our Library facilities to display the material as Council is in control of these facilities.
7.	D13513666	 Environment: 82 Lloyd Ave, Chain Valley Bay – Property appears to be within Precinct 1 – Green Corridor and would like to know the implications. When property was purchased it did not have a building entitlement and we went through the process to obtain one. Flora and Fauna reports identified four species of frogs, two of which are endangered species - therefore concerned that local MP was promoting a road connection from Carters Road to Scaysbrook Avenue, Chain Valley Bay. Dividing the area that has been identified as a green corridor with a road would be a disaster. 	 Precinct 1 map has been amended to remove the building envelope and small cleared area around the dwelling from the Biodiversity Corridor. A road connection from Carters Road to Scaysbrook Avenue, Chain Valley Bay is not supported by the Structure Plan.
8.	D13515787	Seems to be nothing but a plan that has already been partly executed and projects that should have been done since 1988. Council has done nothing about infrastructure and we do not	 Council is committed to providing key roads and drainage infrastructure across the Central Coast. Central Coast Council's roads and drainage Capital Works Program includes projects that involve full road reconstructions, road pavement works, kerb/ gutter and drainage

TRIM doc no.	Issues Raised (Summary)	Response
	expect this "Draft" to ever eventuate. Drainage: 1. Exposed drains unfinished, worse than third world countries.	installations. In the 2019/20 financial year, Council will deliver roads, transport and drainage projects, representing an investment of almost \$75 million. Practically, the works program needs to be rolled out in an ongoing manner, with more improvements delivered each year.
	 Recreation: 1. Bodalla St, Lake Munmorah nature park - Not done for thirty years. 	 There are currently no plans to upgrade this passive recreation space to an active recreation space. Residents within this area have easy access to the play space on the Lake Munmorah foreshore.
	 Shared Pathways: Path around Lake Munmorah is a total waste of ratepayer's money in priority, instead of finishing the uncompleted existing work. 	- Noted. The Structure Plan attempts to address key infrastructure that is required for the growing population.
	Roads - Condition: 1. Current condition is terrible.	 Council is committed to providing key roads and drainage infrastructure across the Central Coast. Central Coast Council's roads and drainage Capital Works Program includes projects that involve full road reconstructions, road pavement works, kerb/ gutter and drainage installations. In the 2019/20 financial year, Council will deliver roads, transport and drainage projects, representing an investment of almost \$75 million. Practically, the works program needs to be rolled out in an ongoing manner, with more improvements delivered each year.
	 Roads - Safety/Capacity: Pacific Highway from Tuggerah Straight to Doyalson is the most congested road. 	 Noted. The Structure Plan attempts to address key infrastructure that is required for the growing population.
	Infrastructure 1. Non-existent.	 Noted. The Structure Plan attempts to address key infrastructure that is required for the growing population.
9. D13517556 D13536921	Proposal is lacking in basic infrastructure, and does not resolve outstanding environmental issues. The council has predicted a large increase in population, with minimal regards for the people that are already living in the area. Servicing:	
	1. No mention of Natural gas to service the expanding population.	 As part of the preparation of the Structure Plan, Council has liaised with TransGrid and AusGrid.

TRIM doc no.	Issues Raised (Summary)	Response
	Infrastructure:1. No mention of an additional 24-hour manned police station to the area.	 As part of the exhibition of the Structure Plan, the Plan was forwarded to the NSW Police for comments. No response was received. However, State Government agencies are aware that this is an area that is planned for population growth.
	 Former Munmorah Power Station site: No mention of the former Munmorah Power station site clean- up with regards to Fire Retardant foams (PFOA & PFOS) contamination, or the heavy metal contamination from the ash dam. 	 The Structure Plan does not extend to these sites. Clean-up or decontamination of these sites will be a matter for the landowners and dependant on future land use plans.
0. D13522507 D13522508	Before any massive expansion of Lake Munmorah goes ahead, consider: Environment:	
	 Unsustainable urban sprawl is destroying what is left of the natural world. Adequate space must be left for residents to enjoy an outdoor life. 	 Council has identified large areas of land to be set aside as biodiversity corridors as part of this Structure Plan.
	 New developments should be zoned pet free to ensure pets do not damage wildlife. 	 It is not practical to enforce any ban on pet ownership for privately- owned dwellings as proposed by the Structure Plan.
	 Development should involve the local capture of rainwater, grey water recycling and utilisation of effluent and garbage to generate electricity. 	 Due to State Government complying development policies, it is impossible for Council to enforce these extra sustainability measures for single dwelling housing.
	4. Development must have solar panels and be built of sustainable materials and designed to be as energy efficient as possible	 Due to State Government complying development policies, it is impossible for Council to enforce these extra sustainability measures for single dwelling housing.
	Transport: 1. Build a rail link to Wyee from the future town centre and onto	- Noted, however it may not be financially viable to construct such a link
	Gwandalan so that any new residents will not have to be limited to using a car for transport, or a small trolley car system to connect the Lake Munmorah town centre to Wyee and Gwandalan.	given the relatively small populations living within these areas. Council has proposed to continue advocating for improved public transport, however Residents need to utilise public transport for it to be financial viable to provide more services.
	2. Provision should be made for recharge stations for electric cars	 Noted. It is not the role of the Structure Plan to ensure that charging stations are provided for electric cars.
	Economy:No major retailers should be allowed to move in as more employment is generated by a village style retail area.	 It is virtually impossible for Council to prohibit major retailers locating within the Lake Munmorah Shopping Centre. Such a policy would also be unlikely to be supported by residents.

TRIM doc no.	Issues Raised (Summary)	Response
	Community: 1. Social housing must be included so the poor have somewhere to live.	- Noted - refer to Council's Affordable Housing Strategy.
	 Community gardens should be incorporated. 	- Noted - refer to Council's Affordable Housing Strategy.
	Recreation: 1. Shared pathways should be included.	 Agreed - refer to the 'Recreation' section of the Structure Plan which proposes an improved network.
11. D13522512	 Environment: 1. Lived in Kingfisher Shores for 22 years and devastated that bush land nearby will be destroyed for more housing and other proposed development. There are so many animals and bird life in this area that would likely die due to the trees and other flora being cut down and destroyed. We have animals such as Sugar Glider Possums, Common Brush tail possums Tawny Frog Mouth Owls, nesting Sea Eagles, Noisy Miners, Kookaburras, wallabies, <i>Uperoria Mahoni</i> frogs, Eastern long-necked turtles, the list goes on. Along with this, the types of native plant and tree species include a variety of native orchids, <i>Angophora Costata</i> trees, Swamp Mahogany (<i>Eucalyptus robusta</i>) trees, just to name a few. 	 Noted - any future proposals to rezone and/or redevelop land will be required to be supported by extensive Flora and Fauna Investigations, including the need for biodiversity offsets.
12. D1352843	 Environment: The green corridor is essential for the future biodiversity of our native animals and depends on maintaining the link between the coastal regions and the mountain regions. We have a narrow and fragile band of land well worthy of our protection. 	- Noted and agreed.
13. D13524879 D13525235	 Infrastructure: 1. Lack of police presence and already have antisocial behaviour by the young ones. 	 As part of the exhibition of the Structure Plan, the Plan was forwarded to the NSW Police for comments. No response was received; however, State Government agencies are aware that this is an area that is planned for population growth and will plan accordingly.
	Public Transport Bus timetables are appalling. 	 Noted. Council has proposed to continue advocating for improved public transport, however Residents need to utilise public transport for it to be financially viable to provide more services.
	Roads - Condition: 1. No kerb and guttering in residential streets.	

TRIM doc no.	Issues Raised (Summary)	Response
		 Council is committed to providing key roads and drainage infrastructur across the Central Coast. Central Coast Council's roads and drainage Capital Works Program includes projects that involve full road reconstructions, road pavement works, kerb/ gutter and drainage installations. In the 2019/20 financial year, Council will deliver roads, transport and drainage projects, representing an investment of almost \$75 million. Practically, the works program needs to be rolled out in an ongoing manner, with more improvements delivered each year.
	Recreation1. Does not support location of skate park across the road from Woolworths.	 Noted. This location is supported due to proximity to active locations such as the Lake Munmorah Shopping Centre, which will improve passive surveillance as well as improve usage of the facility due to convenience factors of co-locating adjacent to a retail provider. This wil have a positive impact on safety for users of the facility.
4. D13525063	 Environment (Precinct 3 - Kingfisher Shores): 1. More houses should not be located close to a coal fired powered station, as the community already puts up with coal dust falling on the outside and inside of houses. 2. Flora and fauna present: Terrestrial orchids are present throughout whole area in question. Pitted wetland behind the houses in Karoola Avenue, Kingfisher Shores. White bellied sea eagle nest tree in bush behind Karoola Avenue, Kingfisher Shores. A 250m buffer zone is required. 	 Noted - any future proposals to rezone and/or redevelop land will be required to be supported by a Contamination Report, including reference to any issues associated with proximity to the Power Station. Noted - any future proposals to rezone and/or redevelop land will be required to be supported by extensive Flora and Fauna Investigations, including the need for biodiversity offsets.
5. D13526129	 Exhibition: Objects to inclusion of San Remo, Budgewoi, Toukley, Buff Point, Blue Haven, Halekulani, Canton Beach, Noraville and Norah Head regions into this Structure Plan – Greater Lake Munmorah curtilage, without further information of what are the externalities proposed in those regions including facts, figures or statistics. 	 Noted. Council's Community Engagement Unit are trialling a new technique for community engagement which is area-based rather than simply project based. This involves including information on other projects within the area that may be proposed or currently underway, t gain community feedback on a whole range of issues. In this case, Council staff from many different specialties were available for a 5-hou period and 3-hour period over 2 separate days, and overall 168 people participated face to face at these information sessions. Council considers this to be a successful engagement process in this regard.
	 Engagement process lacking in encouraging community participation. 	 Please see above comments regarding Council's successful 60-day engagement period.

/l doc no.	Issues Raised (Summary)	Response
3.	Objects to Community Vision stating, "To be completed after public exhibition period". Anything could be added without the community knowing of any changes.	 The purpose of the Community Vision stating "To be completed after public exhibition period" was to enable Council to incorporate the outcomes of the public engagement period. Please refer to this section of the Structure Plan which has been updated to reflect the outcomes of the public exhibition period.
4.	Copies of the plan were not available to the public.	 Copies of the plan were available to the public at the drop-in sessions at Council's northern libraries and the Civic Centre at Wyong.
5.	Would like Council to provide the Lake Munmorah Community Hall & Chain Valley Bay Community Hall free of charge to allow me to conduct two community forums to allow both sides of the argument to be heard.	 Please see above comments regarding Council's successful 60-day engagement period.
Но	pusing:	
	Does not want the repeat of development already in places like Wadalba and Warnervale, where the landscape is effectively denuded and only a sea of grey tiled roofs can be seen for kilometres.	- Noted.
2.	Medium density developments are not what people want in the region and totally against why many have chosen the region to live.	 Noted. Only a small area of medium density residential land is current proposed.
Se	rvicing	
1.	No indication of the impacts to water & electricity supply, sewage & treatment plants.	- Please refer to the Servicing section of the Structure Plan.
2.	Development Sequencing Plan nor the Development Servicing Plan are not included in the Structure Plan –Greater Lake Munmorah, yet they are the most significant plans needed to make sure that water and sewage can cater for what is proposed.	 Please refer to the Servicing section and Sequencing plan within the Structure Plan.
3.	Sewer Servicing provisions should not be deemed as Minor criteria (P 88).	 Agreed - Sewer Servicing provisions will now be deemed as major criteria.
Co	mmunity	
1.	No indication of the impacts to the supply of extra classrooms and or teachers, medical services.	 As part of the exhibition of the Structure Plan, the Plan was forwarded to the NSW Police, Education and Health for comments. State Government agencies are aware that this is an area that is planned for population growth.

TRIM doc no.	Issues Raised (Summary)	Response
	 No indication of the impacts to drainage and the direct environmental impacts on the Tuggerah Lakes system and Lake Macquarie. 	 Noted - any future proposals to rezone and/or redevelop land will be required to be supported by a Flooding and Stormwater Assessment.
	Power Station 1. Fifty-year-old, unlined dams containing Fly Ash & now illegally	- Noted: Any future proposals to rezone and/or redevelop land will be
	bumped asbestos with NO plans for remediation. PFAS and recently diesel contamination of Lake Munmorah and Colongra Bay.	required to be supported by a Contamination Report.
	Economy	
	 No jobs in Lake Munmorah. Have those involved with the Structure Plan spoken to or apologised to the local store owners at Lake Munmorah, their families and employees who no longer have a livelihood, due to planning decisions that cater for the developer? 	 Noted. Not relevant to the preparation of this Structure Plan. The Structure Plan does, however, aim to provide up to 1,651 new jobs in the future employment lands.
	 More warehousing, logistics, food manufacturing and other innovative enterprises can only mean more traffic and truck on the roads. 	 Noted. However, employment self-containment would be a goal for most residents.
	Environment	
	 The proposed Biodiversity Corridor is not large enough to sustain any of the native species be them mammals, birds, reptiles or the flora which provides the food & shelter. 	 Noted - however the corridor is up to 600m wide in certain places and is suitable for its purpose as a regional corridor.
	 Plan indicates bushland in North Chain Valley Bay as part of the Biodiversity corridor, yet on page 89 indicates the long-term staging of the same area as Sportsgrounds. 	- There are no Sportsgrounds proposed in North Chain Valley Bay.
	3. There is nothing in the Plan that indicates how the Biodiversity Corridor is going to be maintained or by whom?	 Noted - This is an issue beyond the means of the Structure Plan and will need to evolve over the next decade in conjunction with Council, State Government and private landowners.
	4. The Plan on page 8 describes under ENVIRONMENTAL as the need to pursue a program of street tree planting along wider parts of the Pacific Highway median strip, which will assist in safe crossing opportunities for fauna. Yet under the subheading of HAZARDS on the very next line, it states to implement a street tree planting program. Are the trees seen by Council as habitat, scenery, tokenistic offsets or a hazard?	 A street-tree planting program is listed in the HAZARDS section relating to climate change impacts (climate change being deemed a hazard, not the trees). Street-trees will assist in providing more shaded areas which will assist residents of the area on extreme heat days.

TRIM doc no.	Issues Raised (Summary)	Response
	5. Page 90 of the Structure Plan indicates the need to minimise road crossings that disrupt the biodiversity corridor. Can this be clarified or explained?	 It makes sense to minimise road crossings that disrupt the biodiversity corridor. As a result, no new road crossings are proposed by this Structure Plan.
	 Roads - Safety/Capacity Tall Timbers Rd/Carters Rd, Ruttleys Rd/Tall Timbers Rd, Chain Valley Bay Rd/Carters Rd connections will be used as an alternative route for school drop downs and pick-ups to alleviate some traffic congestion, yet it also opens further development and destroys bushland. 	- Noted.
	 Lowering the Pacific Highway speed limit will add to traffic congestion. 	- The current speed limit on the Pacific Highway is considered inappropriate from a safety perspective, especially given the area is planned for a growing population to the north of the Pacific Highway. Council is of the view that a lower speed limit would improve connectivity between north and south, and would not add to congestion. A Road Development Strategy study has been completed which confirms this view.
	 Public Transport Proposal for a bus interchange within the Lake Munmorah Local Centre makes the quiet township equivalent to Lake Haven or beyond. Public transport in the northern part of the Central Coast is terrible - Bus shelters from suburb to suburb rarely exist. Council has already declared that shelters are the Bus Company's responsibility with Central Coast Council accepting no responsibility. Page 77 states that Bus stops are provided in locations nominated by the relevant authority with Council having the responsibility, yet Council has previously stated it is not their responsibility. 	 Noted. Council has proposed to continue advocating for improved public transport, however Residents need to utilise public transport for it to be financially viable to provide more services.
	 Recreation: Inclusion and Accessibility not mentioned in GLMSP. Accessibility of existing parks for disabled and aged is disgusting. 	 Inclusion and Accessibility can be incorporated into development at design stage. The Structure Plan is a high-level document that does no go into design detail.
. D13526782	Retired to property 5 years ago for current nature of the area. Will relocate if development goes ahead. Roads - Condition:	

TRI	IM doc no.	Issues Raised (Summary)	Response
		 No kerb and guttering in Kingfisher Shores which creates a problem in heavy rain, so I would assume our rates will contribute to the new estate giving them what we don't even have. 	 Council is committed to providing key roads and drainage infrastructure across the Central Coast. Central Coast Council's roads and drainage Capital Works Program includes projects that involve full road reconstructions, road pavement works, kerb/ gutter and drainage installations. In the 2019/20 financial year, Council will deliver roads, transport and drainage projects, representing an investment of almost \$75 million. Practically, the works program needs to be rolled out in an ongoing manner, with more improvements delivered each year. Road and drainage work in new development areas would be provided at the Developer's expense.
17. D135	527454	 Roads - Safety/Capacity: 1. Doyalson should not be forgotten. The Pacific Highway up from the Doyalson RSL club is chaotic and just getting out of driveway is a nightmare. Hoping this is rectified. 	 Noted however Doyalson is not within the study area. Doyalson RSL is currently looking at development options and this will provide an opportunity to review transport concerns.
18. D135	51402	 Moved to area for current nature of the area. Roads - Safety/Capacity: 1. New homes proposed in Kingfisher Shore with lots of cars to exit one road - bad idea. Roads - Condition: 	 Noted - any future proposals to rezone and/or redevelop land will be required to be supported by a Traffic Study.
		1. No kerb & guttering.	- Council is committed to providing key roads and drainage infrastructure across the Central Coast. Central Coast Council's roads and drainage Capital Works Program includes projects that involve full road reconstructions, road pavement works, kerb/ gutter and drainage installations. In the 2019/20 financial year, Council will deliver roads, transport and drainage projects, representing an investment of almost \$75 million. Practically, the works program needs to be rolled out in an ongoing manner, with more improvements delivered each year.
		 Recreation: 1. Shared path will only allow thefts to occur in our peaceful area as Mannering Park has lots of robberies. 	 Noted, however it is Council's view that improvements to the shared pathway network are mainly positive for the wider community.
19. D135	533961	 Roads - Condition: 1. No kerb & guttering. This would improve overall appearance of homes and area. 	 Council is committed to providing key roads and drainage infrastructure across the Central Coast. Central Coast Council's roads and drainage Capital Works Program includes projects that involve full road reconstructions, road pavement works, kerb/ gutter and drainage installations. In the 2019/20 financial year, Council will deliver roads,

TRIM doc no.	Issues Raised (Summary)	Response
		transport and drainage projects, representing an investment of almost \$75 million. Practically, the works program needs to be rolled out in an ongoing manner, with more improvements delivered each year.
20. D13537965	 Environment: 1. Kingfisher Shores - It is noted on your plan vulnerable and endangered vegetation which clearly overlapped the areas mapped as future residential and recreational areas. Will Council ensure not one specimen and area of this endangered vegetation is removed or endangered? The Charmhaven Apple Gum is endemic to this area and should be protected at all cost even if development in that area cannot go ahead as those 	 Noted - any future proposals to rezone and/or redevelop land will be required to be supported by extensive Flora and Fauna Investigations, including the need for biodiversity offsets.
	 trees cannot be replaced. Lake Munmorah - Residential development along Tall Timbers Road does not seem appropriate given the natural vegetation and obvious habitat areas for the fauna. Biodiversity Corridor - If Darkinjung Local Aboriginal Land Council are granted their land claim over part of this land, will they keep that area as an environmental zone like Council plans to do? Community members concerned as the area is full of native wildlife. 	 Noted - any future proposals to rezone and/or redevelop land will be required to be supported by extensive Flora and Fauna Investigations, including the need for biodiversity offsets. Council cannot provide an answer to this question, other than to advis that the land claimed by the Local Aboriginal Land Council that is located within the identified corridor is located within a regional biodiversity corridor and subject to several constraints.
21. D13545177	 Land Rezoning Request: 1. Consideration should be given to including the subject property (50 Findlay Avenue, Chain Valley Bay) as potential future low-density residential land, for the following reasons: Land directly south of the site is proposed residential land within the draft GLMSP. This property is currently separated from the southern property by a Crown road, which provides access to the property. An application is currently being prepared to purchase the Crown Road to form a natural extension for low-density residential development. Proposed residential development on these lots adjoins existing residential development to the south and provides existing service infrastructure to facilitate development of the subject sites. 	 Noted and agreed. The site (Lot 426 DP755266) has now been identifie as a logical extension to the residential area of Chain Valley Bay, and the Lakeside Lifestyle Community at 60 Findlay Avenue, Chain Valley Bay. It is noted that land immediately to the north is owned by the National Parks and Wildlife Service and is an important connection to the Lake. An area of EEC (Subtropical Coastal Floodplain Forest of the NSW North Coast Bioregion) is located within the north of the subject site (Lot 426 DP755266) and should be retained to provide a wider biodiversity corridor to the Lake.

TRIM doc no	. Issues Raised (Summary)	Response
	 Together the proposed residential lots would contribute to the supply of residential land helping to reduce the demand for land and lesson the housing shortage crisis. The subject site is not flood affected. The land is currently utilised as rural residential development consisting of a cleared area surrounding a single residence and a mix of vegetation types. Land to the north adjacent the caravan park is primarily cleared providing an Asset Protection Zone for the caravan park. Land to the south is managed rural / residential land. Land to the east and north-east is open scrubland. 	
22. D13551040	 Roads - Safety/Capacity 1. Supports effort to join up areas like Lake Munmorah with Chain Valley Bay and Gwandalan and Summerland Point, by joining up Carters, Tall Timbers and Rutleys Roads. 2. Supports the plan to improve the intersection of Pacific Hwy and Chain Valley Bay Road. 	- Noted.
	 Economy: Supports the idea of making a Town Centre of Lake Munmorah Shopping Centre, and not just a supermarket. 	- Noted.
23. D13551107	 Electrical Easement (Carters Road, Lake Munmorah) Objects to reference to property (64 Carters Road, Lake Munmorah) as being subject of an electricity easement, precluding possible development. This easement is now vested in Ausgrid who have advised that a large part of the easement is no longer needed and can be extinguished. The easement was originally established for a high voltage transmission line to cater for a possible power station to be located at Pt. Wolstoncroft. This did not eventuate, and the major part of the easement is now that the easement should only cover 10 meters either side of the existing 132kv line located on the Carters Fire Trail. It is therefore submitted that most of the property is not impeded, which would allow residential development as part of Precinct 16, referred to in the North Wyong Shire Structure Plan. 	 Advice previously received from TransGrid indicates that the full 100m easement, whilst not required at this width at present, will be retained. However, follow up advice was sought in relation to this easement, and TransGrid has advised Council that the unused easement east of Carters Road can be extinguished as TransGrid is unlikely to require transmission lines in this easterly direction in the future. The area previously sterilised from development can now be incorporated into the development areas for the study area. However, formal extinguishment of the easement is still required.

TRIM doc no.	Issues Raised (Summary)	Response
24. D13552538	 Land Rezoning Request: Consideration should be given to including the subject property (335 Pacific Highway, Lake Munmorah) as potential commercial land as the site is operating as a service station currently. Consideration should also be given to including 365 and 690 Pacific Highway, Lake Munmorah, and 223 Elizabeth Bay Drive, Lake Munmorah) as potential commercial land. 	 335 Pacific Highway, Lake Munmorah - As Council advised in a letter dated 4 March 2019, the site is currently being investigated for rezoning as part of RZ/2/2019. However, a commercial zone may not be supported given the range of future additional uses that this would enable. 365 Pacific Highway, Lake Munmorah - This site is identified in the Structure Plan as having potential for future residential development, subject to appropriate investigation being carried out. 690 Pacific Highway, Lake Munmorah - Considered inappropriate for commercial zoning at this time. 223 Elizabeth Bay Drive, Lake Munmorah - Considered inappropriate for commercial zoning at this time.
25. D13554782	 Power Station: 1. The significantly sized former Munmorah power station site should be included in the GLMSP as it is the missing link between the future redevelopment of land to the north for residential and employment generating purposes, existing and anticipated future residential and employment generating uses to the west of the site. The site presents a unique opportunity to contribute to the Structure Plan in the following ways: Expand and connect the proposed employment land in Precinct 2, by proposing industrial uses within the triangle parcel of land in the north-western corner of the site. This industrial parcel could be delivered in an accelerated manner as it has existing access to the Pacific Highway, is largely unconstrained and is in single ownership. Potentially expand and connect to the existing residential land in Precinct 6, by proposing larger parcels of residential lots in the north-eastern corner of the site, located on the western side of Saliena Avenue. Expanding the biodiversity corridor, creating the south-north biodiversity corridor connection through the site. 	 Noted. However, the site has unique issues and opportunities that will be better dealt with by preparation of a separate Master Plan. Council has no immediate plans to prepare a Structure Plan for Doyalson.

	TRIM doc no.	Issues Raised (Summary)	Response
26	D13554886	Land along the southern boundary of the Structure Plan, expanding the recreational open space network. If the site cannot be included as part of the GLMSP we request that a separate Structure Plan be prepared by Council, which includes this site and Doyalson. If a separate Structure Plan is to be prepared, we would like to understand the timeframes for this to occur. Stated that full submission would follow, however no follow-up	- Noted.
20,	D13566857	submission received.	- Noteu.
27.	D13554900	 Rezoning process: 1. There should be no 'spot rezoning' for this structure plan. Once the design has been settled, via adequate and meaningful consultation and evidence, the NSW Government Department of Planning, in conjunction with the Central Coast Council, should do a complete rezoning of the affected areas and then present it the landowners. 	 Noted, however Council's policy is to require landowners to prepare the studies and justification for a Planning Proposal
		 Roads - Safety/Capacity Urbanisation should be concentrated along the established public transport routes, particularly the railway line combining low and medium density residential development. This approach would easily allow the Central Coast to reach the NSW Government's stated population intake, reduce car dependent suburbs and pollution and greenhouse gas emissions. 	- New development is proposed in proximity to the Pacific Highway, an important transport corridor.
		 Essential that lights are installed at the intersection of Chain Valley Bay Road and the Pacific Highway. 	 New development relying on Chain Valley Bay Road will not be approved prior to commitment being made to fund a signalised intersection at the Pacific Highway.
		3. Gridlock at the intersection of Carters Road and the Pacific Highway around school starting and finishing times.	 Council and the Roads and Maritime Services are aware of the issues at Carters Road and are currently preparing a Traffic Study in conjunction with traffic experts to address these issues.
		 Environment: The wildlife corridor needs to be developed based on scientific evidence of the native flora and fauna and their requirements. Comprehensive studies must be undertaken before any wildlife corridor is determined. In mid-May 50 Swift Parrots, one of Australia's most critically endangered birds, were located at the 	 Noted - however the corridor is up to 600m wide in certain places and is considered to be suitable for its purpose as a regional corridor.

TRIM doc no.	Issues Raised (Summary)	Response
	Joshua Porter Reserve, Chain Valley Bay. The corridor is inadequate in at least one section where it narrows to 100 m. Edge effects on a 100 m corridor would render it unusable for some wildlife and introduce more weeds.	
	 This proposed development will negatively impact the environmental health of both Lake Macquarie and Lake Munmorah. 	 Noted - any future proposals to rezone and/or redevelop land will be required to be supported by a Flooding and Stormwater Assessment.
	 Appropriate native street trees throughout the development must be planted and maintained by the developer for a minimum of three years to ensure their establishment and survival. 	 Noted - The Structure Plan includes actions to implement street tree plantings in appropriate locations. New residential developments will also be required to implement street tree plantings.
	Drainage:	
	 Will developers be required to install the gross pollutant traps, swales, detention and retention basins and other measures required to manage the sediment and run off created by their residential developments or will ratepayers end up paying as we have at other locations where residential development has adversely impacted our environment and waterways? 	 Roads and drainage work in new development areas will be provided at the Developer's expense.
_	Economy:	
	 Employment lands should be consolidated to provide for better wildlife protection. 	- Noted.
_	Recreation:	
	 The development must contain appropriate open space (bushland reserves, natural parks and playgrounds) catering for both the Under 10's and older children. Development designed to create passive surveillance of outdoor recreation areas and natural spaces is also desirable with all housing to be constructed within 400 m of an open space precinct. 	 The Structure Plan area has plentiful passive open space areas and proposes new active open space areas to cater for both existing and proposed new residents.
	 Contributions should be sought from developers for the continuation of the shared pathway linking these new communities safely to Mannering Park in the south and Gwandalan in the north. Community: 	- Noted.

TRIM doc no.	Issues Raised (Summary)	Response
	 With no easy access to transport and employment, these areas have the potential to become very socially isolated and economically disadvantaged communities with all the intendant problems. 	 Noted - The employment areas in proximity to the residential areas is intended to provide a high level of employment self-containment for the study area.
28. D13554910	Exhibition:	
	1. Time period should be extended.	 Noted. Council undertook a successful 60-day engagement period with 168 people participating face to face at information sessions. 49 formal submissions were received, with 168 pins dropped on the Social Pinpoint interactive map of the plan.
	Public transport:	
	 Development should be opened up and intensified along the public transport links, particularly, the railway corridor. This development could be a mixture but include low rise medium density housing. This would accommodate all of the projected population increase required by the State government. 	 New development is proposed in proximity to the Pacific Highway, an important transport corridor.
	Environment:	
	 Concerned about significant loss of biodiversity. Greenfield development in a sensitive coastal area that provides catchment for both Lake Macquarie and Lake Munmorah is totally inappropriate and will cause further significant environmental damage. 	 Noted. Noted - any future proposals to rezone and/or redevelop land will be required to be supported by a Flooding and Stormwater Assessment.
	 The area contains wildlife that are already threatened or under pressure such as gliders and the osprey; it has significant wetland area and provides a corridor of native bush and informal hobby farm land to support the native fauna and flora. Has the Central Coast Council or other NSW Governmental body undertaken a thorough and comprehensive study to determine these, and, if so, has that information been shared with the public to make sure the proposed corridor will support all of the uses by our native fauna and birds? 	 Noted - any future proposals to rezone and/or redevelop land will be required to be supported by extensive Flora and Fauna Investigations, including the need for biodiversity offsets.
	4. The proposed wildlife corridor is inadequate and narrows to 100 m at one point. The Wadalba Wildlife corridor should serve as an example that shows that inadequate mapping of species beforehand and inadequate corridor width have led to disastrous outcomes for the Powerful Owl and other native species. It is no more than a bush reserve that people use to	- Noted - however the corridor is up to 600m wide in certain places and is suitable for its purpose as a regional corridor.

TRIM doc no.	Issues Raised (Summary)	Response
	 exercise their dogs and engage in other human outdoor pleasure pursuits. Some native fauna will survive but only those that have been able to adapt to the intrusion of humans, the others will have perished or be on the verge. 5. Lake Munmorah was the only lagoon in the Tuggerah Lake system to score an A in the State's recent report on the system's ecological health. This was due, in large part, to it having the least amount of urbanisation around its foreshore. The other lakes in the system rated B's and C's 	 Noted - any future proposals to rezone and/or redevelop land will be required to be supported by a Flooding and Stormwater Assessment.
	Drainage	
	 Drainage will be a huge cost either to the developer or ratepayers with both detention and retention basins required along with gross pollutant traps and swales. 	 Roads and drainage work in new development areas would be provided at the Developer's expense.
	Economy	
	 There is no need for further employments lands at this stage or in the near future as stated in the plan. There is currently excess employment land available in the north of the Central Coast Council area and more would come on line when the Wyong Economic Zone is realised. Hence, not many people living in the new residential areas would be able to work locally; nearly all would have to travel by private car to other areas of the coast, Newcastle or train stations to access employment. This would severely impede and congest traffic along the Pacific Highway north and south. 	 Noted - The proposed employment areas in proximity to the existing and proposed residential areas is intended to provide a high level of employment self-containment for the study area.
29. D13554923	 Electrical Easement (Carters Road, Lake Munmorah) Objects to reference to property (64 Carters Road, Lake Munmorah) as being subject of an electricity easement, precluding possible development. This easement is now vested in Ausgrid who have advised that a large part of the easement is no longer needed and can be extinguished. The easement was originally established for a high voltage transmission line to cater for a possible power station to be located at Pt. Wolstoncroft. This did not eventuate, and the major part of the easement is now defunct. Ausgrid have provided plans which show that the easement should only cover 10 meters either side of the existing 132kv line located on the Carters Fire Trail. It is therefore submitted that most of the property is not impeded, 	- Advice previously received from TransGrid indicates that the full 100m easement, whilst not required at this width at present, will be retained. However, follow up advice was sought in relation to this easement, and TransGrid has advised Council that the unused easement east of Carters Road can be extinguished as TransGrid is unlikely to require transmission lines in this easterly direction in the future. The area previously sterilised from development can now be incorporated into the development areas for the study area. However, formal extinguishment of the easement is still required.

TRIM doc no.	Issues Raised (Summary)	Response
	which would allow residential development as part of Precinct 16, referred to in the North Wyong Shire Structure Plan.	
30. D13554928	 Electrical Easement (Carters Road, Lake Munmorah) Objects to reference to property (64 Carters Road, Lake Munmorah) as being subject of an electricity easement, precluding possible development. This easement is now vested in Ausgrid who have advised that a large part of the easement is no longer needed and can be extinguished. The easement was originally established for a high voltage transmission line to cater for a possible power station to be located at Pt. Wolstoncroft. This did not eventuate, and the major part of the easement is now defunct. Ausgrid have provided plans which show that the easement should only cover 10 meters either side of the existing 132kv line located on the Carters Fire Trail. It is therefore submitted that most of the property is not impeded, which would allow residential development as part of Precinct 16, referred to in the North Wyong Shire Structure Plan. 	Advice previously received from TransGrid indicates that the full 100m easement, whilst not required at this width at present, will be retained. However, follow up advice was sought in relation to this easement, and TransGrid has advised Council that the unused easement east of Carters Road can be extinguished as TransGrid is unlikely to require transmission lines in this easterly direction in the future. The area previously sterilised from development can now be incorporated into the development areas for the study area. However, formal extinguishment of the easement is still required.
31. D13554939	 Electrical Easement (Carters Road, Lake Munmorah) Objects to reference to property (64 Carters Road, Lake Munmorah) as being subject of an electricity easement, precluding possible development. This easement is now vested in Ausgrid who have advised that a large part of the easement is no longer needed and can be extinguished. The easement was originally established for a high voltage transmission line to cater for a possible power station to be located at Pt. Wolstoncroft. This did not eventuate, and the major part of the easement is now defunct. Ausgrid have provided plans which show that the easement should only cover 10 meters either side of the existing 132kv line located on the Carters Fire Trail. It is therefore submitted that most of the property is not impeded, which would allow residential development as part of Precinct 16, referred to in the North Wyong Shire Structure Plan. 	- Advice previously received from TransGrid indicates that the full 100m easement, whilst not required at this width at present, will be retained. However, follow up advice was sought in relation to this easement, and TransGrid has advised Council that the unused easement east of Carters Road can be extinguished as TransGrid is unlikely to require transmission lines in this easterly direction in the future. The area previously sterilised from development can now be incorporated into the development areas for the study area. However, formal extinguishment of the easement is still required.
32. D13554948	 Lakes: 1. Dig a channel between Lake Munmorah & Chain Valley Bay connecting the lake systems. The land values along this channel would pay for the project. 	 Noted. This is not feasible or supported by the Tuggerah Lakes Estuary Management Plan. This issue will be further addressed through development of the Tuggerah Lakes Scoping Study and development of a new Coastal Management Program.

TRIM doc no.	Issues Raised (Summary)	Response
	 Open The Entrance channel, build a sea harbour wall / marina would increase usage and tourism again would pay for the project. 	 The Entrance is not within the Structure Plan study area and is not in the scope of a Structure Plan.
33. D13570432	 Precinct 7 - Chain Valley Bay Roads - Safety/Capacity: 1. The proposed development is inappropriate as Chain Valley Bay Road already experiences considerable congestion due to the high number of lifestyle village residents. The proposed development increases congestion and reduces amenity to existing residents. 	 Noted - any future proposals to rezone and/or redevelop land will be required to be supported by a Traffic Assessment and endorsed by the Roads and Maritime Services.
	 Public Transport: Lacks regular public transport therefore private vehicle use will increase. This will result in increasing carbon emissions. 	 Council has proposed to continue advocating for improved public transport, and has undertaken consultation with Busways to determine how to improve public transport service to the study area.
	Lakes:1. Extra housing will increase contamination of Lake Macquarie with associated run off.	 Noted - any future proposals to rezone and/or redevelop land will be required to be supported by a Flooding and Stormwater Assessment.
	 Economy: The site is most inappropriate because it is remote from employment opportunities. 	 Noted - The proposed employment areas in proximity to the existing and proposed residential areas is intended to provide a high level of employment self-containment for the study area.
	 Community: There no amenities for residents in Chain Valley Bay North. This is the most compelling reason why housing development should not proceed. 	- As part of the exhibition of the Structure Plan, the Plan was forwarded to the NSW Police, Education and Health for comments. State Government agencies are aware that this is an area that is planned for population growth. Council's Social Planning and Open Space and Recreation Units are also actively planning for future facilities for the study area.
34. D13565746	109, 115, 125, 135, 141, 147, 155, 163 Elizabeth Bay Drive, Lake Munmorah Rezoning request:	
	 Land should be removed from the biodiversity corridor. This land does not fit the definition of a biodiversity corridor as provided in the plan. The North Wyong Shire Structure Plan (NWSSP) defines these sites as "Strategically located, constrained sites subject to further investigation and offset 	 The Structure Plan biodiversity mapping does not include an area at the street frontage of properties 109, 115, 125, 135, 141, 147, 155, 163 Elizabeth Bay Drive, Lake Munmorah. This area reflects Council's previous correspondence to landowners that consideration would be given to rezoning of this area of land, subject to any proposed new

TRIM doc no.	Issues Raised (Summary)	Response
	strategies to define conservation requirements and development potential".	residential subdivision being separated from the sensitive vegetation at the rear by a road interface. Multiple Gunbarrel driveways with battle- axe allotments will not be supported.
	 This land is not strategically located to support the movement of fauna as the only movement this land would provide to fauna is on to Elizabeth Bay Drive. The bordering National Park allows for many kilometres of free movement of fauna. 	- The sensitive vegetation at the rear of these properties is subject to the Swamp Sclerophyll Forest of Coastal Floodplains ecologically endangered community and is an important part of the wider north-south corridor, not east-west to Elizabeth Bay Drive.
	 Consideration should be given to including the subject property as being considered for potential rezoning to residential in view of the in-principal agreement of council to rezone this land to residential as outlined in its correspondence of the 22nd February 2011 to Mr Coombs MP. 	 The Structure Plan mapping has been amended to identify the street frontage of properties 109, 115, 125, 135, 141, 147, 155, 163 Elizabeth Bay Drive, Lake Munmorah. This area reflects Council's previous correspondence to landowners that consideration would be given to rezoning of this area of land, subject to any proposed new residential subdivision being separated from the sensitive vegetation at the rear by a road interface. 8 Gunbarrel driveways with multiple battle-axe allotments will not be supported.
	4. Review of the proposed road referred into in the diagram of the 22nd February 2011 to Mr Coombs MP. which seems to have neither beginning or end, is drawn to require the demolition of a \$600,000 home and is of uncertain purpose given the recent construction by the NPWS of a substantial and well-maintained fire trail.	- See above comments.
5. D13652303	Environment	
	 It is extremely important that the areas of bushland both sides east and west of Kanangra Drive leading into Gwandalan and Chain Valley Bay Road should remain untouched. These areas sit in the heart of the green corridor between the Watagan Mountains and Catherine Hill Bay and are an extremely important wildlife habit for numerous species of native birds, wallaby's and other native mammals. I strongly believe this area should be completely protected from urban development for many reasons, particularly for ecological impacts due to loss of valuable native vegetation, wildlife habit and urban pollution. It would be a much more viable and sustainable option for Council to develop already cleared and degraded land rather than destroying healthy ecosystems. 	 Noted. The draft Greater Lake Munmorah Structure Plan aims to provide a firmer boundary for the regional biodiversity corridor, as well as identifying numerous other local corridors for retention. Retention of key habitat and connections is an important outcome of this project.

2. Social Pinpoint Comments

	Specific Area	Issues Raised (Summary)	Response
1.	Precinct 1 - Biodiversity Corridor	 Environment The green corridor is important to the future biodiversity of this area. The native animals that frequent this corridor depend on this area otherwise the link between the coastal regions and the mountain regions will be closed forever. This is a narrow fragile band of land well worthy of our protection. Once it is gone there is no getting it back. 	- Noted and agreed.
2.	Budgewoi	 Roads - Safety/Capacity (Budgewoi) 1. The left hand turn out of Scenic Drive on to Pacific Highway needs to have the power poles moved to allow Scenic Drive to be widened to let the traffic flow onto the Pacific Highway. At the moment there is always a hold up if there are more than 5 cars waiting to proceed to Wyee Road. This is worse in peak hour as the hold up can back up to Wills Road, San Remo. 	- Noted. Feedback will be forwarded to Council's Roads Transport Drainage and Waste Department.
3.	Budgewoi	Roads - Safety/Capacity (Budgewoi) 1. When will Richardson Road be upgraded? - Widened for bus route - Angled parking near Wills Road - Turning width at intersection	 Noted. Feedback will be forwarded to Council's Roads Transport Drainage and Waste Department.
4.	Buff Point	Recreation (Buff Point) 1. Master Locksmiths Access Key (MLAS) required for Buff Point oval.	 Noted. However, this is outside the study area for the Structure Plan. Feedback will be forwarded to Council's Open Space and Recreation Unit.
5.	Precinct 3 - Kingfisher Shores	 Environment Eagles nest located at water's edge opposite Macquarie Shores Village (187 Tall Timbers Road, Doyalson North) 	 Noted - any future proposals to rezone and/or redevelop land will be required to be supported by extensive Flora and Fauna Investigations, including the need for biodiversity offsets.

	Specific Area	Issues Raised (Summary)	Response
6.	Precinct 6 - Kamilaroo Avenue	 Recreation Youth Engagement More timed lights in youth activity areas l.e. skate parks, parks etc. More youth engagement activities and programs specific to the area. Young people need to be better investigated and catered for their needs. 	 Youth Engagement: Noted. Central Coast Council has developed a Draft Youth Strategy and the Central Coast Council's Youth Service's team will be continuing more outreach activities in the North. Comments will be forwarded to Council's Community Planning and Services section for review.
7.	Lake Munmorah	Tourism 1. Signage on the M1 to direct people coming from Sydney to access information centres. For example, the sign on Wallarah Road.	- Signage on the M1 is a matter for the Roads and Maritime Services.
8.	Lake Munmorah	 Recreation (Lake Munmorah) 1. Dogs running lose on the end of the pathway at Kamilaroo Ave, Lake Munmorah needs policing by rangers. 2. Mowing of area at end of pathway and maintenance of tables and chairs is required. 	 Noted. However, this is outside the scope of the Structure Plan. Comments will be forwarded to Council's Community Safety section for review. Noted. However, this is outside the scope of the Structure Plan. Comments will be forwarded to Council's Open Space and Recreation Unit for review.
9.	Precinct 6 - Kamilaroo Avenue	 Environment Need to protect the creek going through Lakeside Leisure Village Kamilaroo Ave and the swamp in the reserve at this site 	 Any future development of Kamilaroo Avenue would be subject to the standard requirement to a prepare stormwater management plan which will include measures to ensure stormwater runoff from the site is maintained at pre-development flows.
10.	Precinct 6 - Kamilaroo Avenue	 Drainage Drainage along proposed Kamilaroo Ave Development is critical to link in with underground creek at 51 Kamilaroo Avenue and swamp in reserve to protect the lake from runoff. 	 Any future development of Kamilaroo Avenue would be subject to the standard requirement to a prepare stormwater management plan which will include measures to ensure stormwater runoff from the site is maintained at pre-development flows.
11.	Precinct 1 - Biodiversity Corridor	Economy 1. Job creation should be a priority.	 Agreed. The draft Structure Plan identifies enough future employment land to accommodate up to 1,651 new jobs in the area.
12.	Munmorah Power Station	 Power Station - Former Munmorah 1. This is an unlined Ash dam that has had asbestos put in it and now leaches into Lake Munmorah. This needs to be filled as before the power station or turned into something good for the Lakes like a monitoring station and breeding area 	 Noted. The owners of the former Munmorah Power Station site are currently preparing a Masterplan for the site, to identify future opportunities both for the community as well as future development opportunities. As part of this process, contamination issues will need to be thoroughly investigated and remediation actions may be required. Public consultation will also be undertaken, to determine what the community would like for the future of this site.

	Specific Area	Issues Raised (Summary)		Response
		for Crustaceans and oysters which will clean the lakes.		
13.	Munmorah Power Station	 Power Station - Former Munmorah 1. Tree Die off from the power station needs to be investigated. Soil and water needs to be tested for heavy metals and returned to how it was before the power station outlet and canal. 	- 1	Noted. See above.
14.	Vales Point Power Station	 Power Station - Vales Point This should not be ash dam this is a natural wetland that reached from the mountains to the sea the ash dam was originally not all of Mannering lake but has grown into this. 	- 1	Noted. However, this is outside the scope of the Structure Plan.
15.		 Lake Quality 1. Letting some fresh Ocean water in here and diverting the unnatural fresh water inflow into a wetland instead of the lake would help here. 	F	Noted. This is not feasible or supported by the Tuggerah Lakes Estuary Management Plan. This issue will be further addressed through development of the Tuggerah Lakes Scoping Study and development of a new Coastal Management Program.
16.	Toukley	 Environment 1. Toukley Wetlands/Budgewoi Road: A Study needs to be done in this area there is a lot that is not known such as which parts have been filled and the Marine life has never been documented. There are Hydroids and sea anemone in the lake here and it is silting up due to unnatural runoff. This area was the original crossing point for the Aboriginals and the early settlers. 	2 (i	Noted. Toukley Wetland is mapped as a Coastal Wetland under the Coastal management SEPP (2018) and the surrounding land supports Coastal Saltmarsh Endangered Ecological Community which affords it protection from development. In addition, Council has nvested in the rehabilitation of foreshore vegetation between Slade Park and Toukley Golf Course as well as the fringes of Toukley wetland. Comments will be forwarded to the relevant Unit of Council for review.
17.	Toukley	 Environment Toukley Golf Course: This area also needs further study as is part of an ancient sand delta this is now the main weed bank in the area fed by pit toilets nutrients and fertilizers from the golf course there is also endangered animals including marine that is not documented. 	- 1	Noted. See above

	Specific Area	Issues Raised (Summary)	Response
18.	Toukley	 Environment Toukley Wetlands: This area also needs to be part of a study this area is Tropical and subtropical forest with many rare and endangered animals this area has been neglected and treated Badly it needs to be protected a few boardwalks through here would equal anything in the country Tourist would come from around the world, at present it is a huge waste and from the environmentalist perspective it is embarrassing for our council and community. 	- Noted. See above
19.	Toukley	 Environment: 1. Toukley Sewerage Treatment Plant needs to be moved to the other side of the lake, further inland away from the lake ocean and wetlands 	- Noted. However, the sewage treatment plant will remain in its current location. In addition to the replacement value of the existing sewage treatment plant (over 30 million dollars) there is also an extensive network of assets which transfer sewage to the existing sewage treatment plant location which would require relocation at significant cost. It is also noted treated effluent from this plant and others is transferred to the Norah Head ocean outfall via a substantial tunnel which commences at the existing sewage treatment plant. The Council's treatment plants operation and effluent quality are monitored and regulated by the New South Wales Environment Protection Agency (EPA). This agency sets the goal posts that Council must achieve with respect to impacts to the environment.
20.	Toukley	Heritage1. Toukley Golf Couse: This area has great historical significance and needs to be documented!	 Noted. However, this is outside the scope of the Structure Plan. Comments will be forwarded to the relevant Unit of Council for review.
21.	Precinct 8 - Northern Lake Munmorah	 Recreation (Lake Munmorah) 1. There is a lack of fitness equipment (moving kind) and children's playground. 	 Noted. The Structure Plan identifies potential locations for new playgrounds to service the growing community. The Structure Plan aims to locate a playground within 400m (as the crow flies) of all residents (existing and future). The play space strategy is also currently being developed. Fitness equipment stations will be installed along the Mannering Park foreshore in July 2019. Feedback will be forwarded to Council's Open Space and Recreation Unit.
22.	Precinct 7 - Chain Valley Bay	 Roads - Safety/Capacity 1. The draft plan is confusing in relation to the proposed extension of Carters Rd to Scaysbrook Ave. No map in either chapter of the plan include 	 There is no road proposed as an extension of Carters Road to Scaysbrook Avenue. Such a road is not supported due to the requirement for any road extension to bisect the regional biodiversity corridor. Alternative road connections have been proposed that do

	Specific Area	Issues Raised (Summary)		Response
		where the proposed road would be located. It is critical to leave the shared path.		not require bisecting of the regional biodiversity corridor, such as Chain Valley Bay Road to Carters Road.
23.	Precinct 7 - Chain Valley Bay	 Economy 1. The Chain Valley Bay Community Centre is located in Scaysbrook Ave. The shops are in Lloyd Ave, not connected with the Centre as stated in the Plan. There is no General Store as stated in the Plan. The owners of 33 years retired last year, the shop was sold but the new owner went out of business. This is a great pity. 		No reference to the Community Centre being connected to the Neighbourhood Centre could be found within the document. Council is aware that these are separately located. Reference to the general store will be removed from the Structure Plan.
24.	Precinct 6 - Kamilaroo Avenue	 Roads - Condition: 1. Kamilaroo Road condition is bad, no drainage provided. Concerned about the extension of Saliena Avenue to Kamilaroo Road and the extra traffic this will bring. 		Noted. Any future extension of Saliena Avenue to Kamilaroo Road will need to consider the existing road condition and be coordinated with any upgrades deemed necessary.
25.	Precinct 9 - Southern Lake Munmorah	 Roads - Condition: 1. Roads are badly maintained, and drainage is terrible - drainage ditches are a hazard. 	-	Noted. However, this is outside the scope of the Structure Plan. Feedback will be forwarded to Council's Roads Transport Drainage and Waste Department.
26.	Lake Munmorah	 Roads - Safety/Capacity 1. Anthony Street needs to be signposted and some traffic management needs to be implemented, as this street is used as a thoroughfare. 	-	Noted. Feedback will be forwarded to Council's Roads Transport Drainage and Waste Department.
27.	Precinct 4 - Sportsground	Recreation 1. Skate park location is not safe for access from the shopping centre. Will need some sort of crossing provided to ensure people get across Tall Timbers Road safely. Fencing is required to ensure no access to the highway.		Noted. Site was selected due to good passive surveillance opportunities as well as its vicinity to local shops. The proposed design will encourage users to use the signalised crossing at the end of Tall Timbers Rd. It will also use physical barriers, such as fencing and planting, to prevent access directly onto Tall Timbers Rd from the reserve. Feedback will be forwarded to Council's Open Space and Recreation Unit.
28.	Budgewoi	Roads - Safety/Capacity 1. Intersection needs give way line marking. Diamond Head Drive road condition. Split road safety improvements.	-	Noted. However, this is outside the scope of the Structure Plan. Feedback will be forwarded to Council's Roads Transport Drainage and Waste Department.
29.	Precinct 9 - Southern Lake Munmorah	 Recreation Parcel of land at bottom of Rosemount Ave, Lake Munmorah. Currently bush, what is Council's plans for this land? 	-	The Structure Plan does not propose any change of use for this site.

	Specific Area	Issues Raised (Summary)		Response
30.	Munmorah Power Station	Environment 1. The area extending from the Doyalson Link Road, across the highway and into the power station land is absolutely key to long term conservation and wildlife protection. This whole area needs to have minimal future development and be rezoned to facilitate conservation and acquisition where reasonable.	_	Noted. However, this is outside the Structure Plan study area.
31.	Precinct 7 - Chain Valley Bay	 Roads – Condition (Chain Valley Bay): Scaysbrook Ave (South) near Chain Valley Bay Community Hall- sink hole in the road was repaired, but is sinking again - what is happening? 	_	Noted. However, this is outside the scope of the Structure Plan. Feedback will be forwarded to Council's Roads Transport Drainage and Waste Department.
32.	Toukley	Recreation (Toukley) 1. I want to thank the Council for the pathway in Peel Street, Toukley and Robert Barwick who liaised with the residents in Peel Street and after 48 years I walk nearly daily.	-	Noted. However, this is outside the Structure Plan study area. Feedback will be forwarded to Council's Roads Transport Drainage and Waste Department.
33.	Toukely	 Content of the second se	-	Noted. However, this is outside the Structure Plan study area. Feedback will be forwarded to Council's Open Space and Recreation Unit.
34.	Toukley	 Roads - Safety/Capacity (Toukley) 1. Rowland Terrace & Peel Street, Toukley - curve speed limit. Vehicles park around the intersection blocking views for motorists exiting Rowland Terrace. 2 collisions since installation of pathways (head on collisions). 	-	Noted. However, this is outside the Structure Plan study area. Feedback will be forwarded to Council's Roads Transport Drainage and Waste Department.
35.	Precinct 6 - Kamilaroo Avenue	 Roads - Safety/Capacity (Lake Munmorah) Colongra Bay Road is dangerous and needs improvement. The portion of Colongra Bay Road that extends to the boat ramp is unsafe and needs a give way sign. 	-	Noted. However, this is outside the scope of the Structure Plan. Feedback will be forwarded to Council's Roads Transport Drainage and Waste Department.
36.	Lake Munmorah	 Roads - Safety/Capacity (Lake Munmorah) 1. Kamilaroo Road extension to Saliena Avenue is supported. 	-	Noted and agreed.

	Specific Area	Issues Raised (Summary)	Response
37.	The Entrance	 Environment Wilfred Barrett Drive, The Entrance: Why doesn't Council plant some feature trees to give interest to the whole area. Where are the avenues and boulevards that give each street and region it's distinct identity? There's no character to the suburbs, it's all boring! 	 Noted and agreed. However, this is outside the Structure Plan study area. Feedback will be forwarded to Council's Environmental Strategies Section for potential incorporation into the Greener Places plan.
38.	Precinct 9 - Southern Lake Munmorah	 Roads - Condition (Lake Munmorah): 1. I would like to know when kerb and guttering will be installed. Houses two doors up from roundabout are having it done with the installation of the roundabout. Why can't council do the whole street? 	 Noted. However, this is outside the scope of the Structure Plan. Feedback will be forwarded to Council's Roads Transport Drainage and Waste Department.
39.	Precinct 10 - Schools	 Roads - Safety/Capacity (Lake Munmorah) Carters Road - Convert grass area (massive area unused) into a well needed parking area drop off zone for public and high school. 	 Noted. However, this is outside the scope of the Structure Plan. Feedback will be forwarded to Council's Roads Transport Drainage and Waste Department. Interim works on Carters Road are currently being developed by Council and include: Widening of the road pavement and installation of kerb and gutter and footpath to the eastern side of Carters Road, opposite St Brigid's Catholic College. Concept plans for a new car park on the existing grassed area at the frontage to Lake Munmorah High School. Improvements to line marking and signage within Carters Road.
40.	San Remo	 Roads - Safety/Capacity Goorama Avenue, San Remo - I would like something done to stop hoons and idiots from using the new 'traffic calming' roadworks all along Goorama Avenue as their personal speedway and burn-out track, they start at either the Emu Drive intersection or the Richardson Road intersection and see how long they can burn out or do donuts on the roundabouts - they have increased 100 fold since the new roadworks have been finished. Its got to stop before someone innocent is hurt or killed! Rerouting traffic through Yuruga Road? 	 Noted. However, this is outside the scope of the Structure Plan. Feedback will be forwarded to Council's Roads Transport Drainage and Waste Department.

	Specific Area	Issues Raised (Summary)	Response
41.	San Remo	Roads - Safety/Capacity 1. Yuruga Road, San Remo needs to be joined to Wills Road to create a quicker alternative route than going through San Remo itself. The majority of the traffic that goes along Goorama Avenue is headed to either Budgewoi or Lake Munmorah/Wyee and prefer to go this way than to fight trying to get into lanes once you join the Link Road. This puts a load of unnecessary traffic flooding past the Primary and High Schools and increases the risks of someone getting injured or killed, it's only a matter of time.	- Noted. However, this is outside the scope of the Structure Plan. Feedback will be forwarded to Council's Roads Transport Drainage and Waste Department.
42.	Precinct 7 - Chain	Roads - Condition:	
	Valley Bay	 Needs kerb and guttering in all streets in Chain Valley Bay south 	 Noted. However, this is outside the scope of the Structure Plan. Feedback will be forwarded to Council's Roads Transport Drainage and Waste Department.
43.	Norah Head	Recreation The latest upgrade to the Norah Head boat ramp was a complete failure. It only served to accumulate more sand off the end of the ramp resulting in a continual train of vehicles becoming bogged at low tide and did nothing to reduce the impact of waves breaking up the ramp at high tide. Where is the break wall? Do we really have to wait for someone to be maimed, or worse, before action is taken to fix this embarrassment to locals and tourists alike. 	
44.	Lake Munmorah	 Flooding 1. I am concerned about council's projected 'flood zones' due to future climate changesthis opens up massive rate rises for supposed mitigation programs. I live on a hill and the flood zone will not affect me - but if my street is designated flood prone the rate rises will affect me. How will council avoid unnecessary rate rises to unaffected residents? 	- The Flood Mapping provided in the Structure Plan is the best available information that Council currently holds. It is Council's responsibility to utilise best available information when preparing plans such as this Structure Plan, in order to avoid making recommendations that are inappropriate for the true constraints applicable to certain land.
	Budgewoi	Lakes	

	Specific Area	Issues Raised (Summary)	Response
		 Sailing club waters need a refreshing look (removal of weed) to make it more inviting to fish, prawn and swim in. 	 Noted. However, this is outside the scope of the Structure Plan. Feedback will be forwarded to Council's Natural and Environmental Assets Unit.
46.	Budgewoi	Recreation 1. The boat ramp/ wharf is a great addition to Budgewoi. This area looks smarter as well as more inviting to tourist. Unfortunately, the water ways are not inviting to swim in and I hope this can be looked at.	 Noted. However, this is outside the scope of the Structure Plan. Feedback will be forwarded to Council's Natural and Environmental Assets Unit.
47.	Budgewoi	 Environment Poor mowing practices: If habitat information boards were present along the shoreline it would make sense to inform residents who back onto Budgewoi Lake to leave some natural vegetation on the banks of the lake whenever mowing and to use a catcher. They need to know that this allows for protection of baby birds etc as well as stopping unwanted rubbish from entering the lake. 	 Noted. However, this is outside the scope of the Structure Plan. Feedback will be forwarded to Council's Natural and Environmental Assets Unit.
48.	Lake Munmorah	Environment 1. This is a beautiful walk full of animal sounds and sights. This is a credit to the council.	 Noted. However, this is outside the scope of the Structure Plan. Feedback will be forwarded to Council's Natural and Environmental Assets Unit.
49.	San Remo	Recreation 1. Concerns about the future of the BMX track.	 Noted. The owners of the former Munmorah Power Station site are currently preparing a Masterplan for the site, to identify future opportunities both for the community as well as future development opportunities. As part of this process, recreation issues will need to be thoroughly investigated and planned. Public consultation will also be undertaken, to determine what the community would like for the future of this site.
50.	San Remo	 Recreation There needs to be a footpath for pedestrians and school children, this is a major safety issue. I can't let my kid ride to school as cars often speed up and down and there and there is no path. Children have to walk on the road as cars often block the verge and you have a pram it is impossible to walk on the verge. 	 Noted and agreed. However, this is outside the Structure Plan study area. Feedback will be forwarded to Council's Pathways and Road Inventory Assets Section.

	Specific Area	Issues Raised (Summary)	Response
51.	Precinct 9 - Southern Lake Munmorah	Roads - Condition: 1. General state of roads is terrible.	 Noted. However, this is outside the scope of the Structure Plan. Feedback will be forwarded to Council's Roads Transport Drainage and Waste Department.
52.	Lake Munmorah	Roads - Safety/Capacity 1. Elizabeth Bay Road/Carters Road intersection: Left hand turn land is combined with the straight- ahead lane, which leads to increased wait time during school precinct peak times. There is room for a separate left turn lane at this location, why not fix?	 Elizabeth Bay Road/Carters Road intersection: Noted. However, this is outside the scope of the Structure Plan. Feedback will be forwarded to Council's Roads Transport Drainage and Waste Department.
53.	Precinct 9 - Southern Lake Munmorah	Recreation 1. Lake Munmorah shared pathway: Should be extended to Budgewoi.	 Noted and agreed. However, this is outside the scope of the Structure Plan. Feedback will be forwarded to Council's Pathways and Road Inventory Assets Section.
54.	Precinct 9 - Southern Lake Munmorah	Rezoning request Large properties on Elizabeth Bay Road should be identified for rezoning to allow low density residential subdivision. 	 Noted. The Structure Plan mapping identifies a future potential residential development area at the street frontage of properties 109, 115, 125, 135, 141, 147, 155, 163 Elizabeth Bay Drive, Lake Munmorah. This area reflects Council's previous correspondence to landowners that consideration would be given to rezoning of this area of land, subject to any proposed new residential subdivision being separated from the sensitive vegetation at the rear by a road interface. Multiple Gunbarrel driveways with battle-axe allotments will not be supported.
55.	Precinct 8 - Northern Lake Munmorah	Recreation 1. Tall Timbers Road - Extension of pathway from Macquarie Shores Village to Kingfisher Shores i.e. Lakeshore Ave? Will it happen to provide a link to the shops and Pacific Hwy? When?	 The Structure Plan identifies a future pathway connection to Kingfisher Shores from Tall Timbers Road. Tall Timbers Road already has a pathway therefore connecting to this pathway will provide a link to the shopping centre and Pacific Highway. However, funding of this future pathway needs to be sourced.
56.	Noraville	Roads - Safety/Capacity 1. Speed in Irene Pde is a problem.	 Noted. However, this is outside the scope of the Structure Plan. Feedback will be forwarded to Council's Roads Transport Drainage and Waste Department.
57.	Blue Haven	Recreation 1. Blue Haven Oval could be amazing, a lot of people use it, but the tennis court is run down and the skate area was not designed by a rider/ skater.	 Noted and agreed. Blue Haven tennis courts are currently being upgraded (new fencing, court surface and drainage upgrade). Feedback will be forwarded to Council's Open Space and Recreation Unit.
58.	Blue Haven	Lakes	

	Specific Area	Issues Raised (Summary)	Response
		 Dead lake they call it. Open up the lake to the ocean again. 	 Noted. However, this is outside the scope of the Structure Plan. Feedback will be forwarded to Council's Natural and Environmental Assets Unit.
59.	Precinct 8 - Northern Lake Munmorah	 Environment 1. Concerned about potential for loss of biodiversity on the site to the east of Kangaroo Avenue. Heavily vegetated land with abundant wildlife - birds, wallabies, snakes. Maintain biodiversity corridor behind Kangaroo - buffer between Kangaroo and Carters. 	 Noted - any future proposals to rezone and/or redevelop land will be required to be supported by extensive Flora and Fauna Investigations, including the need for biodiversity offsets.
60.	Precinct 8 - Northern Lake Munmorah	 Transport Kangaroo/Pacific Hwy intersection should be signalised - 3pm peak unbearable. 	 Noted. However, the alignment of the Kangaroo Avenue/Boronia Road/Pacific Highway intersection (particularly the width of the median verge) will make signalisation of the intersection problematic. Feedback will be forwarded to Council's Roads Transport Drainage and Waste Department.
61.	Precinct 8 - Northern Lake Munmorah	Economy 1. Expansion of Lake Munmorah local centre- needs growth already busy.	- The site is already zoned to enable expansion of the shopping centre.
62.	Lake Munmorah	 Lakes The lake needs as much support as possible to rejuvenate it, make it clean and bring it back to a state where it is safe for human use and the ecosystem can thrive. It will take cooperation and coordination with State government. Urgent. Please address! 	 Noted. The Tuggerah Lakes Estuary Management Plan provides the strategic direction for managing the estuary. Since 2008, Council has received \$26.25 million in Federal Grant funding to implement the plan. This has resulted in improved water quality in several locations. A map of projects is available on Council's website and water quality data is presented through annual Waterway Report Cards. https://www.centralcoast.nsw.gov.au/environment/coastlines/estuaries-lagoons-and- wetlands/tuggerah-lakes-estuary Feedback will be forwarded to Council's Natural and Environmental Assets Unit.
63.	Precinct 9 - Southern Lake Munmorah	 Recreation Aged pedestrians have to risk traffic by walking on side of road to get from Parktrees Village to Elizabeth Bay Drive. Surely our lives are worth the few thousand dollars a walk way would cost. 	 A signalised intersection is currently being designed for Chain Valley Bay Road/Pacific Highway intersection. This will incorporate a signalised pedestrian crossing. Further, a shared pathway along the road frontage north-side of the Pacific Highway from Parktrees Village has a proposed shared pathway. This will improve access.
64.	Precinct 9 - Southern Lake Munmorah	 Recreation Patrick Kelly park needs footpaths for easier access for parents with prams and kids with bikes. The trees and shrubs along the edge of the road should be removed and tidied to clean up the 	 The Structure Plan proposes a footpath for Clarence Street to improve accessibility. Feedback will be forwarded to Council's Pathways and Road Inventory Assets Section.

	Specific Area	Issues Raised (Summary)	Response
		appearance. It's impossible to push a stroller safely as it is let alone gain access to the park without tripping on exposed tree roots and uneven dirt paths	
65.	Precinct 9 - Southern Lake Munmorah	Flooding 1. Beronia + Agatha Ave (overland flow paths/drainage) + Allistar Ave. Mapping not accurate	 The Flood Mapping provided in the Structure Plan is the best available information that Council currently holds. It is Council's responsibility to utilise best available information when preparing plans such as this Structure Plan, in order to avoid making recommendations that are inappropriate for the true constraints applicable to certain land.
66.	Munmorah Power Station	 Munmorah Power Station Asbestos drainage from former Munmorah Power Station. 	 Noted. The owners of the former Munmorah Power Station site are currently preparing a Masterplan for the site, to identify future opportunities both for the community as well as future development opportunities. As part of this process, contamination issues will need to be thoroughly investigated and remediation actions may be required. Public consultation will also be undertaken, to determine what the community would like for the future of this site.
67.	Precinct 2 - Employment Lands	Economy 1. Employment lands - what type of employment? why in the corridor area?	 There is no employment lands proposed within the biodiversity corridor area. Employment Lands are defined by the NSW Government as those lands "zoned for industrial or similar purposes in planning instruments. They are generally lower density employment areas containing concentrations of businesses involved in: manufacturing; transport and warehousing; service and repair trades and industries; integrated enterprises with a mix of administration, production, warehousing, research and development; and urban services and utilities".
68.	Precinct 10 - Schools	Roads - Safety/Capacity 1. Summerland Point development + road connection to Chain Valley Bay - Possibility for formalisation of informal road to connect to Pacific Highway.	 Summerland Point development + road connection to Chain Valley Bay: The Structure Plan identifies this road as an action to pursue with the National Parks and Wildlife Service.
69.	Lake Munmorah	Roads - Safety/Capacity 1. Carters Road improvements required to keep the children safe.	 Noted. Feedback will be forwarded to Council's Roads Transport Drainage and Waste Department. Interim works on Carters Road are currently being developed by Council and include: Widening of the road pavement and installation of kerb and gutter and footpath to the eastern side of Carters Road, opposite St Brigid's Catholic College.

	Specific Area	Issues Raised (Summary)	Response
70.	Lake Munmorah	Roads - Safety/Capacity	 Concept plans for a new car park on the existing grassed area at the frontage to Lake Munmorah High School. Improvements to line marking and signage within Carters Road.
		 Chain Valley Bay Road/Pacific Highway intersection: Residents accessing Park Trees Village are required to undertake a U-turn at the Chain Valley Bay Road/Pacific Highway intersection with high speed traffic in the area. Can it be improved? 	- Chain Valley Bay Road/Pacific Highway intersection: A signalised intersection is currently being designed for Chain Valley Bay Road/Pacific Highway intersection.
71.	Lake Munmorah	 Roads - Safety/Capacity 1. Chain Valley Bay Road/Pacific Highway intersection: Inadequate turning lane for residents exiting Chain Valley Bay Road onto Pacific Hwy - only a holding lane at the moment. 	 Chain Valley Bay Road/Pacific Highway intersection: A signalised intersection is currently being designed for Chain Valley Bay Road/Pacific Highway intersection.
72.	Gwandalan	Roads – Condition 1. Drainage concerns adjacent to 28 Collendina Road, Gwandalan. When will Kerb and Guttering be provided?	 Noted. However, this is outside the scope of the Structure Plan. Feedback will be forwarded to Council's Roads Transport Drainage and Waste Department.
73.	Precinct 8 -	Environment	
	Northern Lake Munmorah	 Our property backs onto Joeys Reserve which all of the people on that side have maintained for many years. There have been colonies of small birds, zebra finches and blue wrens which are slowly regenerating after the bushfires of a few years ago. 	 Noted - any future proposals to rezone and/or redevelop land will be required to be supported by extensive Flora and Fauna Investigations, including the need for biodiversity offsets.
74.	Lake Munmorah	Environment	
		 Biodiversity Corridor Map - structure plan map shows proposed residential in the biodiversity corridor. 	 The draft Greater Lake Munmorah Structure Plan does not propose development within the biodiversity corridor. The draft GLMSP is a great opportunity to provide firmer boundaries around the biodiversity corridor, building on the work of the North Wyong Shire Structure Plan.

	Specific Area	Issues Raised (Summary)		Response
75.	Precinct 7 - Chain Valley Bay	Rezoning request Portion 426 Kariola Street, Chain Valley Bay should be added to the structure plan for future residential development. 	-	Noted and agreed. The site (Lot 426 DP755266) has now been identified as a logical extension to the residential area of Chain Valley Bay, and the Lakeside Lifestyle Community at 60 Findlay Avenue, Chain Valley Bay. It is noted that land immediately to the north is owned by the National Parks and Wildlife Service and is an important connection to the Lake. An area of EEC (Subtropical Coastal Floodplain Forest of the NSW North Coast Bioregion) is located within the north of the subject site (Lot 426 DP755266) and should be retained to provide a wider biodiversity corridor to the Lake.
76.	Precinct 7 - Chain Valley Bay	 Roads - Safety/Capacity 1. We need a better road system to Gwandalan and Summerland Point - Please remember Chain Valley Bay doesn't have shops or a club. 	-	Noted. The Structure Plan identifies the formalisation of the connector road from Kanangra Drive to Chain Valley Bay Road as an action to pursue with the National Parks and Wildlife Service.
77.	Precinct 9 - Southern Lake Munmorah	Roads - Safety/Capacity 1. Intersection upgrade required at Pacific Highway/Kangaroo Drive. Left in left out.	-	Noted. However, the alignment of the Kangaroo Avenue/Boronia Road/Pacific Highway intersection (particularly the width of the median verge) will make signalisation of the intersection problematic. Feedback will be forwarded to Council's Roads Transport Drainage and Waste Department.
78.	Precinct 9 - Southern Lake Munmorah	Recreation 1. Existing skate park needs to be retained. Has been built by the community	-	Noted. The skate park strategy is currently being developed, however a current resolution of Council states that the old skate park will be removed. Feedback will be forwarded to Council's Open Space and Recreation Unit.
79.	Precinct 1 - Biodiversity Corridor	Environment1. Generally supportive of the structure plan and what it is trying to achieve	-	Noted and Council appreciates the positive feedback.
80.	Budgewoi	Recreation 1. A safe bicycle crossing of the lake is missing!	-	Noted. The Structure Plan does not identify a lake crossing due to prohibitive construction costs. Feedback will be forwarded to Council's Pathways and Road Inventory Assets Section.
81.	Precinct 9 - Southern Lake Munmorah	Roads – Condition 1. Roads are badly maintained, and drainage is terrible.	-	Noted. However, this is outside the Structure Plan study area. Feedback will be forwarded to Council's Roads Transport Drainage and Waste Department.
82.	Precinct 9 - Southern Lake Munmorah	 Environment Air quality: Dust in local area is an issue. Concerned about the Wallarah 2 Coal Mine. Is this an open cut mine? Dust impacts will worsen. 	-	Noted. However, this is outside the scope of the Structure Plan. Feedback will be forwarded to Council's Environmental Strategies Section.

	Specific Area	Issues Raised (Summary)		Response
83.	Precinct 9 - Southern Lake Munmorah	Lakes 1. The lakes smell, and the sludge is awful. All lakes need to be opened up for flushing. Is there any flushing planned for either Lake Munmorah or Lake Budgewoi?	-	Noted. However, this is outside the scope of the Structure Plan. Feedback will be forwarded to Council's Natural and Environmental Assets Unit.
84.	Precinct 7 - Chain Valley Bay	Recreation 1. Need a public toilet at end of Mulloway Rd extension to pier.	-	Noted. However, this is outside the scope of the Structure Plan. Feedback will be forwarded to Council's Open Space and Recreation Unit.
85.	Lake Munmorah	Lakes 1. Install a huge stormwater pipe from the ocean to Elizabeth Bay with an open/close valve - open on high tide, close near low tide - this would flush the lake to the Entrance.	_	Noted. However, this is outside the scope of the Structure Plan. Feedback will be forwarded to Council's Natural and Environmental Assets Unit.
86.	Toukley	Recreation 1. Finish cycleway between Toukley and the Entrance	-	Noted. However, this is outside the scope of the Structure Plan. Feedback will be forwarded to Council's Pathways and Road Inventory Assets Section.
87.	Budgewoi/Buff Point	Roads – Condition 1. More kerb and gutter around Buff Point and Budgewoi	_	Noted. However, this is outside the Structure Plan study area. Feedback will be forwarded to Council's Roads Transport Drainage and Waste Department.
88.	Precinct 6 - Kamilaroo Avenue	Roads - Safety/Capacity 1. Support extension of Kamilaroo Road to Saliena Avenue. Required for emergency egress.	-	Noted and Council appreciates the positive feedback. Feedback will be forwarded to Council's Roads Transport Drainage and Waste Department.
89.	Precinct 3 - Kingfisher Shores	 Environment Precinct 3 proposal for 508 lots at Kingfisher Shores. I have concerns that this development in its current size will have a significant impact on local fauna, in particular bird life. We have many varieties of bird life including frog-mouth owls, parakeets, kingfishers and other native wildlife etc. 	-	Noted – any future proposals to rezone and/or redevelop land will be required to be supported by extensive Flora and Fauna Investigations, including the need for biodiversity offsets.
90.	Precinct 3 - Kingfisher Shores	 Drainage Stormwater run-off blocks roadway at junction of Lakeshore Ave and Tall Timbers Drive - can it be graded, or drainage provided. 	-	Noted. However, this is outside the Structure Plan study area. Feedback will be forwarded to Council's Roads Transport Drainage and Waste Department.
91.	Precinct 3 - Kingfisher Shores	Recreation		

	Specific Area	Issues Raised (Summary)		Response
		 Kingfisher Shores - Need new or updated play equipment at local park for older children 		Noted. However, this is outside the scope of the Structure Plan. Feedback will be forwarded to Council's Open Space and Recreation Unit.
92.	Lake Munmorah	 Recreation Create a sealed pathway from Lakeshore Ave, Kingfisher Shoes to Lake Macquarie foreshore. This will allow access of small boats/kayaks to access L/M waterway. 		Noted. However, this is outside the scope of the Structure Plan. Feedback will be forwarded to Council's Pathways and Road Inventory Assets Section.
93.	Precinct 3 - Kingfisher Shores	 Heritage Aboriginal sacred sites must be preserved in the area, together with the small amount of virgin bushland that is left to protect the local flora and fauna. 		Noted - any future proposals to rezone and/or redevelop land will be required to be supported by extensive Flora and Fauna Investigations, including the need for biodiversity offsets. Heritage Impact studies will also be required where deemed relevant.
94.	Precinct 6 - Kamilaroo Avenue	 Flooding Concerned about the flood mapping contained within the draft Structure Plan. 	,	The Flood Mapping provided in the Structure Plan is the best available information that Council currently holds. It is Council's responsibility to utilise best available information when preparing plans such as this Structure Plan, in order to avoid making recommendations that are inappropriate for the true constraints applicable to certain land.
95.	Precinct 9 - Southern Lake Munmorah	Roads - Safety/Capacity 1. Acacia Avenue/Colongra Bay Road - headwall at left turn into Colongra Bay Road is an issue.		Noted. However, this is outside the Structure Plan study area. Feedback will be forwarded to Council's Roads Transport Drainage and Waste Department.
96.	Precinct 6 - Kamilaroo Avenue	Roads – Condition 1. Potholes on Colongra Bay Road at intersection.	-	Noted. However, this is outside the Structure Plan study area. Feedback will be forwarded to Council's Roads Transport Drainage and Waste Department.
97.	Precinct 6 - Kamilaroo Avenue	 Roads - Safety/Capacity Pacific Hwy/Colongra Bay Rd intersection - left turn from south-bound Pacific Highway turning movements concern. Can it be widened? 		Noted. However, this is outside the Structure Plan study area. Feedback will be forwarded to Council's Roads Transport Drainage and Waste Department.
98.	Precinct 9 - Southern Lake Munmorah	RecreationProvide drinking water and amenities building for the netball courts on Colongra Bay Road.		Noted. However, this is outside the scope of the Structure Plan. Feedback will be forwarded to Council's Open Space and Recreation Unit.
99.	Norah Head	Recreation 1. Pathways linking Canton Beach to Norah Head are lacking. Both very popular spots for tourists and locals. Could reduce cars, improve public		Noted. However, this is outside the Structure Plan study area. Feedback will be forwarded to Council's Pathways and Road Inventory Assets Section.

	Specific Area	Issues Raised (Summary)		Response
		health and increase tourism if similar style to Newcastle Anzac walk linking Soldiers to Canton.		
100.	Budgewoi	Recreation 1. No pathway linking Jenny Dixon Beach to anything.	-	Noted. However, this is outside the Structure Plan study area. Feedback will be forwarded to Council's Pathways and Road Inventory Assets Section.
101.	Norah Head	 Roads – Condition 1. Kerbs and guttering please. Poor drainage throughout Noraville and inconsistent from street to street. 	-	Noted. However, this is outside the Structure Plan study area. Feedback will be forwarded to Council's Roads Transport Drainage and Waste Department
102.	Lake Munmorah	Lakes 1. Needs another opening to the lakes system here!! This will help to flush the lakes out, which is desperately needed.	_	Noted. This is not feasible or supported by the Tuggerah Lakes Estuary Management Plan. This issue will be further addressed through development of the Tuggerah Lakes Scoping Study and development of a new Coastal Management Program. Feedback will be forwarded to Council's Natural and Environmental Assets Unit.
103.	Lake Munmorah	 Lakes We need to open the lake up to the ocean at this end on the lakes system, at least then we could get some water flow & better movement at the top end of the lakes 	-	Noted. See above.
104.	Budgewoi	Recreation 1. Budgewoi Masterplan - what's happening?	-	Noted. However, this is outside the Structure Plan study area. Feedback will be forwarded to Council's Open Space and Recreation Unit.
105.	Budgewoi	 Roads – Condition There is very little kerb and guttering in the area. It would be much more attractive, functional and engender more pride in the local area to have kerb and guttering. 	-	Noted. However, this is outside the Structure Plan study area. Feedback will be forwarded to Council's Roads Transport Drainage and Waste Department Recreation
106.	Lake Munmorah	 Recreation 1. More footpaths would also add to this and be appreciated, enabling everyone (parents with prams, the elderly, people in wheelchairs etc) to use the beautiful outdoor spaces we have. 	-	Noted. However, this is outside the Structure Plan study area. Feedback will be forwarded to Council's Pathways and Road Inventory Assets Section.
107.	Budgewoi	Recreation 1. There is no proper footpath linking one side of Budgewoi to the other. People on the Lakes Beach side of Budgewoi must walk along a dirt	-	Noted. However, this is outside the Structure Plan study area. Feedback will be forwarded to Council's Pathways and Road Inventory Assets Section.

	Specific Area	Issues Raised (Summary)		Response
		track to access the shopping centre on the other side.		
108.	Lake Munmorah	Environment1. Please stop the motorbikes destroying our local bush	-	Council undertakes a large amount of works to restrict motorised bikes from accessing and damaging bushland. Feedback will be forwarded to Council's Natural and Environmental Assets Unit.
109.	Precinct 8 - Northern Lake Munmorah	 Environment The large power lines along Tall Timbers Rd are painted green to blend in with the nature strip. If the all the trees are removed the power lines and large poles will become an eyesore. I suggest some trees remain along the road side to maintain the illusion and draw attention away from the power lines. 	-	Noted and agreed. The Structure Plan identifies Tall Timbers Road as a future candidate for street tree plantings. Feedback will be forwarded to Council's Environmental Strategies Section for potential incorporation into the Greener Places plan.
110.	Precinct 10 - Schools	 Recreation 1. I would suggest a sports oval for the area. A place for soccer or football training for the kids, sports carnivals for local schools or even a space for weekend markets to be held. 	_	Noted. The Structure Plan identifies an expansion of the existing Gumbuyah Oval to cater for additional sporting activities. Feedback will be forwarded to Council's Open Space and Recreation Unit.
111.	Precinct 10 - Schools	 Roads - Safety/Capacity Carters Road - Right hand turning lane must be extended. Traffic turning right at lights blocks the second lane causing congestion. Extended the length of the right-hand turning lane so traffic doesn't bottleneck during peak hour traffic. 	-	Noted. Feedback will be forwarded to Council's Roads Transport Drainage and Waste Department.
112.	Precinct 8 - Northern Lake Munmorah	Drainage 1. Wallaby Road - Drainage concerns stormwater comes down driveway - ankle deep.	-	Noted. Feedback will be forwarded to Council's Roads Transport Drainage and Waste Department.
113.	Lake Munmorah	 Drainage 1. The Kangaroo St, Wallaby Road etc. subdivision has no kerb and gutter and one stormwater drain to drain it. This intersects at our home and water has flooded our driveway for years. I have cleaned up the gravel leading into my property until then. When will Kerb and Guttering be provided to Wallaby Road. 	-	Noted. However, this is outside the scope of the Structure Plan. Feedback will be forwarded to Council's Roads Transport Drainage and Waste Department.

	Specific Area	Issues Raised (Summary)		Response
114.	Lake Munmorah	Maintenance 1. Mowing of Joey's Reserve behind Wallaby Road was promised - doesn't happen.		Noted. However, this is outside the scope of the Structure Plan. Feedback will be orwarded to Council's Natural and Environmental Assets Unit.
115.	Lake Munmorah	Roads 1. If a road is constructed along the fire trail behind Joeys Reserve or Wallaby road is extended to Chain Valley Bay traffic from Carters Rod will ruin the amenity that we purchased 25 years ago - peace and guiet.	- 1	Noted. No road is proposed at present.
116.	Toukley	Recreation 1. Toukley Golf Course - Sand berm behind cycleway, boardwalk into wetlands Werepi St Boardwalk across wetland - More access to foreshore along shared path Give way line marking.		Noted. However, this is outside the Structure Plan study area. Feedback will be forwarded to Council's Pathways and Road Inventory Assets Section.
117.	Summerland Point and Gwandalan	Roads - Safety/Capacity 1. Connections from Gwandalan to Lake Munmorah need improving.	k	Noted. The Structure Plan identifies the formalisation of the connector road from Kanangra Drive to Chain Valley Bay Road as an action to pursue with the National Parks and Wildlife Service.
118.	Lake Munmorah	Roads - Safety/Capacity 1. Carters Road - Widen the undeveloped side. - Upgrade in front of the school.	f	Noted. However, this is outside the scope of the Structure Plan. Feedback will be forwarded to Council's Roads Transport Drainage and Waste Department. Interim works on Carters Road are currently being developed by Council and include: Widening of the road pavement and installation of kerb and gutter and footpath to the eastern side of Carters Road, opposite St Brigid's Catholic College. Concept plans for a new car park on the existing grassed area at the frontage to Lake Munmorah High School. Improvements to line marking and signage within Carters Road
119.	Lake Munmorah	 Roads – Condition 1. Roads in general Gwandalan/Lake Munmorah area are poor. Some potholes are repaired but the adjacent holes are not. 		Noted. However, this is outside the scope of the Structure Plan. Feedback will be forwarded to Council's Roads Transport Drainage and Waste Department.
120.	Summerland Point/Gwandalan	Servicing 1. It is understood that there is proposal to develop this area with an additional 400 properties and a		

	Specific Area	Issues Raised (Summary)	Response
		retirement village. Could you please advise what plans are in place to ensure security of water supply and to the residents of Summerland Point and Gwandalan. Also, will the existing sewage treatment plant be able to handle the additional loads as a result of this development.	 Council's Water and Sewer Department carefully monitor the capacity of Council's service infrastructure. Servicing of any proposed development is required to be considered as part of the Development Application process.
121.	Lake Munmorah	Recreation	
		 The shared pathway is flooding along Pacific Hwy/Tall Timbers Road towards Carters Road. 	 Noted. However, this is outside the scope of the Structure Plan. Feedback will be forwarded to Council's Pathways and Road Inventory Assets Section.
122.	Lake Munmorah	Public transport	
		 Where are the free buses that the State Government provides to Busways? 	 Noted. However, this is outside the scope of the Structure Plan. Feedback will be forwarded to Busways.
123.	Lake Munmorah	Lakes	
		 The lakes smell. A wrack machine has not been seen at Buff Point for 2 years. Additional residents is a concern in terms of additional lake odour from increased sea wrack. Is there any flushing planned for either Lake Munmorah or Lake Budgewoi? A petition addressing the condition of the Lakes has been sent to Councillor Greg Best - no response received. Please provide a response. 	- Noted. However, this is outside the scope of the Structure Plan. Feedback will be forwarded to Council's Natural and Environmental Assets Unit.
124.	Budgewoi	Recreation	
		 Block of land unkept. Needs to be park land for Budgewoi. Can the grassed area near the bridge be maintained? 	 Noted. However, this is outside the Structure Plan study area. Feedback will be forwarded to Council's Open Space and Recreation Unit.
125.	Budgewoi	Roads - Safety/Capacity	
		 Natuna Ave, Budgewoi from Central Coast Hwy/Scenic Drive to just past Tenth Ave. In bad condition - when will it be improved and/or upgraded? Accidents, road alignment, safety concerns. 	 Noted. However, this is outside the scope of the Structure Plan. Feedback will be forwarded to Council's Roads Transport Drainage and Waste Department.
126.	Munmorah Power	Environment	
	Station	 With Munmorah Power Station now gone, the Colongra Swamp Nature Reserve needs to be expanded to include this small lake which is a haven for bird life and needs preserving and 	 Noted. The owners of the former Munmorah Power Station site are currently preparing Masterplan for the site, to identify future opportunities both for the community as well as future development opportunities. As part of this process, contamination issues will need to be thoroughly investigated and remediation actions may be required. Public

	Specific Area	Issues Raised (Summary)	Response
		protecting.	consultation will also be undertaken, to determine what the community would like for the future of this site.
127.	Lake Munmorah	Environment A nice place in summer to relax with the family and do a bit of prawning with a torch and a scoop net. Unfortunately, some people use two- person drag nets, stirring up mud and clouding the water and forcing people with scoop nets to move out of their way. All nets, apart from scoop nets, should be made illegal in this area to preserve prawn stocks and enhance the attraction of the area to tourists and recreational fishers. 	 Noted. However, this is outside the scope of the Structure Plan, and a matter for Department of Primary Industries Fisheries. Feedback will be forwarded to Council's Natural and Environmental Assets Unit.
128.	Toukley	 Recreation Osborne Park: There needs to be something put in place here to stop people using the parking area as a drug usage spot at night, they leave needles and other drug paraphernalia. 	 Noted. This issue would need to be addressed by Council rangers or the Police. Feedback will be forwarded to Council's Community Safety Unit.
129.	San Remo	 Roads – Condition 1. Kerb and guttering should be a major priority. I have lived in San Remo for over 30 years with this area needing safe Kerb and guttering. The edges of the road and drainage is so bad. People can't park safely to get in and out of the car safely. Huge ditches at the side of the road. 	- Noted. However, this is outside the scope of the Structure Plan. Feedback will be forwarded to Council's Roads Transport Drainage and Waste Department.
130.	San Remo	 Recreation Liamena Avenue - The playground needs major improvements. Exercise Points with different equipment to encourage more use should be placed along pathway. 	 Noted. However, this is outside the Structure Plan scope and study area. Feedback will be forwarded to Council's Open Space and Recreation Unit.
131.	The Entrance	Lakes 1. If Council was to look at the history of other towns, such as Forster, then it should realise that building a break-wall at the Entrance Channel will have many benefits. Council has always argued that it will cost too much, but if you build it now and build it properly, it will pay for itself by virtue of the money that will be saved on dredging. It	 Noted. However, this is outside the scope of the Structure Plan. Feedback will be forwarded to Council's Natural and Environmental Assets Unit.

	Specific Area	Issues Raised (Summary)		Response
		would improve water quality, reduce the stench of dead weed and potentially open the door to a ferry service from Sydney.		
132.	Precinct 6 - Kamilaroo Avenue	Roads - Safety/Capacity 1. Kamilaroo Road extension: Does that mean the road coming from the Lake Munmorah Residential Resort would become a public road?	-	Yes - if Saliena Avenue was extended to connect to Kamilaroo Avenue, the road would be a public road.
133.	Precinct 7 - Chain	Recreation		
	Valley Bay	 Have accessible easy walkways around all of the water's edge it will be just wonderful for the community 	-	Noted. Feedback will be forwarded to Council's Open Space and Recreation Unit.
134.	Precinct 9 - Southern Lake Munmorah	Roads - Safety/Capacity 1. Interested what development is occurring adjacent to Pacific Lakes. Primary concern is traffic generated - impacts (potential) on Quisenberry Drive.	-	Noted - any future proposals to rezone and/or redevelop land will be required to be supported by traffic studies to assess the impact on the existing road network.
135.	Budgewoi	Lakes 1. The lakes smell. Is there any flushing planned for either Lake Munmorah or Lake Budgewoi?	-	Noted. However, this is outside the scope of the Structure Plan. Feedback will be forwarded to Council's Natural and Environmental Assets Unit.
136.	Budgewoi	Recreation 1. Proposed 10th Avenue pedestrian mall. When is this going to happen?	-	Noted. However, this is outside the Structure Plan study area. Feedback will be forwarded to Council's Open Space and Recreation Unit.
137.	Lake Munmorah	Environment 1. Weed build up rarely addressed compared to other areas	-	Noted. However, this is outside the scope of the Structure Plan. Feedback will be forwarded to Council's Natural and Environmental Assets Unit.
138.	Lake Munmorah	Flooding 1. Fact sheet needed to identify the origin of the flood mapping, what purpose it has.	-	The Flood Mapping provided in the Structure Plan is the best available information that Council currently holds. It is Council's responsibility to utilise best available information when preparing plans such as this Structure Plan, in order to avoid making recommendations that are inappropriate for the true constraints applicable to certain land.
139.	Lake Munmorah	 Environment 1. Research demonstrates that the Edge of the lake is where recycling returns in huge amounts, amphipods are plentiful all around the lake and are the basis of the food web. We must protect 	_	Noted. However, this is outside the scope of the Structure Plan. Feedback will be forwarded to Council's Natural and Environmental Assets Unit.

	Specific Area	Issues Raised (Summary)	Response
		the food source on which the web of life in the lake depends.	
140.	Precinct 9 - Southern Lake Munmorah	 Roads – Condition Really need kerb and guttering as well as a footpath here. Currently there is no kerb and guttering and drainage is full of soil and grass so nowhere for the water to go. No footpath means that during rains it is very dangerous to walk as you are forced further into the road. Not safe at all for the elderly and school kids that frequently walk this road. 	- Noted. However, this is outside the scope of the Structure Plan. Feedback will be forwarded to Council's Roads Transport Drainage and Waste Department.
141.	Precinct 6 - Kamilaroo Avenue	 Flooding Concerned about the flood mapping contained within the draft Structure Plan. Would like more information. 	 The Flood Mapping provided in the Structure Plan is the best available information that Council currently holds. It is Council's responsibility to utilise best available information when preparing plans such as this Structure Plan, in order to avoid making recommendations that are inappropriate for the true constraints applicable to certain land.
142.	Precinct 9 - Southern Lake Munmorah	Land Rezoning Request 1. 205 Elizabeth Bay Drive, Lake Munmorah: What is happening with this land?	 The Structure Plan mapping identifies a future potential residential development area at the street frontage of properties 109, 115, 125, 135, 141, 147, 155, 163 Elizabeth Bay Drive, Lake Munmorah. This area reflects Council's previous correspondence to landowners that consideration would be given to rezoning of this area of land, subject to any proposed new residential subdivision being separated from the sensitive vegetation at the rear by a road interface. Multiple Gunbarrel driveways with battle-axe allotments will not be supported.
143.	Precinct 6 - Kamilaroo Avenue	 Roads - Safety/Capacity 1. Since the drainage system was put in down the side of the road from the net ball courts to the park the road edge that was used when 2 vehicles were passing has been removed and we also get people parking on the verge making it impossible for 2 cars to get through. With the amount of traffic coming in and out of Kamilaroo Ave because of the 2 over 50's villages this has 	 Noted. However, this is outside the scope of the Structure Plan. Feedback will be forwarded to Council's Roads Transport Drainage and Waste Department.
		become a dangerous area.	

	Specific Area	Issues Raised (Summary)	Response
		 Wrack clearing heaps better than it used to be when it wasn't getting cleared. 	- Noted and Council appreciates the positive feedback.
145. La	ake Munmorah	 Recreation Boat ramp needs to be dredged or at least cleaned off. There is approx. 1ft of build-up on the ramp that makes it difficult to load and unload anything other than a tinny. Sometimes we can get a sterndrive in and out depending on the height of the lake but it's not all the time. Fixed prop boats have no chance unloading and can only be loaded when the lake height is near level with the jetty. 	 Noted. Council will be developing the Aquatic Infrastructure Strategy which will include an audit on all boat ramps. This will result in future capital upgrades where required. Feedback will be forwarded to Council's Open Space and Recreation Unit.
So	recinct 9 - outhern Lake lunmorah	Roads - Condition 1. 658 Pacific Hwy, Lake Munmorah - Piping the drainage - Sheet water lays on the road causing aquaplaning - Laying grass and flattening the road reserve - Overgrown footpath/walkway pacific hwy-bridge to queens.	 Noted. However, this is outside the scope of the Structure Plan. Feedback will be forwarded to Council's Roads Transport Drainage and Waste Department.
147. L a	ake Munmorah	 Lakes Pollutant traps built back in the 90's have never worked and once it rains all the pollution goes over the top of the grate into the lake. 	 Noted. However, this is outside the scope of the Structure Plan. Feedback will be forwarded to Council's Natural and Environmental Assets Unit.
So	recinct 9 - outhern Lake lunmorah	 Recreation The parks in Lake Munmorah along the Lake front path. Would be great if they could be upgraded so they have a wider range of things for kids to play on. 	 Noted. However, this is outside the scope of the Structure Plan. Feedback will be forwarded to Council's Open Space and Recreation Unit.
149. T o	oukley	Environment 1. Toukley Wetlands: Love the bush regeneration work that's happening on the margin of this wetland in Palomar Pde. Would love to see some succession planting for those remnant melaleucas adjacent to the road and a no-mow zone around these trees. Instead of mowing, some lomandra	 Noted. However, this is outside the scope of the Structure Plan. Feedback will be forwarded to Council's Natural and Environmental Assets Unit.

	Specific Area	Issues Raised (Summary)	Response
		planting would reduce the mowing area and assist with tree health.	
	Toukley	Environment 1. Osborne Park: Reserve contains beautiful remnant melaleucas that tell the story of what this area would have once looked like. Could you please stop mowing up to their trunks and scalping their roots? we'd love to see some succession planting too. And could you please not mow the native salt tolerant couch and sedges between the shared path and the water's edge. This latter area is vital to maintenance of lake health and water quality.	- Noted. However, this is outside the scope of the Structure Plan. Feedback will be forwarded to Council's Open Space and Recreation Unit.
151.	Precinct 9 -	Recreation	
	Southern Lake Munmorah	 Lack of rubbish bins - near boat ramps along shared path Colongra Bay Rd, Lake Munmorah. 	 Noted. However, this is outside the scope of the Structure Plan. Feedback will be forwarded to Council's Open Space and Recreation Unit.
152.	Precinct 6 -	Recreation	
	Kamilaroo Avenue	 Footpath between community hall and Senior Citizens Centre? 	- The Structure Plan proposes a footpath between these 2 locations.
153.	Buff Point	Recreation 1. I would love to see a clean-up of the boat ramp	 Noted. Council will be developing the Aquatic Infrastructure Strategy which will include an audit on all boat ramps. This will result in future capital upgrades where required. Feedback will be forwarded to Council's Open Space and Recreation Unit.
154.	Buff Point	Recreation	
		 New facilities for smaller children to enjoy at this park, my children are 5 and 1 and there is really nothing they can safely play on at Edgewater Park, there should have been more thought put into the planning stages of this park upgrade for everyone to enjoy also the footbridge needs to be renewed as the posts are loose. 	 Noted. However, this is outside the scope of the Structure Plan. Feedback will be forwarded to Council's Open Space and Recreation Unit.
155.	Precinct 9 -	Roads - Safety/Capacity	
	Southern Lake Munmorah	1. Anita Ave traffic calming - timing of works?	 Noted. However, this is outside the scope of the Structure Plan. Feedback will be forwarded to Council's Roads Transport Drainage and Waste Department.
156.	Noraville	Recreation	

	Specific Area	Issues Raised (Summary)		Response
		 We need a shared path up Brisbane St (Noraville) for the school children. This is a collector road with deep table drains and very dangerous. 	-	Noted. However, this is outside the scope of the Structure Plan. Feedback will be forwarded to Council's Pathways and Road Inventory Assets Section.
157.	Canton Beach	Recreation 1. Need a shared path. It is a missing link between Canton Beach and Evans Road, and is heavily used by pedestrian/cyclists/families	-	Noted. However, this is outside the scope of the Structure Plan. Feedback will be forwarded to Council's Pathways and Road Inventory Assets Section.
158.	Budgewoi	Community 1. Wanting to bring Budgewoi festival back - something for children and families.	-	Noted. Budgewoi Festival returned in November 2018 and is scheduled for Saturday 16 November 2019. Feedback will be forwarded to Council's Place Activation Section.
159.	Budgewoi	Lakes 1. Concerns regarding the condition of the lake and would like some information in relation to weed control and how council manages this.	-	Noted. However, this is outside the scope of the Structure Plan. Feedback will be forwarded to Council's Natural and Environmental Assets Unit.
160.	Lake Munmorah	Lakes 1. The lakes smell. Is there any flushing planned for either Lake Munmorah or Lake Budgewoi?	-	Noted. However, this is outside the scope of the Structure Plan. Feedback will be forwarded to Council's Natural and Environmental Assets Unit.
161.	Budgewoi	Power station 1. What are they doing on this site?	-	Noted. The owners of the former Munmorah Power Station site are currently preparing. Masterplan for the site, to identify future opportunities both for the community as well as future development opportunities. As part of this process, contamination issues will need to be thoroughly investigated and remediation actions may be required. Public consultation will also be undertaken, to determine what the community would like for the future of this site.
162.	Precinct 9 - Southern Lake Munmorah	Recreation 1. Lake Munmorah - Expand this empty parcel of land at the boat ramp, and also, implement new assets here, such as play equipment, and a revamped picnic area, to bring the spot back to life again.	-	Noted. However, this is outside the scope of the Structure Plan. Feedback will be forwarded to Council's Open Space and Recreation Unit.
163.	Precinct 9 - Southern Lake Munmorah	 Public transport 1. Known well throughout Lake Munmorah, the Busways route '99', known as a vital service for the area, which serves Lake Munmorah, should be extended to operate down to here, in the turnaround zone in Leslie Avenue. This can 	-	Noted. However, this is outside the scope of the Structure Plan. Feedback will be forwarded to Busways.

	Specific Area	Issues Raised (Summary)	Response
		ensure that the 300 residents down this end who don't have closer access to the nearest bus stop, being in Rosemount Ave, can now utilize the service if decided to operate via here. Very effective for commuters and the public.	
164.	Precinct 9 - Southern Lake Munmorah	 Community Revamp parcel of land into a major community hub, including the existing senior citizens hall already here. This new hub could include, shops, sportsgrounds, recreational, etc. 	 Council is considering options for the Senior Citizens Hall, including incorporation of this facility into a future Multi-Purpose Community Facility. At present, the preferred location of this facility is in the vicinity of the proposed Skate Park and Regional Play Space.
165.	Toukley	 Recreation Pathways: I would like to see Osbourne park linked via cycle way or pathway to Canton beach park Would love to see TOUKLEY golf course linked via pathway to the parks, too many parts between them do not have pathways. Would like to see boardwalk on lakes beach linking the beaches between surf clubs and to the lakes pathways. 	 Noted. However, this is outside the Structure Plan study area. Feedback will be forwarded to Council's Pathways and Road Inventory Assets Section.
166.	Toukley	 Recreation 1. Osborne Park, Toukley: Would like to see the foreshore fixed up and deepened for a swim zone for park. Would love to see a commercial zone placed her for coffee shop or food places. 	 Noted. However, this is outside the Structure Plan study area. Feedback will be forwarded to Council's Open Space and Recreation Unit.
167.	Toukley	 Lakes 1. Would like to see this area's weed cut more often and areas in front of foreshore near this pin made deeper for water flow to increase in this area. Would also think this should also apply to any area with poor water circulation on Budgewoi lake. 	 Noted. However, this is outside the scope of the Structure Plan. Feedback will be forwarded to Council's Natural and Environmental Assets Unit.
168.	Precinct 6 - Kamilaroo Avenue	Flooding1. Are flood notations on property certificate passed to insurance companies by Council?	 The Flood Mapping provided in the Structure Plan is the best available information that Council currently holds. It is Council's responsibility to utilise best available information when preparing plans such as this Structure Plan, in order to avoid making recommendations that are inappropriate for the true constraints applicable to certain

	Specific Area	Issues Raised (Summary)	Response
			land. The flood map found within the Structure Plan will not result in any change to property flood notations - this is not the purpose of the Structure Plan.
169.	Precinct 6 - Kamilaroo Avenue	Environment1. Have any safeguards for the Vales Point Ash Dam been taken into consideration during the plan preparation? will they?	- Noted. However, this is outside the Structure Plan study area, and the scope of the structure plan.
170.	Precinct 9 - Southern Lake Munmorah	 Roads – Condition 1. When is the council going to put gutters and a footpath in Dianne Ave. This is one of only two streets with direct access to the lake and yet the culverts are getting deeper and the road is getting narrower due to erosion and lack of maintenance to the road. 	- Noted. However, this is outside the scope of the Structure Plan. Feedback will be forwarded to Council's Roads Transport Drainage and Waste Department.
171.	Precinct 6 - Kamilaroo Avenue	 Flooding 1. Concerned about the flood mapping contained within the draft Structure Plan. Would like more information. 	 The Flood Mapping provided in the Structure Plan is the best available information tha Council currently holds. It is Council's responsibility to utilise best available information when preparing plans such as this Structure Plan, in order to avoid making recommendations that are inappropriate for the true constraints applicable to certain land.
172.	Precinct 6 - Kamilaroo Avenue	Recreation 1. Bubblers at this park for the youth would be areat.	 Noted. This could be incorporated into the Active Lifestyle Strategy. Feedback will be forwarded to Council's Open Space and Recreation Unit.
173.	Lake Munmorah	Lakes 1. Can we please have someone from Council attend our group meeting to educate us on what is currently being done for the lakes.	 Noted. However, this is outside the scope of the Structure Plan. Feedback will be forwarded to Council's Natural and Environmental Assets Unit.
174.	Lake Munmorah	Lakes 1. Smell due to wrack build up and pollution in area. This area needs dredging as the wrack festers here and launching of the dragon boats is a horrible smelly affair. How about you reopen this sea outlet that existed before the mining lease and allow the lake to be flushed naturally	- Noted. This is not feasible or supported by the Tuggerah Lakes Estuary Management Plan. This issue will be further addressed through development of the Tuggerah Lakes Scoping Study and development of a new Coastal Management Program. Feedback wi be forwarded to Council's Natural and Environmental Assets Unit.
175.	Toukley	Community1. This is a terrible entry point into Toukley. This incomplete building should either be fixed or	

	Specific Area	Issues Raised (Summary)	Response
		demolished and another building erected. This has been an eyesore for too long!	 Noted. However, this is outside the Structure Plan study area, and the scope of the structure plan.
176.	Toukley	Community Toukley needs a facelift. A school-based competition for designs to be painted onto bins, telegraph poles or even the library could help colour the place and bring in the tourists. 	 Noted. However, this is outside the Structure Plan study area, and the scope of the structure plan. Feedback will be forwarded to Council's Place Activation Section.
177.	Noraville	 Cemetery 1. Good job with the mounds around the edges. Sure helps to keep the fake flowers in the cemetery area rather than all over the place. 	- Noted and Council appreciates the positive feedback.
178.	Toukley	 Property 1. Can this cabin be rented out to other parties? I have tried contacting them with no result. This would be a great place for music, crafts etc 	 Noted. However, this is outside the Structure Plan study area, and the scope of the structure plan. Feedback will be forwarded to Council's Property and Infrastructure Services Section.
179.	Toukley Lake Munmorah	 Recreation Dog beaches: Hargraves used to be a dog friendly beach and I think it should be again. From the 2nd beach entry point off Elizabeth Bay Dr to fly point OR all access before 9am and after 3- 5pm depending on season. Lakes Beach - This beach is extremely dangerous to swim at. Therefore, it is a bad dog beach as dog's like to swim. The south of the coast has a large number of dog friendly beaches where you and your dog can swim safely. Recreation 	 Noted. However, this is outside the scope of the Structure Plan. Feedback will be forwarded to Council's Open Space and Recreation Unit.
		 Please install recycling bins in all coastal areas - parks, beaches, recreational areas. 	 Noted. Council's Waste services section began a trial 'Public Place Waste and Recycling Station' program in November 2017 with the installation of 7 waste and recycling stations to the newly developed Bato Yard. After the success of the trial, stage 1 of the Public Place Waste and Recycling Station project began in December 2018, with a total of 120 public place recycling stations in the Northern section of Central Coast Council, with 85 of these installed in Open space areas i.e. beaches, parks and recreational areas. Stage 1 was completed in June 2019 with stage 2 currently in the planning and

	Specific Area	Issues Raised (Summary)	Response
			 development stage with an anticipated rollout start date of November 2019. Stage 2 will prioritise open space areas. Some areas that introduced public place recycling are: Gwandalan Summerland Point Budgewoi Canton Beach Norah Head North Entrance Toowoon Bay Shelly Beach Feedback will be forwarded to Council's Open Space and Recreation Unit.
181.	Toukley	 Recreation Toukley Village Centre toilets: Well done on the removal of the old toilets and the completion of the new. It has opened up this area. 	 Noted and Council appreciates the positive feedback.
182.	Lake Munmorah	 Recreation Better signage on walks as well as markers on paths. Better maps for these as well. 	 Noted. However, this is outside the scope of the Structure Plan. Feedback will be forwarded to Council's Open Space and Recreation Unit.
183.	Munmorah Power	Power Station	
	Station	 This area needs to be cleaned up, especially the ash dam and contaminated water. Council then needs to lobby the state government to utilise this site as a possible sustainable energy production site - solar, wind and/or tidal or all of the them. As a coal powered station coming to the end of its lifespan, council should be lobbying the State government for a more sustainable alternative. Solar, Wind, Tidal are all options for this and the old Colongra site at San Remo. We could be leading the State here in sustainability and the resulting job creation. 	 Noted. The owners of the former Munmorah Power Station site are currently preparing a Masterplan for the site, to identify future opportunities both for the community as well as future development opportunities. As part of this process, contamination issues will need to be thoroughly investigated and remediation actions may be required. Public consultation will also be undertaken, to determine what the community would like for the future of this site. Feedback will be provided to Council's Environmental Strategies Section.
184.	Lake Munmorah	Environment	
		 This area needs dredging as the wrack festers here and launching of the dragon boats is a horrible smelly affair 	- Noted. However, this is outside the scope of the Structure Plan. Feedback will be forwarded to Council's Natural and Environmental Assets Unit.
185.	Budgewoi	Environment	

Specific	c Area	Issues Raised (Summary)	Response
		 As Jenny Dixon Beach is near the sewer outlet, water testing should take place here on a regular basis. 	 Noted. However, this is outside the scope of the Structure Plan. Beachwatch water quality testing is undertaken weekly during summer and fortnightly during the cooler months at Soldiers Beach. This has been ongoing since 2002. Currently the results are loaded to Council's website on a regular basis at https://www.centralcoast.nsw.gov.au/environment/coastlines/beaches-and- coastlines/beachwatch-program and are also available at https://www.environment.nsw.gov.au/beachapp/CentralcoastBulletin.aspx?NoMobile
186. Lake Munme	orah	Environment	
		 This wildlife corridor is not wide enough and should also join up with others to allow animals to travel between areas. 	 The biodiversity corridor is up to 700m wide in some locations. Council acknowledges there is a pinch point at Carters Road, however this will be carefully managed into the future.
187. Precinct 7 -	Chain	Roads – Condition	recure:
Valley Bay		 Chain Valley Bay Road - the upgrade of the culverts is great - when will the road be upgraded? 	 Noted. However, this is outside the scope of the Structure Plan. Feedback will be forwarded to Council's Roads Transport Drainage and Waste Department.
188. Lake Munm	norah	Roads - Condition	
		 Guttering is an issue and road widths. People park in front of their homes and it turns into a one-way street. Current road edging or so-called guttering is inadequate, edging keeps breaking up and is in constant need of repair. 	 Noted. However, this is outside the scope of the Structure Plan. Feedback will be forwarded to Council's Roads Transport Drainage and Waste Department.
189. Lake Munm	norah	Recreation	
		 The community have made council very aware their preferred option in shared pathway between Mannering park and chain valley bay is via the foreshore, not Ruttleys road. Over 1000 signatures telling you to go foreshore route but you pursue another option via Ruttleys Rd, stop wasting ratepayers money by the continued investigation of the Ruttleys rd option when you have been told the community will not support it. 	 Noted. However, this is outside the scope of the Structure Plan. Feedback will be forwarded to Council's Pathways and Road Inventory Assets Section.

	Specific Area	Issues Raised (Summary)	Response
190.	Munmorah Power Station	 Power Station The power station is supposedly cleaning up their contaminated site, which is costing tax payers hundreds of millions, why is council not forcing the power station decommissioning authority to also clean up the lake they contaminated for 50 to 60 years. The environmental vandalism of these two power stations is shameful. 	 Noted. The owners of the former Munmorah Power Station site are currently preparing a Masterplan for the site, to identify future opportunities both for the community as well as future development opportunities. As part of this process, contamination issues will need to be thoroughly investigated and remediation actions may be required. Public consultation will also be undertaken, to determine what the community would like for the future of this site.
191.	San Remo	 Recreation 1. The playground across the road from the shops on Liamena Avenue at San Remo needs to be revamped. This is a lovely area, but we need more activities for the kids & something that doesn't cost money. An upgrade to the current playground would help. Perhaps a small obstacle course & climbing spider pyramid is something Council could put in place. 	- Noted. However, this is outside the Structure Plan study area. Feedback will be forwarded to Council's Open Space and Recreation Unit.
192.	Precinct 1 - Biodiversity Corridor	Roads and Transport - Carters Road to Tall Timbers Road 1. You are not interrupting a green corridor, disturbing the quality of life of residents in Deakin Ave and lowering the land value for the purpose of joining two roads with a main road with roundabouts or other such rubbish when there is a HIGHWAY running parallel which works fine. Not happening, absolutely ridiculous.	 Noted. Practically, it may not be possible to construct a connector road as currently proposed within the Structure Plan, due to the presence of an electricity easement, electrical transmission lines, and land ownership issues. It is therefore proposed to amend the Structure Plan to relocate this road connection to Tall Timbers Road through either Chisholm Avenue or Deakin Avenue, Lake Munmorah.
193.	Summerland Point and Gwandalan	Roads - Safety/Capacity 1. Essential upgrade of intersection between Kanangra Drive and Pacific highway needed for lane exiting to the north	 Noted. Feedback will be forwarded to Council's Roads Transport Drainage and Waste Department.
194.	Summerland Point and Gwandalan	Recreation 1. The Summerland Point and Gwandalan areas require pathways along main transport routes. Given the poor quality of our roads and high rates of residents who use prams or walking aids, it becomes a safety risk to not have access to safe	- Noted. However, this is outside the Structure Plan study area. Feedback will be forwarded to Council's Pathways and Road Inventory Assets Section.

Specific Area	Issues Raised (Summary)	Response
	walking areas to access shops and public transport sites.	
195.	 Recreation Opportunity for walking path and fitness stations around lake front to increase and make viable recreational use of the area by residents 	 Noted. The play space strategy is currently being developed. Fitness equipment stations will be installed along the Mannering Park foreshore in July 2019. Feedback will be forwarded to Council's Open Space and Recreation Unit.
196.	Recreation Opportunity for shared pathways along water front / recreational use 	 Noted. However, this is outside the Structure Plan study area. Feedback will be forwarded to Council's Pathways and Road Inventory Assets Section.
197. Precinct 10 - Schools	Recreation – Boat Ramps 1. Carters Road: Traffic and road conditions for carters road are dire and require urgent review and upgrade to improve access and safety	 Noted. Feedback will be forwarded to Council's Roads Transport Drainage and Waste Department.
198. Lake Munmorah	 Environment Concerns about the impact and pollution of the Wallarah 2 mining project on neighbouring suburbs. Not just the impact to our local water supplies but immediate impacts of air and dust pollution. We are already seeing the risks emerge from the ash dams in the area and at muana bay. It seems inconsistent to be pushing for further residential development close to proposed mine and colliery sites. 	 Noted. The proposed Wallarah 2 Coalmine presents a risk to the streamflows that the Central Coast water supply sources from Wyong River. Council formally objected to the proposed coalmine proceeding on the basis of this and other risks and impacts. In response to the proposed Wallarah 2 Coal mine proposal, the state government has provided compensatory water arrangements for the Central Coast water supply to offset the impacts on the amount of water available for the water supply. This has been included as a condition of consent by the NSW Department of Planning and Environment, with this agency responsible for the oversight of the monitoring and compliance of compensatory water arrangements. However, Council also has a responsibility to identify sufficient land to meet housing targets set by the State Government.
199. Precinct 10 - Schools	 Roads - Safety/Capacity 1. Second access point from carters road is required to improve access and safety to schools. 	 Noted. The Structure Plan identifies potential alternative access points to Carters Road, however the construction of these roads will be dependent on development of these areas going ahead. Feedback will be forwarded to Council's Roads Transport Drainage and Waste Department.
200. Gwandalan	Recreation 1. Handrail on Jetty at Lioness Park Gwandalan.	 Noted. Council will be developing the Aquatic Infrastructure Strategy which will include an audit on all jetties. This will result in future capital upgrades where required. Feedbacl will be forwarded to Council's Open Space and Recreation Unit.
201. Precinct 6 - Kamilaroo Avenue	Recreation 1. Colongra Bay Boat ramp - depth - too shallow	

	Specific Area	Issues Raised (Summary)	Response
			 Noted. Council will be developing the Aquatic Infrastructure Strategy which will include an audit on all boat ramps. This will result in future capital upgrades where required. Feedback will be forwarded to Council's Open Space and Recreation Unit.
202.	Lake Munmorah	 Recreation 1. Recommendations: Markings on the road should align with the boat ramp because people drive off the side. Warning sign "NE common in area" should be erected. Time stay limitation signage should be erected. 	 Noted. Council will be developing the Aquatic Infrastructure Strategy which will include an audit on all boat ramps. This will result in future capital upgrades where required. Feedback will be forwarded to Council's Open Space and Recreation Unit.
203.	Lake Munmorah	 Recreation – Boat Ramps 1. Net not tight enough between buoys and currently sagging below HWM at high tide 	- Noted. Feedback will be forwarded to Council's Open Space and Recreation Unit.
204.	Precinct 9 - Southern Lake Munmorah	Recreation – Boat Ramps 1. Scour mound at boat ramp, residents needing to lift boat over mound once launched.	 Noted. Council will be developing the Aquatic Infrastructure Strategy which will include an audit on all boat ramps. This will result in future capital upgrades where required. Feedback will be forwarded to Council's Open Space and Recreation Unit.
205.	Summerland Point and Gwandalan	Recreation 1. Gwandalan - Wants exercise equipment. Where is the Tunkawallin District level play space?	- Noted. Feedback will be forwarded to Council's Open Space and Recreation Unit.
206.	Lake Munmorah	Roads – Condition 1. The main roadthe Central Coast Hwyneeds to be maintained to a higher standardit is the gateway to our local area.	- Noted. This road is maintained by the NSW Roads and Maritime Services (RMS).
207.	Lake Munmorah	Lakes 1. I've grown up around here and I'm in the process of trying to move because of this lake alone. It's disgusting and its looks toxic, no way will I be letting my little boy go swimming in there ever! They need a second opening, or a pumping station and the Entrance mouth needs permanent widening.	 Noted. This is not feasible or supported by the Tuggerah Lakes Estuary Management Plan. This issue will be further addressed through development of the Tuggerah Lakes Scoping Study and development of a new Coastal Management Program. Feedback will be forwarded to Council's Natural and Environmental Assets Unit.
208.	Budgewoi	Recreation 1. What happen to the Budgewoi Master Plan? It looked like a fantastic opportunity for the town.	 Noted. However, this is outside the Structure Plan study area. Feedback will be forwarded to Council's Open Space and Recreation Unit.

	Specific Area	Issues Raised (Summary)		Response
209.	San Remo	 Recreation Liamena Avenue Park: I would like to see the park at the lake in front of Liamena shops upgraded. This is a beautiful area but has limited playground equipment for the kids. We have a local school in San Remo and I would like to see this playground upgraded to accommodate the area. Great additions would be a flying fox, a rope net pyramid or spider pyramid climbing net for the kids to climb & be active. This is a large parcel of land with large beautiful trees, lets utilise the area. 	_	Noted. However, this is outside the Structure Plan study area. Feedback will be forwarded to Council's Open Space and Recreation Unit.
210.		Recreation 1. Updating of track with lighting to ensure safety and promote bike riders/walking	-	Noted. However, this is outside the Structure Plan study area. Feedback will be forwarded to Council's Open Space and Recreation Unit.
211.	Budgewoi	Recreation 1. Public toilets on reserve at end of Noela Place have been closed for months due to vandalism. They are a well-known venue for drug sales at night. Please either re-open them during the day, and provide motion detection lights at night to prevent vandalism, or demolish them. They are an embarrassment on an otherwise beautiful lakeside walk.	-	Noted. Anti-social behaviour in public places is a Police matter. If anti-social behaviour is occurring, it should be reported to the Police immediately.
212.	Lake Munmorah	 Roads - Safety/Capacity Encouragement of slower (and courteous) driving speeds in residential areas, possibly by street signage, or a community campaign. 	-	Noted. Feedback will be forwarded to Council's Roads Transport Drainage and Waste Department.
213.	Lake Munmorah	Recreation 1. This community put a lot of pins on a map for shared walkways and then were totally ignored, will this help us to get our walkways/cyclepaths completed?	-	Noted. Feedback will be forwarded to Council's Pathways and Road Inventory Assets Section.
214.	Budgewoi	Lakes 1. What about Lake Budgewoi? This lake is a health hazard! It stinks and is an eyesore to the area. All of the lakes need major funding to rectify the	-	Noted. However, this is outside the scope of the Structure Plan. Feedback will be forwarded to Council's Natural and Environmental Assets Unit.

Specific Area	Issues Raised (Summary)	Response
	stench. I would not let my grandchildren even paddle their toes in any part of the lakes.	

3. Government Agencies, Members of Parliament, Significant Landholders

TRIM do no.	c Issues Raised (Summary)	Response
1. D1356876	 Economy: The proposed town centre incorporating the existing Lake Munmorah Shopping Centre on the corner of the Pacific Highway and Tall Timbers Road is supported, and has the potential to provide a mixed-use focal point for the local community. 	у
	Roads - Safety/Capacity: 1. Improving private transport links within the study area to be of particular importance.	f - Noted and agreed.
	 The proposed additional east-west connections will be critical to reduce pressure on the Pacific Highway and to provide alternate routes for public, private and active modes of transport. 	
	Public transport:	
	 Improving public transport links within the study area to be of particular importance. Consultation with local bus companies and Transport for NSW should aim to provide more direct services linking to key regional destinations. 	d transport, however Residents need to utilise public transport at a
	Housing:	
	 The most logical location and best opportunity for medium density housing would be within Precincts 4 and 8, where vacant land is available for master-planned development. We note, however, that the only location indicated in the draft GLMSP for medium density housing is outside the walkable catchment for this centre within Precinct 9. The rationale for the proposed medium density zoning between Acacia Avenue and the Pacific Highway has not been clearly articulated in the draft plan. The map for Precinct 9 includes the label: "Consider rezoning land to R1 – General Residential to encourage medium density development along the key Pacific Highway frontage (with access from rear)". We note that this would rely on incremental lot-consolidation and would also require consideration of how development is to address the highway frontage. If a primary 	Munmorah Shopping Centre. The rationale for medium density development along the Pacific Highway frontage is based on access to the highway corridor which may be of benefit for public transport usage in the future.

2.

TRIM doc no.	Issues Raised (Summary)	Response
	objective is to reduce direct vehicular access to the highway, an alternative option could be to construct a local access road (where space permits) within the southern verge of the highway.	
D13531400	Aboriginal Land Claims and Native Title The plan identifies significant areas of Crown land for use as a biodiversity corridor (Precinct 1) and acknowledges that the majority of this Crown land is under claim by the Darkinjung Local Aboriginal Land Council (LALC). Other Crown land may also be subject to land claims. To this end, Council must ensure due regard is given to the impact of Aboriginal Land Claims, under the NSW Aboriginal Land Rights Act 1983, and seek comment from the Darkinjung LALC prior to finalising the plan.	 Noted. Darkinjung Local Aboriginal Land Council has been contacted on two occasions to advise of public exhibition and to seek feedback.
	 Due regard should also be given to the impact of the Commonwealth Native Title Act 1993 (NTA) on the proposed plan. That is, for Crown land where native title still exists, the use or redevelopment of Crown land must be consistent with the provisions of the NTA (Cth). 	- Noted.
	 Land Negotiation Programme The NSW Government is currently undertaking a comprehensive review of Crown land management in the Central Coast local government area to ensure that the use and management of Crown land continues to meet community needs across NSW. This review includes a strategic assessment of State and local land between the department, Council and the Darkinjung LALC. 	- Noted.
	 This process may provide opportunities for Crown land that is of predominantly of local interest to be transferred to Council to enable better decisions about the land to be made by local communities. Other Crown land may be transferred Darkinjung LALC or retained by the State. 	- Noted.
	Crown Reserves 1. Crown land is reserved for various public purposes and the plan should propose land uses consistent with the reservation / dedication.	- Noted and agreed.
	 The plan should not adversely impact or compromise the future use, development capacity, access to, or the ability to manage Crown land in accordance with the principles of Crown land management 	- Noted and agreed.

Summary of Submissions

TRIM doc no.	Issues Raised (Summary)	Response		
	 under section 1.4 of the Crown Land Management Act 2016 (CLM Act). The plan should acknowledge the potential for development opportunities on Crown land where relevant to deliver balanced social, environmental and commercial outcomes. 3. Where existing or proposed recreational facilities, including walking and cycling networks, carparks, signage and access management infrastructure, are located on Crown land, not under Council management, appropriate authorisations from the department are likely to be required. This may include Council being appointed as 	- Noted and agreed.		
	 the Crown land manager under the CLM Act for the affected reserve(s) or, where appropriate, Council seeking an appropriate tenure for the use and occupation of the affected Crown land. Infrastructure or buffer zones to service new development should not be located on Crown land. This includes drainage infrastructure, stormwater management, utilities and services and bush fire asset protection zones. 	- Noted and agreed.		
-	Crown roads			
	 The department has an important role in administering the State's Crown road network under the Roads Act 1993. The department's role differs from other roads authorities in that Crown roads are managed to provide legal access to vacant allotments or parish portions established in original Crown subdivisions. This role does not involve road construction, maintenance and traffic management - the traditional role of local councils. 	- Noted.		
	 Transfer of affected Crown roads, such as Saliena Avenue, to Council will be required to service future demands identified within the plan. Traffic generating development should not be encouraged where such development cannot be serviced by Council roads (either existing or transferred Crown roads or other agreed private access arrangements). 	- Noted.		
	3. The planning process would benefit from a strategic assessment of which public road corridors are required and which roads might be closed within the study area. The aim of a strategic approach to road closures would be to rationalise the public road network and	 Council is currently working with a consultant to prepare a Road Development Strategy assessment. 		
	identify Crown and council roads required for future needs.			

- Noted.

TRIM doc no.	Issues Raised (Summary)	Response
	 No objection is raised to the Draft Greater Lake Munmorah Structure Plan in relation to Strategic Land Use Planning framework and future development on bush fire prone land, subject to future studies addressing bush fire risk to development in the study area. 	
	 The aims and objectives of Planning for Bush Fire Protection 2006 (or any subsequent version) need to be considered in future strategic planning stages, particularly for amendments related to zoning and lot sizes leading to increase in density on bush fire prone land, to ensure protection of life and property regarding environmental constraints. 	Noted.
	 3. The requirements of Chapter 4 Strategic Planning, Parts 4.1 to 4.6 inclusive, of Pre-release Planning for Bush Fire Protection 2018 (or any subsequent version) need consideration in strategic planning proposals on bush fire prone land. A Strategic Bush Fire Study is to be undertaken to inform land use planning decisions, as detailed in Table 4.2.1 of Pre-release Planning for Bush Fire Protection 2018, which need to address, but not be limited to, the following: A bush fire landscape assessment which considers the impact on life and property, likelihood, severity and intensity of a potential bush fire on the subject land and its surrounds. A land use assessment which identifies the most appropriate locations for future land uses in relation to bush fire. A study of the existing and future road networks within the subject area and broader contexts; An assessment of the future impact of new development on emergency services provision; An assessment of the issues associated with infrastructure provision; and, The impact of new development on adjoining land uses and landowners. 	- Noted.
	4. Future development and planning proposals shall have regard for the provisions for asset protection zones (APZs), access, services, emergency planning and landscaping/vegetation management in accordance with Appendix 2 and Chapter 4.1.3 for residential and rural residential subdivisions and Chapter 4.2.7 for special fire protection purpose (SFPP) development of Planning for Bush Fire Protection 2006 (or any subsequent version). Such proposals need to	- Noted.

	TRIM doc no.	Issues Raised (Summary)	Response
_		consider the bush fire threat posed by any Endangered Ecological Community (EEC), vegetation captured by the Biodiversity Conservation Act 2016 and vegetated corridors proposed to be retained or created, where these are adjacent to existing and future land release areas.	
4.	D13532763	Electricity Easements:	
		 TransGrid operates the NSW high-voltage transmission line network to which the subject area is constrained by the following transmission lines, structures and associated easements: Transmission Line 2 Munmorah 330kV to Tuggerah 330kV Transmission Line 23 Munmorah to Vales Point 330kV 	- Noted
		 Transmission Line 26 Munmorah to Sydney West 330kV TransGrid has in place a set of Easement Guidelines titled 'TransGrid's Easement Guidelines Third Party Development' (attached) and currently under review which outlines activities. developments or encroachments within and around TransGrid's transmission line easements that are both prohibited and permitted under certain conditions 	- Noted.
		3. TransGrid has also in place Fencing Guidelines (attached) which give direction on fences installed on TransGrid easements.	- Noted.
		4. In TransGrid's view, it is essential that buildings, structures or other objects that could interfere with the safe and continuous operation of the electricity transmission line must not be placed within the easement area	- Noted and agreed.
		5. TransGrid will need to review and evaluate the details for each and every listed component of any proposal within the Draft Greater Lake Munmorah Structure Plan affecting TransGrid infrastructure as and when the relevant planning approvals are being sought.	- Noted and agreed.
5.	D13534483, D13568767	Agriculture: 1. The NSW Department of Primary Industries (NSW DPI) Agriculture is committed to ensure the development of lands is undertaken in a manner that minimises land use conflict with adjoining agricultural industries. NSW DPI Agriculture is also committed to the protection and growth of agricultural industries, and the land and resources upon which these industries depend. NSW DPI Agriculture has assessed the Plan and generally agrees with the objectives that Council has presented but has concerns for the future protection of	- Noted.

	TRIM doc no.	Issues Raised (Summary)			Response	
		transition Zone Noted that tw functioning as substantial inve NSW DPI Agric on the opportu DPI Agriculture	industries, which are currently located in the RU6 o of the proposed employment areas are already employment lands for agricultural industries with estment in agricultural infrastructure (glasshouses). ulture does not support any actions that may impact nities of these two enterprises from expanding. NSW suggests that Council investigate ways to encourage gricultural industries to develop in this area to create	-	Noted and agreed. Structure Plan has been amended to reference this requirement.	
6.	D13554697	. DPI Fisheries ha Structure Plan a	is no comment on the Greater Lake Munmorah It this stage.	-	Noted.	
7.	D13555205	on any evidence movement corr either removed	vs are potentially misleading as they are not based e of functionality of the vegetation patches as idors. Especially at Mulloway Road. Suggest they are or made vaguer. Are the blue dots related to the iers to movement?	-	The green arrows simply represent the general movement that each corridor could allow, and are there to reflect that the corridor is about connectivity and not just habitat. The blue dots represent culverts that are situated underneath the Pacific Highway corridor, a significant impediment to fauna and flora movement.	
		and the BC Act. species. There a records in this a does not do jus conservation op	pina is listed as vulnerable under both the EPBC Act However, it is not an EEC. It is a threatened flora are quite a few other threatened plants and animal area. It is a high biodiversity value area and this map tice to the development constraints and oportunities here. Suggest showing a values map that individual species are not shown.	-	Noted. Structure Plan amended to reference EECs and Threatened Species.	
		 What is labelled Blackbutt Fores 	coastal saltmarsh is actually Coastal Sand Apple t (not EEC), and Coastal Sand Wallum Heath and Munmorah Impeded Sand Sedgeland (EEC).	-	Noted - Mapping has been updated to reflect the most recent adopted EEC mapping (2016).	
			ng the map with the updated Bell 2019 version (still	-	Noted - Mapping has been updated to reflect the most recent adopted EEC mapping (2016). The draft mapping has not been used as it is not finalised as yet.	

8.

TRIM doc no.	Issues Raised (Summary)	Response
	 Corridor Precinct: If the map was zoomed out slightly, it would be clear that the placement of the east-west corridor has the corridor ending in an ash dam just outside the structure plan area. This is a tricky issue to resolve, but the plan has not attempted to do so. If the plan area boundary is a hard boundary, then the corridor needs to head south towards the dam and then west, so that the issue is dealt with inside this plan. A more strategic approach to the corridor plan would be better for all other surrounding structure plans (e.g. Munmorah Power Station) – perhaps this is a separate body of work that informs each of the individual plans. The modelling has been done by Council, so this should not be a difficult or costly exercise. 	- The following information has been added to the Structure Plan: It is noted that the western boundary of the regional biodiversity corridor adjoins the ash dam associated with the Vales Point Power Station. It is recommended that Council pursue regeneration of natural bushland to the north of the ash dam, and stringent management requirements as part of any future redevelopment plans for the Power Station site. This will enable the regional corridor to maintain viability for movement and habitat purposes.
D13555569	 Connecting local areas Supports the provision of the following identified connections, which would reduce the reliance on the Pacific Highway as the primary route to connect local catchments: Ruttleys Road and Tall Timbers Road, Tall Timbers Road and Carters Road, Carters Road and Chain Valley Bay Road, and Chain Valley Bay Road and Kanangra Drive. 	- Noted.
	 Connections to the Pacific Highway Recommends that the proposed intersection upgrades on the Highway corridor be informed by a Traffic & Transport Assessment (TTA), which includes a network model. A Traffic Signal Controlled (TCS) intersection at Pacific 	 Noted - A Road Development Strategy Study has been prepared by GHD, to support the recommendations of the Structure Plan. Noted.
	 Highway/Chain Valley Bay Road is supported. A TCS intersection is not supported on the Pacific Highway in the vicinity of the junction of Acacia Road and the new development Precinct 8: Recommend access to this precinct could be provided via Tall Timbers Road through the existing local road network, ultimately connecting the Kangaroo Avenue catchment to Tall Timbers Road. This will provide all directions access to the Pacific Highway via the existing TCS intersection at Tall Timbers Road. 	- Noted and agreed. Proposed TCS removed from Structure Plan.
	 A proposed TCS at Pacific Highway and Basford Road will provide access to Precinct 2 (Employment Lands) and Precinct 5 (Saliena Avenue). RMS would need to review options in relation to this 	 A forth leg of the Tall Timbers Road TCS is noted, however not supported at this time as such a road would require the loss of the vegetated buffer to the Pacific Highway and associated amenity

TRIM doc no.	Issues Raised (Summary)	Response
	upgrade to determine the optimal solution. An alternative consideration, subject to analysis, could include a fourth leg on Tall Timbers Road to connect to Precinct 5, with a local road connection to connect to Basford Road. Under this proposal, Basford Road could be altered to a left in, left out, potentially with the retention of the right in.	impacts for residents of the Lake Munmorah Residential Resort and Lakeside Tourist Park.
-	Other proposed improvements	
	 Reduce the speed limit on the Pacific Highway to 60km/h – The function of the Pacific Highway currently is predominantly a movement corridor to convey traffic within and through the study area. For this purpose, the existing 80km/h speed limit is considered appropriate. Following further development of the area, including intersection upgrades and increased development, RMS can consider reviewing the appropriateness of the speed zone. It is recommended that this not be included as an action within the Plan as any improvements to the Highway must apply to the speed zone in place at that time. 	 Noted. Action relating to reduction in the Pacific Highway speed limit can be listed as a medium-term action, to be addressed as development proceeds in this area. Council believes that the current speed limit is not appropriate for a residential area with attractors on both sides of the Pacific Highway.
	 Implement a program of street tree plantings, including median plantings, to provide shaded spaces and a small degree of buffering to the Pacific Highway for shared pathway users – In the absence of a roadside barrier, all street trees should be located outside of the crash zone for the speed limit that applies to that road. 	 Noted. Roadside barriers should be pursued in conjunction with street tree plantings, where appropriate. Reference included in Structure Plan.
	 Incorporate bus transport infrastructure along the Pacific Highway corridor – Roads and Maritime support this initiative, with bus infrastructure to be located in close proximity to pedestrian facilities. 	- Noted.
	4. Incorporate the necessary portion of funds required to construct these roads into a Section 94 Development Contributions Plan (if necessary) – RMS support the inclusion of all road works within a Section 7.11 Plan for each catchment. It is to be noted that the local road connections would not be funded by Roads and Maritime, and the proposed TCS intersections would be unlikely to receive State funding. Council together with s7.11 funds should aim to provide 100% funding.	 Noted and agreed that some local road connections will need to be incorporated into an updated Section 7.11 Plan.
	 Implement a staged program of Planning Proposals to ensure the study area is developed in a responsible and sustainable manner – RMS support appropriate staging to ensure that infrastructure such 	- Noted and agreed.

	TRIM doc no.	Issues Raised (Summary)	Response	
		as the connecting local road network is delivered in a timely manner, to reduce the dependence on the Pacific Highway as the road to connect the local centres.		
9.	D13573203	 Roads - Safety/Capacity: 1. The draft Structure Plan proposes a new main road linking Carters Road to Chain Valley Bay Road along the northern boundary of St Brendan's, as well as a new main road linking Carters Road to Tall Timbers Road along the northern boundary of St Brigid's. Request clarification from Council as to how this land is to be acquired and if it will involve the Diocese's land. 	- There is no plan to acquire land for road construction at this stage. If plans change, Council will liaise with landowners as required.	
		 Bushfire: 1. The bushfire map in the draft Structure Plan appears to differ for the Diocese mapping for St Brigid's site. Request Council confirm if the draft Structure Plan involves changes to the current bushfire mapping. Zone query 	- The bushfire mapping found in the Structure Plan utilises the Bushfire Prone Land 2015 mapping that Council utilises in assessing development. No changes to the bushfire mapping is proposed.	
		 Concerned that land is to be zoned E3 Environmental Management or E2 Environmental Conservation - Request Council to provide further detail on how these areas are to be protected in terms of planning legislation. 	- The Structure Plan does not propose any zoning changes.	
10.	D13600868 D13552543	 Roads - Safety/Capacity: 1. The Plan identifies new roads between Tall Timbers Road and Carters Road, and between Chain Valley Bay Road and Carters Road, as opportunities to improve private and public transport links within the study area. These two new road projects are identified as being medium term and long-term priorities. It is my view that the construction of a new road connection is required as soon as possible. The situation as it currently stands is unsustainable and dangerous. Urgent action is required now to alleviate these serious safety and traffic congestion issues. 	 Noted. New roads linking Carters Road to Tall Timbers Road and Chain Valley Bay Road have been identified as possible connecting roads, as part of the Draft Greater Lake Munmorah Structure Plan. A Road Development Strategy assessment, including an assessment of the feasibility of providing new road links, has been prepared by GHD and supports the findings of the Structure Plan. The construction costs associated with the new road links would likely be significant and subject to land acquisitions, future development and potential grant funding. Funding arrangements for design and construction of these roads will need to be determined prior to any commitments being made in relation to timing. In the meantime, interim works on Carters Road are currently being developed by Council and include: 	

FRIM doc no.	Issues Raised (Summary)	Response
	 No new road connections are listed as projects on page 75. 	 Widening of the road pavement and installation of kerb and gutter and footpath to the eastern side of Carters Road, opposite St Brigid's Catholic College. Concept plans for a new car park on the existing grassed area at the frontage to Lake Munmorah High School. Improvements to line marking and signage within Carters Road. The Draft Greater Lake Munmorah Structure Plan includes the
	2. No new road connections are insted as projects on page 75.	 The Drait Greater Lake Muthhoran Structure Plan includes the following new road projects as actions: Provide a connector road between Tall Timbers Road and Carters Road to service Precinct 8. Provide a connector road between Rutleys Road and Tall Timbers Road to service the employment lands precinct. Provide a connector road between Chain Valley Bay Road and Carters Road, subject to the approval of the rezoning of land owned by Darkinjung Local Aboriginal Lands Council. Provide a signalised intersection, including pedestrian crossing, at the junction of Chain Valley Bay Road/Pacific Highway to service Precinct 7 and proposed Darkinjung Local Aboriginal Land Council development. Incorporate the necessary portion of funds required to construct these roads into a Section 7.11 Development Contributions Plan (if necessary).
	3. Urges Council to pursue the transfer of land ownership of the 700m long gravel road through the Lake Munmorah State Conservation Area to Council to create a public road reserve and to seek funding to upgrade this road to a bitumen sealed surface.	 Noted and added to Structure Plan as an action (was not listed as an action previously, however it was identified within the plan otherwise).
	 Public transport The construction of new road connections will provide a significant opportunity to improve public transport connections in the study area through improved connectivity and reduced journey times. Local transport operators have previously advised that one of the biggest barriers to improving public transport to the communities within the study area is the 'dead running' associated with running public transport services out and back along the same route to each of the communities. 	- The development of additional road connections will assist in reducing dead-ending for bus companies. Council has been in regular contact with Busways in relation to the Structure Plan.

TRIM doc no.	Issues Raised (Summary) Re	esponse
	 Council should continue to advocate for improved public transport Noted and agreed. services to all of the communities within the study area and those further north including Gwandalan and Summerland Point. 	
	Shared pathways	
	 I am pleased that Council has identified several new shared pathway - Noted. connections within the study area including one linking Park Trees Village and Elizabeth Bay Drive and another linking Mannering Park and Chain Valley Bay. 	
	 The construction of a shared pathway from Park Trees Village to - Noted and agreed. Elizabeth Bay Drive will form part of a larger network which currently connects Elizabeth Bay Drive and Carters Road to the Lake Munmorah shopping centre. This pathway will significantly improve safety for all road users along this busy stretch of the Pacific Highway. 	
11. D13574024	Roads - Safety/Capacity:	
	 TfNSW, supported by Roads and Maritime Services (Roads and Maritime), are currently preparing a Draft Central Coast Future Transport Plan, a supporting plan as part of Future Transport 2056. TfNSW concurs with Roads and Maritimes' letter of 23 May 2019, and agrees with a strategy of providing multi-modal transport options connecting local areas thereby reducing conflicting local and regional traffic movements from the Pacific Highway. 	
		gy Study has been prepared by GHD Structure Plan.

TRIM doc no.	Issues Raised (Summary)	Response
	 Recreation: Future Transport 2056 is aligned with Department of Planning and Environment's (DP&E) Central Coast Regional Plan 2036, including the vision for the Central Coast region. The Draft Greater Lake Munmorah Structure Plan (draft Structure Plan), aligns with the vision identified in these NSW Government strategies. The draft Structure Plan identifies the need for better pedestrian and cycle accessibility by ensuring connections between public transport and local centres to residential communities are provided. It also identifies the need for additional pedestrian crossings at signalised intersections on the Pacific Highway. These initiatives are supported by Future Transport 2056. 	- Noted and agreed.
	 Public Transport: 1. The draft Structure Plan notes there is low patronage of public transport within the Central Coast region. TfNSW are currently reviewing the existing public transport services, as part of the Central Coast Future Transport Plan, to understand how to better service the region. The NSW Government is currently preparing the Draft Central Coast Future Transport Plan. Council and DPE are important stakeholders in the development of this plan and will have the opportunity for comment and input throughout the development of the plan. 	- Noted and supported.
12. D13606888	 Economy: Is there something that compares proposed yields from NWSSP and GLMSP precincts? Proposed change of employment land in NWSSP precinct 16 to residential (GLMSP precinct 5) – Need to better understand consequences for meeting employment land needs in NWSSP/LGA. 	 Comparison between NWSSP, GLMSP and Forecast ID projections can be found on Page 100. Employment land yield comparison has now also been added. The GLMSP residential dwelling/population projections are higher than the NWSSP projections. The GLMSP employment projection is only slightly lower than the NWSSP projections (825 jobs compared to 945 jobs respectively). It is Council's position (based on the Employment Lands Analysis) that the future supply of employment land was too high and could be reduced by a small margin. In addition, the owners of the former Munmorah Power Station site have prepared a masterplan that includes a substantial area of proposed employment lands. This will more than offset any loss of employment lands within the GLMSP area.

TRIM doc no.		Issues Raised (Summary)		Response
	emp the	consideration been given to how the proposed changes to ployment/residential precincts could be viewed in other parts of LGA where the NWSSP designates the land as future ployment?	-	See comment above. Council believes that the sites that changed designation from Employment to residential land have the benefit of being located adjacent to residential land, and located on the periphery of the employment lands area for the NWSSP. NWSSP Precincts 10, 11, 12, 13 and 14 do not share this circumstance.
	One opp	note the comments about employment land (from Hill PDA). of the NWSSP's considerations was to provide sufficient ortunity for employment near the potential residential growth s. Has this been considered in Hill PDA work?	-	The GLMSP employment projections are only slightly lower than the NWSSP projections, and it is Council's position that the future supply of employment land was too high and could be reduced by a small margin. In addition, the owners of the former Munmorah Power Station site have prepared a masterplan that includes a substantial area of proposed employment lands. This will more than offset any loss of employment lands within the GLMSP area.
		PDA comment re. fragmenting other employment lands by eloping employment here is unclear.	-	The intent of the comment in the Hill PDA report re: Fragmentation is relevant to the recommendation of the report that early development of the GLMSP employment lands could negatively impact the performance of employment zones such as the WEZ.
		g: itional residential land has been identified at Chain Valley Bay vISP precinct 7). What is the basis for these proposed changes?	-	The exhibited draft GLMSP proposed an additional potential future residential area at 48 Sunset Parade, Chain Valley Bay. After further consideration, it was decided that adding the Kariola Street, Chain Valley Bay property was a logical extension to the existing residential area of Chain Valley Bay. However, only half of this site is proposed as part of the GLMSP as it has been determined that an adequate bushland connection to Lake Macquarie is required. Therefore, the northern half of the Kariola Street site is identified as part of the biodiversity corridor.
	Other			
		uld a similar process to GLMSP and potential outcome (review of incts) be proposed for the rest of the NWSSP area?	-	Council is currently preparing a Structure Plan for the Greater Warnervale area which covers the remainder of future residential land, except for the small precinct at Summerland Point.
	and Stra doc	tegic Sites in NWSSP - Given different land use expectations potential conflicts, suggest documenting how these went from tegic Sites, to Green Corridors and res areas and have a umented process (similar to former Wyong Shire Council's ronmental Management Framework for Wyong LEP 2013).	-	Strategically Located, Constrained Sites added to Structure Plan under Precinct 10. Only a very small portion of land identified within these sites is not identified within the GLMSP, and this is based on the required width of biodiversity corridor, flooding and drainage constraints.

TRIM doc no.	Issues Raised (Summary)	Response
	 End product - Suggest final 'Structure Plan' might be a briefer document without the evidence at the front and primarily comprising maps, action plans and staging and sequencing. Need to consider and discuss with Council in more detail. Need to consider triggers for future stages, funding of lead-in infrastructure, consequences of out-of-sequence development, precinct v part- precinct rezoning. 	 It is likely that the Executive Summary will be utilised as a brief version of the Structure Plan. Noted and agreed.
13. D13637859	 Land Rezoning request / Change of designation The Draft Structure plan appears to create a "hard boundary" for the biodiversity corridor and therefore the development footprint of the 	 The biodiversity corridor is an essential component of regional planning for the Central Coast, and represents the only available
	Lake Munmorah site. It is requested that Council further consult with Darkinjung LALC as they finalise biodiversity and habitat connectivity studies before final adoption of the Structure Plan. Final adoption of the Structure Plan should not occur until these matters have been properly investigated to ensure opportunity is not lost because of potentially premature policy settings.	east-west corridor within the Central Coast, and represents the only available east-west corridor within the Central Coast. It is important that the connectivity of this corridor is not compromised.
	2. There is Crown Land within the proposed biodiversity corridor along the east-west spine of the Draft Structure Plan area that Darkinjung LALC have claimed. The redevelopment potential of this land has not been comprehensively investigated. It is, therefore, requested that Council continue to consult with Darkinjung LALC as required by Direction 6 of the Central Coast Regional Plan 2036 (CCRP) and the Memorandum of Understanding (MOU) with Darkinjung LALC to further investigate the redevelopment potential of this land. Again, it is requested that final adoption of the Structure plan should not occur until these investigations have been undertaken. In this way, opportunities that may otherwise exist to satisfy	 Council will continue to consult extensively with the DLALC in regard to the relevant Planning Proposals that come into Council. In terms of the GLMSP and the land claims process, it is not considered necessary or prudent to delay adoption of the document, given the potential time delays that could occur with the land claims process.
	In this way, opportunities that may otherwise exist to satisfy objectives of the CCRP are not ruled out.	