

Executive Summary

Overview

The Greater Lake Munmorah Structure Plan establishes a framework to guide the future growth of the study area from approximately 8,600 people to approximately 15,000 people. It is guided by a vision that aims to support sustainable growth and has been developed through significant analysis and stakeholder engagement.

Structure Plan Components :

The Greater Lake Munmorah Structure Plan is divided into 2 separate parts, with Part 1 establishing the current conditions within the study area, and Part 2 identifying the way forward.

The Study Area

The study area is an extensive area that covers the suburbs of Lake Munmorah, Kingfisher Shores, Doyalson North, Chain Valley Bay and a small area of Crangan Bay.

The large study area has been selected in order to ensure that this Structure Plan further refines future land uses in this area, as identified at a high-level by the NSW Government's North Wyong Shire Structure Plan (NWSSP). Therefore, the entire area identified within the NWSSP for future employment and residential land use along this portion of the Pacific Highway, as well as the area identified as a future biodiversity corridor, is included in the study area.





4

GREATER LAKE MUNMORAH STRUCTURE PLAN - Land Use Strategy

Figure 4: Household Incomes

Attachment 2 Draft Greater Lake Munmorah Structure Plan

Executive Summary Greater Lake Munmorah A profile of Greater Lake Munmorah Part 1, Section 3.0 discusses the profile of the study area and the study areas Central Coast region population, respectively. The population profile includes age structure, 8,596 employment types and household demographics. people live on Note: Unless otherwise stated, data has been sourced from Australian Bureau of Statistics, Census of the Central Coast people live within the Population and Housing 2016. Compiled by .id, the population experts. (ABS ERP 2018) Greater Lake Munmorah study area (ABS ERP 2018) 12.1 12.6 13.2 Figure 2: Occupations 27.4 % 46.8 % 7.1 % 7.2 % 14 % 9.2 % 24.4 % 41.8 % 23.4 % 18.1 % 39.1 % NEW SOUTH WALES 8.9 % Figure 5: Educational Qualifications Figure 6: Household Types 13.3 Figure 3: Age Structure WEEKLY **GREATER LAKE MUNMORAH STRUCTURE PLAN** - Land Use Strategy



Executive Summary



Existing Conditions - Setting the scene for Greater Lake Munmorah

Part 1, Section 4.0 provides an overview of the key strengths and weaknesses identified for this Structure Plan study area, which leads into Part 2, Section 2.0 - Opportunities to address these issues.

ENVIRONMENTAL

- Limited visual connection from streets to foreshore.
- Cluttered visual landscape which often interferes with the natural beauty of the area.
- Presence of Ecologically Endangered Communities and threatened species.
- The need to define biodiversity corridors.

HAZARDS

- Significant bushfire hazard.
- Potential land contamination Properties identified on Council's contaminated land register.
- Prevalence of dispersive soils.
- Significant flood hazard.
- The need to prepare for impact of climate change.

SERVICING

- Sequencing of development Development out-of-sync with NWSSP staging can add significant cost.
- Funding Who pays for lead-in infrastructure?

- Sewer Servicing Capacity constraints.
- Sewerage Treatment Plant Potential odour issues.
- Easements Significant TransGrid transmission line easement.

TRANSPORT

- Pacific Highway cuts the study area into Northern and Southern areas
- Carters Road intersection issues during peak school times.
- · Limited access to public transport services.

RECREATION

- · Limited physical connections to Lake Foreshore.
- Discontinuous walking and cycling networks.
- Limited pedestrian access to playground facilities.
- Limited access to sportsground facilities.

COMMUNITY

- Many residents are isolated from services and facilities.
- Ageing population with areas of socio-economic disadvantage.
- Existing Community Facilities limited in use and functionality.

ECONOMY

- No single Town Centre to act as a community hub.
- Neighbourhood Centres lack aesthetic amenity and character.
- Limited access to local employment.

LAND USE CONFLICTS

- Underground mining, resource land and surface development restrictions
- Current rezoning proposals out-of-sync with NWSSP development timeframes

CHARACTER

 No defined character for this area due to haphazard development patterns.

PRECINCTS

 Further refinement of the NWSSP precincts, and staging of development, is required.





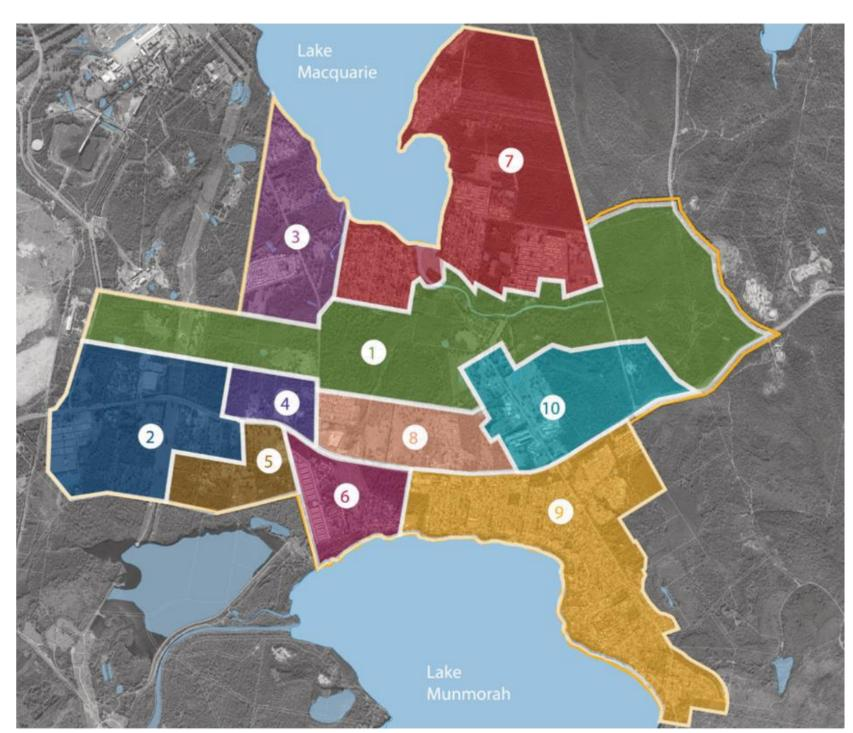


Executive Summary



The Precincts

Part 1, Section 5.0 identifies the 10 distinct precincts within the Study





LEGEND

Precinct 1- Green Corridor Precinct 2- Employment Lands Precinct 3- Kingfisher Shores Precinct 4- Sportsground Precinct 5- Saliena Avenue Precinct 6- Kamilaroo Avenue Precinct 7- Chain Valley Bay Precinct 8- Northern Lake Munmorah Precinct 9- Southern Lake Munmorah Precinct 10- Carters Road School Precinct



Executive Summary



Community Vision

The engagement period for the Greater Lake Munmorah Structure Plan ran for 60 days between March-May 2019. During this time, 48 formal submissions were received, and 214 pins dropped on the Social Pinpoint interactive map of the area.

Council staff were available for a 5-hour period and 3-hour period over 2 separate days at Lake Munmorah Bowling Club, during which time 168 people participated face to face with Council staff.

DROP-IN SESSIONS / SOCIAL PINPOINT

The majority of comments received at both the drop-in information sessions, and the Social Pinpoint interactive mapping program were in relation to:

- Recreation Need for improved quality/options (31)
- Roads Safety/Capacity (27)
- Recreation Shared pathways (24)
- Environment (22)
- Roads Condition (20)
- Water quality of Lake Munmorah / Lake Budgewoi (17)
- Flood mapping (7)

WRITTEN SUBMISSIONS

The majority of written submissions were in relation to:

- Environment (12)
- Roads Safety/Capacity (12)
- Public transport (8)
- Economy (8)
- Recreation Shared pathways (6)
- Redundant electricity easement Carters Road (6)

Therefore, it can be seen that the 3 main issues of concerns to the Greater Lake Munmorah community are:

- 1. Adequate provision and quality of recreation facilities, including shared pathways
- 2. Improved road maintenance and infrastructure
- 3. Ensuring the protection of the areas unique environmental attributes

These results generally align with the results of the Community Strategic Plan engagement period for the Northern Lakes area, with the 3 major areas identified for improvement being:

- 1. Improved road maintenance and infrastructure
- 2. Improved drainage / kerb and guttering
- Improved footpaths

The Structure Plan aims to improve the key issues of transport, recreation, and environment. Other issues, such as lake quality and kerb and guttering, are beyond the scope of this study.



Figure 8: Community Strategic Plan results - Northern Lakes





Executive Summary



Opportunities

Part 2, Section 2 provides a number of opportunities for the future growth of the study area, focusing on aspects such as future land uses, transport networks, infrastructure, open space and environmental features. The following table is a consolidated action plan for implementing the Urban Design Framework, incorporating the objectives and actions discussed in the Structure Plan. The following timelines apply to the priorities:

	edium : 5 - 10 years Long : 10 years plus On-going : continual / as needs arise	Dagwayaihilita	Timina
Issue	Project	Responsibility	Timing
Environmental	Review land zoning within the biodiversity corridor, as part of precinct-based rezoning investigations.	Council / Environment, Energy and Science	Ongoing
	Pursue installation of biodiversity crossing structures and exclusion fencing across the Pacific Highway corridor, to reduce the fauna crossing barriers whilst reducing roadkill incidents.	Council / TfNSW	Medium
	Pursue a program of street tree plantings along the wider parts of the Pacific Highway median strip, which will assist in safe crossing opportunities for fauna.	Council / TfNSW	Medium
	Pursue regeneration of natural bushland to the north of the ash dam, and stringent management requirements as part of any future redevelopment plans for the Power Station site.	Council / Landowner	Long term
	Undertake a sign audit and remove old and redundant signs, replace with new or consolidated signs where possible, and provide a consistent style.	Council	Medium
	Encourage the under-grounding of existing electricity supply infrastructure in high profile locations. All new electricity supply infrastructure must be provided underground, where possible.	Council / Developer	Ongoing
	Review suitability of purchasing strategic sites to improve access and visual connection to the Lake Munmorah foreshore.	Council	Long Term
	As part of new developments, a vegetated landscape treatment must be provided to the Pacific Highway, to provide a buffer for residents, as well as to improve visual amenity of the area.	Developer	Ongoing
Hazards	Geotechnical studies may be necessary to develop on sites where dispersive soils are present.	Developer/ Council	Ongoing
	Ensure that new residential subdivisions incorporate roads as buffers between private properties and vegetation in the biodiversity corridor.	Developer/ Council	Ongoing
	Retain overland flow paths in most instances, rather than piping.	Developer / Council	Ongoing
	Ensure development on flood prone land is assessed on its merits, while ensuring the impacts of flooding on the community are reduced using ecologically positive methods.	Developer / Council	Ongoing
	Implement a street tree planting program on the following streets: 1. Pacific Highway (subject to TfNSW approval) 4. Elizabeth Bay Drive 2. Tall Timbers Road 5. Chain Valley Bay Road 3. Carters Road	Council / Developer	Medium
	Ensure that elements of Water Sensitive Urban Design are integrated into new development	Council / Developer	Ongoing
Servicing	Review Development Servicing Plan for the study area.	Council	Short Term
	Prepare a hydraulic sewer model for sewer catchments to ensure a holistic capacity review and refine Development Servicing Plan.	Council	Short Term
	Ensure that rezoning applications are not approved within the odour contour area, without a Voluntary Planning Agreement (or similar) committing to mitigating odours.	Developer	Ongoing
	Ensure that no inappropriate development is permitted within electrical transmission line easements.	Council	Ongoing
Transport	Provide a connector road between Tall Timbers Road and Carters Road to service Precinct 8.	Developer	Short Term
	Provide a connector road between Rutleys Road and Tall Timbers Road to service the future employment lands precinct.	Developer	Long Term
	Provide a connector road between Saliena Avenue and Basford Road to service Precinct 5.	Developer	Long Term
	Provide a connector road between Chain Valley Bay Road and Carters Road.	Developer	Short Term
	Investigate provision of a connector road between Saliena Avenue and Kamilaroo Avenue.	Council	Long Term
	Liaise with NSW National Parks and Wildlife regarding the potential for construction of a connector road between Chain Valley Bay Road and Kanangra Drive.	Council	Long Term
	Investigate provision of a signalised intersection, including pedestrian crossing, at the junction of Chain Valley Bay Road/Pacific Highway to service Precinct 7 and 10.	Developer/ TfNSW	Short Term

Issue

Transport (ctd)

Recreation

Community

Economy

Character

Land Use Conflicts

Executive Summar	y 🖊	
Project Project	Responsibility	Timing
Incorporate appropriate road design and construction costs into a Section 7.11 Development Contributions Plan (where relevant).	Council	Short Term
Council to encourage access to public transport services by ensuring that: Housing and subdivision designs are to integrate with land use, transport and access, both pedestrian and vehicular. Walking and cycling networks are aligned with public transport routes to improve accessibility to public transport. Bus stops are provided in locations as nominated by the relevant authority. A bus interchange is provided as part of the Lake Munmorah Local Centre expansion.	Council	Ongoing
Prepare a package of proposed improvements for the Pacific Highway corridor, for lodgement with the TfNSW (note TfNSW has final decision-making authority): Improve lighting along the Pacific Highway between Carters Road and Chain Valley Bay Road to ensure that the safety and usability is improved for the community. Reduce maximum speed limit to 60km/hour at a minimum, and Incorporate more pedestrian crossings. Implement a program of street tree plantings, including median plantings, to provide shaded spaces and buffering to the Pacific Highway for shared pathway users.	Council/ TfNSW	Medium Term
Require Safe System Assessments for any new rezoning proposals,	Developer	Ongoing
 Council can improve walking and cycling networks in the study area by ensuring: Walking and cycling networks are incorporated into subdivision design and constructed by developers as part of subdivision works. Walking and cycling networks must be designed to ensure safe, amenable and convenient pedestrian and cycle connections. Footpath and cycle path widths are increased in areas expecting higher usage such as near schools, community centres, local centres, public transport interchanges. Pedestrian and cycle crossings are provided at all relevant intersections and along key desire lines 	Council / Developer	Ongoing
Investigate options for the following recreation facilities: Colongra Bay Reserve playground – either replace old facilities or incorporate new facilities. Liaise with NPWS to coordinate delivery of a play-space at Elizabeth Bay Dr (Munmorah State Conservation Area). Consider opportunities to encourage more public use for the reserve at the end of Greenacre Avenue. Continue to coordinate the delivery of the play-space adjacent to Gumbuyah Reserve on Tall Timbers Road.	Council	Medium Term
Require precinct based rezonings to incorporate playground/park space into concept plans.	Developer	Ongoing
Coordinate the delivery of a new sports field at Tall Timbers Road (north of Gumbuyah Oval).	Council	Long Term
Coordinate the embellishment of the basketball and tennis courts at Acacia Avenue, Lake Munmorah.	Council	Medium
Upgrade/embellish Lake Munmorah Colongra Bay Hall to increase functionality and meet community needs	Council	Short Term
Investigate the need and possible locations for a multi-purpose community facility in proximity to Lake Munmorah Local Centre	Council	Medium
Liaise with owners of the Lake Munmorah Local Centre site to discuss options for developing the adjacent vacant land as a Town Centre to cater for the growing population.	Council	Short Term
Prepare a Master Plan for the Lake Munmorah Local Centre, in consultation with the landowner and incorporate outcomes into the site specific DCP chapter.	Council	Medium
Prepare a Public Domain Plan for the Chain Valley Bay Neighbourhood Centre	Council	Medium
Prepare a Public Domain Plan for the Lake Munmorah Neighbourhood Centre	Council	Medium
Undertake a review and update of the Northern Districts Contributions Plan	Council	Short Term
Rezoning of land for employment uses to be identified as long term, in order to ensure take-up of the WEZ lands is not discouraged.	Council	Long Term
Employment land with a frontage to the Pacific Highway should incorporate significant levels of landscaping, locate parking to the rear of the building and screen loading/service areas.	Developer	Ongoing

Ongoing

Ongoing

Short Term

Council

Council

Council

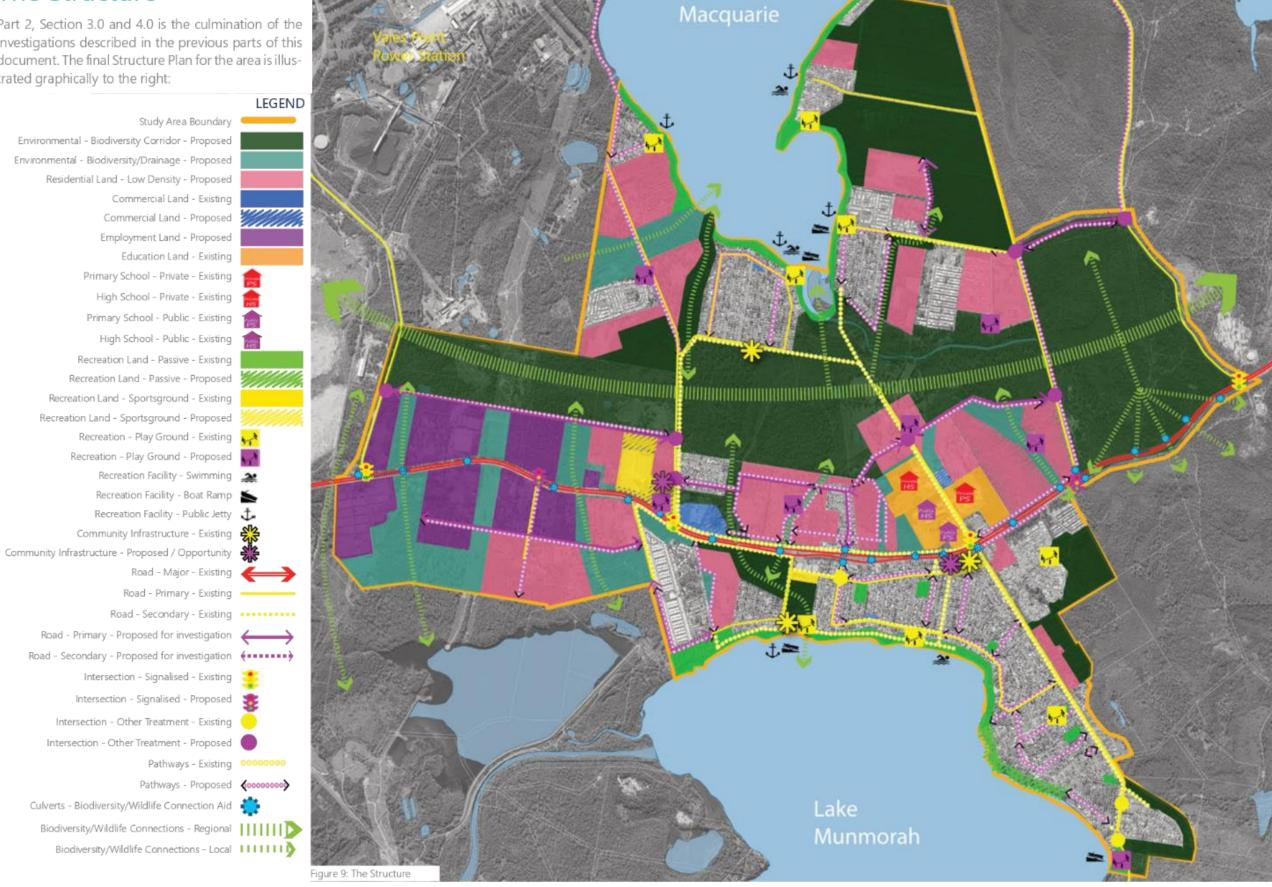
Prepare a site-specific sections of the Greater Lake Munmorah DCP chapter to further refine development precincts as necessary. These provisions will be progressively compiled into

Prepare an overarching Greater Lake Munmorah chapter of the Central Coast Development Control Plan (DCP) to guide development of the study area.

Implement a staged program of Planning Proposals to ensure the study area is developed in a responsible and sustainable manner.

The Structure

Part 2, Section 3.0 and 4.0 is the culmination of the investigations described in the previous parts of this document. The final Structure Plan for the area is illustrated graphically to the right:





Executive Summary

The Figures

The Greater Lake Munmorah Structure Plan identifies opportunities for approximately:

- 3,019 additional residential dwellings
- 6,884 additional residents, and
- 1,651 additional jobs.

Size of Study Area	1,524 ha
Population	
Current Population (2018)	8,596
Future Additional Population based on Greater Lake Munmorah Structure Plan single dwellings x 2.28	6,884
Future Additional Population based on Forecast ID projections	6,732
Future Additional Population based on NWSSP x 2.28	6,010
Dwellings	
Current Dwellings (2017)	3,841
Future Additional Dwellings based on Greater Lake Munmorah Structure Plan single dwellings	3,019
Future Additional Dwellings based on Forecast ID projections	3,347
Future Additional Dwellings based on NWSSP projections	2,636
Jobs	
Current Jobs(2017)	1,737 *
Future Additional Jobs based on Greater Lake Munmorah Structure Plan Employment Lands **	1,651
Future Additional Jobs based on NWSSP Employment Lands (Precinct 16) **	1,890

^{*} Includes suburb of Mannering Park (outside Greater Lake Munmorah Structure Plan study area) - Sourced from economy.id.com.au based on ABS statistics.



^{**} Based on 20 jobs / hectare.

Executive Summary



Implementation

IMPLEMENTATION PLAN

Part 2, Section 5.0 is the implementation component of the Structure Plan. The Implementation Plan identifies the key actions arising from the plan, as well as the organisation with the main responsibility for the action. Maintaining a strict approach to implementing the actions of this plan will ensure that the Greater Lake Munmorah area remains a priority for the Central Coast Council organisation.

PRECINCT PLANNING

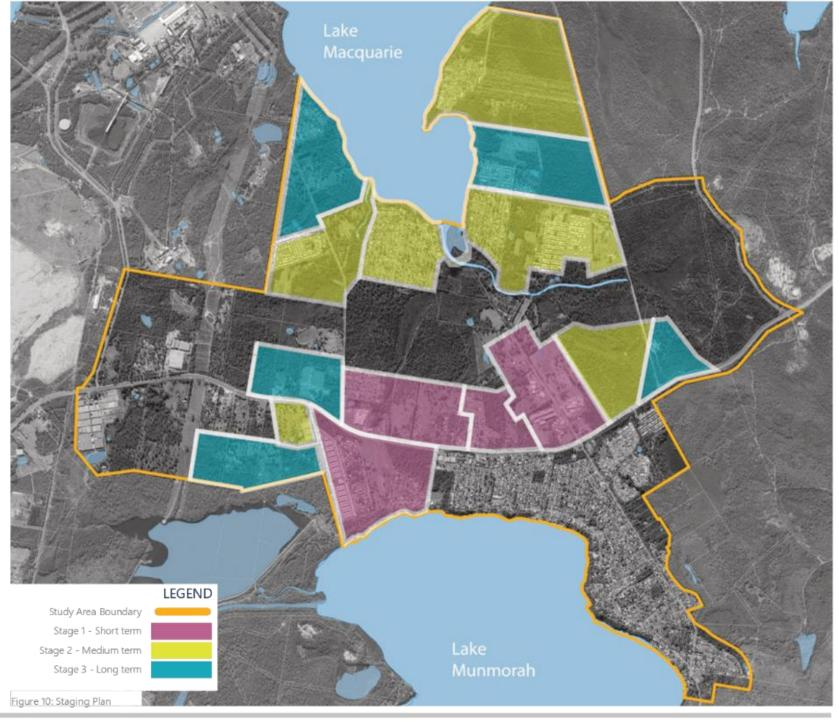
This Structure Plan is a high level framework that is not intended to resolve all issues associated with the study area. Current planning controls such as zoning, minimum lot sizes and building heights constrain the proposed development identified in this Structure Plan and will need to be amended to enable development. This Structure Plan does not amend these controls. Instead, it is anticipated that the outcomes of this Structure Plan will be implemented through local planning proposals, prepared by land owners to amend the zoning and/or planning controls that apply to their land.

Potential development precincts have been further divided into smaller precincts, based on land ownership, topographic features and location. Rezoning proponents will be required to group rezoning proposals together by the relevant precinct. It is anticipated that this refinement of precincts will enable more positive development outcomes for the area, enabling Council to more holistically assess development proposals.

This Structure Plan identifies a staging plan for these refined precincts, shown in Figure 10. Planning Proposals should be staged in accordance with the staging plan.

SUPPORTING DOCUMENTS

A development control plan chapter, masterplans and a public domain strategy will also be developed to guide the future development of the study area.





PART 1.

1.0 INTRODUCTION

- 1.1 Regional Context
- 1.2 The Study Area
- 1.3 Why a Structure Plan?
- 1.4 Purpose of the Structure Plan
- 1.5 Structure Plan objectives

2.0 STRATEGIC CONTEXT

- 2.1 Central Coast Regional Plan
- 2.2 North Wyong Shire Structure Plan
- 2.3 Settlement Strategy
- 2.4 Employment Lands Study
- 2.5 Retail Centres Strategy
- 2.6 One Central Coast


3.0 GREATER LAKE MUNMORAH NOW

- 3.1 Study Area Profile
- 3.2 Population Profile
- 3.3 Existing Conditions


4.0 EXISTING CONDITIONS 5.0 THE PRECINCTS

- 4.1 Environment
- 4.2 Hazards
- 4.3 Servicing
- 4.4 Transport
- 4.5 Recreation
- 4.6 Community
- 4.7 Economy
- 4.8 Land Use Conflicts
- 4.9 Character

- 5.1 Precinct 1: Biodiversity Corridor
- 5.2 Precinct 2: Employment Lands
- 5.3 Precinct 3: Kingfisher Shores
- 5.4 Precinct 4: Sportsground
- 5.5 Precinct 5: Saliena Avenue
- 5.6 Precinct 6: Kamilaroo Avenue
- 5.7 Precinct 7: Chain Valley Bay
- 5.8 Precinct 8: Northern Lake Munmorah
- 5.9 Precinct 9: Southern Lake Munmorah
- 5.10 Precinct 10: Education Precinc







Introduction



1.1 Regional Context

The Greater Lake Munmorah area is located in the north-east of the Central Coast Council LGA and is bounded by Lake Macquarie and Munmorah State Conservation Areas to the east, Lake Macquarie to the north, Lake Munmorah to the south, and Doyalson to the west. It is one of two northern gateways of Central Coast Local Government Area (LGA) and the main gateway into eastern Lake Macquarie LGA. The Pacific Highway runs in an east-west direction through the study area and is a major traffic corridor connecting the northern half of the LGA to Lake Macquarie east, and further north to Newcastle City. The study area is moderately isolated from the major residential areas to the south, with the closest major shopping centre located 10km to the south at Lake Haven.

The M1 Motorway is located approximately 12km to the west, Wyee train station is located 9km to the north-west and Warnervale train station 15km south-west. The area is serviced by a recently constructed supermarket located in the B2 Local Centre zone at Tall Timbers Road, Lake Munmorah, as well as 2 neighbourhood centres at Anita Avenue, Lake Munmorah and Lloyd Avenue, Chain Valley Bay.

1.2 The Study Area

The study area is depicted in Figure 2, left.

The study area is an extensive area that covers the suburbs of Lake Munmorah, Kingfisher Shores, Doyalson North, Chain Valley Bay and a small area of Crangan Bay.

The large study area has been selected in order to ensure that this Structure Plan further refines future land uses in this area, as identified at a high-level by the NSW Government's North Wyong Shire Structure Plan (NWSSP). Therefore, the entire area identified within the NWSSP for future employment and residential land use along this portion of the Pacific Highway, as well as the area identified as a future biodiversity corridor, is included in the study area.

The study area is characterised to the south and north by low density residential areas skirting Lake Munmorah and Lake Macquarie water bodies respectively, to the east by conservation reserves of high ecological value, and in the centre of the study area and to the west by more rural activities and rural residential development. There are two power stations nearby including the now decommissioned Munmorah Power Station at Colongra to the southwest, and Vales Point Power Station to the north-west, which remains operational.

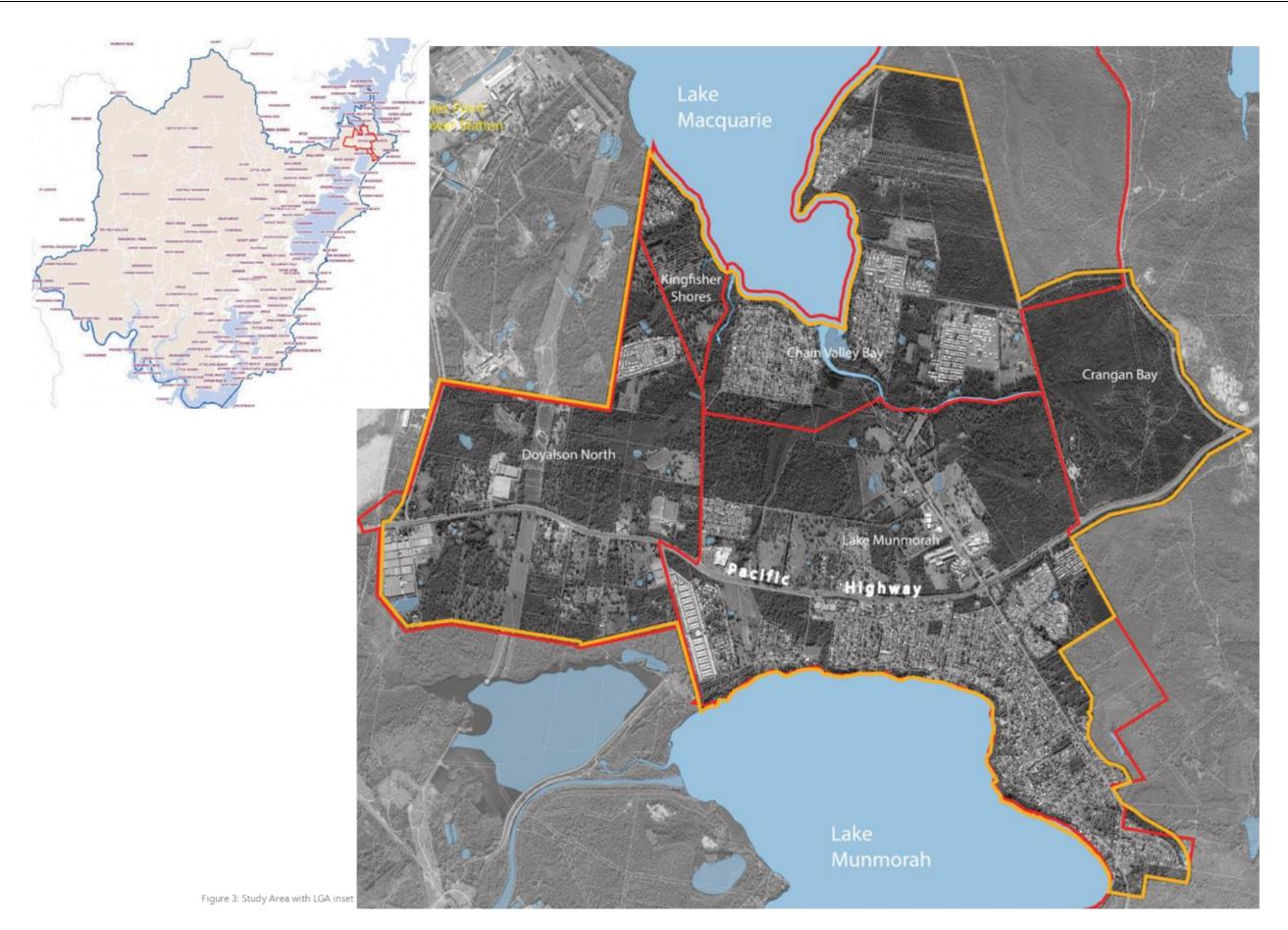


Figure 1: Chain Valley Bay



Figure 2: Lake Munmorah foreshore









Why A Structure Plan?

The Greater Lake Munmorah Structure Plan project (this Structure Plan) has commenced as a result of an identified need to accommodate population growth in the north-east of the Central Coast LGA. The State Government's North Wyong Shire Structure Plan (2012) identifies a large area of land within the study area for long-term regional greenfield residential and employment land. The North Wyong Shire Structure Plan (2012) identifies the following timeframes for staging of development in this area:

- · Short Land already zoned and serviced
- · Medium Land that is expected to be rezoned in the next 15 years (from 2012)
- · Long Land this is not expected to be rezoned in the next 15 years (from 2012).

This area has historically been identified for longer-term development due to surface development restrictions related to underground mining within the area. However, these surface development restrictions over a large part of the study area have now been relaxed by Subsidence Advisory NSW. The development of the Lake Munmorah Shopping Centre on Tall Timbers Road has also provided stimulus for development within the area. A number of stimulus developments are also in the planning stages, including:

- 4 significant rezoning applications lodged, including a 150ha parcel in Chain Valley Bay.
- 2 significant recreation facilities (Skate Park and Regional Play-space) proposed for the area.

Therefore an opportunity exists to consider bringing development forward, and consider the study area in its entirety to ensure best outcomes for the current and future residents.

Council recognises the importance of developing a vision for the future development of the Lake Munmorah area, to ensure that development of this area occurs in an orderly and desirable manner. A detailed Structure Plan of the broader Lake Munmorah area is therefore required, prepared in consultation with the community and other stakeholders.

Purpose

This Structure Plan will set a coherent framework for development, facilitating the future growth and prosperity of the area, and will identify:

- Appropriate development footprints for new residential and employment land, and any relevant staging requirements; and
- Appropriate transport, environmental and open space networks to cater for expected population growth.

This Structure Plan will set the direction for detailed planning instruments, including Local Environmental Plans (LEPs) and Development Control Plans (DCPs), as well as higher level planning tools such as Masterplans and Public Domain Plans.

1.5 **Objectives**


The Structure Plan will set a local land use framework that:

- Addresses issues such as housing and employment land supply, infrastructure provision, environmental values, housing diversity, connectivity, traffic and transport, community infrastructure and the like.
- Accommodates a long term vision for the area over the next 30 years, by facilitating growth within the study area for the short, medium and long term – whilst still ensuring the orderly development of land.
- Enhances the existing public domain via identifying opportunities for Public Domain Plans and urban design guidelines, potential linkages and improvements to public spaces and streetscapes. This will include strengthening north-south connections between the existing residential area and green-field precincts.
- Enhances social interaction through careful placement of community and recreational facilities and infrastructure
- Promotes significant natural features, including waterfront areas and public reserves.
- Considers potential biodiversity corridors and linkages within the study area.
- Reviews the appropriateness of existing zones adopted under the Wyong Local Environmental Plan 2013 (WLEP 2013), guiding future LEP amendments.
- · Provides the next iteration of planning to further resolve ideas within the NWSSP.
- · Provides greater certainty to land owners, the community, and industry groups with regard to land use options and the location of future development and conservation areas within the study area.









Central Coast Regional Plan

The State Government's Central Coast Regional Plan (CCRP) is the blueprint for the next 20 years, and identifies that 41,500 new dwellings and 24,674 new jobs will be required by 2036, to accommodate up to 75,500 more people on the Central Coast. The CCRP sets 4 goals, as follows:

A PROSPEROUS CENTRAL COAST WITH MORE JOBS CLOSE TO HOME

- 1. Grow Gosford City Centre as the region's capital
- 2. Focus economic development in the Southern and Northern Growth Corridors
- 3. Support priority economic sectors
- 4. Strengthen inter/intra-regional connections for business
- 5. Support new and expanded industrial activity
- 6. Strengthen the economic self-determination of Aboriginal commu-
- 7. Increase job containment in the region

PROTECT THE NATURAL ENVIRONMENT AND MANAGE THE USE OF AGRICULTURAL AND RESOURCE LANDS

- 1. Recognise the cultural landscape of the Central Coast
- 2. Protect and enhance productive agricultural land
- 3. Secure the productivity and capacity of resource lands
- 4. Sustain / balance productive landscapes west of the M1
- 5. Protect and manage environmental values
- 6. Sustain water quality and security
- 7. Protect the coast and manage natural hazards and climate change

WELL-CONNECTED COMMUNITIES AND ATTRACTIVE LIFESTYLES

- 1. Create a well-planned, compact settlement pattern
- 2. Grow investment opportunities in the region's centres
- 3. Align land use and infrastructure planning
- 4. Create places that are inclusive, well-designed and offer attractive

A VARIETY OF HOUSING CHOICE TO SUIT NEEDS AND LIFESTYLES

Accelerate housing supply and improve housing choice

- 5. Grow housing choice in and around local centres
- 6. Provide housing choice to meet community needs
- 7. Deliver housing in new release areas that are best suited to building new communities
- 8. Manage rural lifestyles

In the CCRP, Lake Munmorah is identified as an 'Other Centre'. The closest Strategic Centre is the proposed Warnervale Town Centre, followed by Wyong and Tuggerah. Gosford is identified as the Regional City for the Central Coast. This Structure Plan will need to be consistent with the CCRP.

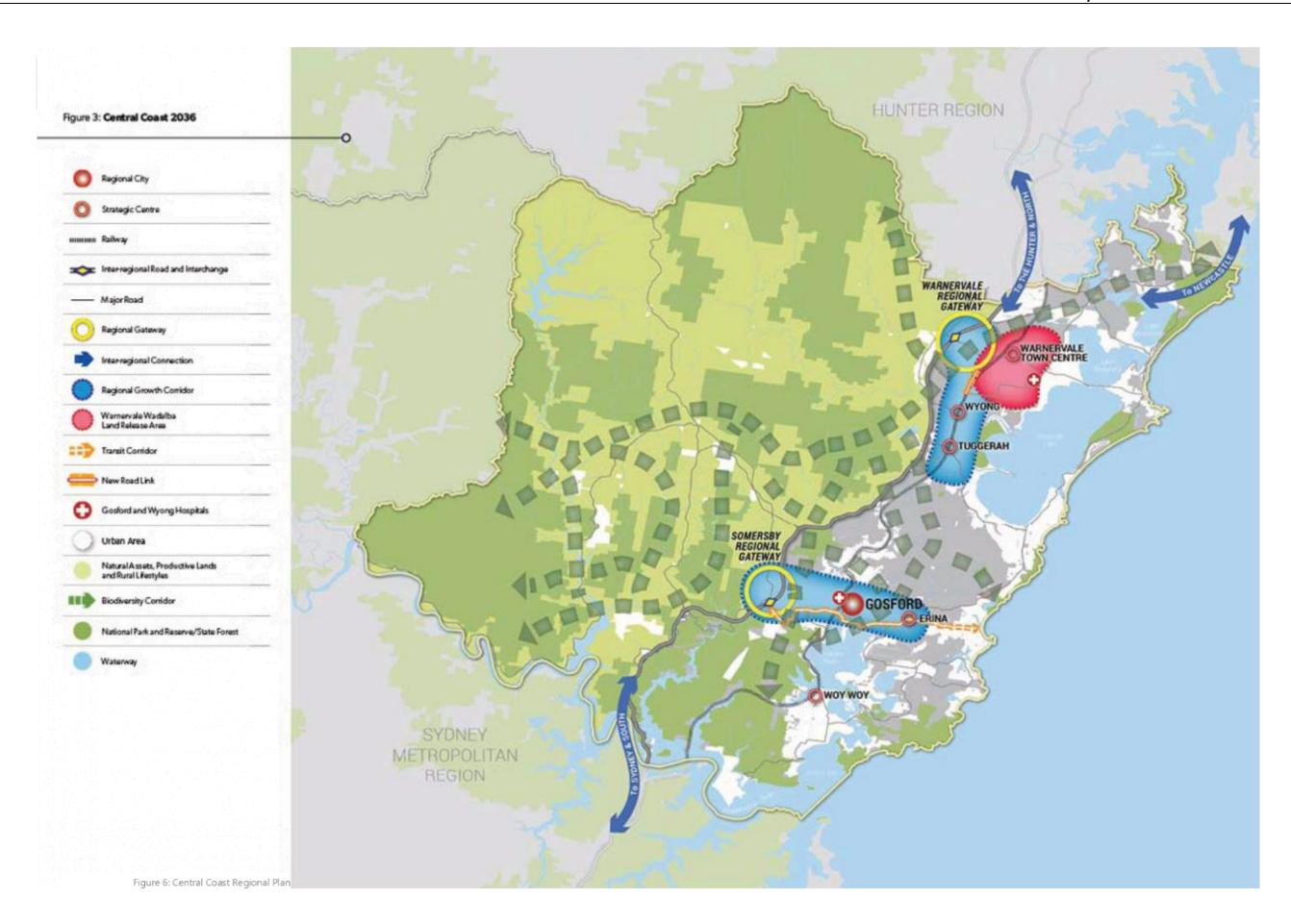


gure 4: Lake Munmorah foreshore



Figure 5: Local bushland





Strategic Context 21



North Wyong Shire Structure Plan

The study area is affected by the State Government's North Wyong Shire Structure Plan (NWSSP) which identifies future residential and employment precincts as well as areas that may be suitable for inclusion in a regional biodiversity corridor.

RESIDENTIAL AND EMPLOYMENT LAND

The NWSSP identifies residential development precincts within the study area that have the capacity to provide approximately 2,636 new dwellings. Land within the west of the study area is also identifies as a long term employment precinct. In 2013, Council prepared an Employment Lands Study (ELS), which found that there is currently sufficient employment lands in the former Wyong LGA. This land is likely to be exhausted by 2036 and new employment land will need to be activated by this time. The ELS notes that only 1/4 - 1/3 of future jobs are likely to be in broad hectare employment lands.

TIMEFRAMES

The NWSSP pre-dates the establishment of the Lake Munmorah Local Centre on the corner of the Pacific Highway and Tall Timbers Road. This centre has resulted in a growing interest from land owners and the community for continued growth in the medium term (within the next 10 years). The proposed development timeframes found within the NWSSP therefore should also be reviewed as part of this Structure Plan.

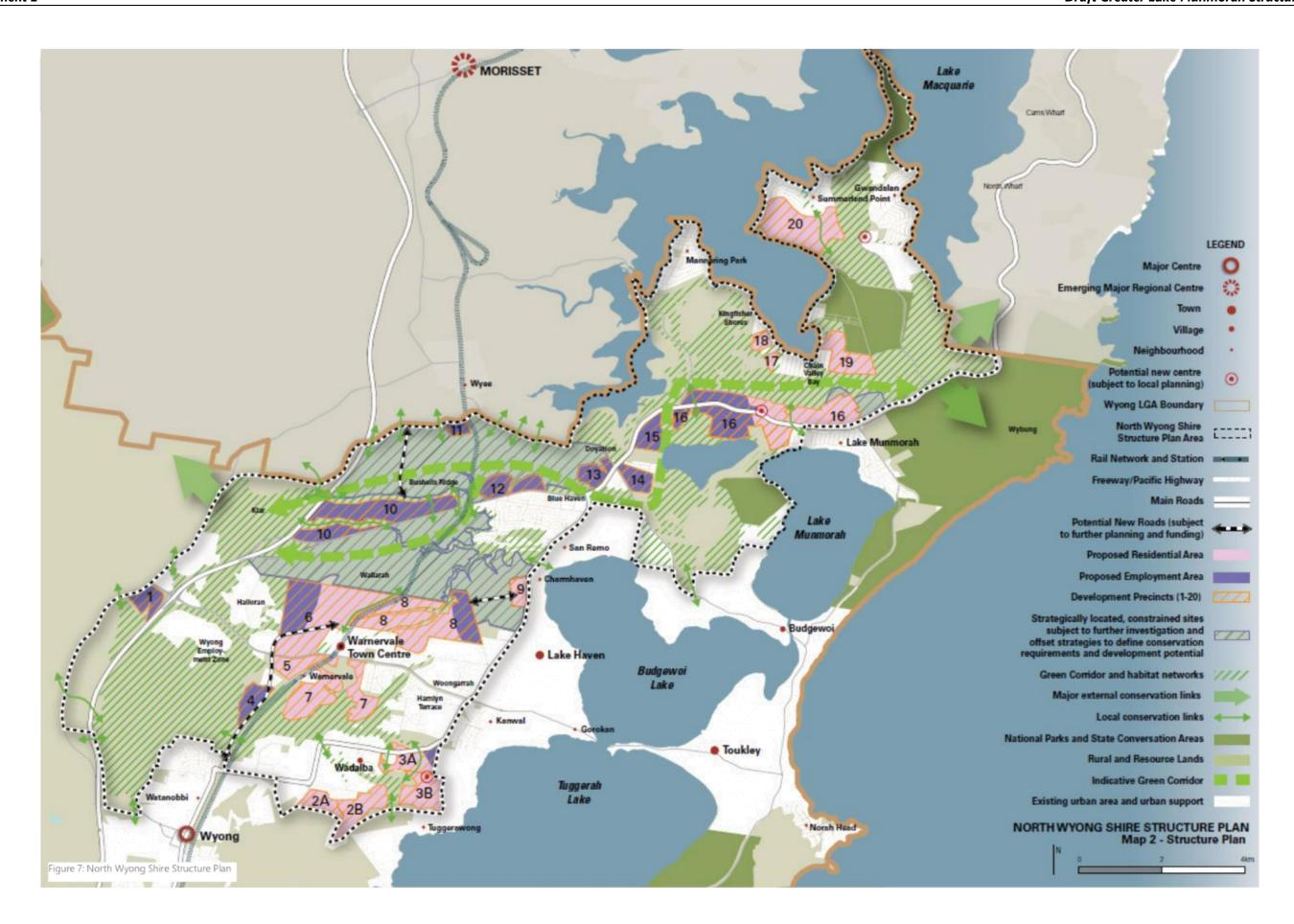
BIODIVERSITY CORRIDORS

The NWSSP identifies a regional biodiversity corridor which extends from Kiar and Bushells Ridge in the west to Wybung and Freemans in the east. The corridor aims to link the mountain areas in the west to the ocean foreshore in the east. This corridor provides a system of corridor and habitat networks for flora and fauna. The green corridor will also reinforce the landscape and visual setting for urban development within Wyong LGA.

It is important that this Structure Plan:

- · Reviews the current residential and employment lands precinct boundaries and determines the staging of Residential and Employment land release, and the likelihood of Employment Lands take-up. This analysis may result in a recommendation that the area of future employment land is reduced and the area of future residential land is increased. Consideration of potential issues that may arise if residential development is proposed within the current Employment Lands Precinct will also be required.
- Reviews the biodiversity corridors and strategically located, constrained sites. The NWSSP defines these sites as "Strategically located, constrained sites subject to further investigation and offset strategies to define conservation requirements and development potential".





Strategic Context ///



2.3 Settlement Strategy

The former Wyong Shire Council's Settlement Strategy was developed to provide a blueprint for the growth of the former Wyong LGA with accessible and reliable transport, a strong regional economy, a vibrant community and a healthy natural environment. The Settlement Strategy provides an analysis of demand, supply and nature of land and identifies where additional land may need to be set aside for residential, business and commercial development while retaining the natural environment.

The former Wyong Shire Council's Residential Development Strategy (RDS) was superseded by the Settlement Strategy. The Settlement Strategy recommends that Precinct 2 of the RDS be retained for consideration as a long term development site, in spite of this land being identified as potential biodiversity corridor. This Structure Plan gives consideration to these issues and supersedes any conflicting information found within the Settlement Strategy

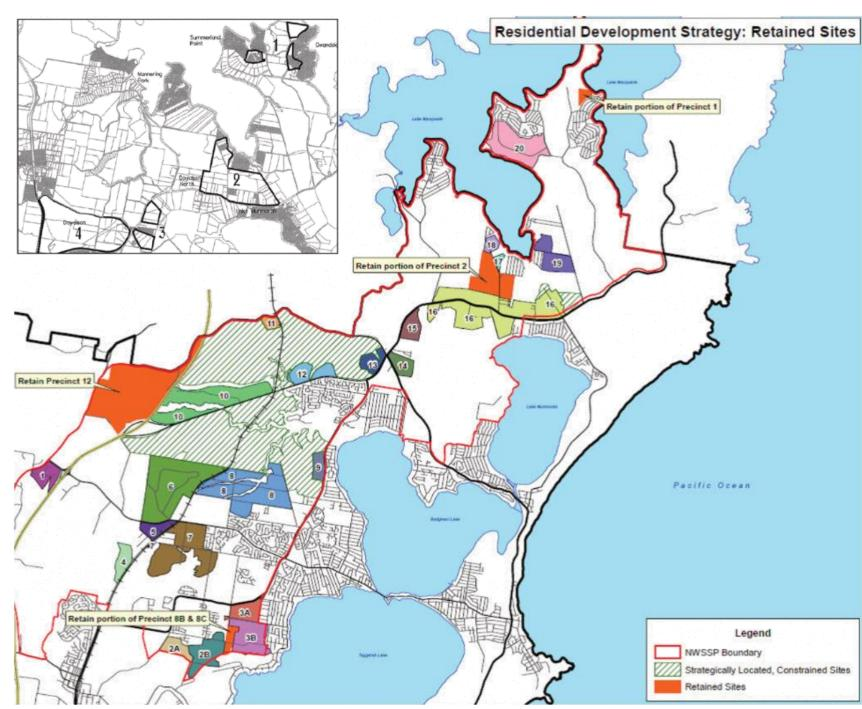


Figure 8: Wyong Shire Settlement Strategy



Strategic Context (2)

2.4 Employment Lands Study 3.5 Retail Centres Strategy

The Employment Land Study (ELS) identified the following timeframes for the proposed employment lands within the study area:

- · Doyalson South West and Doyalson North East - Land required >2025.
- Doyalson West, Doyalson East and Lake Munmorah - Land required >2036.

The ELS projected that there will be demand for approximately 695,000m² of additional employment land floorspace across the former Wyong LGA by 2036. Since there is currently approximately 1.12 million m² of additional floorspace capacity, there is sufficient supply across existing precincts, with spare capacity of around 425,000m2. Therefore, prior to 2036 there will be no need to rezone additional areas to industrial. However, Council needs to monitor demand, and manage the zoning and servicing of its employment land stock to accommodate possible changes to the local economy which lead to increased demand for land.

The ELS cautions that proposals for new employment areas should be tempered by realism in terms of future take up possibilities and infrastructure and servicing costs. A coordinated approach to employment land release ultimately represents the most efficient and cost sensible way to manage supply responses to demand.



Figure 9: Existing Retail Centre at Tall Timbers Road, Lake Munmorah

The Retail Centres Strategy (RCS) considers opportunities for the renewal of existing centres within the former Wyong LGA and establishes requirements for the development of new centres, having regard to future population growth. The RCS identifies Tuggerah as the former LGA's Major Centre, and Wyong, Bateau Bay, The Entrance, Lake Haven, Toukley and the proposed Warnervale Town Centre as Town Centres.

The RCS identified the 5.500m² Centre at Tall Timbers Road. Lake Munmorah as a Local Centre (the destination for convenience shopping for the surrounding local community). The RCS also estimated that, taking into account available expenditure from catchment households and the potential to attract some trade from beyond the catchment, the centre currently needs to attract around 35% of available retail expenditure from catchment households. Opportunities to expand should be restricted until there is significant population growth in the catchment. This Structure Plan will take into account these recommendations.

The study area also has 2 Neighbourhood Centres - a 705m² Centre at Anita Avenue, Lake Munmorah and a 449m² Centre at Lloyd Avenue, Chain Valley Bay, discussed further in "Issues" section of this structure plan.



Figure 10: Existing Neighbourhood Centre at Lake Munmorah

One Central Coast

The Central Coast Council Community Strategic Plan 2018 is a document which identifies the Central Coast community's five priority focus areas to create the best possible quality of life for residents, as follows: Belonging, Smart, Green, Responsible, Liveable.

This Structure Plan will need to be consistent with these objectives, in particular the following objectives:

- B4 Activate spaces and places to complement activity around town centres, foreshores, lakes and green spaces for families, community and visitors
- C1 Target economic development in growth areas and major centres and provide incentives to attract businesses to the Central Coast
- C3 Facilitate economic development to increase local employment opportunities and provide a range of jobs
- F1 Protect our rich environmental heritage by conserving beaches, waterways, bushland, wildlife corridors and inland areas and the diversity of local native species
- · F2 Promote greening and ensure the well-being of communities through the protection of local bushland, urban trees, tree canopies and expansion of the Coastal Open Space System (COSS)
- H1 Solve road and drainage problem areas and partner with State Government to improve road conditions
- H2 Improve pedestrian movement safety, speed and vehicle congestion around schools, town centres, neighbourhoods, and community facilities
- H4 Plan for adequate and sustainable infrastructure to meet future demand for transport, energy, telecommunications and a secure supply of drinking water
- 11 Preserve local character and protect our drinking water catchments, heritage and rural areas by concentrating development along transport corridors and town centres east of the M1
- 12 Ensure all new developments are well planned with good access to public transport, green space and community facilities and support active transport
- 13 Ensure land use planning and development is sustainable and environmentally sound and considers the importance of local habitat, biodiversity corridors, energy efficiency and stormwater management
- 14 Provide a range of housing options to meet the diverse and changing needs of the community including adequate affordable housing.





Greater Lake Munmorah Now 30

3.1 Age Profile

The population of the study area was 8,254 people in 2016 (ABS 2016), and 8,596 in 2018 (ABS ERP 2018). Between 2011 and 2018, the population increased by 939 people.

In 2016, 20.3% of the study area's population was aged between 0 and 19, and 39.5% were aged 60 years and over, compared with 24.7% and 27.1% respectively for the Central Coast LGA. The major differences between the age structure of the study area, and the Central Coast LGA were:

- · A larger percentage of seniors (70-84)
- A larger percentage of empty nester's and retirees (60-69)
- A smaller percentage of parents and homebuilders (35-49)
- A smaller percentage of young workers (25-34).

Between 2011-2016, the largest changes in age structure were in the following groups:

- Seniors (70-84) ▲ 309 people
- Young workers (25-34) ▲ 108 people
- Older workers and pre-retirees (50-59) ▲ 106 people
- Parents and homebuilders (35-49) ▼ 95 people.

3.2 Population Profile

The demographic makeup of the study area provides insights into the kinds of challenges the area faces as well as opportunities in the future.

CULTURAL DIVERSITY

In 2016:

- 3.9% of the study area population were Indigenous Australians. Between 2011 and 2016, the Indigenous population increased by 93 people.
- 80.9% of the study area population was born in Australia. This compares to 78.8% for the Central Coast LGA. Overall, 12.1% of the population was born overseas, compared with 14.6% for the Central Coast LGA.
- 2.6% of the study area population spoke a language other than English at home, compared to 5.8% for the Central Coast LGA.
- Between 2011 and 2016, the number of people born overseas increased by 47 people, and the number of people from a non-English speaking background increased by 80 people.

SOCIO-ECONOMIC DISADVANTAGE

The SEIFA Index of Disadvantage measures the relative level of socio-economic disadvantage based on a range of Census characteristics. A higher score on the index means a lower level of disadvantage. A lower score on the index means a higher level of disadvantage

In 2016, Lake Munmorah-Mannering Park scored 955 on the SEIFA index of disadvantage. This compares to a score of 989 for the wider Central Coast LGA.

3.3 Population Projection

By 2036, the study area population is forecast to grow to over 15,000, with an increase of over 3,300 dwellings during the period. This growth is primarily due to in-migration; however natural increase/decrease is also included in this figure. This data is based on .id the population experts forecasting, and has been further refined by this Structure Plan. For more information, see Part 2, Section 2 - Opportunities.

Note: Unless otherwise stated, data has been sourced from Australian Bureau of Statistics, Census of Population and Housing 2016. Compiled by .id, the population experts.



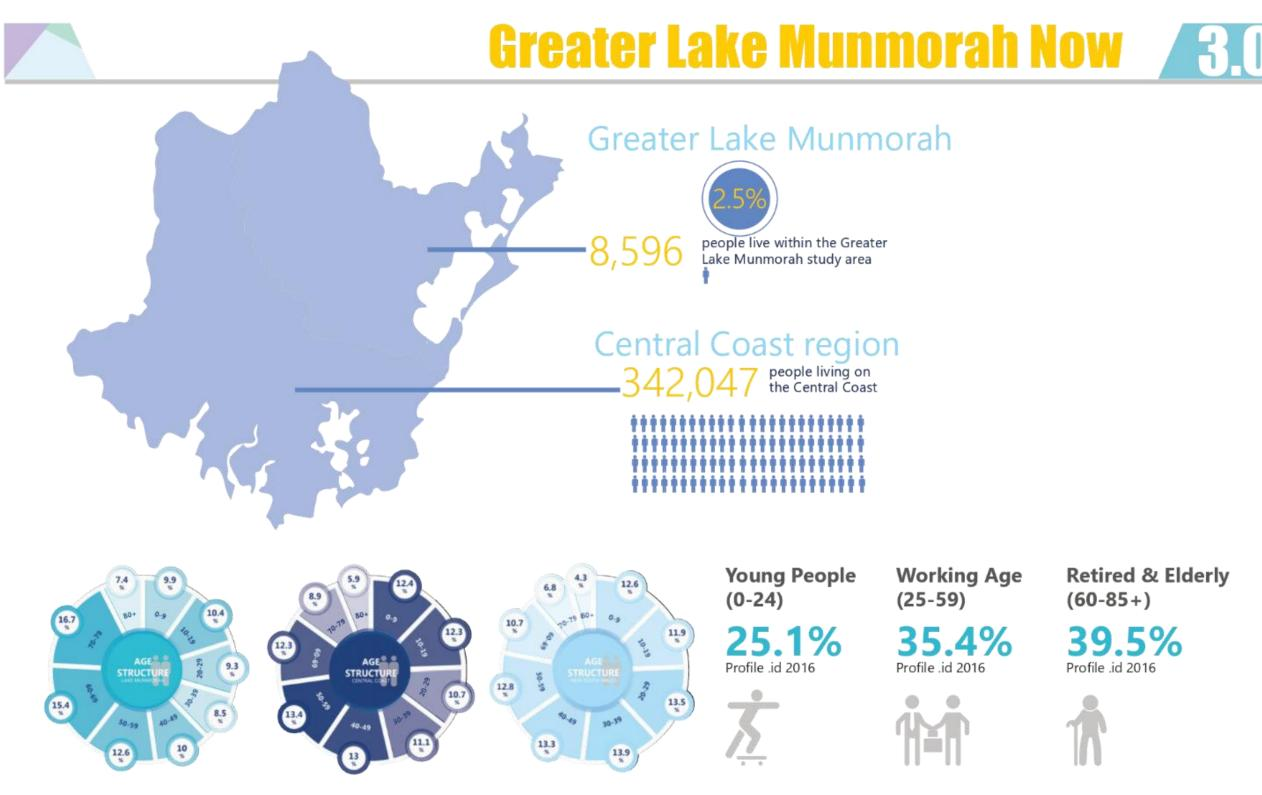




Figure 12: Dominant age groups



Greater Lake Munmorah Now



3.4 Household Profile

In 2016, residents of the study area lived in 3,841 dwellings with an average household size of 2.28

DWELLINGS

In 2016, the total number of dwellings in the study area was 3,841. Between 2011 and 2016 the total number of dwellings in the study area increased by 253 dwellings. Of these dwellings, 98.3% were separate dwellings. The remaining dwellings were made up of medium density dwellings (1.1%) and caravans and/or relocatable homes (0.6%). Comparatively, in the wider Central Coast LGA, 76.6% of dwellings were separate dwellings, and 18.3% medium density dwellings.

The 2016 figure relating to caravans and/or relocatable homes may not be accurate. During the 2006 ABS Census, 813 house-holds were permanently residing in 7 MHE's and caravan parks across the study area. Due to the historic permissibility of manufactured housing estate's (MHE)/caravan parks within the 7(b) (Scenic Protection Zone) under Wyong LEP 1991, this land use proliferated within the study area. There is a mixture of de facto retirement village-style MHE communities and older/lower amenity caravan parks and MHEs. Whilst this housing product is required for low and very low income households in particular circumstances, this use has often been viewed negatively in the past as it reflects quite a high density residential use often located in isolated areas where access to essential services is limited.

An estimate of the number of households permanently residing in MHE's and caravan parks in 2018, is 1,500. Therefore, the percentage of residents living in this type of dwelling within the study area, will be closer to 40%. This more accurately reflects the importance of this form of housing within the study area.

HOUSEHOLDS

In 2016, the study area had a lower proportion of couple families with child(ren), and one parent families, compared to the Central Coast LGA. Overall, 21.7% of families were couple families with child(ren), and 9.2% were one-parent families, compared with 28.3% and 12.7% respectively for the Central Coast. There was also a higher proportion of lone person households and a higher proportion of couples without children. Overall, the proportion of lone person households was 29.4% compared to 25.1% in the Central Coast LGA while the proportion of couples without children was 33.7% compared to 25.2% in the Central Coast LGA.

In 2016, households within the study area were smaller compared to the remainder of the Central Coast LGA, with 2.28 residents/dwelling compared to 2.49 residents/dwelling for the wider Central Coast LGA. Between 2011 and 2016, the largest changes in family/household types in the study area were:

- Couples with child(ren) (+ 75 households)
- Couples without child(ren) (+ 67 households)
- Lone person (+ 45 households)
- · One parent families (- 39 households).





Figure 13: Dwelling Types



Figure 14: Household Types





Greater Lake Munmorah Now (R)



Economic Profile

HOUSEHOLD INCOME

In 2016, the major differences between weekly household incomes of the study area population, and the Central Coast LGA are:

- More households had an income of less than \$800; and
- Less households had an income of more than \$1.750.

EMPLOYMENT RATES

Employment characteristics of the population are an important indicator of the socio-economic status of an area. It shows the share of the population that is employed full-time, part-time or unemployed, as well as changes over time in the labour force.

In 2016, the size of the study area's labour force was 2,884 persons. The labour force participation rate refers to the proportion of the population over 15 years of age that are employed or actively looking for work. In 2016, analysis of the labour force participation rate of the population in the study area shows that there was a smaller proportion in the labour force (44%) compared with the wider Central Coast LGA (56%), which can be explained by the older age profile. In 2016:

- · 93% of the labour force was employed, compared with 93.3% for the Central Coast LGA
- · 37.1% of the labour force was employed on a parttime basis, and 54.8% were employed full-time.

EDUCATION

In 2016, the major differences between qualifications held by the study area population, and the Central Coast LGA are:

- More Vocational qualifications (27.4% compared to 24.4%)
- Fewer Bachelor or Higher degrees (7.1% compared to 14%)
- Fewer with no formal qualifications (46.8% compared to 41.8%).

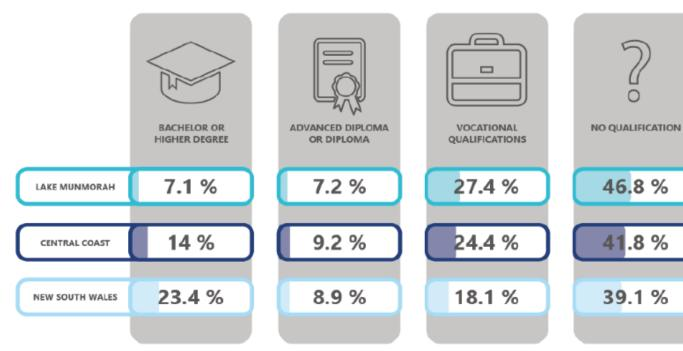


Figure 15: Educational Qualifications



Figure 16: Household Incomes



Greater Lake Munmorah Now

3.0

3.5 Economic Profile

EMPLOYMENT SECTORS

Most people in the study area are employed in the retail trade (11.8%), health care & social assistance (14.4%) and construction sectors (16.1%). In total, these three sectors employed 1,203 representing 42.3% of total employment

In 2016, the major differences between the jobs held by the study area's labour force and the Central Coast LGA were:

- More construction workers (16.1% compared to 11.3%)
- More mining workers (2.2% compared to 0.5%)
- Less professional, scientific and technical services workers (4.0% compared to 5.4%).

OCCUPATIONS

In 2016, technicians and trades workers, community and personal service workers, and clerical and administrative workers accounted for 1,325 people (44.1%) of the employed resident population. The major differences between the jobs held by the population of the study area, and Central Coast LGA were:

- More Technicians/Trades Workers (19.4% compared to 15.7%)
- More Community/Personal Service Workers (12.1% compared to 11.5%)
- More Labourers (13.2% compared to 10.3%)
- Less Professionals (11.3% compared to 17.9%)
- Less Managers (8.3% compared to 10.9%).

METHOD OF TRAVEL TO WORK

In 2016, fewer study area residents travelled to work by public transport, compared to the wider Central Coast LGA (2.7% compared to 8.8%). This is likely a result of the relative isolation of this area and the subsequent limited access to public transport.

In 2016, 25.3% of workers (more than 35,287 people) travelled out of the LGA for work each day. Increasing local jobs both within the study area and the wider Central Coast LGA will reduce this number.

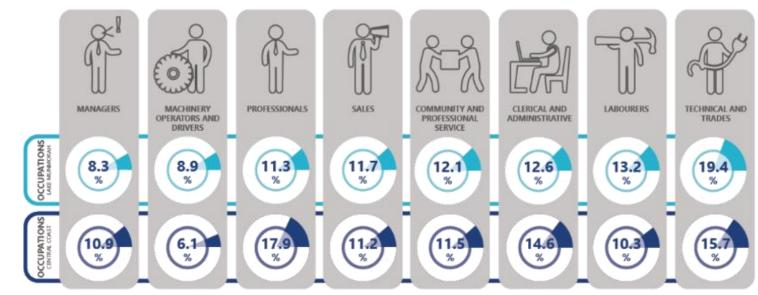
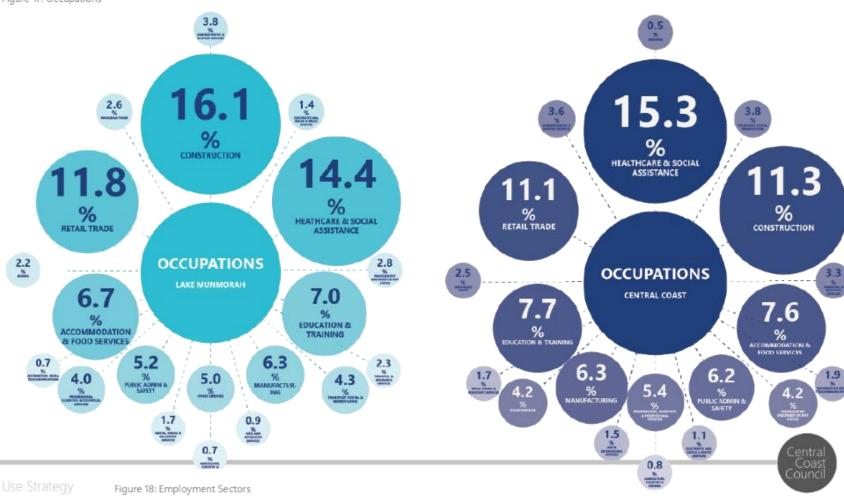


Figure 17: Occupations



36

Draft Greater Lake Munmorah Structure Plan



Greater Lake Munmorah Now



The demographic makeup of Greater Lake Munmorah has a number of points of difference when compared with Greater Sydney and the Central Coast as a whole. This information provides insights into the kinds of challenges the area faces as well as opportunities in the future.

2.2.1 Profile Summary

Population (2018)

Population (2036)

Avg Annual Change

3,841

Dwellings (2016)

Forecast (2036)

Avg Household Size

Forecast .id, 2019

939 (since 2011)

8,596



73.9% (from 2016)





△ 254 (since 2011)



26.8%

34.1%

△ 3,389 (since 2011)



2.2.2 Points of Difference

Median Age (2016)

Median Income (2016) Lone Person Households (2016) Households Renting (2016)

52

Central Coast **Greater Sydney** New South Wales

▼ 36

Central Coast

\$1,258 Greater Sydney **\$1,750** New South Wales 4 \$1,486 Central Coast **Greater Sydney**

29.4%

26.4% **21.6%** New South Wales ▼ 23.8% Central Coast Greater Sydney


14.2%

New South Wales 🔺 31.8%











Existing Conditions



4.1 Environment

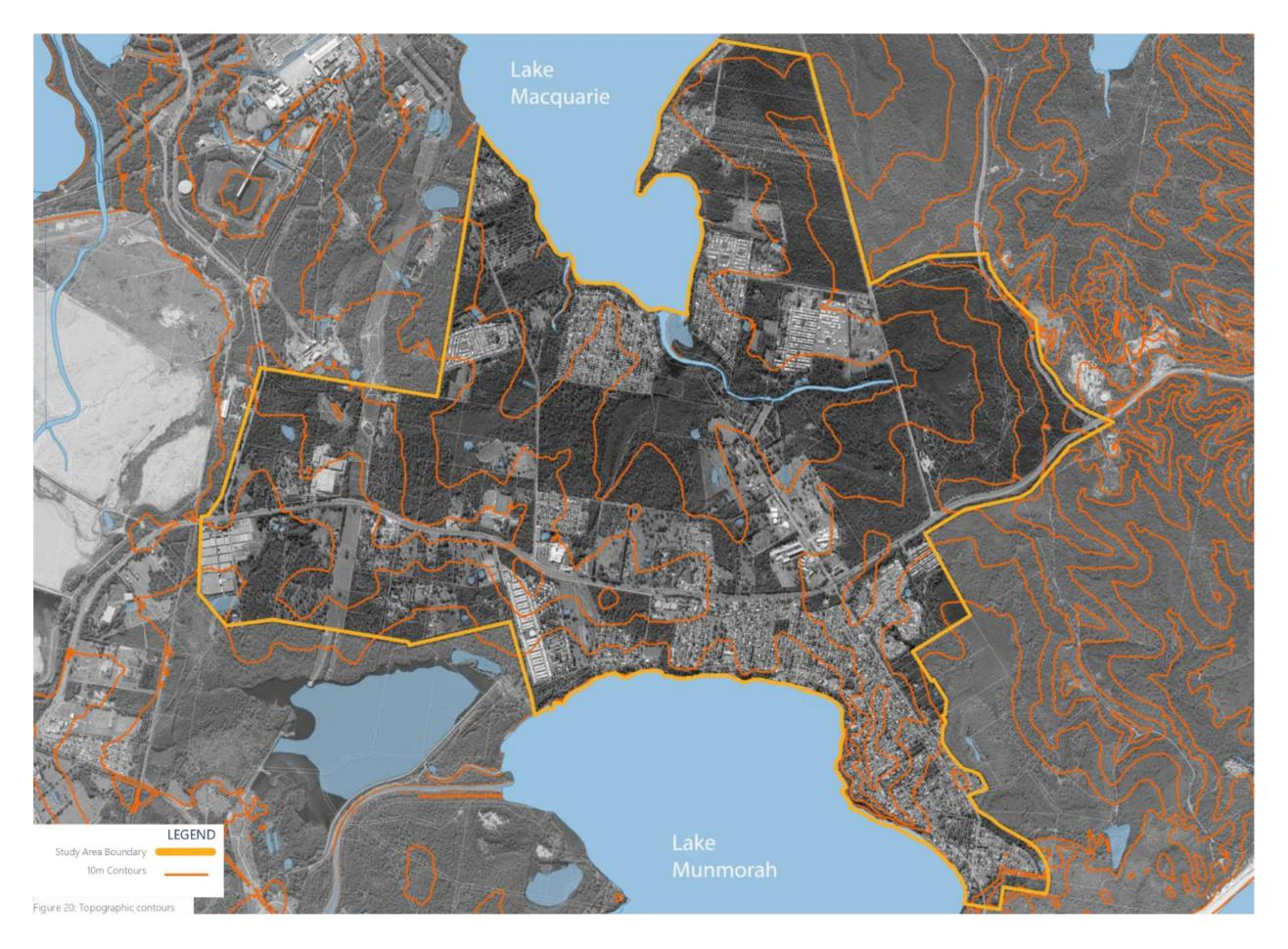
4.1.1 Topography

The topography of the study area is depicted in Figure 20. The study area is not significantly affected by topography issues, with gentle undulations from sea level at Lake Munmorah in the south, and Lake Macquarie in the north, to high points of 40m AHD within the Biodiversity Corridor in the west of the study area and in the Lake Macquarie State Conservation Area in the north-east of the study area. Generally, the centre of the study area is the higher point, with the slope of the land gently falling towards the Lakes in the north and south of the study area.



Figure 19: Carters Road, Lake Munmorah





Existing Conditions



4.1 Environment

4.1.2 Biodiversity Corridors

REGIONAL

The NWSSP identifies a regional biodiversity corridor which extends from Kiar and Bushells Ridge in the west to Wybung and Freemans in the east. The corridor aims to link the mountain areas in the west to the ocean foreshore in the east. This corridor provides a system of corridor and habitat networks for flora and fauna. The green corridor will also reinforce the landscape and visual setting for urban development within Wyong LGA.

The width of a regional corridor is a significant influence on the overall effectiveness of a biodiversity corridor. Increased width is vital due to edge effects, including changes in light and wind, increased predation and increased degradation on the edges. The continued functionality of the Munmorah corridor network therefore depends on both the structural integrity of the habitat patches and the strength of connectivity between the patches.

LOCAL

The NWSSP also identifies a local biodiversity corridor that extends from the northern side of the Pacific Highway, adjacent to the Lake Munmorah Local Centre, across the Pacific Highway, proceeding in a south-easterly direction towards the Lake Munmorah waterbody. The Pacific Highway corridor is approximately 50m wide at this point, representing a significant barrier to crossing for a large proportion of fauna. This Structure Plan will have regard for these biodiversity corridors and ensure that these areas are protected, and improved, in perpetuity. Bio-Banking opportunities will be investigated where appropriate.



Figure 21: Bushland within biodiversity corridor



Figure 22: Interface of biodiversity corridor and residential are







Existing Conditions4.0



Environment

4.1.3 Endangered Ecological Communities / Threatened Species

The study area is subject to a number of environmental constraints. Figure 26 depicts in orange the extent of the study area that has been found to have a high level of Angophora inopina (Charmhaven Apple) specimens. This species is endemic to the Central Coast LGA and is listed as a 'vulnerable' species under the Environment Protection and Biodiversity Conservation Act 1999.

In terms of Endangered Ecological Communities (EECs), small pockets of Swamp Sclerophyll Forest on Coastal Floodplain and Swamp Oak Floodplain Forest communities are found in the eastern part of the study area. State Environmental Planning Policy (Coastal Management) 2018 also applies to this part of the study area. Figure 26 depicts the anticipated physical location of these EECs.

This Structure Plan will take into account the significant environmental constraints within these parts of the study area. Long term protection of these environmental assets will be considered a priority.

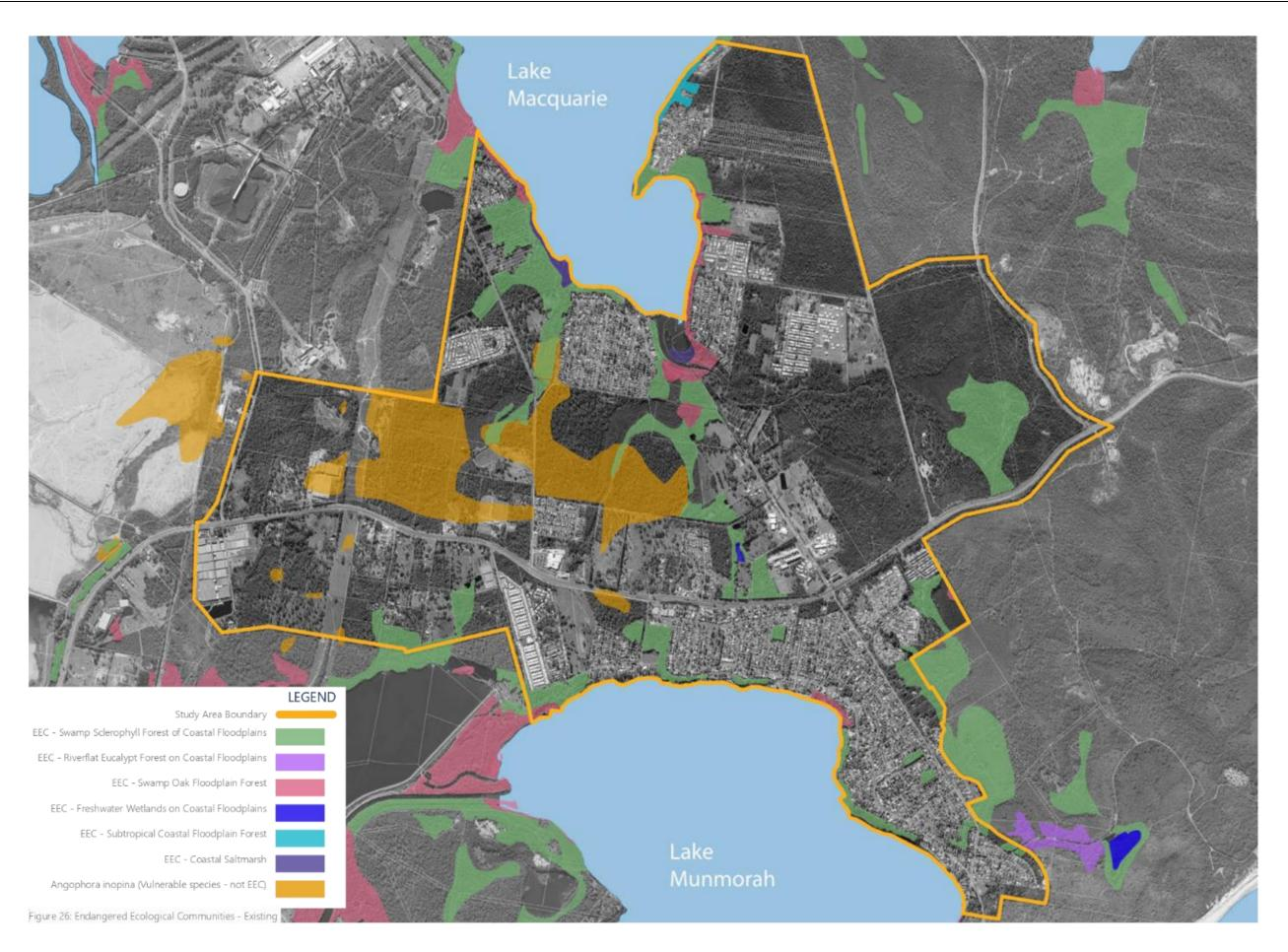


igure 25: Southern Lake Munmorah - Swamp Oak Floodplain Forest



Figure 24: Southern Lake Munmorah - Swamp Oak Floodplain Forest







4.1 Environment

4.1.4 Heritage

The study area has one heritage item, listed under Wyong LEP 2013 as an item of local significance. This site is a farm complex at 89 Carters Road, Lake Munmorah, the location of which is shown in Figure 28. Built in 1915, the Wyong Heritage Inventory (2014) describes the reason for its significance as follows:

'An aesthetically significant intact orchard and farmhouse, with outbuildings, unique in the area. The group reflects the early pattern of permanent settlement and agriculture in the area.'

This Structure Plan is to have regard for this locally significant heritage item.



Figure 27: 89 Carters Road, Lake Munmorah





Existing Conditions



4.1 **Environment**

4.1.5 Scenic Amenity

Lake Munmorah and Lake Macquarie provides a scenic backdrop to the Study Area. However, there are limited visual connections to these lakes due to the relatively flat topography of the area, as well as the presence of private dwellings lining the majority of the foreshore area. Figure 31 identifies key view corridors.

Colongra Bay Road has been identified as the street with the best visual connection to the foreshore area, however this could be improved further. Other streets in the area have limited vistas to the foreshore area due to private dwellings along the foreshore.

Urban development in the study area will significantly affect the scenic amenity of the study area. As many parts of the study area currently have very low levels of urban development, future development will obviously create a more urban landscape.

Development within the future employment lands in the western part of the study area will also have a visual impact.

This Structure Plan is to have regard for these potential visual impacts as part of future developments.

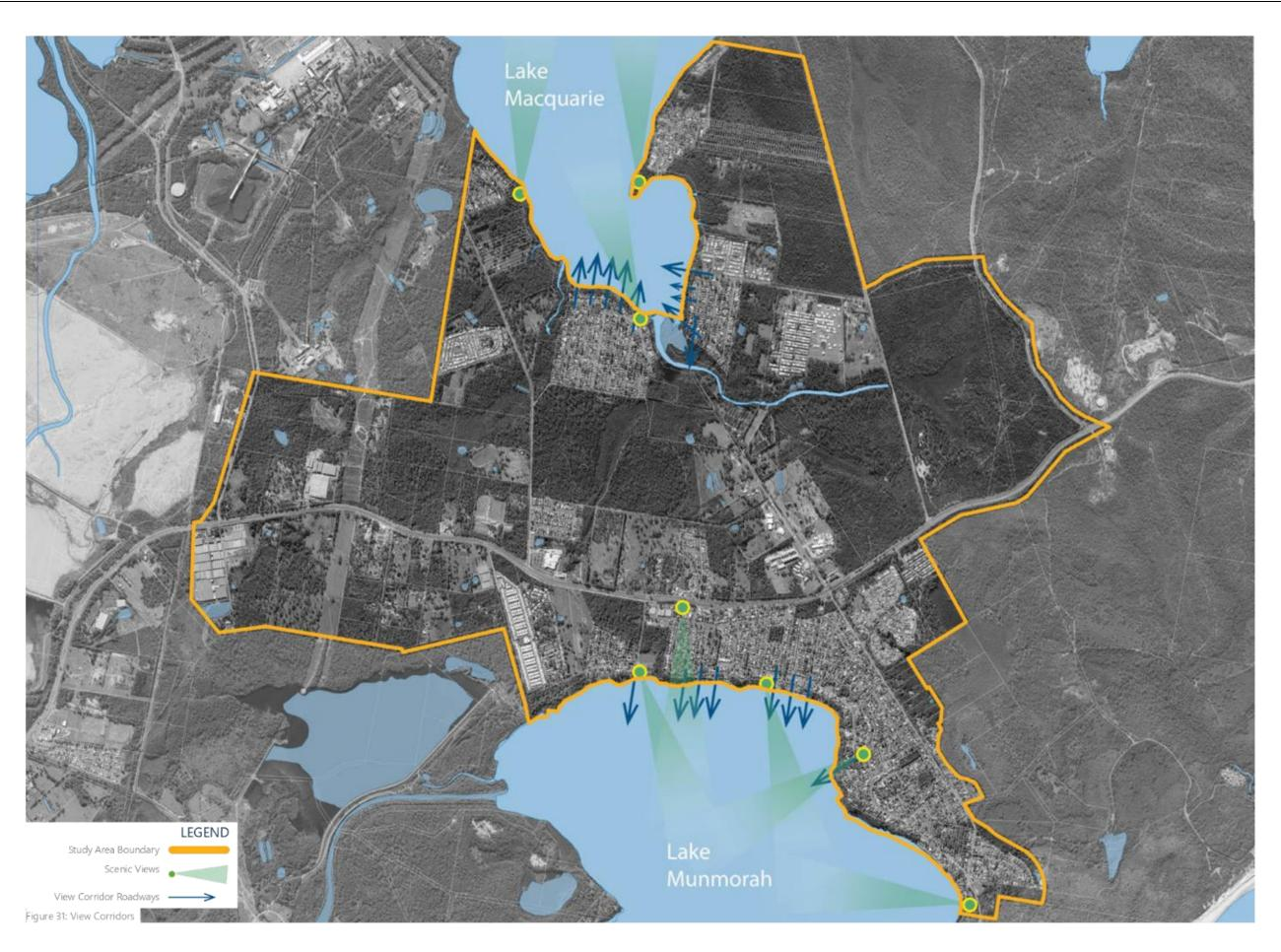


Figure 29: Typical lake access point, Chain Valley Bay



Figure 30: Typical lake access point, Lake Munmorah





Existing Conditions4.0



Environment

Coastal Protections Zone

State Environmental Planning Policy (Coastal Management) 2018 applies to a number of locations within the study area.

COASTAL WETLANDS

This SEPP identifies State significant Coastal Wetlands in the centre-north of the study area at Chain Valley Bay, and in the north-east of the study area at Chain Valley Bay. These wetlands coincide with areas of "Swamp Sclerophyll Forest on Coastal Floodplain" EECs.

COASTAL PROTECTION ZONE

Approximately half of the study area is within the Coastal Protection Zone under the State Environmental Planning Policy (Coastal Management) 2018 (see Figure 35).

The SEPP specifies the development controls which will apply to particular forms of development or within particular coastal management areas. The SEPP also specifies the consent reguirements for public authorities and private individuals who propose to construct coastal protection works. This Structure Plan is to have regard for the provisions under this SEPP.

The Structure Plan is to have regard for the provisions under State Environmental Planning Policy (Coastal Management) 2018.

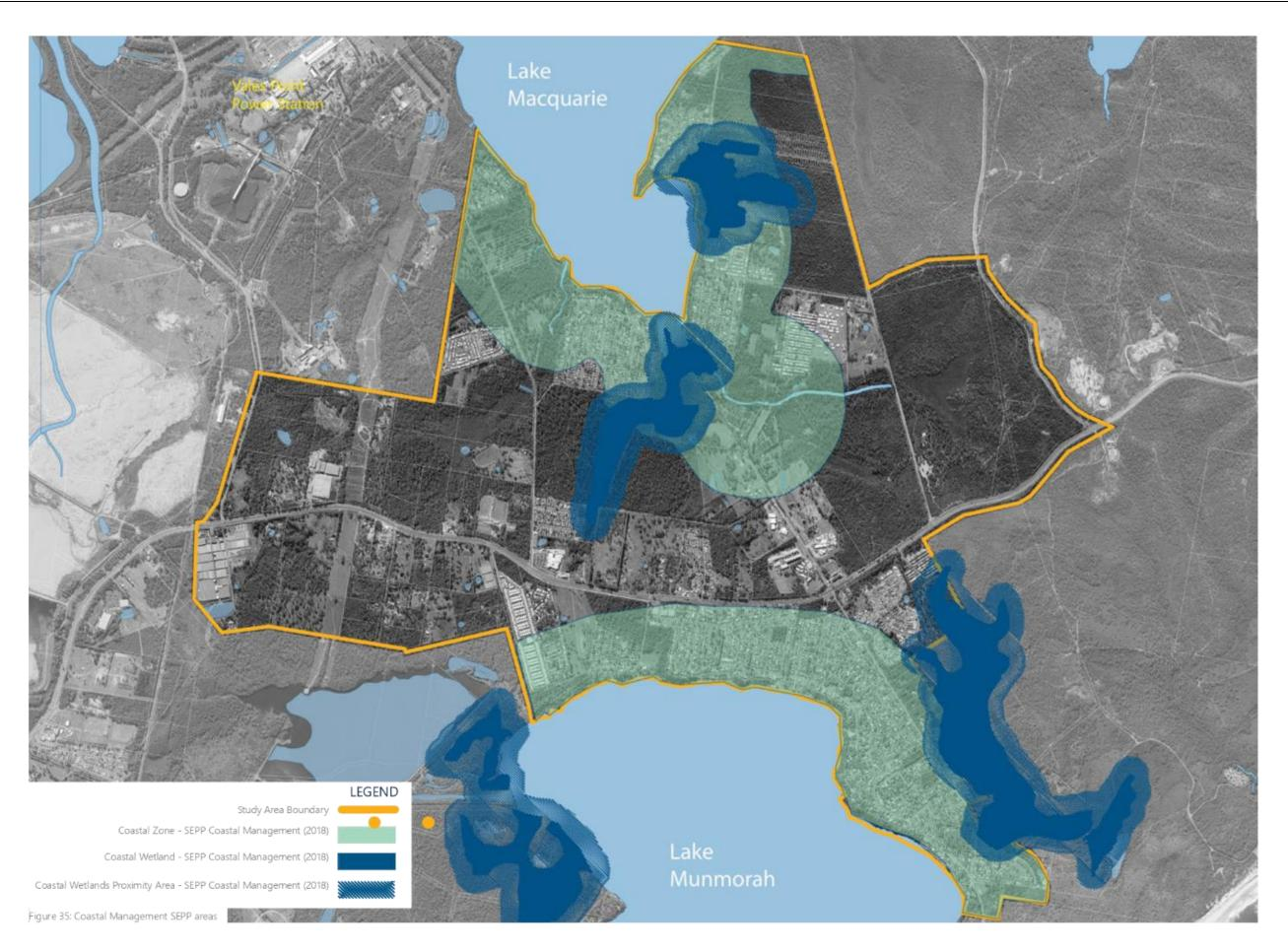


Figure 33: Looking south on Lake Munmorah



Figure 34: Chain Valley Bay foreshore







4.2 Hazards

4.2.1 Drainage

DRAINAGE

There are two main stormwater catchments that cover the study area:

- North of the Pacific Highway which drains into Lake Macquarie; and
- 2. South of the Pacific Highway which drains into Lake Munmorah.

There is also a catchment that drains from the area adjacent to Elizabeth Bay Drive into the Munmorah State Conservation Area. The catchments and the 1 in 100 year flood level associated with Lake Munmorah and Lake Macquarie are indicated in Figure 37.

RIPARIAN LAND

Riparian land represents the interface between land and a river or stream. Karignan Creek, in the centre-north of the study area, represents the main riparian land within the study area.

A minimum core riparian zone of 40m either side of the waterbody should generally be preserved to ensure urban development does not compromise the protection of riparian land and waterbodies. The core riparian zone is to be verified for each rezoning or development proposal. With the potential impact of humans and the pressures of development, core riparian zones may also require a vegetated buffer to limit access to riparian areas and filter and improve the water quality of the water entering the waterbodies.

This Structure Plan is to have regard to riparian land protection measures.

4.2.2 Flooding

A key principle in land use planning is to avoid intensifying land use within areas that could be at risk from increased flooding. Within the study area there are areas affected by the 1% Annual Exceedance Probability (AEP) flood hazard (see Figure 37). Council has recently undertaken an overland flow flood study for the Lake Macquarie catchment, and this has resulted in a large part of the study area being identified as potentially subject to the Probably Maximum Flood (PMF) extent. Whilst a large area of the land subject to the PMF is located within the regional or local biodiversity corridors, a significant area of land identified for future residential or employment lands development is also affected by this PMF extent. This could have an impact on development opportunities, and add to costs involved in provision of infrastructure. Consideration will need to be given to this hazard when identifying future uses or embellishments to the open space area along the foreshore, as part of this Structure Plan.

Overland flow & local catchment flooding can also have a significant impact on development opportunities, and significantly add to costs involved in provision of infrastructure. Consideration will need to be given to this hazard when identifying future land uses as part of this Structure Plan.

Detailed flooding investigations will be required as part of local planning to support changes to land use. Catchment wide studies have been undertaken or updated in the past five years and this information will inform detailed flooding investigations.


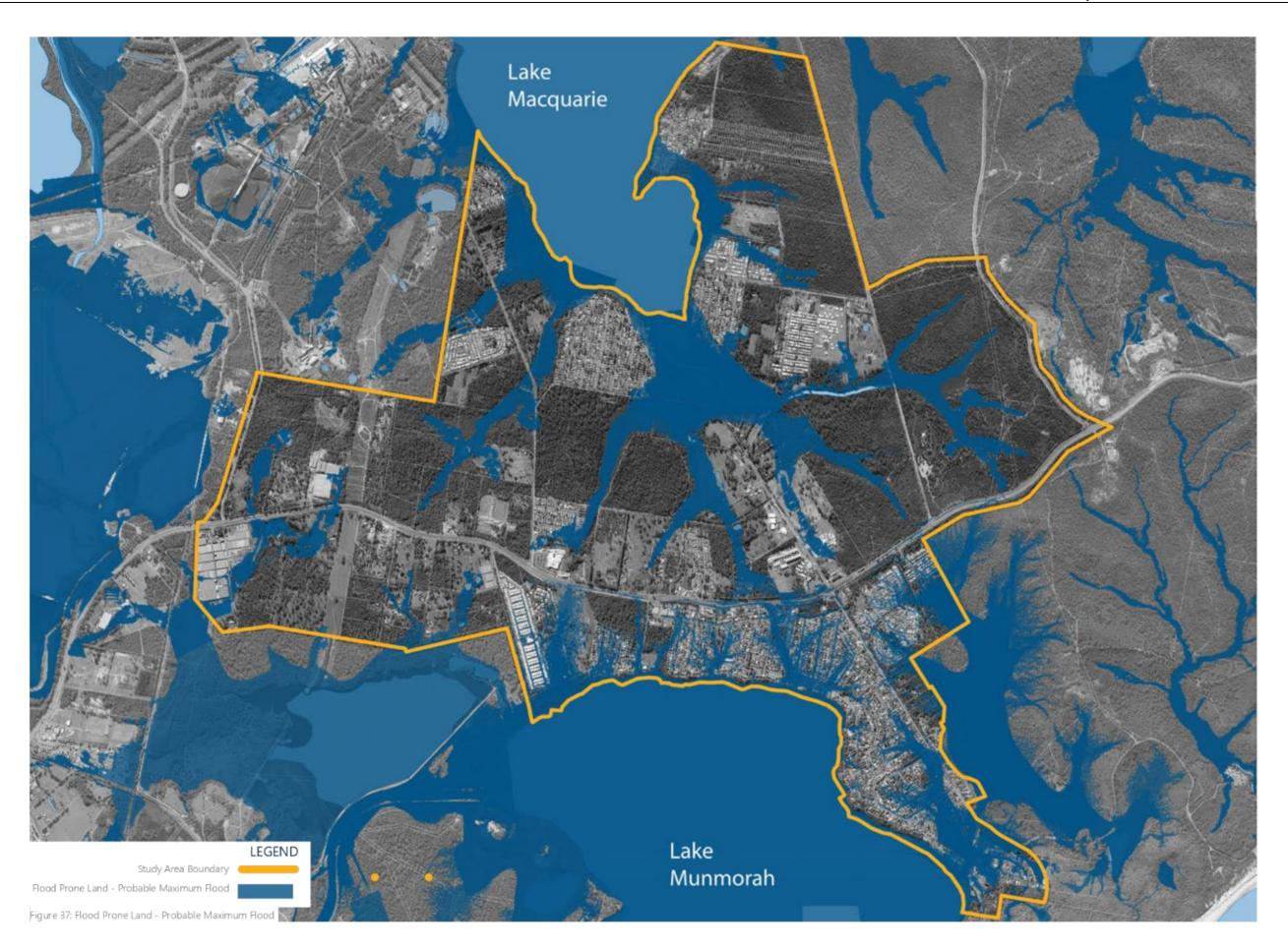


Figure 36: Footbridge, Chain Valley Bay







4.2 Hazards

4.2.3 Contaminated Land

A large number of properties within the study area (50+) are identified on Council's contaminated land register as potentially being subject to contamination (see Figure 39). This potential contamination is based on factors largely surrounding past land uses on these sites. Contamination studies may need to be carried out for certain sites proposed for residential or certain business uses as part of this Structure Plan, however it is likely that these studies will not be required until the Planning Proposal stage.

However – note that a large number of these sites are already rezoned and subdivided for residential uses. Therefore contamination studies would already have been carried out for these sites, and the sites deemed to be suitable for residential use.

4.2.4 Dispersive Soils

Dispersive soils are known to be prevalent in the area adjacent to Karignan Creek (see Figure 39). These soils erode easily and lead to sedimentation concerns in Lake Macquarie. This may also be a problem elsewhere in the study area and a geotechnical study may be necessary to develop on these sites.

4.2.5 Acid Sulphate Soils

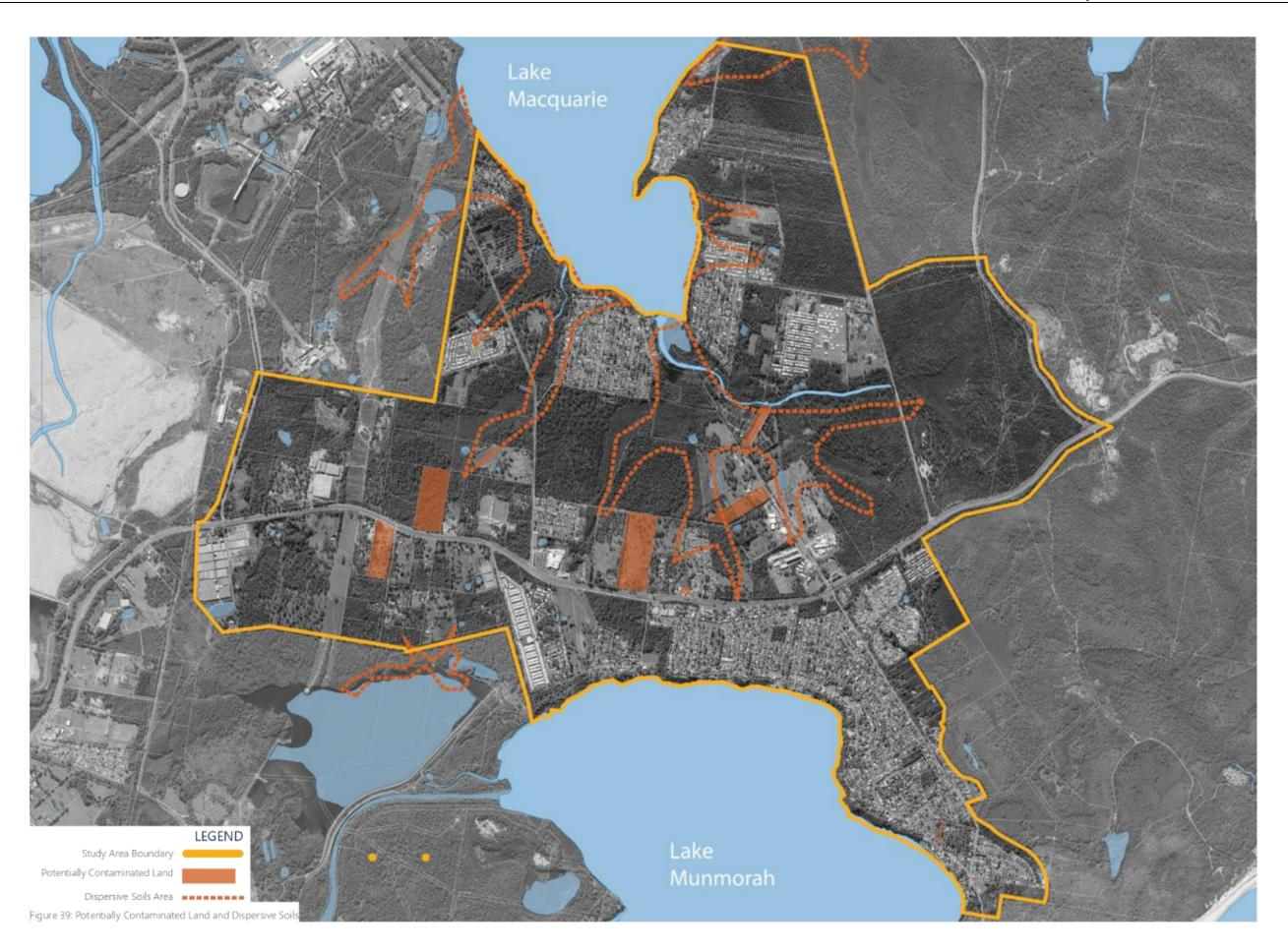
Acid sulfate soils are natural sediments that contain iron sulfides. They are common along the NSW coast. When disturbed or exposed to air these soils can release acid, damaging built structures and harming or killing animals and plants (NSW Department of Planning, Industry and Environment 2019).

The impacts of disturbing acid sulfate soils are severe, including fish kills, damage to infrastructure, and adverse impacts on soil quality. Disturbance of acid sulfate soils needs to be carefully managed, and will be assessed at Development Application stage.



Figure 38: Lake Macquarie







4.2 Hazards

4.2.6 Bushfire

The study area is subject to significant bushfire hazard due to the presence of natural vegetated areas (see Figure 41). Bushfire prone areas are those areas that are likely to be exposed to a bushfire attack.

Bushfire prone land is separated into two categories (indicated in orange and yellow) with an accompanying buffer zone (indicated in red) and is based on the vegetation type, fuel loads and potential risk. Vegetation category 1 has the highest combustibility and likelihood of forming fully developed fires and represents the highest risk for bushfire. Vegetation category 2 has lower combustibility and/or limited potential fire size due to the vegetation area shape and size, land geography and management practices.

Bushfire prone areas are subject to planning controls designed to improve the bushfire safety of structures that face greater risk of bushfire threat. Protection measures are typically governed by the degree of the threat posed to a development, and Council is required to ensure that occupants of any building have adequate protection from exposure to a bush fire. When rezoning land for the purpose of urban development, Council is required to consider the ability to provide adequate Asset Protection Zones (APZ), fire fighting facilities and access for fire fighting equipment.

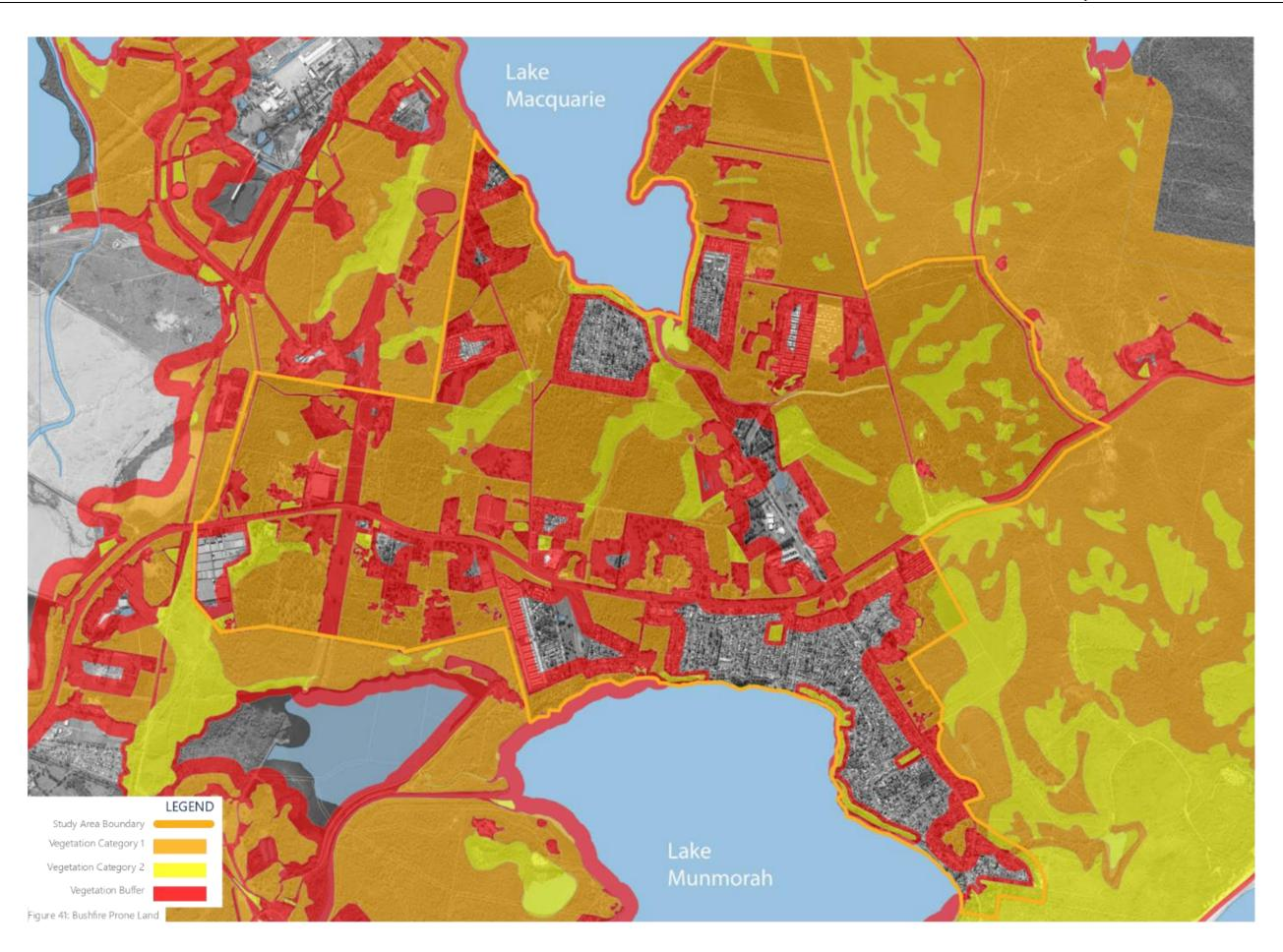
Residential development must comply with the provisions of Planning for Bush Fire Protection ("PfBP"). The PfBP provides the necessary planning considerations when developing areas for residential use when development sites are in close proximity to areas likely to be affected by bushfire events.

The Structure Plan will have regard for the provisions of Planning for Bushfire Safety (2018).



Figure 40: Vegetation, Lake Munmorah







4.3 Servicing

4.3.1 Service Infrastructure

The existing water and sewer infrastructure is depicted in Figure 42.

WATER

An existing trunk water main runs along the length of the Pacific Highway, providing sufficient bulk water to service proposed development within the area. The associated distribution mains which then convey water to individual properties can be staged with construction, with potential minor upgrades required as part of certain developments.

SEWER

The topography of the study area divides the area into 11 sewer catchments and several SPS catchments. Each of these catchments discharges to the Mannering Park STP, which for some catchments needs to be transferred to SPS via pressure mains due to topography. There are capacity constraints within the majority of these catchments.

In terms of odour impacts from the Mannering Park STP, an Odour Assessment Report was prepared in 2015, which provides an assessment of odour impacts of the STP, based on odour emission rates, and establishes an appropriate buffer zone, provided in Figure 42. This may constrain development within Precinct 3 - Kingfisher Shores. The STP has a current capacity of 12,000 EP, with the next planned upgrade being a capacity increase to 18,000 EP within 20 years, depending on population growth.

The report assessed odour emissions from the current configuration of the STP – therefore the diagram does NOT include anticipated odour impacts once the STP capacity is increased to 18,000 EP. The white line on the diagram depicts the average odour impacts across all 4 seasons, and is the threshold that is used to restrict development within this contour. There may be limited opportunities to undertake additional capital works at the plant to minimise the extent

of the estimated two odour unit contour, however the funding of any potential works would be the responsibility of the developer and would require additional odour modelling to assess the likely effectiveness of potential options. It is not considered likely that an economic level of capital upgrades could be undertaken to eliminate the potential for odour impacts on the entirety of this precinct.

4.3.2 Service Infrastructure- Delivery

Water, sewer and drainage infrastructure can be provided in various ways, as delivery is shared between different State Government agencies, Council, developers, and private sector investors. Generally, water and sewer assets are provided as follows:

Council (as Water Authority)	Private
Regional trunk mains Brownfield Sewer Pump Stations (SPS) Sewage Treatment Plant (STP) upgrades	Standard trunk mains / Reticulation mains Greenfield Sewer Pump Stations WICA Schemes

Council's Development Servicing Plan (DSP) 2014 provides for the long term servicing of development precincts within the NWSSP areas and existing residential areas in anticipation of expected growth in the area. Proposals outside of the NWSSP area, or significantly outside the NWSSP recommended development timeframes, will need to take into account required infrastructure provision, such as water, sewer, electricity and gas, to meet projected demand. This will need to be informed by projected growth figures in a high-level supply and demand analysis. In particular, Council's existing Water Supply and Sewerage DSP does not include the following precincts:

 Employment Lands Precinct, with the area likely requiring three sewage pumping stations and a rising main to Mannering Park STP to minimise impact on existing Mannering Park catchment infrastructure.

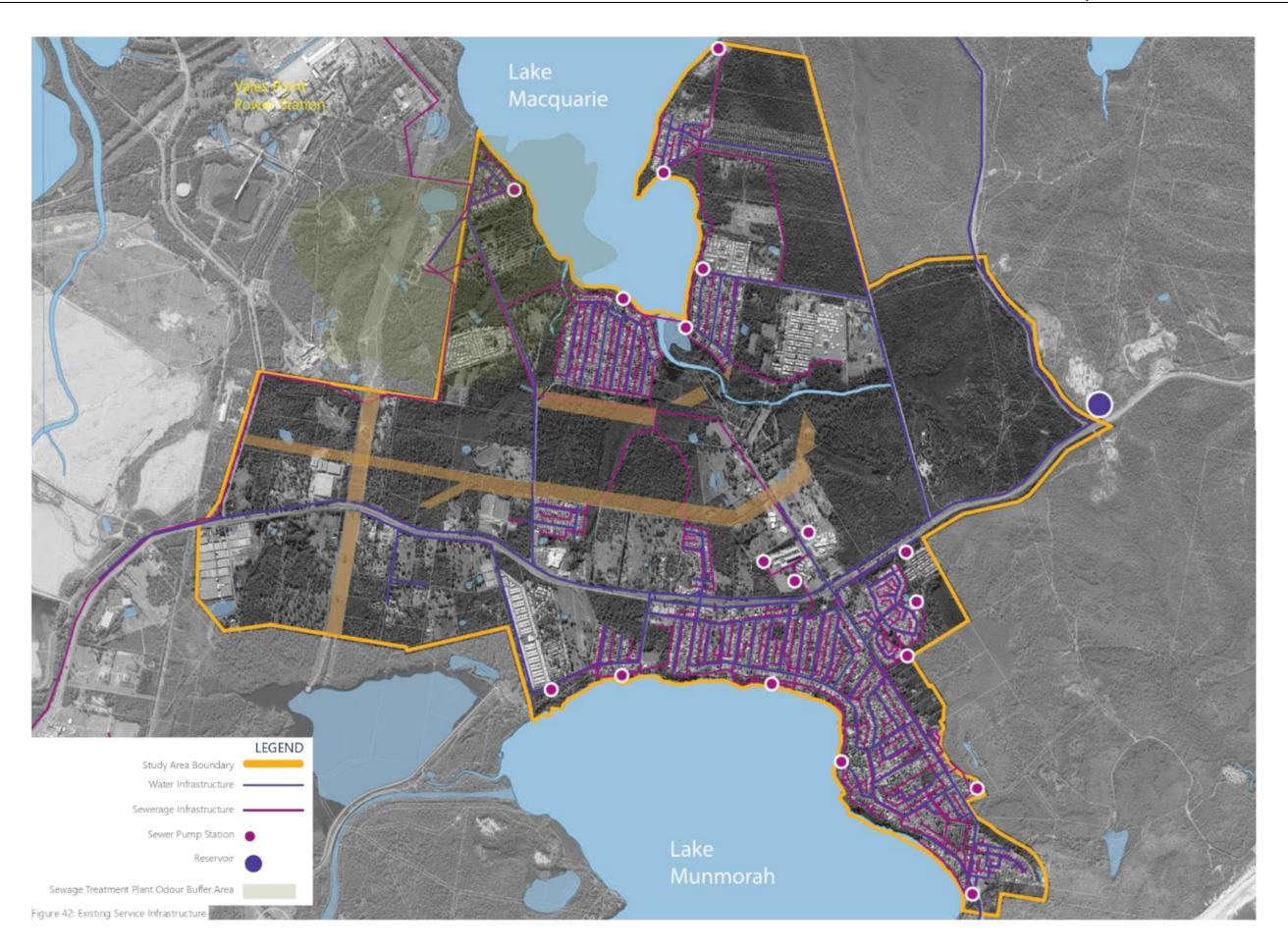
 The proposed 150ha development to the east of Carters Road School Precinct. A servicing strategy is currently being developed for this site, in consultation with Council.

4.3.3 Electricity Infrastructure

Electricity supply is readily available in the study area, due to its close proximity to Vales Point power station, substation and high voltage transmission lines. The substation, located on Carters Road, Lake Munmorah, is part of the 132kV network that distributes power to the surrounding suburbs via the smaller network of 11 kV lines.

A significant 100m wide TransGrid transmission line (TL) easement runs through part of the study area (see Figure 42). TransGrid easements provide adequate clearance along the route of a TL for construction and maintenance work. Very limited construction works or other activity can be undertaken under or near a TL, in order to protect human life as well as ensure the security of the TL or associated infrastructure. Therefore, the presence of such an easement will significantly limit the development potential of the affected properties. For example, the construction of houses, buildings or other substantial structures is prohibited within a TL easement. This restriction will need to be incorporated into this Structure Plan.







4.4 Transport

4.4.1 Existing Road Network

Existing road infrastructure is depicted in Figure 43.

THE PACIFIC HIGHWAY

The Pacific Highway is the predominant road corridor within the study area, with a number of secondary roads serving the suburbs of Lake Munmorah (Elizabeth Bay Drive), Doyalson North, Kingfisher Shores and Chain Valley Bay South (Tall Timbers Road) and Chain Valley Bay North (Chain Valley Bay Road).

The Pacific Highway has significant capacity for future growth and can accommodate 1800 vehicles per lane per hour. Generally there are no concerns with traffic flows however the Carters Road / Pacific Highway / Elizabeth Bay Drive intersection (school precinct) has been identified as a problem area in terms of traffic congestion during peak pick-up and drop-off periods.

The Pacific Highway acts as a significant severance between the north and south of the study area, making vehicular and pedestrian connectivity difficult. The average speed on the Highway is often in excess of the posted speed limit of 80km/h. Where travel speed exceeds 80km/h, vehicle speed / distance perception in road environments is very difficult to judge. This creates significant pedestrian safety issues associated with crossing the highway. An overhead pedestrian crossing, located at the major intersection of the Pacific Highway and Carters Rd, assists in ensuring safe passage across the highway. However, the only other pedestrian crossing is located 1.9km to the west at the intersection of Tall Timbers Rd.

The proposed population growth within the study area may present an opportunity to shift the purpose of the Pacific Highway from a movement focus to a place focus. This Structure Plan will identify opportunities to enact this shift.

CARTERS ROAD SCHOOL PRECINCT

The Carters Road / Pacific Highway / Elizabeth Bay Drive intersection

has been identified as a problem area in terms of traffic congestion during peak school pick-up and drop-off periods. The Structure Plan will aim to identify measures to improve the traffic congestion at this intersection.

FUTURE ROAD IMPROVEMENTS

The proposed population growth within the study area will result in increased traffic on the areas roads. This Structure Plan will consider the need for additional road networks based on future residential and employment growth within the study area.

A transport specialist has been separately engaged to undertake simulated modelling of key intersections along the Pacific Highway, including analysis of overall network performance. The analysis includes five scenarios as follows:

- Existing conditions
- Background growth: To assess how the current network performs with background population / traffic growth, without the introduction of mitigation measures.
- Background Growth + Development Scenarios: To assess how the current network performed with background population / traffic growth + development scenarios, AND without the introduction of mitigation measures.
- Background Growth + Development Scenarios + Pacific
 Highway and Wyee Road Intersection Upgrades: To assess
 how the current network performed with background population
 / traffic growth + development scenarios, AND the potential
 upgrade at Pacific Highway and Wyee Road intersection, and the
 extent of mitigation it alone would provide to the entire network.
- Background Growth + Development Scenarios + Pacific Highway and Wyee Road Intersection Upgrades + Structure Plan Road Development: To assess how the current network performed with background population / traffic growth + development scenarios, AND the potential upgrade at Pacific Highway and Wyee Road intersection, AND the internal road connections as proposed within the Structure Plan.

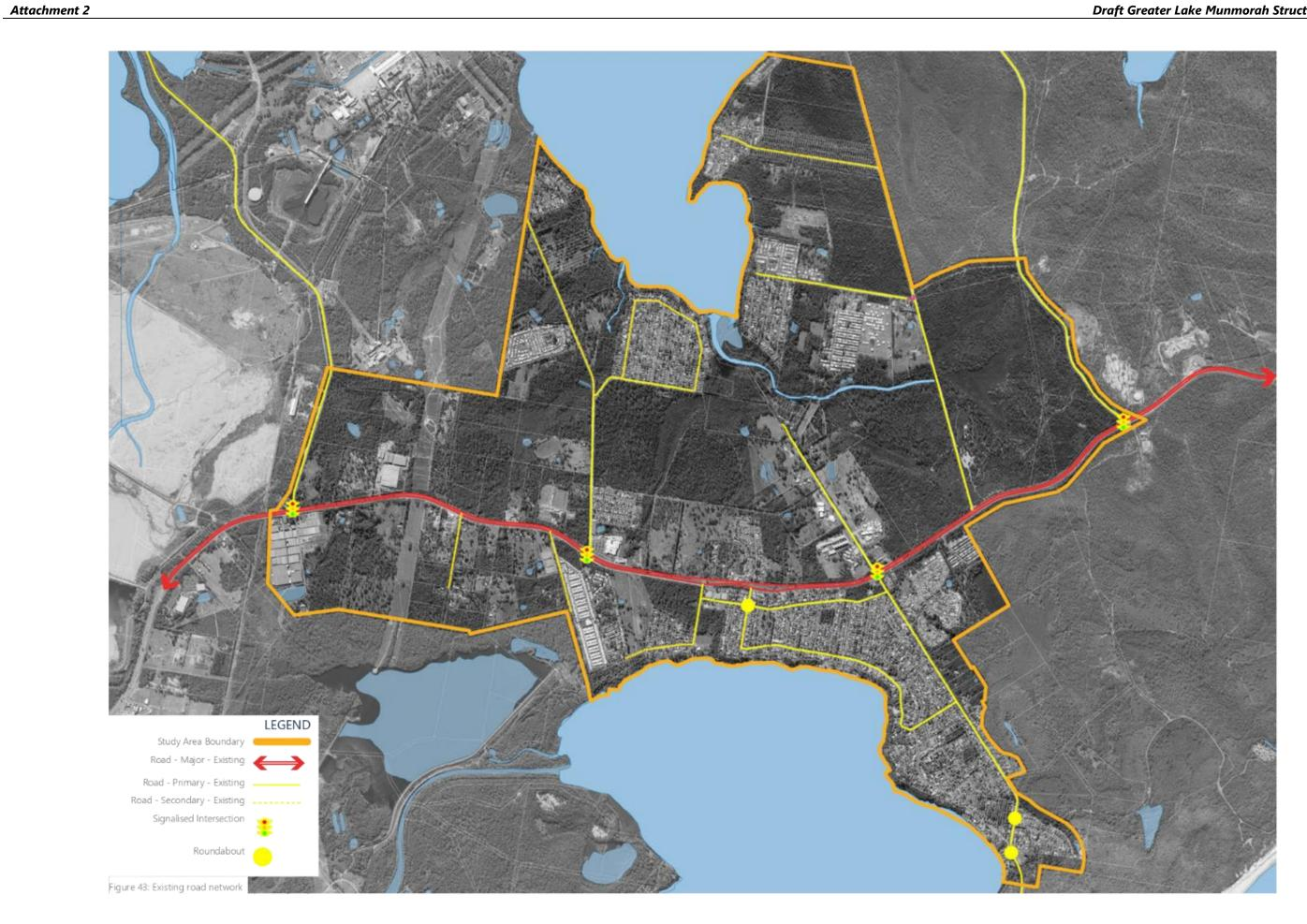
4.4.2 Public Transport

Public transport is crucial in ensuring access to jobs, healthcare, education, open space and other community services. Busways and Red Bus Service operate bus services within the study area. Bus stops are provided at key locations within the study area and schools are well serviced with bus stops. Both operators provide good interregional access to other local centres though journeys can be lengthy and difficult to plan.

There is very little use of public transport within this area. The 2016 census found that only 2.7% of residents used public transport to travel to work, compared to 8.8% for the Central Coast LGA and 16% for NSW. This is likely a result of the relative isolation of this area and the subsequent limited access to public transport.

This is due in large part to the inadequate provision of public transport to this area, making public transport use both time and cost prohibitive. The Structure Plan will aim to align walking and cycling networks with public transport routes to improve accessibility to public transport.







4.5 Recreation

4.5.1 Pathway Network

Walking and cycling are a vital component of the local transportation network and help to ease transport congestion and build a healthier, more active community. An important consideration for the live-ability of the study area is the network of shared pathways. Shared pathways can be used by both pedestrians and cyclists, whilst bicycle lanes are on road facilities on the side of the road usually marked by painted white lines and bicycle symbols. Shared pathways enable pedestrian or cycle access to, and appreciation of, the natural environment and scenic landscapes, as well as more practical access to other places of interest such as commercial areas. This is an essential way to support community activity, interaction, health and well-being.

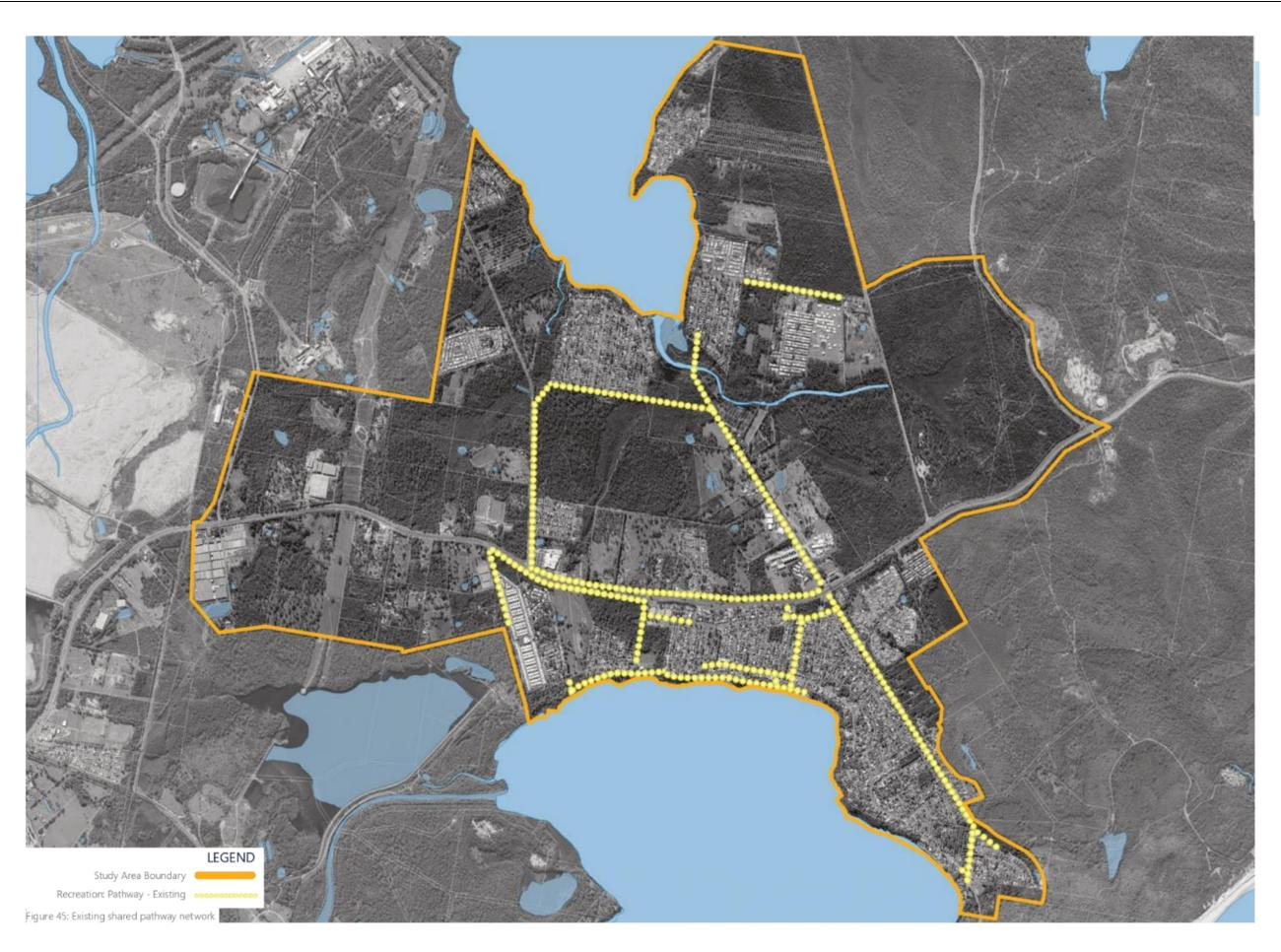
Figure 45 depicts existing footpaths and/or shared pathways within the study area. The Pacific Highway is a major barrier for pedestrian and cyclist connectivity between the northern and southern segments of the study area. This Structure Plan presents an opportunity to identify additional shared pathway connections to ensure that the network is functional and encourages active lifestyles. These connections will be safe, accessible, and cater for the needs of all pedestrians in a way that takes advantage of the centre's unique natural features.

^{**} The existing shared pathway network is already being improved as part of the Former Wyong LGA's On-Road Bicycle and Shared Pathway Strategy (2010). This is a 10-year plan to achieve an improved on-road cycling and shared pathway network. This Strategy identifies one priority project within the study area, to connect the Lake Munmorah foreshore to the Pacific Highway / Elizabeth Bay Drive intersection, via Agatha Avenue. This was the missing link to connect the shared pathway from Chain Valley Bay North to Lake Munmorah foreshore. **



Figure 44: Shared pathway, Chain Valley Bay







4.5 Recreation

4.5.2 Parks and Playgrounds

Existing playground infrastructure is depicted in Figure 46.

SMALL PARKS

Small parks, or neighbourhood parks, provide for regular use by local residents. The study area is well represented in terms of small parks, with a large number of small parks that are well located within the residential areas to enable most residents to be located within 400m of a small park. However, only the following small parks contain play equipment for children:

- Sunset Parade Playground
- Sunset Parade, Chain Valley Bay
- Patrick Kelly Reserve
- Clarence Street, Lake Munmorah
- Kingfisher Reserve
- Lakeshore Avenue, Kingfisher Shores

LARGE PARKS

Large parks cater to the needs of a broader population and therefore attract usage from a wider catchment than small parks. The study area boasts four large parks which cater to the needs of a broader population:

Tom Burke Reserve: Anita Avenue, Lake Munmorah

Facilities - This park is considered significant due to the combination of a playground, swimming beach, accessible BBQ and toilet, mini bus parking.

Mulloway Reserve: Mulloway Road, Chain Valley Bay

Facilities - This park is considered significant due to the combination of a boat ramp, jetty and playground.

Colongra Bay Reserve: Colongra Bay Road, Lake Munmorah
 Facilities - This park is considered significant due to the co-location

of the community hall, shared pathways, public toilets, BBQ facilities, playground and fitness equipment.

Joshua Porter Reserve: Lloyd Avenue, Chain Valley Bay

Facilities - This park is considered significant for local and regional visitors due to the playground, BBQ, public toilets and boat ramp.

Future Large Parks

A large park is also proposed for the land adjacent to Gumbuyah Oval on Tall Timbers Road, however plans for this park are currently on hold until the a current Aboriginal land claim is assessed by the NSW Government.

SEMI-NATURAL RESERVES

Semi-natural reserves can include bushland, foreshore areas and nature reserves with a primary purpose of wildlife conservation and biodiversity. These semi-natural open space areas can frequently be found within, or adjacent to other open space types, and may provide some limited recreation opportunities, such as picnicking and bush-walking. These reserves are also known as passive recreation areas.

The study area boasts large areas of semi-natural reserves along the Lake Munmorah and Lake Macquarie foreshore's. These reserves provide extensive connections to recreation, community and retail attractors, however do not provide any facilities other than those noted below:

- Lake Munmorah Reserve (adjacent to the lake foreshore on Colongra Bay Road): This is currently a designated dog exercise off-leash area.
- · Teragalin Reserve (Teragalin Drive, Chain Valley Bay): No facilities
- Elizabeth Bay: Public toilet facilities but the playground was removed when the National Parks & Wildlife Service (NPWS) took over the site. It is well located as a local open space area.
- · McCollock Reserve (Anita Avenue, Lake Munmorah): No facilities
- · RFS Park (Acacia Avenue, Lake Munmorah): No facilities

- Rosemount Avenue, Lake Munmorah): No facilities
- Rodney Close/Elizabeth Bay Drive, Lake Munmorah: No facilities.
 Drainage reserve.
- Hartog Avenue, Lake Munmorah: No facilities.
- Bodalla Road, Lake Munmorah: No facilities.
- Acacia Avenue, Lake Munmorah: Senior Citizens Centre.
- Munmorah Reserve (Colongra Bay Road, Lake Munmorah): No facilities
- Kemira Road, Lake Munmorah: No facilities. Drainage reserve.
- Chain Valley Bay Foreshore Reserve (Kingfisher Shores Chain Valley Bay): No facilities. Foreshore reserve.
- Lake Munmorah Foreshore Reserve: No facilities. Foreshore reserve. Utilised extensively at the western side but underutilised at the eastern extent accessible from Greenacre Avenue.

4.5.3 Sporting Fields

Existing sporting field infrastructure is depicted in Figure 46.

SPORTING FIELDS / COURTS

The study area is under-provided with respect to sporting fields and courts. The study area has the following sporting fields and/or courts:

 Gumbuyah Oval (corner of the Pacific Highway and Tall Timbers Road):

This is the only sporting field in the study area, currently leased exclusively by the Crown to the Northern Lakes Warriors Rugby League Football Club.

 Lake Munmorah Tennis/Netball/Skate Park (Acacia Avenue, Lake Munmorah):

Basketball, Netball, Tennis courts. Clubhouse / Amenities Block, Car Parking, Floodlights, Grassed Area, Park Furniture, Skate Park.







4.5 Recreation

4.5.4 Parks and Playgrounds - Accessibility

Figure 53 identifies a 1km radius around the 2 major recreation reserves, as well as the smaller recreation reserves with a 400m radius. The figure shows how accessible this open space is to pedestrians. As evidenced by this figure, the location of the existing recreation reserves is suitable to provide adequate small scale recreation facilities within 400m to most existing residences. However, in terms of the major recreation reserves, large areas of the existing residences are located outside the 1km radius.

4.5.5 Parks and Playgrounds - Functionality

Many of the recreation reserves in the study area have no playground facilities, or any other facilities such as picnic areas and BBQs. Once the recreation reserves without such facilities are removed from the image, it becomes apparent that there is a lack of playground facilities within the study area. Council will consider the embellishment of a number of existing passive reserves in order to improve pedestrian access to playground facilities for the community. This will increase quality of life for the residents within the study area.

This Structure Plan shall review the role of each site within a broader recreation hierarchy and identify areas where new recreation reserves are required to cater for future residential population growth, particularly in the north-east of the study area. Each site will also be considered for its potential to provide multi-use facilities. There are recognised benefits of co-location near schools, community facilities, commercial areas and good public and private transport links. Joint development with public facilities and in association with compatible private development is also of benefit.

4.5.6 Sportsfields - Accessibility

Figure 53 identifies the 2 sportsground reserves in the study area. The circles represent a 1km radius to the surrounding areas. As evidenced by this figure, the location of the existing sportsground reserves is generally not suitable to provide adequate recreation facilities within 1km to existing residences.

The Structure Plan shall review the role of each site within a broader recreation hierarchy and identify areas where new sportsground reserves shall be required to cater for future residential population growth, particularly in the south of the study area. Each site will also be considered for its potential to provide multi-use facilities. There are recognised benefits of co-location near schools, community facilities, commercial areas and public transport links. Joint development with public facilities and in association with compatible private development is also of benefit.

4.5.7 Aquatic Recreation Facilities

The study area is heavily utilised for aquatic recreation due to its location adjacent to both Lake Munmorah and Lake Macquarie water bodies. Figure 46 depicts the location of aquatic infrastructure within and around the study area. Swimming areas are located at Tom Burke Reserve, Lake Munmorah and Joshua Porter Reserve, Chain Valley Bay South. Boat ramps are also located in Lake Munmorah and Chain Valley Bay South. The role of the marine industry may be important to the future economy of this area and will be reviewed.

4.5.8 Conclusion

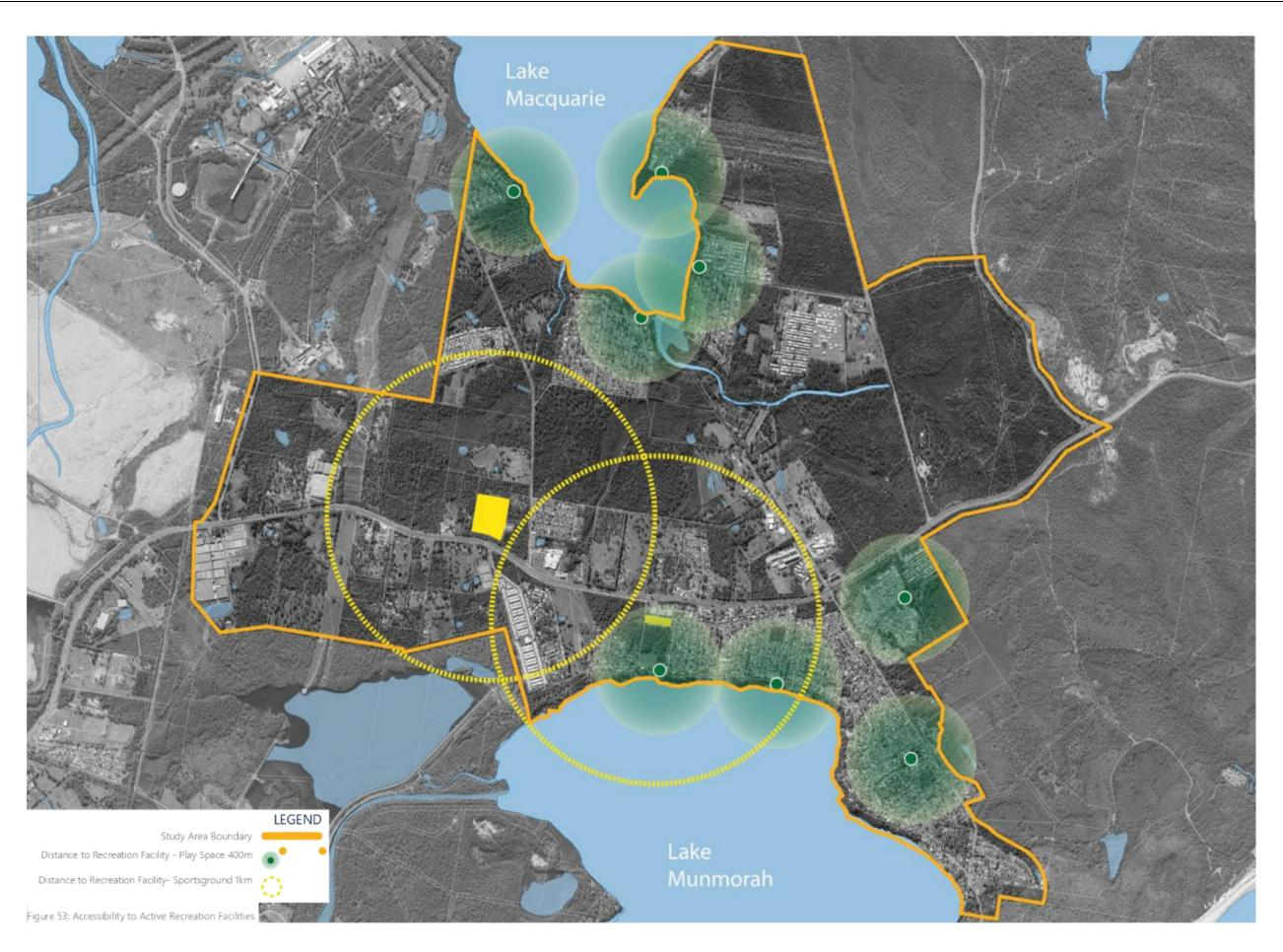
With continued growth, the study area will continue to build on the diverse network of public and private open spaces and related recreation opportunities, leveraging in part off the conservation of extensive vegetation and wetland communities and existing recreational facilities. To accommodate this, recreation planning will need to consider:

- · The characteristics of the precinct
- The vision for the future urbanisation of the precinct
- The nature and extent of existing recreation and open space facilities
- The projected demand for recreation and open space facilities to service the proposed new community
- The means of addressing the demand having regard to the environmental context
- The underpinning design philosophy
- The implementation principles.

As with provision of community facilities discussed above, Council will need to explore a range of funding options for open space and recreation facilities ranging from Section 7.11 Development Contributions, Council revenue, State and Federal government funding, through to commercial opportunities.

The Structure Plan shall review the role of each site within a broader recreation hierarchy and identify areas where new recreation reserves shall be required to cater for future residential population growth, particularly in the north-east of the study area. Each site should also be considered for its potential to provide multi-use facilities.







4.6 Community

4.6.1 Community Facilities

Existing community infrastructure is depicted in Figure 57.

Community facilities make a fundamental contribution to our community by providing spaces for people to come together to socialise and learn, building a sense of community, connections, and participation and reducing social isolation. The study area is located within the Northern Lakes social planning district. This district, and Warnervale/Wadalba social planning district, will continue to be the focus of the majority of new residential development and population growth occurring in the Central Coast LGA. Providing spaces for the community assists in the delivery of services, programs and activities to meet social needs, the future growing population and build community capacity.

Council currently provides three community facilities in the study area:

- Colongra Bay Community Centre
- · Lake Munmorah and District Senior Citizens Centre
- · Chain Valley Bay Community Hall

These facilities are currently well utilised, however there are some issues:

- Limited functionality / not suited to the needs of the local community
- Aging facilities in varying condition that require regular maintenance
- · Vandalism and Graffiti
- · Lack of use by wider community (exclusive use)
- Lack of connection with surrounding open spaces/ parks/ playgrounds

There are also a number of non-council facilities available that have space available for the wider community to hire, however these are predominantly school halls. Most are permanently occupied for afterschool activities by private dance groups/ martial arts groups and have very limited additional capacity. This use is obviously meeting a strong demand in the area, but also restricts use by other types of groups.

Lake Munmorah Bowling Club is also available for public hire for functions, with a function area that can be divided into smaller spaces. Traditionally these facilities have provided an option for sporting and larger group activities and private one-off functions but do not meet the demand for flexible multi-use community spaces.



igure 54: Chain Valley Bay Community Centre



igure 55: Lake Munmorah Senior Citizens Centre



Figure 56: Lake Munmorah Community Hall







4.6 Community

4.6.2 Education Facilities

Existing education infrastructure is depicted in Figure 60.

The study area has 4 primary and secondary schools:

- Lake Munmorah High School Year 7 to Year 12
- Lake Munmorah Public School Kindergarten to Year 6
- · St Brigid's Catholic College Year 7 to Year 12
- St Brendan's Lake Munmorah Kindergarten to Year 6

Demand for new schools will occur as various precincts grow. Local planning will need to accommodate potential new public school sites in consultation with the Department of Education, however there is likely to be enough capacity within the above four schools to accommodate future population growth in the area.

The former Wyong Shire Council's 'Transforming the NSW Central Coast' was used as a key lobbying tool in the lead up to the 2015 State Election, and identified the need for Structure Planning the northern growth areas of the former Wyong LGA, and in particular the greater Lake Munmorah area. 'Transforming the NSW Central Coast' states the following:

The northern part of Wyong Shire has been earmarked (by the NSW State Government) in the Central Coast Regional Development Strategy 2008 and the North Wyong Shire Structure Plan 2012 for high population growth, with 17,000 additional dwellings and 37,400 new residents expected by 2031. Greater Lake Munmorah is central to this area of the Shire and a series of new, critical pieces of economic and social infrastructure are required, together with the careful planning of environmental areas to cater for this major growth corridor.

This document addresses a number of issues in the study area, including:

NEW INFRASTRUCTURE FOR LAKE MUNMORAH

To support future population growth in this area, Council has requested funding from the State Government to provide essential social and economic infrastructure. This infrastructure includes the Northern Community Hub, Northern Lakes Sporting facility, TAFE facility, Munmorah/Birdie Beach coastal facility, and the Mannering Park Rural Fire Service new facility/equipment.

TAFE NSW has been consulted and has advised there are no plans to develop tertiary education within the northern part of the LGA at present.

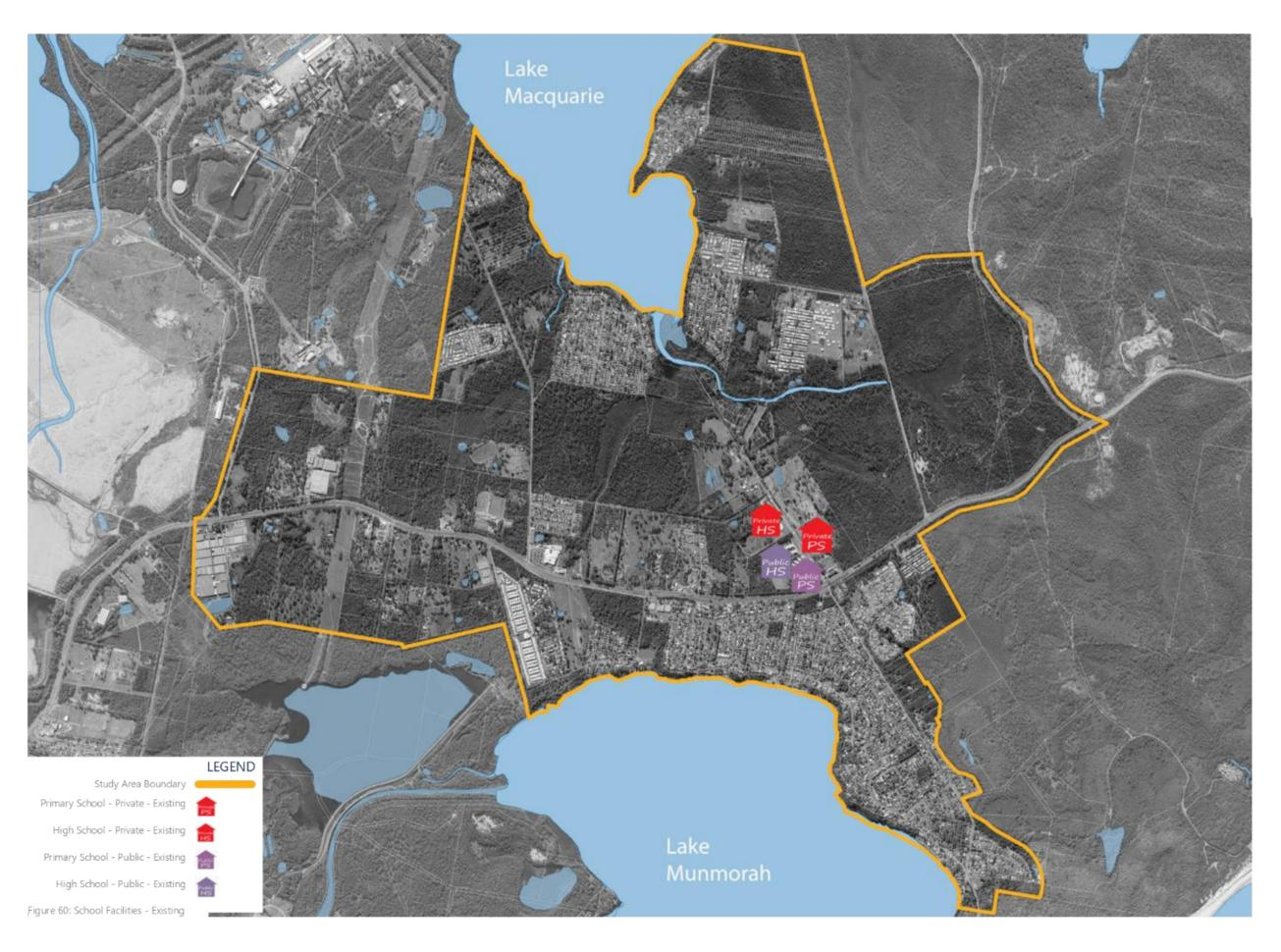


Figure 58: Lake Munmorah High School



Figure 59: St Brigid's Catholic Colleg







4.7 **Economy**

4.7.1 Commercial Centres

Existing commercial infrastructure is depicted in Figure 63.

The Wyong Retail Centres Strategy (2013) considered opportunities for the redevelopment and renewal of existing centres in the LGA as well as the distribution, function, broad land use and urban design criteria of centres. This strategy provides guidance for the Greater Lake Munmorah area:

- Lake Munmorah Local Centre at Tall Timbers Road, Lake
 Munmorah provides retail services to Lake Munmorah and
 surrounding localities and comprises 5,500m2 of floorspace,
 including a 3,800m2 supermarket; 1,200m2 of specialty retail and
 a 500m2 medical centre. Taking into account available expenditure from catchment households and the potential to attract
 some trade from beyond the catchment, it is estimated that the
 centre currently needs to attract around 35% of retail expenditure from catchment households. Opportunities to expand will
 be restricted until there is significant population growth in the
 catchment.
- Small neighbourhood centres are located at Anita Avenue and Elizabeth Bay Drive, Lake Munmorah, and Lloyd Avenue, Chain Valley Bay. Although neighbourhood centres within the catchment have likely experienced a downturn in sales since the opening of the Lake Munmorah Local Centre, there is sufficient expenditure available within the catchment to support these centres.

4.7.2 Potential New Commercial Centre

There is a general lack of walk-ability to the existing commercial centres for the bulk of the study area. Figure 29 depicts a 1km radius around the B2 Local Centre and 500m radius around the B1 Neighbourhood Centres. The majority of residents are therefore not considered to be within a walk-able distance to these centres. There is also no single commercial and/or civic centre that serves as a focus

for the community, as neither the neighbourhood centres nor the local centre function as a community focal point at present, with limited retail choice and services. A civic centre can contribute significantly to community connectedness. Functional outdoor civic spaces and passive open spaces provide community meeting points and event spaces, and make a centre attractive to visitors. This contributes to community building by encouraging active community participation, and can have positive flow on effects for the economic success of a civic centre. The role of a civic centre for the residents of the study area is currently met by Lake Haven centre, and this will likely continue in the short to medium term.

This Structure Plan will consider the appropriate location for a future Town Centre within the study area, and identify ways to attract a variety of uses to activate the site.

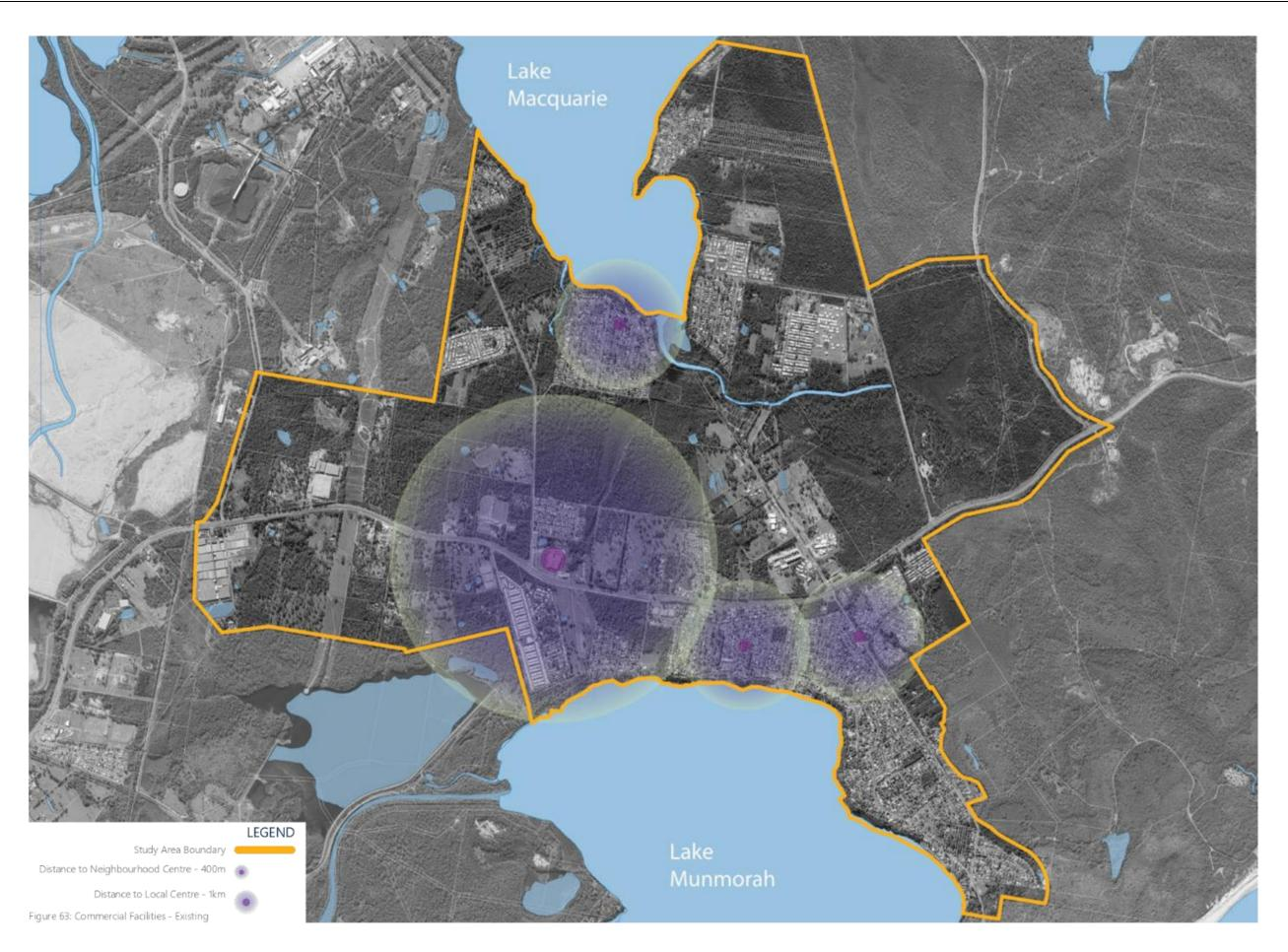


gure 61: Lake Munmorah Local Centre at Tall Timbers Road



Figure 62: Lake Munmorah Neighbourhood Centre







4.7 **Economy**

4.7.3 Employment Land

The Department of Planning, Industry and Environment defines employment lands as:

"Land zoned for industrial or similar purposes in planning instruments. They are generally lower density employment areas containing concentrations of businesses involved in: manufacturing; transport and warehousing; service and repair trades and industries; integrated enterprises with a mix of administration, production, warehousing, research and development; and urban services and utilities".

At present there is little in the way of employment lands within the Study Area. With the exception of Vales Point power station (due to close in 2028), the predominant form of employment is services to support the local population including retail and education. Coal fired power is not a sustainable form of power generation in the long-term and thus unlikely to be a driver of future demand for employment land.

As part of this Structure Plan, Council engaged Hill PDA Consultants to prepare an Economic Feasibility Analysis for the study area. As part of this analysis, a strategic assessment of the key strengths and weaknesses for the study area's economy is as follows:

Strength	 Pacific Highway corridor connecting Wyong with Newcastle. Linkages to the M1 Pacific Motorway via the Pacific Highway
Weakness	 Close proximity to power generation and transmission assets; bound by power transmission easements and transitional / environmental conservation zones (RU6 and E2); Limited access to ocean and lake; Commercial office and light industrial likely not in line with market requirements

Оррогинц	 where in the region, which could mean lower cost dwelling product to help with more affordable and diverse housing options. Lake Munmorah Local Centre currently supports a catchment of around 10,000 people with additional land to the west to support long term expansion for retail or other services.
Threat	 Future development or redevelopment of power sta- tions or the need for additional expansion of mining assets

Opportunity • Underlying land costs are somewhat lower than else-

The Economic Feasibility Analysis indicates that it is unlikely that future population growth within the Study Area will create demand for large areas of employment land in the short to medium term. In addition, the State Government has plans to investigate the former Munmorah Power Station site for a mix of heavy industrial and general industrial land uses.

Additionally, the study area is viewed to be marginal due to the lack of existing amenities such as a railway station or proximity to M1 Motorway. Employment lands development is more likely to occur in close proximity to larger population catchments and transport routes such as Gosford, Newcastle and Warnervale.

Further, additional development of industrial lands in the Study Area runs the risk of fragmenting the LGA's existing employment areas, negatively impacting the performance of established centres and employment zones such as the Wyong Employment Zone (WEZ). The underlying mining issues within the study area's future employment lands will also restrict development for some time.

This Structure Plan will consider ways to address these issues. This also provides an opportunity to identify additional land within the study area for residential development which will create additional housing options and help diversify the housing stock within the study area.

4.7.4 Employment Self-containment

There is little in the way of local employment within the study area. Retail opportunities exist at the Local and Neighbourhood Centres; Education opportunities within the Carters Road school precinct; and a small number of employment opportunities in agriculture as there are horticultural operations at Doyalson North within the western portion of the study area.

This Structure Plan will consider ways to increase employment self-containment for the study area.



Draft Greater Lake Munmorah Structure Plan



Existing Conditions



4.8 Land Use Conflicts

4.8.1 Current Development Activity

CURRENT DEVELOPMENT ACTIVITY WITHIN STUDY AREA

Figure 66 depicts current Planning Proposals being considered within the study area.

A number of land owners in the area have expressed an interest in developing land for residential purposes in the area OR have submitted a planning proposal as follows:

- Chain Valley Bay Proposal: A Gateway Determination for a Planning Proposal was issued on 12 January 2015. The draft concept provides for 600 lots.
- Pacific Highway Proposal: The landowner is seeking rezoning of this Precinct as a residential release area. The owner has also advanced servicing investigations for the site.
- 3. 45 Mulloway Road Proposal: The landowner is proposing to

- rezone a 10.6ha parcel from E3 Environmental Management to E2 Environmental Conservation and RE2 Private Recreation to allow development of a Manufactured Home Estate.
- 15 Mulloway Road Proposal: A Gateway Determination was issued on 16 June 2017. The draft concept provides for approximately 100 residential lots.

CURRENT DEVELOPMENT ACTIVITY OUTSIDE STUDY AREA

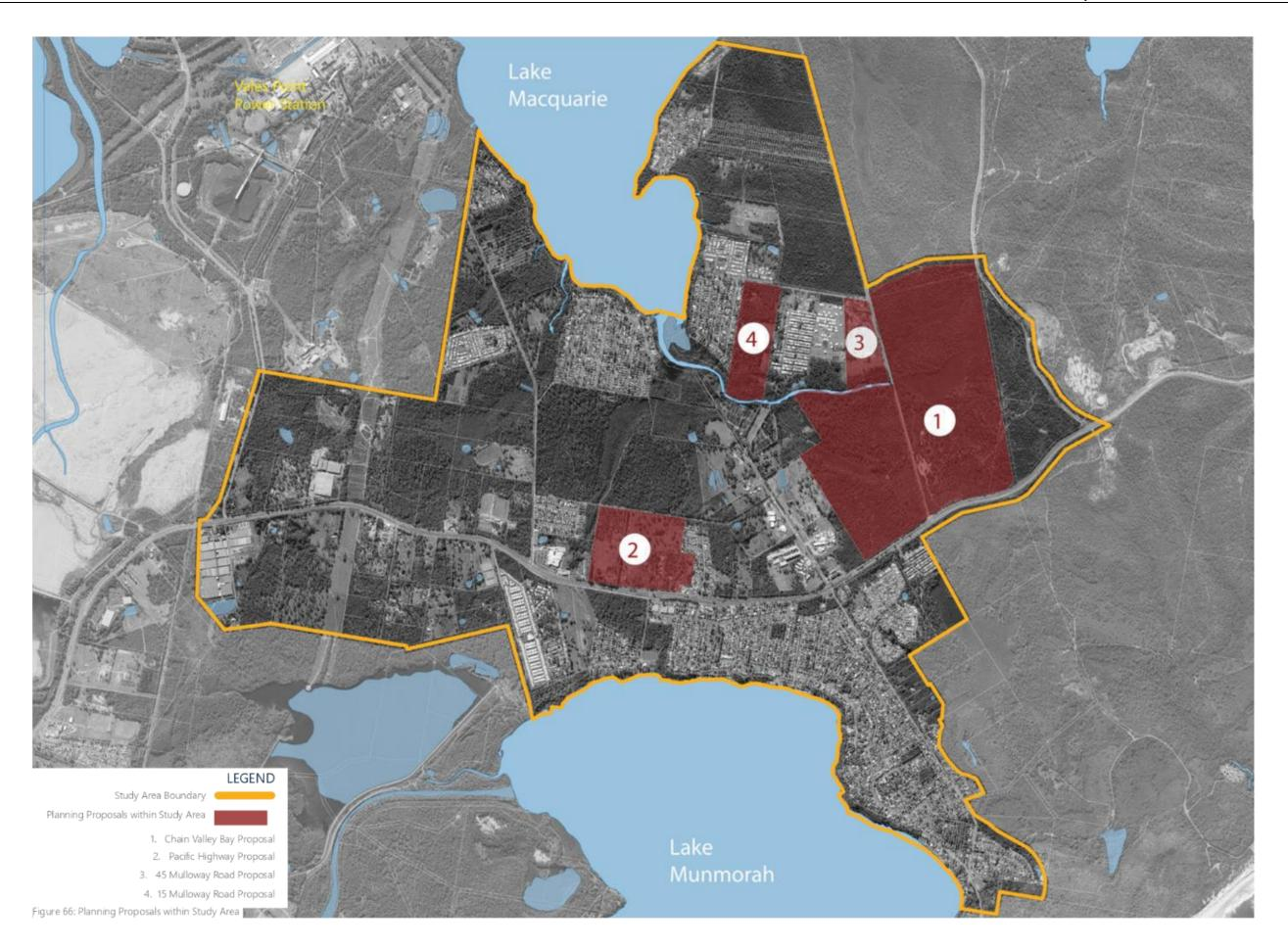
Figure 65 depicts current development activity outside the study area.

There are additional approved residential land releases in the vicinity of the study area at Wyee, Gwandalan, and Catherine Hill Bay as shown on the map below:

- Gwandalan South: 623 dwellings comprising 387 residential dwellings contained in individual lots and 199 seniors living dwelling units.
- Gwandalan North: 187 residential dwellings contained in individual lots.

- 7. Gwandalan Commercial: An application has been received which proposes the rezoning of the site from IN2 Light Industrial, RE1 Public Recreation, E2 Environmental Conservation to part B2 Local Centre, part R1 General Residential, and part R2 Low Density Residential. The proposed centre could potentially accommodate a supermarket, retail shops, medical centre, child care centre and other community commercial uses. This could have a significant impact on the viability of a new centre within the study area.
- Wyee: Yield analysis conducted for the Wyee Local Environmental Study estimates a yield of 1,350 residential dwellings in individual lots.
- Catherine Hill Bay: 548 residential lot subdivision has been approved, and development has commenced.







4.8 Land Use Conflicts

4.8.2 Land Ownership

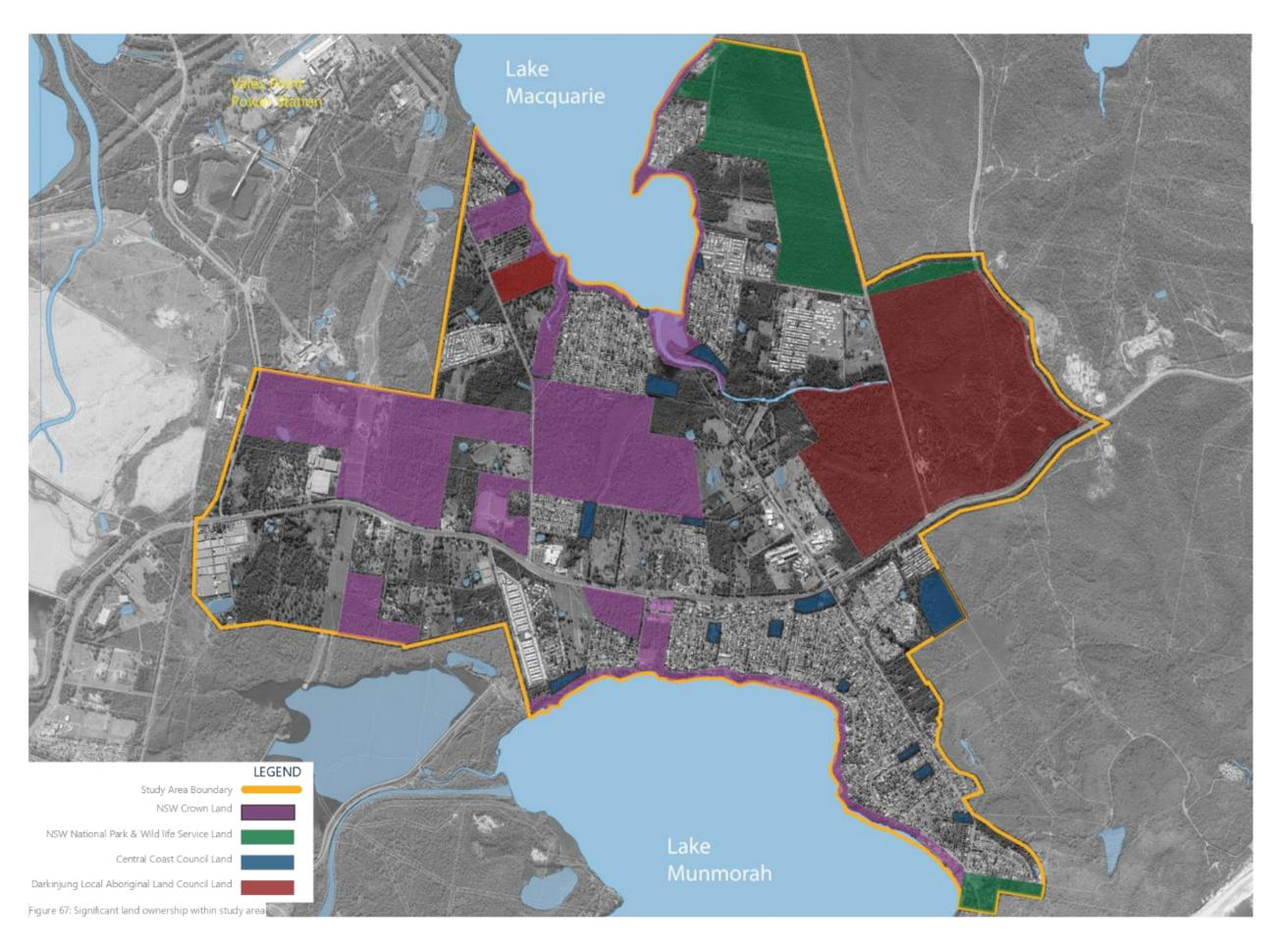
Figure 67 depicts significant landholdings within the study area.

There are significant large landholdings within the study area. The Crown possesses the largest area of land within this area, followed by smaller landholdings by Darkinjung Local Aboriginal Land Council (DLALC) and Council. The remainder of the study area is in private ownership; however there are large parcels of privately owned land, particularly in the north of the study area. Note that the majority of Crown lands in this area have been claimed by the DLALC and these claims are currently being assessed by the State Government.

Crown landholdings may be significant in terms of establishing more permanent and legible connections (including biodiversity corridor connections) between the areas to the north and the south of the Pacific Highway. Council also has a number of strategically located landholdings that have the potential to contribute to these connections, as well as potential for future civic purposes. It is also worth mentioning that 2 very significant landholdings adjoin the study area – being Vales Point Power Station and Lake Munmorah Power Station. Demolition of Lake Munmorah Power Station has already commenced, however Vales Point is will remain active until 2028. These sites will require separate Structure Plans/Masterplans due to the complexity of issues related to these sites.









4.8 Land Use Conflicts

4.8.3 Mining and Resource Activity

Figure 69 depicts the location of Consolidate Coal Leases (CCL) as well as identified resource areas.

The study area is located within the Swansea North Entrance mine subsidence district. The study area is subject to active mining leases, in particular consolidated coal lease (CCL 719), administered by Centennial Mannering Coal Pty Ltd. Council is advised that plans have not yet been developed for CCL 719 and the resource is not a short or medium term priority, with extraction not expected to occur before 2023. Centennial Mannering Pty Ltd has advised that the majority of the potential future extraction within CCL 719 will likely occur within the Munmorah State Conservation Area.

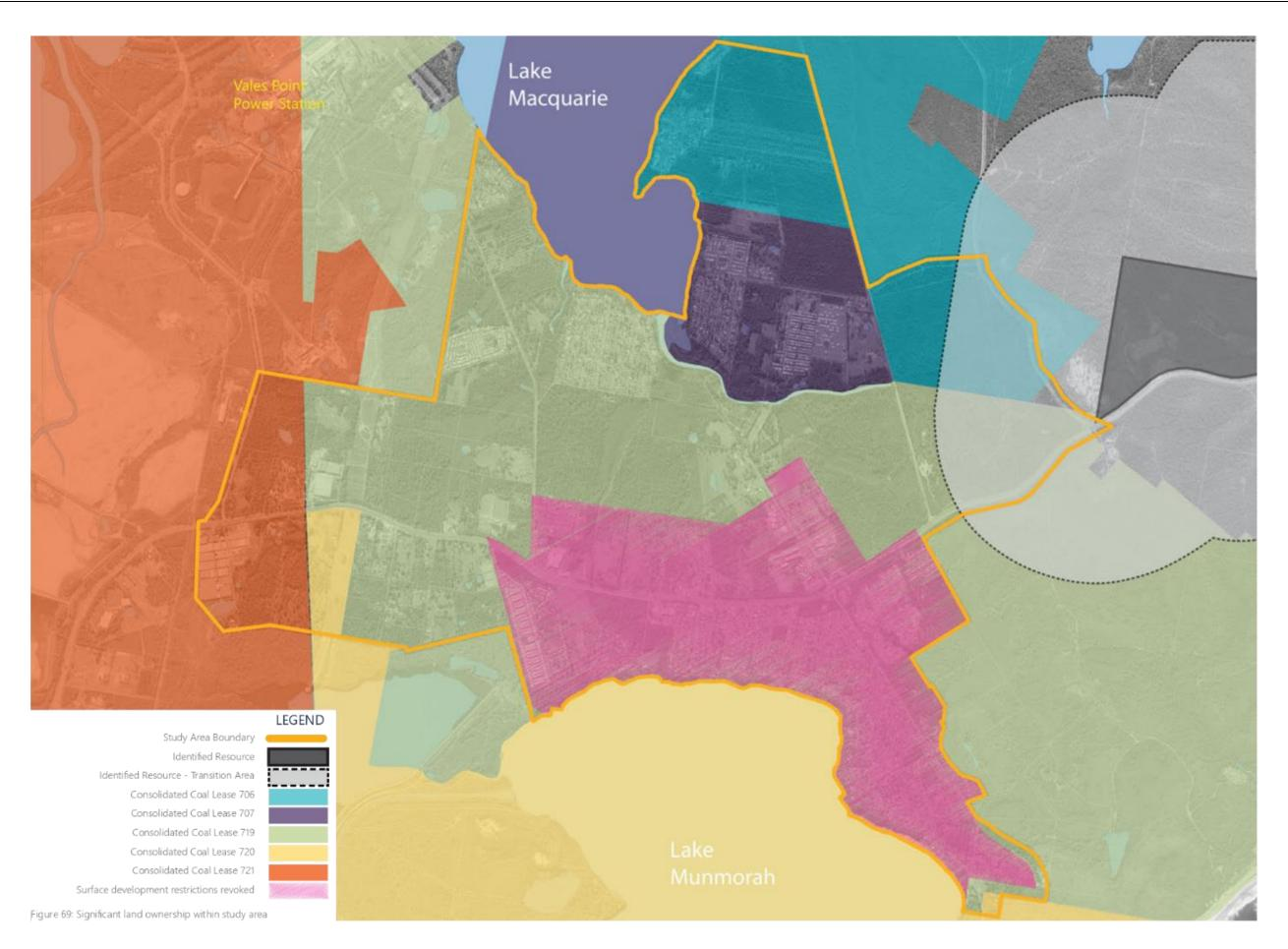
Development within these areas could be affected by both past and future resource development operations in the adjacent resource areas. Subsidence Advisory NSW applies Surface Development Guidelines to certain areas within Mine Subsidence Districts, to prevent or minimise damage to buildings should subsidence occur. Such properties within mine subsidence districts require special consideration of the likely subsidence issues prior to approval of development.

Consequently, land use recommendations in the study area will need to account for surface development restrictions and extraction potential on these sites. In 2014, the Mine Subsidence Board advised the former Wyong Shire Council that surface development restrictions had been revoked for an area of land located with this Study Area (see Figure 69). Areas outside this area will continue to have surface development restrictions in place, and be reviewed on a case-by-case basis.



Figure 68: Boral clay mine





Existing Conditions



4.9 Character

4.9.1 Built Form

The built form within the study area is widely varied. The architectural character of the study area is generally mixed, with the residential area defined by low density dwellings constructed of varied materials, colours and textures, over a number of design styles. There are also a large number of manufactured home estates and caravan parks that tend to operate as separate residential enclaves, not integrated within the adjoining community. Commercial buildings within the Anita Avenue and Lloyd Avenue neighbourhood centres are modest low-rise structures, with no unifying colour or texture. The Lake Munmorah Local Centre on the Pacific Highway is consistent with contemporary supermarket and small specialty shop retail development.



Figure 70: Example Built Form in Existing Residential Area



4.9 Character

4.9.2 Public Domain

The Lake Munmorah Neighbourhood Centre and Chain Valley Bay Neighbourhood Centre are tired and in need of improvements. In particular:

- Due to level changes at the Lake Munmorah Neighbourhood Centre, access to individual shops is in need of improvement, as some shops rely on stairs for customers to gain access.
- The street-scape of these centres is drab and uninviting, with limited consistency and no defined character.
- Both centres are located in close proximity to their respective Lake foreshore areas, however due to private dwellings along the foreshore; these centres have no visual connectivity to the Lakes.
- There is no residential development within these centres, therefore no activity once shops close. Opportunities for improving the night economy will be investigated.



