







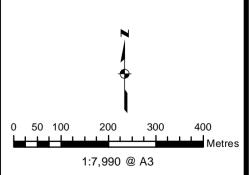
BATEAU BAY (1)

THIS MAP IS INDICATIVE ONLY PLEASE REFER TO LOCAL SIGNAGE FOR PRECISE INFORMATION

Location

The zone is bound by Bateau Bay Road, Reserve Drive, Hilltop Street, The Entrance Road and Yakalla Street. All streets within this boundary are included within the Alcohol Free Zone.

Legend Alcohol Free Zone (AFZ)



Date: 09/05/2017 Source: Central Coast Council Projection: GDA_1994_Transverse_Mercator, GCS_GDA_1994





BATEAU BAY (2)

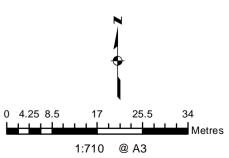
THIS MAP IS INDICATIVE ONLY PLEASE REFER TO LOCAL SIGNAGE FOR PRECISE INFORMATION

Location:

Debra Anne Drive between Rotherham Street and Melissa Close and includes Melissa Close.

Legend

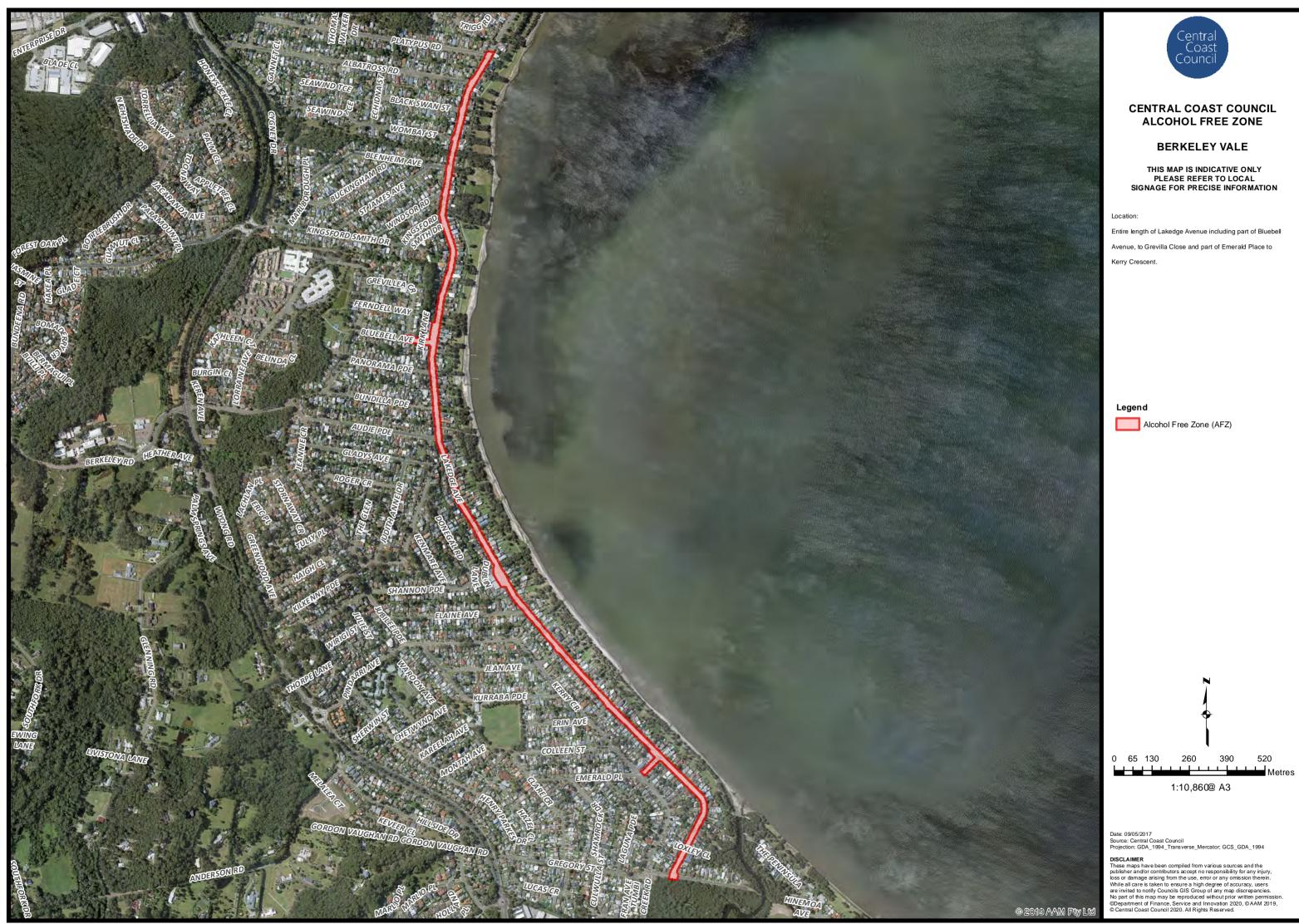
Alcohol Free Zone (AFZ)



Date: 09/05/2017 Source: Central Coast Council Projection: GDA_1994_Transverse_Mercator; GCS_GDA_1994













BUDGEWOI

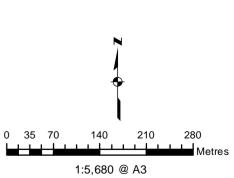
THIS MAP IS INDICATIVE ONLY PLEASE REFER TO LOCAL SIGNAGE FOR PRECISE INFORMATION

Location:

East end of zone bound by Weemala Street to the North, Ouringo Street, Erudgeree Street and Boomerang Street to the east, Coloma Street and Budgewoi Road to the South, and Lake Street to the West and all streets within this boundary are included within the Alcohol Free Zone. This is linked to west end of zone by Scenic Drive and this end of the zone is bound by Scenic Drive in the south, Natuna Avenue in the North, Kalani Street in the west, Alawai Avenue and Marina Street in the east. All streets within this boundary are included within the Alcohol Free Zone.

Legend





Date: 09/05/2017 Source: Central Coast Council Projection: GDA_1994_Transverse_Mercator, GCS_GDA_1994





CHAIN VALLEY BAY (NORTH)

THIS MAP IS INDICATIVE ONLY PLEASE REFER TO LOCAL SIGNAGE FOR PRECISE INFORMATION

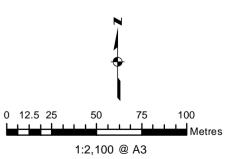
Location:

Teragaiin Drive, Tarwhine Avenue and Trevally Avenue.

Legend



Alcohol Free Zone (AFZ)



Date: 09/05/2017 Source: Central Coast Council Projection: GDA_1994_Transverse_Mercator, GCS_GDA_1994





CHAIN VALLEY BAY (SOUTH)

THIS MAP IS INDICATIVE ONLY PLEASE REFER TO LOCAL SIGNAGE FOR PRECISE INFORMATION

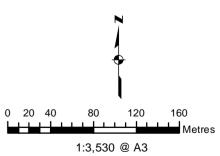
Location:

Includes Lake Munmorah, Doyalson North, Mannering Park, Kingfisher Shores Tall Timbers Road, Scaysbrook Avenue, Ivy Avenue, Leumeah Avenue, Dale Avenue, Bridges Avenue, Elabana Avenue, Elsinore Avenue and Lloyd Avenue.

Legend



Alcohol Free Zone (AFZ)



Date: 09/05/2017 Source: Central Coast Council Projection: GDA_1994_Transverse_Mercator, GCS_GDA_1994











EMPIRE BAY

THIS MAP IS INDICATIVE ONLY PLEASE REFER TO LOCAL SIGNAGE FOR PRECISE INFORMATION

Location:

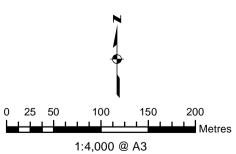
Sorrento Road - Boongala Avenue to Foreshore

Kendall Road (Foreshore end) to junction of Shelly Beach Road and Rickard Road including War Memorial Area

Legend



Alcohol Free Zone (AFZ)



Date: 09/05/2017 Source: Central Coast Council Projection: GDA_1994_Transverse_Mercator; GCS_GDA_1994













GOSFORD

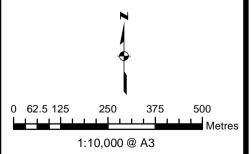
THIS MAP IS INDICATIVE ONLY PLEASE REFER TO LOCAL SIGNAGE FOR PRECISE INFORMATION

Location:

- Mann Street Gertrude Place to (Pacific Highway) Lindsey Street
- Masons Parade (Central Coast Highway)
- Vaughan Avenue
- Dane Drive including Dane Drive (Central Coast Highway)
- Alfred Higgs Place and Car park area under Brian McGowan Bridge
- Georgiana Terrace (including laneway into Telstra Dane Drive to Henry Parry Drive
- Donnison Street Dane Drive to Henry Parry Drive
- Baker Street (including street level car park)
- Burns Crescent
- Willaim Street/William Street Plaza to Henry Parry Drive
- Eliza Street
- Mortimer Lane
- Paul Lane
- Erina Street Mann Street to Henry Parry Drive
- Watt Street Erina Street to Faunce Street
- Showground Road Donnison Street to Glennie Street West
- Riou Street Cape Street S to Donnison Street

Legend





Date: 09/05/2017 Source: Central Coast Council Projection: GDA_1994_Transverse_Mercator; GCS_GDA_1994





GWANDALAN

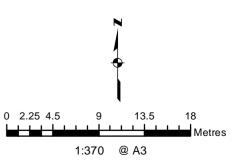
THIS MAP IS INDICATIVE ONLY PLEASE REFER TO LOCAL SIGNAGE FOR PRECISE INFORMATION

Location:

Gamban Road from Winbin Crescent to Bowers Lane including Bowers Lane.

Legend

Alcohol Free Zone (AFZ)



Date: 09/05/2017 Source: Central Coast Council Projection: GDA_1994_Transverse_Mercator, GCS_GDA_1994





















LAKE HAVEN

THIS MAP IS INDICATIVE ONLY PLEASE REFER TO LOCAL SIGNAGE FOR PRECISE INFORMATION

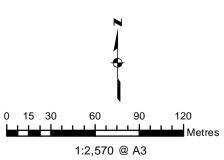
Location

Lake Haven - Goobarabah Avenue, Lake Haven Drive, Lake Haven Recreation Centre Carpark.

Legend



Alcohol Free Zone (AFZ)



Date: 09/05/2017 Source: Central Coast Council Projection: GDA_1994_Transverse_Mercator, GCS_GDA_1994





LAKE MUNMORAH

THIS MAP IS INDICATIVE ONLY PLEASE REFER TO LOCAL SIGNAGE FOR PRECISE INFORMATION

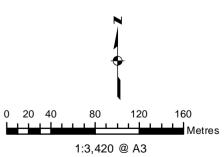
Location:

Anita Avenue to south Acacia Avenue to north Boronia Road to west Diane Avenue to east and all streets within this area.

Legend



Alcohol Free Zone (AFZ)



Date: 09/05/2017 Source: Central Coast Council Projection: GDA_1994_Transverse_Mercator, GCS_GDA_1994





Thompson Street, Pacific Street, Elsiemer Street and Stella





MANNERING PARK

THIS MAP IS INDICATIVE ONLY PLEASE REFER TO LOCAL SIGNAGE FOR PRECISE INFORMATION

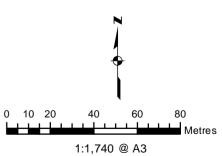
Location:

That portion of Vales Road between Spencer Road and Greenway Avenue.

Legend



Alcohol Free Zone (AFZ)




Date: 09/05/2017 Source: Central Coast Council Projection: GDA_1994_Transverse_Mercator; GCS_GDA_1994















NORAH HEAD

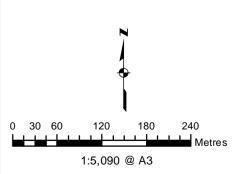
THIS MAP IS INDICATIVE ONLY PLEASE REFER TO LOCAL SIGNAGE FOR PRECISE INFORMATION

Location:

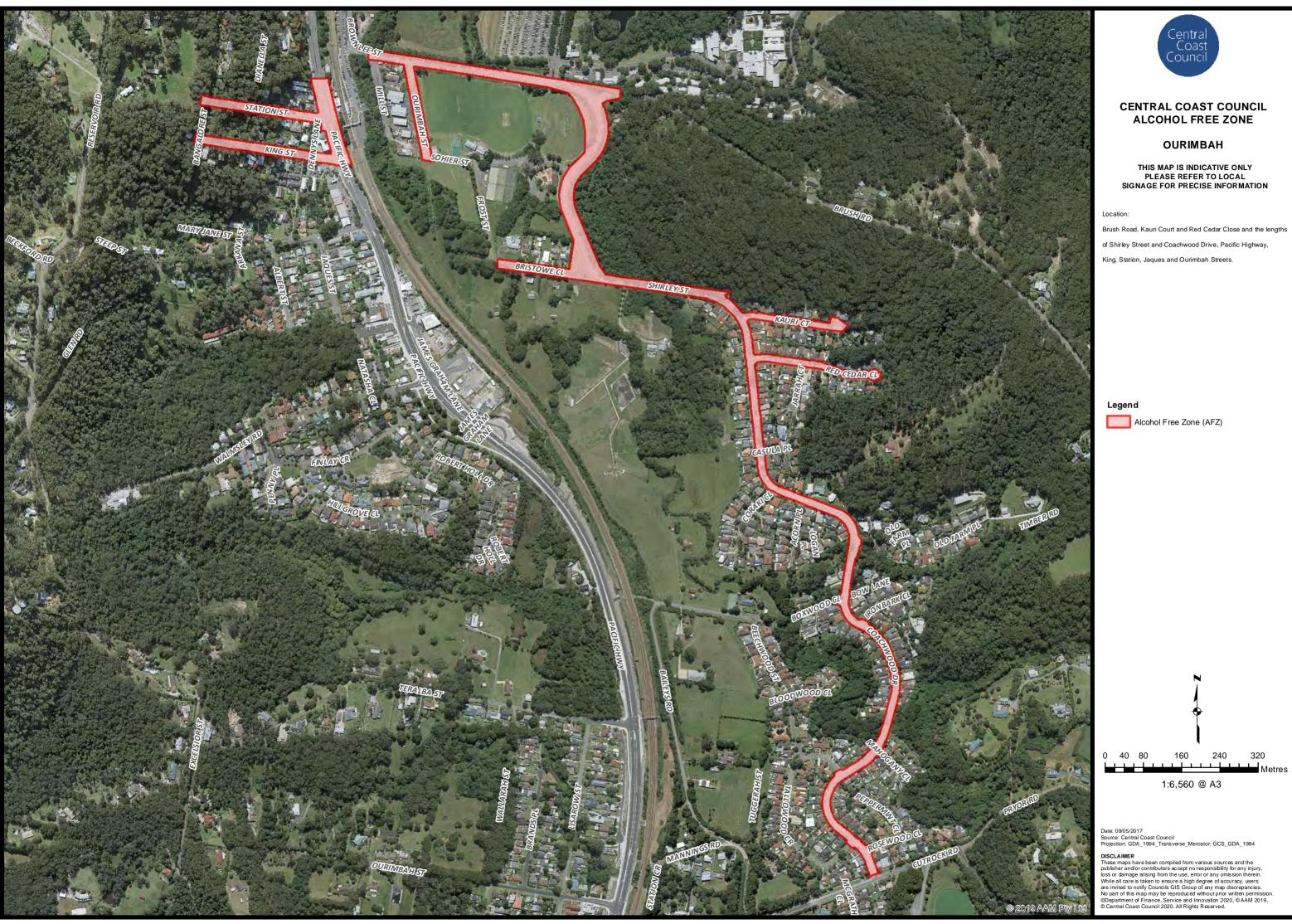
Bungary Road from its intersection with Cliff Street, Henderson Street, Park Street, Cliff Street, Hargraves Street, Roslyn Place, Budgewoi Road from intersection with Bungary Road and Elizabeth Drive, Ada Avenue and Elizabeth Drive.



Alcohol Free Zone (AFZ)




Date: 09/05/2017 Source: Central Coast Council Projection: GDA_1994_Transverse_Mercator, GCS_GDA_1994











PATONGA

THIS MAP IS INDICATIVE ONLY PLEASE REFER TO LOCAL SIGNAGE FOR PRECISE INFORMATION

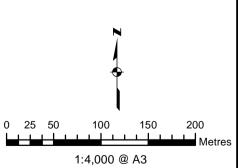
Location:

Patonga Drive - from bottom of hill to Bay Street

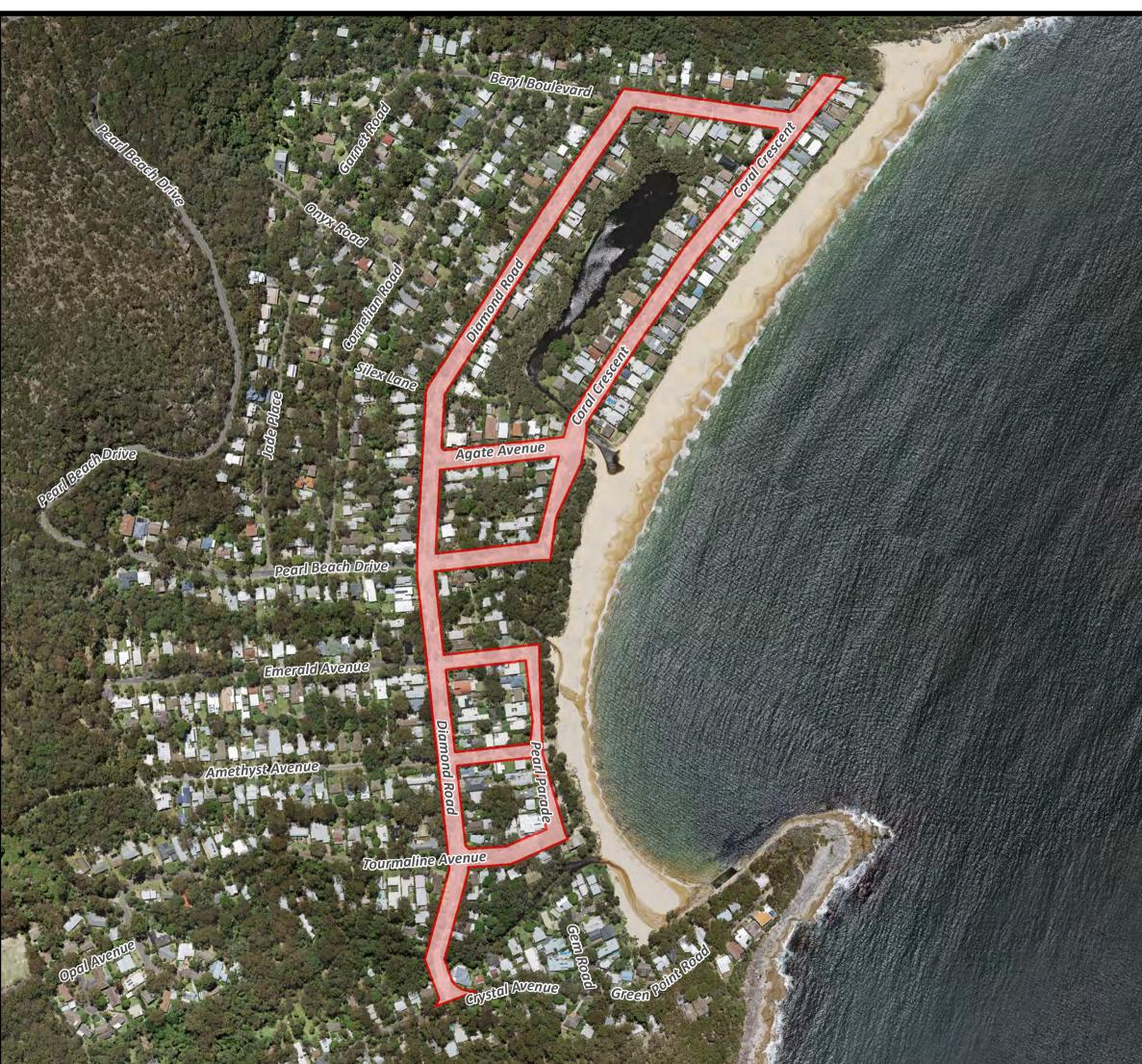
Legend




Alcohol Free Zone (AFZ)



Date: 09/05/2017 Source: Central Coast Council Projection: GDA_1994_Transverse_Mercator; GCS_GDA_1994







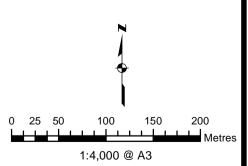
PEARL BEACH

THIS MAP IS INDICATIVE ONLY PLEASE REFER TO LOCAL SIGNAGE FOR PRECISE INFORMATION

- Location:
- Diamond Road
- Pearl Parade
- Coral Crescent
- Agate Avenue
- Beryl Boulevarde Coral Crescent to Diamond Road
- Pearl Beach Drive Coral Crescent to Diamond Road
- Emerald, Amethyst, and Tourmaline Avenues Pearl Parade to Diamond Road

Legend

Alcohol Free Zone (AFZ)



Date: 09/05/2017 Source: Central Coast Council Projection: GDA_1994_Transverse_Mercator; GCS_GDA_1994





SAN REMO

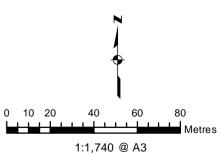
THIS MAP IS INDICATIVE ONLY PLEASE REFER TO LOCAL SIGNAGE FOR PRECISE INFORMATION

Location:

Whole of Scribbly Gum Close and Brava Avenue and part of Goorama Avenue, Costa Avenue and Pacific Highway.

Legend

Alcohol Free Zone (AFZ)



Date: 09/05/2017 Source: Central Coast Council Projection: GDA_1994_Transverse_Mercator; GCS_GDA_1994





SARATOGA

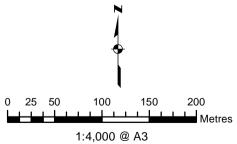
THIS MAP IS INDICATIVE ONLY PLEASE REFER TO LOCAL SIGNAGE FOR PRECISE INFORMATION

Location


- Village Road Martin Crescent to Mimosa Avenue
- Martin Crescent Village Road to Cooba Lane
- Cooba Lane

Legend





Date: 09/05/2017 Source: Central Coast Council Projection: GDA_1994_Transverse_Mercator; GCS_GDA_1994





SHELLY BEACH

THIS MAP IS INDICATIVE ONLY PLEASE REFER TO LOCAL SIGNAGE FOR PRECISE INFORMATION

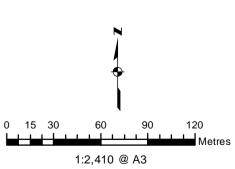
Location

Carpark and road area in vicinity of Life Saving Club and Shelly Beach Cabins.

Legend



Alcohol Free Zone (AFZ)



Date: 09/05/2017 Source: Central Coast Council Projection: GDA_1994_Transverse_Mercator, GCS_GDA_1994





SUMMERLAND POINT

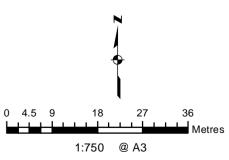
THIS MAP IS INDICATIVE ONLY PLEASE REFER TO LOCAL SIGNAGE FOR PRECISE INFORMATION

Location:

Cams Boulevard from Illawong Road and Gurrai Place, Illawong Road from Cams Boulevard to Muraban Road, Muraban Road from Illawong Road and Gurrai Place, Gurrai Place.

Legend

Alcohol Free Zone (AFZ)



Date: 09/05/2017 Source: Central Coast Council Projection: GDA_1994_Transverse_Mercator, GCS_GDA_1994





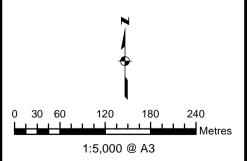
TERRIGAL

THIS MAP IS INDICATIVE ONLY PLEASE REFER TO LOCAL SIGNAGE FOR PRECISE INFORMATION

- Location:
- Terrigal Drive Willoughby Road to Campbell Crescent
- Terrigal Esplanade Campbell Crescent to The Haven access road
- Car Park Area Terrigal Esplanade
 (Between Ash Street and The Haven)
- Junction Road
- Havenview Road from Junction Road to Terrigal Drive
- Campbell Crescent Terrigal Esplanade to Talgai Close
- Footpath/Walkway area on high side of Terrigal Esplanade between Painters Lane and ????
- Barnhill Road end of Footpath/Walkway to Terrigal Drive
- Painters Lane Terrigal Drive to Hunter Crescent
- Church Street including Car Park anf Laneways
- Hudsons Lane
- KurrawybaAvenue Terrigal Esplanade to Cadell Street
- Cadell Street
- Wilson Road to Grosvenor Road
- Car Parks of Wison Road
- Pine Tree Lane
- Ash Street Maroomba Road to Terrigal Esplanade
- Car Park at beachfront adjacent Surf Club

Legend





Date: 09/05/2017 Source: Central Coast Council Projection: GDA_1994_Transverse_Mercator; GCS_GDA_1994

DISCLAIMER These maps have been compiled from various sources and the publisher and/or contributors accept no responsibility for any injury, loss or damage arising from the use, error or any omission therein. While all care is taken to ensure a high degree of accuracy, users are invited to notify Councils GIS Group of any map discrepancies. No part of this map may be reproduced without prior written permission @Department of Finance, Service and Innovation 2016, @ AAM 2015, @ Central Coast Council 2017. All Rights Reserved.



© 2015 A





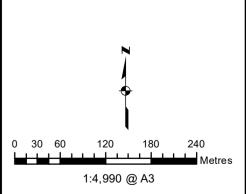
THE ENTRANCE NORTH

THIS MAP IS INDICATIVE ONLY PLEASE REFER TO LOCAL SIGNAGE FOR PRECISE INFORMATION

Location

Hutton Road, The Entrance North and all roads leading to it from Wilfred Barrett Drive (Central Coast Highway) -Hargraves Street, Roberts Street, Stewart Street, Florida Street, Manly Parade, Bondi Road, Coogee Avenue and Simpson Street.

Legend Alcohol Free Zone (AFZ)



Date: 09/05/2017 Source: Central Coast Council Projection: GDA_1994_Transverse_Mercator, GCS_GDA_1994





THE ENTRANCE

THIS MAP IS INDICATIVE ONLY PLEASE REFER TO LOCAL SIGNAGE FOR PRECISE INFORMATION

Location:

The Entrance Road (Ashton Avenue to The Entrance Bridge) Marine Parade, Beach Street, Victoria Avenue, Dening Street. Theatre Lane, the carpark bounded by Theatre Lane, Bayview Avenue, Short Street and Ambler Parade. Copnor Avenue, Fairview Avenue (The Entrance Road to Torrens Avenue), Newing Lane, Coral Street (the Entrance Road to Torrens Avenue), Duffys Lane, Tuggerah Parade (The Entrance Road to Manning Road)

Legend



0 20 40 80 120 160 Metres 1:3,600 @ A3

Date: 09/05/2017 Source: Central Coast Council Projection: GDA_1994_Transverse_Mercator; GCS_GDA_1994





TOOWOON BAY

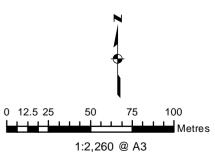
THIS MAP IS INDICATIVE ONLY PLEASE REFER TO LOCAL SIGNAGE FOR PRECISE INFORMATION

Location:

Bay Road (Koongara Street to Toowoon Bay Road), Eloora Road (Toowoon Bay Road to Koongara Street) and Koongara Street.

Legend

Alcohol Free Zone (AFZ)



Date: 09/05/2017 Source: Central Coast Council Projection: GDA_1994_Transverse_Mercator; GCS_GDA_1994





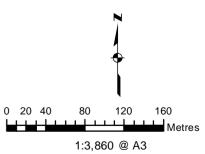
TOUKLEY

THIS MAP IS INDICATIVE ONLY PLEASE REFER TO LOCAL SIGNAGE FOR PRECISE INFORMATION

Location

Main Road from Norah Head roundabout to Toukley Bridge, entirety of Canton Beach Road and Beach Parade, Peel Street, Lakeview Street, Holmes Avenue, Victoria Avenue, Canton Beach Road, Yaralla Street, Elden Street, Summerside Street and Sonters Lane.

Legend Alcohol Free Zone (AFZ)



Date: 09/05/2017 Source: Central Coast Council Projection: GDA_1994_Transverse_Mercator, GCS_GDA_1994







UMINA BEACH

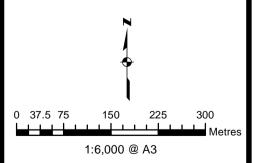
THIS MAP IS INDICATIVE ONLY PLEASE REFER TO LOCAL SIGNAGE FOR PRECISE INFORMATION

Location:

- Ocean Beach Road Lone Pine Avenue to Poziers Avenue
- Poziers Avenue Ocean Beach Road to laneway and including laneway
- Lone Pine Avenue Ocean Beach Road to Dardanelles
- West Street Ocean Beach Road to Springwood Street
- Ocean Beach Road The Esplanade to Wellington Street adjacent Surf Club
- Berith Street
- Fyfe Lane
- South Street
- Trafalgar Avenue including car park adjacent surf club
- Norman Street
- Rickard Street
- Augusta Street
- The Esplanade Sydney to Augusta Street
- Oscar Street
- Alfred Street and car parking areas
- Bullion Street
- Leslie Street
- Morris Street
- Hector Street
- Springwood Street West Street to Clifford Street
- Clifford Street
- · Laneways within this area
- Car park off Ocean Beach Road/The Esplanade adjacent surf club
- Car park off Melbourne Avenue adjacent Col Gooley Oval

Legend

Alcohol Free Zone (AFZ)



Date: 09/05/2017 Source: Central Coast Council Projection: GDA_1994_Transverse_Mercator; GCS_GDA_1994

DISCLAIMER These maps have been compiled from various sources and the publisher and/or contributors accept no responsibility for any injury, loss or damage arising from the use, error or any omission therein. While all care is taken to ensure a high degree of accuracy, users are invited to notity Councils GIS Group of any map discrepancies. No part of this map may be reproduced without prior written permissior @Department of Finance, Service and Innovation 2016, © AAM 2015, © Central Coast Council 2017. All Rights Reserved.

© 2015 AAM Pty Ltd





WADALBA

THIS MAP IS INDICATIVE ONLY PLEASE REFER TO LOCAL SIGNAGE FOR PRECISE INFORMATION

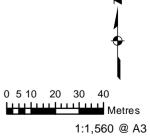
Location:

Part of Figtree Boulevard and Van Stappen Road.

Legend



Alcohol Free Zone (AFZ)



Date: 09/05/2017 Source: Central Coast Council Projection: GDA_1994_Transverse_Mercator, GCS_GDA_1994





WAMBERAL

THIS MAP IS INDICATIVE ONLY PLEASE REFER TO LOCAL SIGNAGE FOR PRECISE INFORMATION

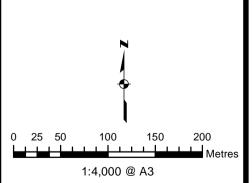
Location:

Car Park adjacent Surf Club - access off Wiles Avenue
 and Dover Road

Legend



Alcohol Free Zone (AFZ)



Date: 09/05/2017 Source: Central Coast Council Projection: GDA_1994_Transverse_Mercator; GCS_GDA_1994







WOY WOY

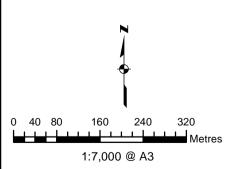
THIS MAP IS INDICATIVE ONLY PLEASE REFER TO LOCAL SIGNAGE FOR PRECISE INFORMATION

Location:

- Ocean Beach Road McMasters Road to Kathleen Street
- McMasters Road Ocean Beach Road to Fairview Street
- Fairview Street includng car parking area adjacent
 James Browne Oval
- Ross Street
- Rowan Road
- Mascot Street
- Kathleen Street
- John Hoare Circuit (Community/Youth Centre)
- Railway Street George Street to the Boulevarde
- The Boulevarde
- Brick Wharf Road
- Chambers Place
- Oval Avenue
- Blackwall Road Railway Street to Charlton Street/Victoria Road (Including entry to Austin Butler Reserve)
- Victoria Road Blackwall Road to George Street

Legend





Date: 09/05/2017 Source: Central Coast Council Projection: GDA_1994_Transverse_Mercator; GCS_GDA_1994





WYONG (1)

THIS MAP IS INDICATIVE ONLY PLEASE REFER TO LOCAL SIGNAGE FOR PRECISE INFORMATION

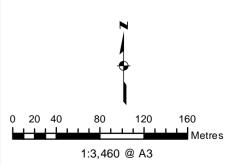
Location:

Cutler Drive between Harvey Street and Casey Drive, and entire length of Owen Avenue.

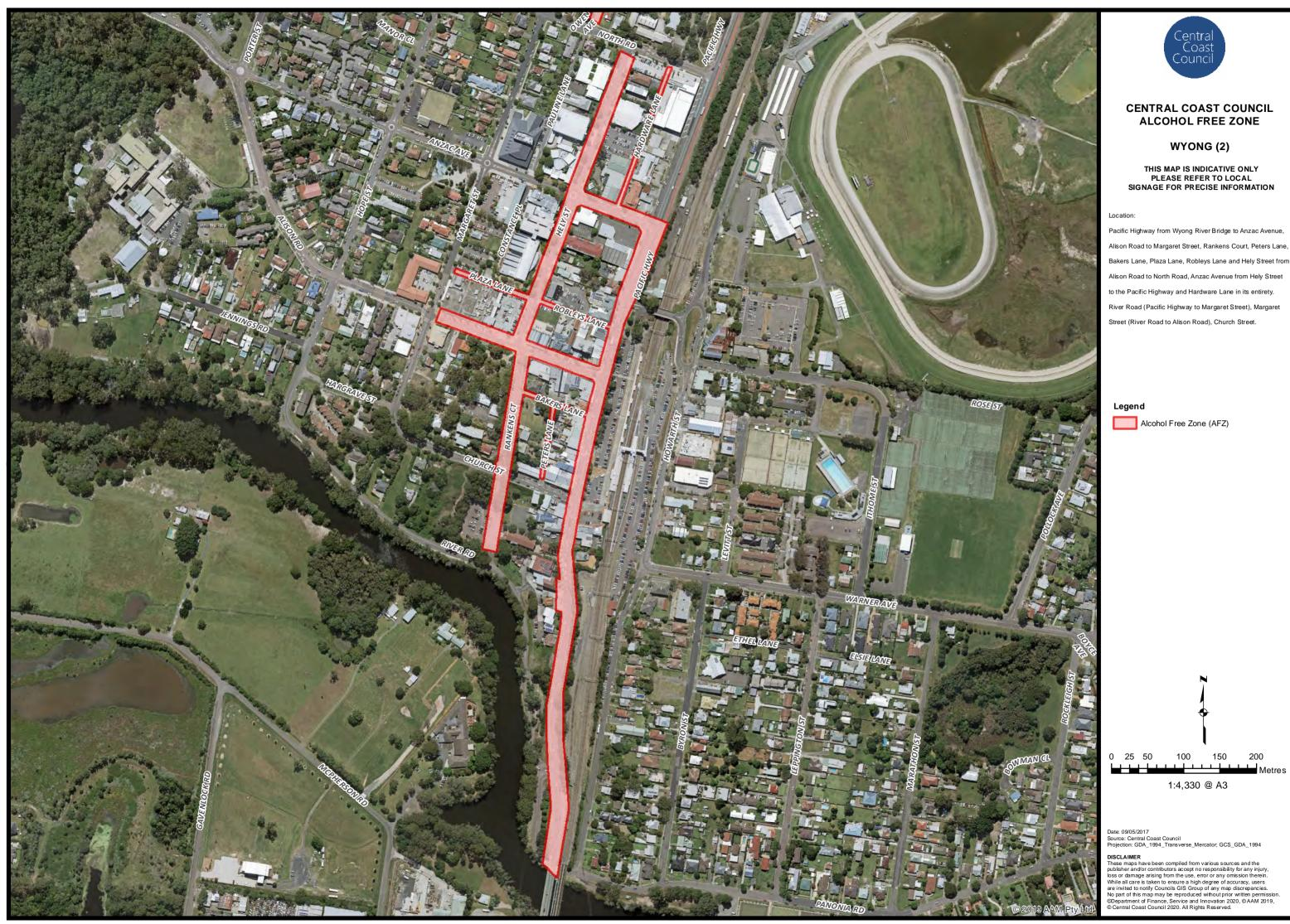
Legend



Alcohol Free Zone (AFZ)



Date: 09/05/2017 Source: Central Coast Council Projection: GDA_1994_Transverse_Mercator; GCS_GDA_1994





Bakers Lane, Plaza Lane, Robleys Lane and Hely Street from

