

Central Coast Council

Pedestrian Access and Mobility Plan 2019-2029 Bitzios Consulting

G 🕐 🚱

 Wyong Office:
 2 Hely St / PO Box 20 Wyong NSW 2259 | P 02 4350 5555

 Gosford Office:
 49 Mann St / PO Box 21 Gosford NSW 2250 | P 02 4325 8222

 E ask@centralcoast.nsw.gov.au
 I W centralcoast.nsw.gov.au
 I ABN 73 149 644 003

Document Control					
Version	Date	Status	Author	Authorised	
1	9/18	Draft from Bitzios for Public Consultation	Bitzios	DG	
2	12/18	Revision of Strategic Content & Data Post	DG	JS	
		Consultation			
3	2/19	Data Corrections & Costings Review DG JS		JS	
4	5/19	PAMP Committee review & amendments DG JS		JS	
5	7/19	Inclusion of Sustainability references	DG	JS	



Central Coast Pedestrian Access and Mobility Plan © Central Coast Council Wyong Office: 2 Hely St / PO Box 20 Wyong NSW 2259 P 02 4350 5555 Gosford Office: 49 Mann St /PO Box 21 Gosford NSW 2550 P 02 4325 8222 E ask@centralcoast.nsw.gov.au W centralcoast.nsw.gov.au

Contents

Contents	3
Executive Summary	9
Overview	9
PAMP Methodology	9
Community Engagement and Key Issues	9
PAMP Development	10
Implementation Program	11
1. Introduction	12
1.1. Background	12
1.2. Our vision for pedestrians	13
1.3. PAMP methodology	13
2. Community and stakeholder engagement	15
2.1. Previous engagement processes	15
2.2. Engagement process	15
2.3. Community workshops	16
2.4. Online survey	17
2.5. Interactive map	17
2.6. Use of community engagement findings in the PAMP	21
3. PAMP Objectives	23
4. Central Coast characteristics	24
4.1. Overview	24
4.2. Population	25
4.2.1. Overview	25
4.2.2. Current demographics	25
4.2.3. Potential future demographics	26
4.2.4. Pedestrian user groups	
4.3. Employment in the Central Coast	29
4.4. Journey to Work data	31
4.5. Transport characteristics	32
4.5.1. Travel characteristics	
4.5.2. Public transport	
4.6. Summary of the pedestrian activity areas	41
5. PAMP focus areas	42
5.1. Overview	42
	3 P a g e

5.2.	Gosford	43
5.3.	Woy Woy	43
5.4.	The Entrance	43
5.5.	Wyong / Tuggerah	
5.6.	Key pedestrian attractors and generators	43
6. Res	earch and review	
6.1.	Overview	
6.2.	State Government plans	
6.2.1	NSW Government's Long-Term Strategic Master Plan (2014)	
6.3.	Regional and local plans and strategies	
6.3.1		
6.3.2	2. Central Coast Regional Transport Plan 2013	
6.3.3	8. Central Coast Regional Plan 2036 (2016)	
6.3.4	I. Central Coast Bike Plan	
6.4.	Local plans	51
6.4.1	. Gosford LEP (2014) and Wyong LEP (2013)	51
6.4.2	2. Gosford DCP (2013) and Wyong DCP (2013)	51
6.4.3	B. Disability Inclusion Action Plan 2017–2021	51
6.4.4	. Wyong Shire Council On-Road Bicycle and Shared Pathway Strategy (2010)	
6.5.	Previous PAMPS	53
6.5.1	. Woy Woy Peninsula PAMP 2004	53
6.5.2	2. Gosford City Centre PAMP 2009	
7. Pec	lestrian crash data review	55
7.1.	Overview	55
7.2.	Crash summary by focus area	56
8. Dev	velopment of the prioritised pedestrian network	62
8.1.	Overview	62
8.2.	Pedestrian route hierarchy	62
8.3.	Route segment prioritisation criteria	68
8.4.	Criteria details	68
8.5.	Scoring system	70
8.6.	Pedestrian route audits	
9. Des	sign standards	
9.1.	Overview and reference standards	
9.2.	Pathway widths	
9.3.	Shared path widths	
9.4.	Kerb ramps	
9.4. 9.5.	Road crossings	
9.5.	Noau crossings	

4 | P a g e

9.6.	Gra	Gradients						
9.7.	Ver	Vertical clearance						
9.8.	Roa	Road cross-section standard drawings75						
9.9.	Exa	mple implementation issues7	/5					
9.10.	Cor	nstruction Costs	7					
10. Im	plem	entation and funding7	8					
10.1.	Ove	erview	78					
10.2.	Wo	rks prioritised for Schedule 1	79					
10.3.	Wo	rks prioritised for Schedule 2	/9					
10.4.	Wo	rks prioritised for Schedule 3	79					
10.5.	Wo	rks prioritised for Schedule 4	79					
10.6.	Fun	ding needs summary	30					
10.7.	Pot	ential funding sources	35					
10.	7.1.	Roads and Maritime Services	35					
10.	7.2.	Transport for NSW	35					
10.	10.7.3. Section 7.11 and 7.12 contributions							
10.	0.7.4. Other funding sources							
10.8.	. Works schedules summary							
10.9.	Мо	nitoring and evaluation	37					
11. Co	nclus	ions and recommendations8	8					
11.1.	1. Conclusions							
11.2.	Rec	Recommendations						

Tables

- Table 1: Summary of key community comments by location
- Table 2:
 Relationship between objectives from community and stakeholder engagement and the RMS Guide
- Table 3: Summary of areas of Community interest areas and high pedestrian activity areas
- Table 4: Relevant Actions within the NSW Long-Term Strategic Master Plan
- Table 5: Route Prioritisation System Criteria
- Table 6: Criteria and scoring of each PAMP route segment
- Table 7: Example Audit Issues
- Table 8: Descriptions of the work schedules

Figures

- Figure 1: Central Coast Council Wards and LGA boundary
- Figure 2: PAMP development methodology
- Figure 3: Heat map of Social Pinpoint
- Figure 4: Social Pinpoint type of pins dropped
- Figure 5: Word cloud demonstrating common themes from the 'Our Coast, Our Pathways' interactive mapping tool
- Figure 6: Surrounding LGA's
- Figure 7: Location and density of Central Coast population by ABS suburb
- Figure 8: Central Coast forecast population between year 2016 and year 2036
- Figure 9: Forecast age distribution between year 2016 and year 2036
- Figure 10: Age profile of Central Coast LGA compared with Sydney Region
- Figure 11: Types of occupation from 2011 2016
- Figure 12: Local employment by ABS zone for the Central Coast LGA
- Figure 13: Employment location
- Figure 14: Travel share mode
- Figure 15: Weekday primary mode of transport and trip purpose for footpaths
- Figure 16: Gosford bus stops and train stations
- Figure 17: Woy Woy bus stops and train stations
- Figure 18: The Entrance bus stops
- Figure 19: Wyong / Tuggerah bus stops and train stations
- Figure 20: Lake Haven bus stops
- Figure 21: Bateau Bay bus stops
- Figure 22: Erina bus stops
- Figure 23: PAMP study precincts
- Figure 24: Gosford attractors and generators
- Figure 25: Woy Woy attractors and generators
- Figure 26: The Entrance attractors and generators
- Figure 27: Wyong / Tuggerah attractors and generators
- Figure 28: Total number of crashes by severity for the entire LGA
- Figure 29: Total number of injury type crashes for the entire LGA
- Figure 30: Pedestrian crashes for each focus area by year for injury type crashes
- Figure 31: Pedestrian crashes for Gosford focus area
- Figure 32: Pedestrian crashes for Woy Woy focus area
- Figure 33: Pedestrian crashes for The Entrance focus area

- Figure 34: Pedestrian crashes for Wyong / Tuggerah focus area
- Figure 35: Gosford priority PAMP routes
- Figure 36: Woy Woy priority PAMP routes
- Figure 37: The Entrance priority PAMP routes
- Figure 38: Wyong / Tuggerah priority PAMP routes
- Figure 39: Incorrect shared path end treatment near driveway crossover
- Figure 40: Pathway terminal treatments
- Figure 41: Gosford Works Map (Schedules 1 and 2)
- Figure 42: Woy Woy Map (Schedules 1 and 2)
- Figure 43: The Entrance (Schedules 1 and 2)
- Figure 44: Wyong / Tuggerah (Schedules 1 and 2)
- Figure 45: Central Coast State & Regional Roads

Appendices

- Appendix A: Works schedules, rankings and costs for proposed new infrastructure
- Appendix B: Proposed new infrastructure location maps
- Appendix C: PAMP route segments
- Appendix D: PAMP route segment scoring
- Appendix E: Pedestrian crash data
- Appendix F: Audit issue maps and rectification costing schedule

Glossary of Terms

ABS: Australian Bureau of Statistics

CCC: Central Coast Council

DAPS: Disability Action Plans

DDA: Disability Discrimination Act

GIS: Geographic Information System

LGA: Local Government Area

PAMP: Pedestrian Access and Mobility Plan

PAMP Route: Key pedestrian routes identified in the study, and prioritised and audited based on the distance to pedestrian attractors and generators, pedestrian crash clusters, community feedback, and relation to road hierarchy.

Pedestrian: Any person walking including: a person driving a motorised wheelchair that cannot travel at over 10 kilometres per hour (on level ground), a person in a non-motorised wheelchair, a person pushing a motorised or non-motorised wheelchair, a person in or on a wheeled recreational device or wheeled toy (source: RMS How To Prepare a Pedestrian Access and Mobility Plan).

Pedestrian Attractors and Generators: Places that are likely to have high pedestrian activity, such as shopping centres, schools, train stations, bus stops, tourist centres, medical centres, retirement villages, etc.

Pedestrian Crash Clusters: Any location up to 100 metres long with three or more pedestrian crashes over five years (source: RMS How to Prepare a Pedestrian Access and Mobility Plan).

Pedestrian Facility: Any traffic device associated with a pedestrian, including footpaths, kerb ramps, pedestrian crossings, pedestrian refuges, shared paths, bus stops, bus shelters, and pedestrian bridges.

Road Network: System of links and nodes which make up the network of roads on the ground. It includes link characteristics and turning restrictions or prohibitions (source: RMS How to Prepare a Pedestrian Access and Mobility Plan).

RMS: Roads and Maritime Services

Safe System Approach: A Safe System is an approach to road safety management. It is a holistic view of the road transport system and the interactions among roads and roadsides, travel speeds, vehicles and road users. It is an inclusive approach that caters for all groups using the road system. It recognises that people will always make mistakes and may have road crashes but the system should be forgiving and those crashes should not result in death or serious injury.

Sustainability: Sustainability (also known as *sustainable development* or *ecologically sustainable development*) is described as development that meets the needs of the present without compromising the ability of future generations to meet their own needs. It requires the effective integration of social, economic and environmental considerations in decision-making processes.

TGSI: Tactile Ground Surface Indicators

Universal Design Techniques: Aims to provide all-inclusive access that eliminates the need for adaptation and specialised design for mobility-impaired community members.

Executive Summary

Overview

The Central Coast Council has developed two new planning documents: a Pedestrian Access and Mobility Plan (PAMP) and a Bike Plan. Together, these documents guide Council's ongoing provision of an active transport network for Central Coast residents and visitors over the next ten years.

This PAMP outlines the steps and investment required to achieve Council's vision to:

"Provide a safe, high-quality and well-connected network that enables pedestrians of all abilities to move efficiently and conveniently throughout the Central Coast."

It also outlines the research and analysis that underpins the development of this PAMP, and builds on the former Gosford Council's Gosford City Centre PAMP (2009) and Woy Woy Peninsula PAMP (2004).

PAMP Methodology

PAMPs in New South Wales (NSW) are developed according to the Roads and Maritime Services (RMS) Guide 'How to Prepare a Pedestrian Access and Mobility Plan'. This guide identifies three stages that involve:

- defining objectives
- collecting data, developing priority routes, and consulting on those routes
- developing a prioritised action plan for the priority routes

Community Engagement and Key Issues

Located between Sydney and Newcastle, the Central Coast offers residents and visitors a diverse mix of urban and natural landscapes, and a predominant focus on lifestyle. The population of the Central Coast is growing, and is expected to reach 415,050 people by 2036.

At the same time, the composition of the Central Coast population is changing. By 2036, about half of the population is expected to be older than 65 years. This changing population profile presents challenges for pedestrian access and mobility as older residents require safer, more accessible facilities to meet their changing mobility needs.

Community engagement for the Central Coast Council Community Strategic Plan (CSP) revealed that more and better walking and cycling infrastructure was a key priority for the community. The development of this PAMP, and the Bike Plan, addresses this community priority.

As part of the development of this PAMP and the Bike Plan, community feedback was collected in relation to paths across the Central Coast Council Local Government Area. Commencing in February 2018, this engagement process captured feedback from:

- 55 community members who attended information sessions
- 19 community stakeholders who attended workshops
- 925 online survey responses
- 1305 separate pins dropped on the online interactive map

In relation to pedestrian access and mobility, feedback from the community centred on:

- the need for more paths
- the need to improve existing paths, including from a safety and accessibility perspective
- the need to link up existing paths to provide continuous routes and networks
- the need to provide access to key locations for all residents and visitors, regardless of mobility needs

Community feedback captured during the engagement process has informed the development of this PAMP. It has particularly helped in prioritising the facilities to fund and implement over the next 10 years, which will provide the greatest benefits to most community members.

PAMP Development

Council has a responsibility to ensure that both existing facilities and new facilities are accessible to all users. This has been a key consideration in the development of the PAMP.

Council also has a responsibility to ensure that funding is allocated to locations that will benefit the most residents. These locations tend to be in high pedestrian activity areas in towns and villages, in key residential areas, near schools and near public transport.

As part of the PAMP, detailed prioritised action plans have been prepared for Gosford, Woy Woy, Wyong / Tuggerah and The Entrance. These key strategic centres have the highest pedestrian demands because of population, employment and the number of schools in each area. Gosford, Woy Woy, and Wyong / Tuggerah also attracted the most community comments during the early engagement process.

The issues raised in other towns and villages during the engagement process have also been addressed with implementation programs created in these areas as well.

To develop the PAMP, the priority routes in Gosford, Woy Woy, Wyong / Tuggerah and The Entrance were divided into discrete segments and audited to identify maintenance issues, missing links, and crossing needs or issues.

Upgrade projects or 'new-link' projects on each of the priority route segments were then ranked using a multi-criteria scoring process. The multi-criteria scoring process was informed by the key attributes and needs identified by the community during the engagement process.

In addition to the projects identified on the PAMP priority routes, Council had previously identified a number of missing link paths across the Central Coast for pedestrians. These missing links have also been included in the PAMP.

Similarly, through the engagement process the community has identified over 1,000 locations across the Central Coast, where there are existing issues and opportunities for improvement, which are not on the PAMP priority routes.

This valuable local information has been used to support an annual program to identify and fund the construction of the highest priority improvements using a specific budget allocation for this purpose.

Implementation Program

Typically, PAMPs focus on providing a schedule of prioritised new links and link upgrades on the defined PAMP priority routes. However, this PAMP also includes other localised projects previously identified by Council or raised through community engagement. These projects are presented in the PAMP through four separate schedules:

- Schedule 1: New pathways on PAMP priority routes
- Schedule 2: Facility upgrades on existing pathways along PAMP priority routes
- Schedule 3: Council identified missing links outside of the PAMP priority routes
- Schedule 4: Other community-identified projects

These four schedules have been created with identified and costed projects, which have then been 'banded' into three funding timeframes:

- Short term: Years 1 to 3
- Medium Term: Years 4 to 6
- Long Term: Years 7 to 10

The implementation plan summary for the works schedules is provided below.

Schedule	Work Type	Years 1-3		Years 4-6		Years 7-10		10 Year TOTAL		Year 10+	
Scl		#	\$	#	\$	#	\$	#	\$	#	\$
1	New pathways on priority routes	46	4.5M	63	4.4M	-	-	109	8.9M	-	-
2	Facility upgrades on priority routes	29	0.3M	259	0.4M	-	-	288	0.7M	-	-
3	Other council identified projects					15	6.1M	15	6.1M	936	53.5M
4	Other community identified projects	-	1.5M	-	1.5M	-	2.0M	-	5M	-	-
	TOTAL	75	6.3M	322	6.3M	15	8.1M	412	20.7M	936	53.5M

refers to number of individual projects

In total, more than \$74.2M has been identified to implement all of the projects and programs identified in the four schedules. The funding available to implement active transport projects, particularly pedestrian paths, depends on Council budget allocations and Council's success in seeking grants from State and Federal Government programs.

A program budget of \$2M per annum would allow approximately one third of the complete program to be delivered within the 10 year period. However, the projects delivered from the prioritised program will vary from year-to-year based on available funding.

1. Introduction

1.1. Background

Wyong Shire Council and Gosford City Council amalgamated on 12 May 2016 to form the Central Coast Council (CCC) Local Government Area (LGA). This merger brought together five existing wards: Wyong, The Entrance, Budgewoi, Gosford West and Gosford East. Figure 1 shows the wards within the amalgamated Central Coast LGA.

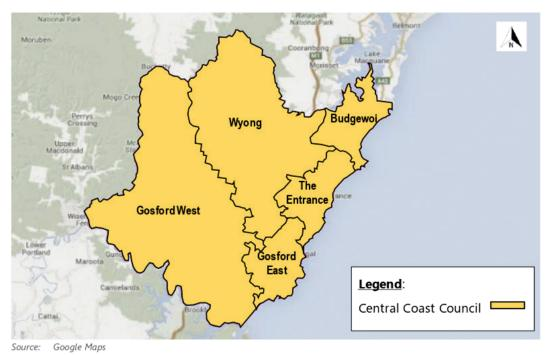


Figure 1: Central Coast Council Wards and LGA boundary

As each former Council had separate strategic plans, a new strategic plan has been created for CCC. The Community Strategic Plan (CSP) represents the highest level of strategic planning for local government. The CSP aims to identify the main priorities and aspirations of the community, and outlines a set of objectives to achieve the desired vision, which is:

"We are the Central Coast. A smart, green and liveable region with a shared sense of belonging and responsibility."

The CCC adopted the new CSP in June 2018, which reinforced that active transport is a key strategic focus for the community and CCC. Active transport, which includes the movement of pedestrians and bicycles, is addressed in the CSP through the 'Liveable' theme and the objectives described in the 'Out and about in the fresh air' focus area.

CCC has developed two new planning documents to deliver on these objectives: a Pedestrian Access and Mobility Plan (PAMP) and a Bike Plan. These documents have been prepared in parallel with the two strategies carefully aligned, as many bicycle routes are also popular walking routes and implementing shared paths that can cater for both needs.

The purpose of the PAMP is to provide a consistent strategic approach for planning, prioritising and building pedestrian infrastructure. Using this approach, the PAMP provides CCC with a long-term strategy and a detailed, prioritised action plan to improve priority

pedestrian routes and other pedestrian facilities across the LGA to achieve safe, convenient and connected networks.

Together, the PAMP and the Bike Plan will guide CCC's ongoing provision of a connected active transport network for Central Coast residents and visitors over the next ten years. The implementation of these plans will help to achieve the 'Access to transport, walking and cycling' community indicator in the CSP.

Preceding this PAMP, the former Gosford Council adopted the Gosford City Centre PAMP (2009) and Woy Woy Peninsula PAMP (2004). No PAMP was adopted by the former Wyong Shire Council, instead the Wyong On-road Bicycle and Shared Pathway Strategy (2010) was adopted. CCC PAMP integrates the PAMPs of the former Gosford Council and provides an updated PAMP for the new CCC LGA.

1.2. Our vision for pedestrians

Through the implementation of this PAMP, CCC's vision is to provide a safe, high-quality and well-connected sustainable active transport network that enables pedestrians of all abilities to move efficiently and conveniently throughout the Central Coast.

The NSW Roads and Maritime Services (RMS) Guide 'How to Prepare a Pedestrian Access and Mobility Plan' (2002) defines a pedestrian as 'any person walking including any person driving a motorised wheelchair that cannot travel at over 10 kilometres per hour (on level ground), a person in a non-motorised wheelchair, a person pushing a motorised or non-motorised wheelchair and a person in or on a wheeled recreational device or wheeled toy'. This PAMP has adopted this definition of a pedestrian.

Due to the broad definition of a pedestrian, this PAMP promotes the use of 'Universal Design techniques' for locating and designing pedestrian connections. Universal Design aims to provide all-inclusive access that eliminates the need for adaptation and specialised design for mobility-impaired community members.

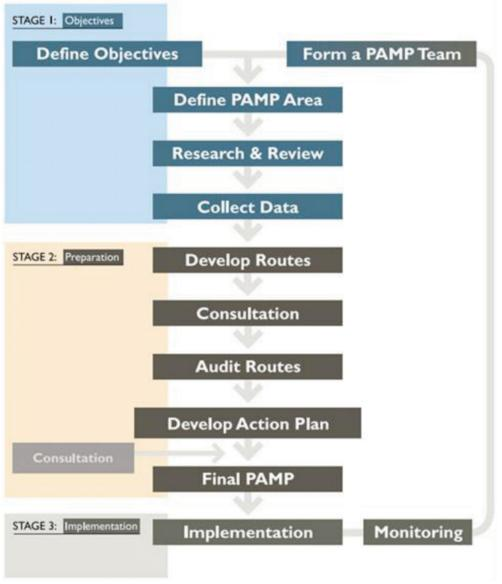
The benefits of incorporating Universal Design include increased efficiency in the design and implementation process, and reduced cost of infrastructure. The needs of mobility-impaired community members have been embedded into all aspects of this PAMP from route definition to route selection and prioritisation, and facility design.

1.3. PAMP methodology

This PAMP was developed according to the NSW RMS Guide 'How to Prepare a Pedestrian Access and Mobility Plan'. This guide identifies three stages in the PAMP process, shown in Figure 2:

- Stage 1: Objectives definition
- Stage 2: Preparation and community consultation
- Stage 3: Implementation

It is important to note that community engagement for this PAMP and the Bike Plan have been undertaken together. Many of the issues raised by the community that are relevant to the Bike Plan were also considered in this PAMP.



Source: Roads and Maritime Services – 'How to Prepare a Pedestrian Access and Mobility Plan'

Figure 2: PAMP development methodology

Given the level of community interest in walking and cycling expressed through the Stage 1 community engagement for the CSP, CCC have built a comprehensive engagement plan into the start of the PAMP process. This approach allowed both general and specific active transport issues raised by the community to shape the scope of Stages 2 and 3.

Given the early focus, a separate 'Early Engagement Report' was prepared and the community's key inputs from that report have been translated directly into strategies and actions in the PAMP.

2. Community and stakeholder engagement

2.1. Previous engagement processes

Community engagement processes were implemented as part of the development of the CSP and the Disability Inclusion Action Plan (DIAP). During these engagement processes, community members made a number of specific comments in relation to pedestrian infrastructure.

Specific comments shared by the community, which have been considered further in the PAMP, related to:

- a footpath along Blackwall Road and Orange Grove Road
- a shared path from McMasters Road to Blackwall Point boat ramp
- building a path between Ettalong and Umina
- footpaths linking the three bays suburbs (Phegans Bay, Horsefield Bay, Calala Bay) and a link to Woy Woy
- better connectivity for pedestrians on Point Clare
- a footbridge to access the waterfront from Tascott and Koolewong
- a sea wall and walkway from Terrigal–Wamberal lagoon
- a walking trail connecting Mt Elliott and Gosford as part of the COSS recreation areas
- a quality footpath from Picketts Valley to Avoca Beach, particularly a safe pedestrian crossing of Salt Water Creek on the Scenic Highway at Avoca Beach
- a lack of footpaths for the mobility-impaired, which in many areas, forces people in wheelchairs and mobility scooters to travel on the road
- uneven paths, missing links, the need for resting facilities and more maintenance of existing facilities.

2.2. Engagement process

Community and stakeholder engagement was undertaken between 12 February 2018 and 9 March 2018. The aim of this engagement was to capture community input to help identify common issues and themes in each part of the LGA, and to inform criteria for prioritising future pedestrian facilities when developing the implementation program.

The community and stakeholder groups were engaged through multiple methods, including:

- dedicated Our Coast, Our Pathways page on Council's Your Voice, Our Coast online engagement platform
- online survey available through the Our Coast, Our Pathways page
- interactive map available through the Our Coast, Our Pathways page
- answers to Frequently Asked Questions posted on the Our Coast, Our Pathways page
- emails and contact from Council staff to high needs pedestrian accessibility groups, and state and private school networks
- two community drop-in information sessions
- two workshops with representatives of community groups with an interest in pedestrian accessibility, cycling and active transport

The entire engagement process was advertised and promoted in various ways to ensure the community were aware of the engagement opportunities. These promotion activities included:

- media release and social media posts on Twitter, Facebook and Instagram to promote the online tools and drop-in information sessions
- advertisement in the Central Coast Express Advocate to promote the online tools and drop-in information sessions
- articles in Coast Connect and Coast Matters to promote the online tools and drop-in information sessions
- radio community service announcements on Star FM and 2GO/Sea FM to promote the online tools and drop-in information session

Overall, the engagement was extremely successful. All engagement activities attracted a large number of participants, including:

- 55 community members attending information sessions
- 19 community stakeholders attending the workshops
- 925 online survey responses received
- 1,305 separate pins dropped on the interactive map

2.3. Community workshops

The two interest group workshops held on Friday 23 February 2018 were attended by 19 community stakeholders. These stakeholders included various active transport groups and community groups from the Gosford and Wyong areas. Key themes that arose during both workshops included:

- ensuring continuity of paths by completing 'missing links', ensuring that accessible paths follow one side of the road (limiting the need to cross roads), and providing directional signage
- providing connectivity to key attractors such as schools, public transport and shopping centres
- separating different user groups i.e. pedestrians and cyclists
- providing more facilities along pathways including water fountains, toilets, and car parking at key locations

The top three objectives for the PAMP prioritised by workshop participants were:

- connectivity
- safety
- completing missing links

In relation to prioritising pedestrian footpath projects, workshop participants identified the following top four criteria:

- separation from road traffic (i.e. more footpaths in more places)
- safety (i.e. separated paths and better crossing facilities)
- accessibility (i.e. embed mobility-impaired user needs in every aspect of the PAMP)
- continuity of routes

2.4. Online survey

The online survey captured demographic information, travel behaviour, transport preferences and trip length, use of existing active transport facilities, and current challenges or limitations with facilities. A total of 925 questionnaires were completed, with 69% of participants being residents, and 28% indicating they both live and work in the Central Coast area.

Analysis of online survey responses identified common themes and issues. These included the lack of pedestrian footpaths, safety concerns, and the need for improvement of existing footpaths.

The accessibility and user-friendliness of the online survey ensured that a wide range of community members responded. As such, this survey captured a large proportion of the data needed to identity current infrastructure issues and potential pedestrian links.

2.5. Interactive map

The interactive map allowed participants to drop a pin and leave detailed, location-specific comments, which identified the missing links, the location of 'safety hotspots', and opportunities for improvement. This information helped illustrate areas of concern and, when considered across the entire community, the highest priority areas and potential routes for the development of the PAMP.

A total of 1,305 pins were dropped on the interactive map. Figure 3 shows where the pins were dropped on the map, and illustrates that most community issues were nominated in the areas where most pedestrian activity occurs. The locations commented on most frequently were:

- Gosford
- Woy Woy
- Wyong
- Terrigal
- Avoca Beach
- Kincumber
- Bensville
- Empire Bay
- Tuggerawong
- Mannering Park

The types of pins dropped were separated into four categories relating to accessibility, footpaths, on-road cycleways and shared paths. The location of pins, related to each category are shown in Figure 4. Approximately 22% of participants requested new or extended footpaths, 58% requested shared paths, 14% requested new or extended on-road cycleways and 6% requested additional or improved accessibility.

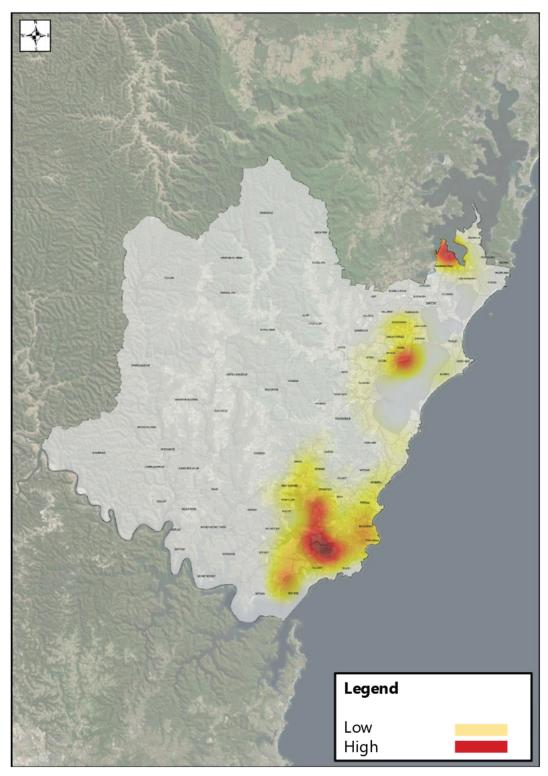


Figure 3: Heat map of Social Pinpoint

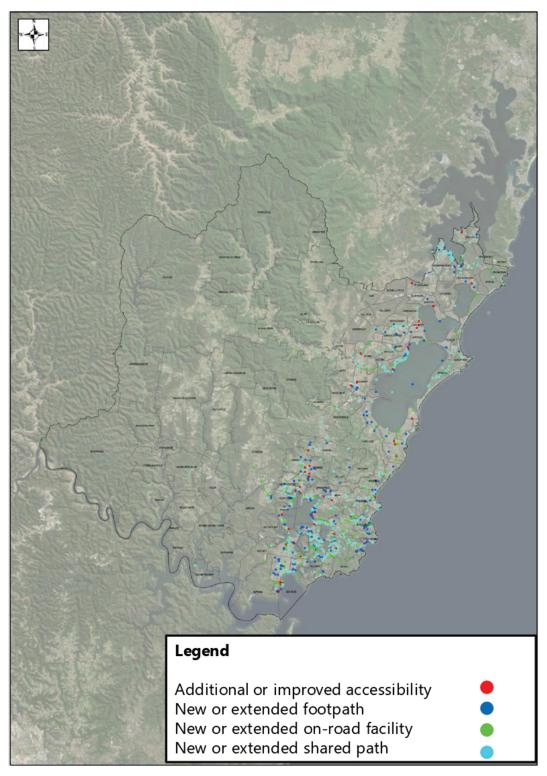


Figure 4: Social Pinpoint type of pins dropped

The pin locations and comments demonstrated the main priorities of the broader community. The three most common key words used on the interactive map related to:

- 'shared path', which was mentioned 1,113 times
- 'safety', which was mentioned 768 times
- 'children' or 'school', which were mentioned 652 times

Figure 5 shows the word cloud produced as a result of the community engagement comments.



Figure 5: Word cloud demonstrating common themes from the 'Our Coast, Our Pathways' interactive mapping tool

In relation to the criteria to be used to program pedestrian footpath projects, the following four criteria were mentioned most frequently by community members:

- separation from road traffic
- safety
- accessibility
- continuity of routes

'Separation from road traffic' and 'safety' are similar as increasing separation from the road increases pedestrian safety. Other important safety related factors identified by community members, included design details. 'Accessibility' and 'continuity of routes' are also similar, as improving the continuity of routes (or filling in gaps in the network) increases accessibility for all users. Similar to safety, other important factors for accessibility, related to design.

Throughout the engagement for the PAMP and Bike Plan, the DIAP was discussed and key issues were raised regarding accessibility to key attractors (e.g. restaurants) for people in wheelchairs and with reduced mobility. The lack of continuity and lack of maintenance of existing footpaths created greater concern for people with a disability.

Table 1 below details a summary of the key comments by location captured on the interactive map.

Key areas	Key Issues Raised or Themes
Gosford	The majority of community comments mentioned path continuity and safety for both pedestrians and cyclists in Gosford CBD and other centres near Gosford. There were also comments about improvements to pathway accessibility for mobility-impaired users.
Woy Woy	The majority of community comments mentioned the need for new or extended pathways and links around Brisbane Water.
Wyong	The majority of community comments mentioned path continuity and safety for both pedestrians and cyclists. The need for more recreational links and improved path maintenance was also discussed.
Brisbane Water	Community comments related to new or extended shared paths to nearby centres.
Tuggerawong	Community comments related to new or extended shared paths to nearby centres. There were also comments about other recreational connections along the foreshore and to nearby lakes or lagoons.
Terrigal	Community comments related to connections to other centres including Erina and Kincumber. There were also comments about other recreational connections along the beach foreshore and nearby lakes or lagoons.
Avoca Beach	Community comments related to connections to other centres like Erina and Kincumber. There were also comments about other recreational connections along the beach foreshore and nearby lakes or lagoons.
Kincumber	Community comments related to new or extended shared paths to nearby centres.
Bensville	Community comments related to new or extended shared paths to nearby centres.
Empire Bay	Community comments related to new or extended shared paths to nearby centres.
Mannering Park	Community comments related to new or extended shared paths to nearby centres. There were also comments about other recreational connections along the beach and nearby lakes or lagoons.

Table 1:Summary of key community comments by location

2.6. Use of community engagement findings in the PAMP

The high level of participation in the early engagement process confirmed the importance of active transport infrastructure on the Central Coast to the community. Analysis of the data collected throughout the engagement process showed key areas of interest, which were used to inform the PAMP vision and objectives.

Under the RMS Guideline, a PAMP generally focuses on short walking links in high pedestrian activity areas. A PAMP's priorities are typically limited to 'walking distances'. Any links that are 1km or greater are ordinarily outside of the scope of a PAMP.

Community comments in relation to Terrigal, Avoca Beach, Kincumber, Bensville, Tuggerawong and Mannering Park have been considered within the Bike Plan, as these comments typically related to longer-distance connections and shared pedestrian-cyclist path needs. One of the priorities of a Bike Plan is to connect centres, which are typically longer-distance connections.

Pedestrian-related comments for Terrigal, Avoca Beach, Kincumber, Bensville, Tuggerawong and Mannering Park are broadly, rather than specifically, addressed in this PAMP. While important to those individuals who made comments, these areas are not located on the high-demand priority routes identified in this PAMP.

The areas that are considered in detail within this PAMP, based on the high levels of expected pedestrian demand and the level of community comments, are:

- Gosford
- Woy Woy
- Wyong / Tuggerah
- The Entrance

All other areas where comments were made as part of the engagement process have also been considered in preparing the PAMP. These areas have been considered in developing the whole of LGA implementation plan and program.

Community comments also identified that the accessibility and usefulness of infrastructure in key locations needs to be carefully considered in the PAMP. This feedback indicated that all residents and visitors, regardless of mobility needs, should equally be able to access these locations, and enjoy their benefits. How this can be achieved has been carefully considered in this PAMP to prioritise the implementation of facilities that have the greatest benefit to most community members.

3. PAMP Objectives

The aim of this PAMP is to provide a strategy that develops connected, safe and convenient active transport networks in high pedestrian demand areas throughout the Central Coast. The PAMP also provides mechanisms to address community concerns in low demand areas. The key objectives, as adopted from the community and stakeholder engagement and combined with the RMS Guide, are detailed below in Table 2.

Priority objective from the engagement	PAMP objective from the RMS Guide
Connectivity	To guide the sustainable development of safe and connected active transport networks for pedestrian activity areas across the region and connectivity with shared paths and footpaths.
	To support regional and economic development by encouraging low impact active tourism and promoting physical activity.
Safety	To accommodate the needs of all major user groups and provide access to services.
	To identify facilities and infrastructure necessary to support and encourage the use of active transport infrastructure.
	To promote walking and cycling.
Completing missing links	To set a direction, policy framework and long-term vision to develop 'complete', local active transport networks over the next 10 years.
	To support and encourage use of shared paths, footpaths and on- road bicycle facilities between centres.

Table 2: Relationship between objectives from engagement and the RMS Guide

It is important to distinguish the geographical differences between PAMP objectives 'within centres' and 'between centres'. Objectives within centres focus on establishing a safe, complete and connected pathway network, while links between centres aim to provide the opportunity to safely walk and cycle these longer distances for those who are likely to do so.

The objectives of the PAMP generally align with the relevant objectives from the CSP:

- K1: Create a regional network of interconnected shared pathways and cycle ways to maximise access to key destinations and facilities.
- K2: Design and deliver pathways, walking trails and other pedestrian movement infrastructure to maximise access, inclusion and mobility to meet the needs of all community members.
- K3: Provide signage, public facilities, amenities and playgrounds to encourage usage and enjoyment of public areas.
- K4: Repair and maintain wharves, jetties, boat ramps and ocean baths to increase ease of access to and enjoyment of, natural waterways and foreshores.

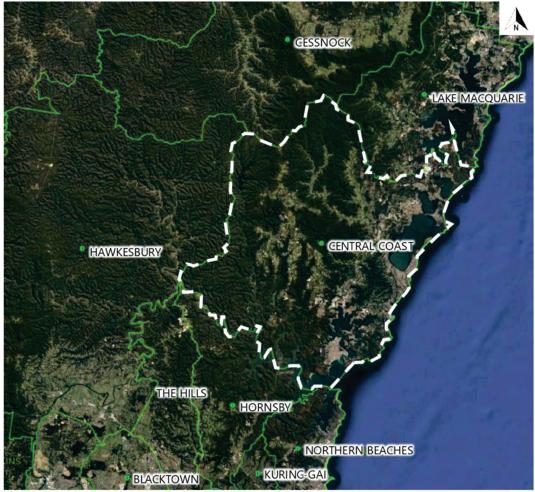
CSP objectives K3 and K4 are not directly covered by the PAMP objectives, but are relevant to pedestrian movement and accessibility.

4. Central Coast characteristics

4.1. Overview

The Central Coast LGA is located in NSW between Newcastle and Sydney, and covers approximately 1,681 square kilometres (km²). As shown in Figure 6, the Central Coast LGA is bounded to the east by the Pacific Ocean, to the south by Hornsby and Northern Beaches LGAs, to the west by Hawkesbury LGA, and to the north by City of Lake Macquarie and Cessnock LGAs.

The Central Coast area is surrounded by a mix of urban and natural landscapes. Urban development is concentrated along the coast line between the Pacific Motorway (M1) and the Pacific Ocean.



Source: NSW Globe

Figure 6: Surrounding LGA's

Approximately 60% of the Central Coast LGA is comprised of natural areas, including national parks, state forest, bushland, open space, nature reserves, beaches and waterways). The urban belt within the region is separated by green zones and a significant number of lakes and water bodies, such as Brisbane Water, Tuggerah Lake, Budgewoi Lake and Lake Munmorah.

In broad terms, pedestrians are moving from their home to a destination, from home to home on a recreation trip, or from home to public transport. The location of population density, employment density, recreational trip locations, and public transport stop locations are therefore all important 'demand drivers' when developing pedestrian routes and when prioritising works.

The Central Coast pedestrian network has approximately 1000km of existing pathways consisting of approximately 800km of footpaths and 200km of shared paths.

4.2. Population

4.2.1. Overview

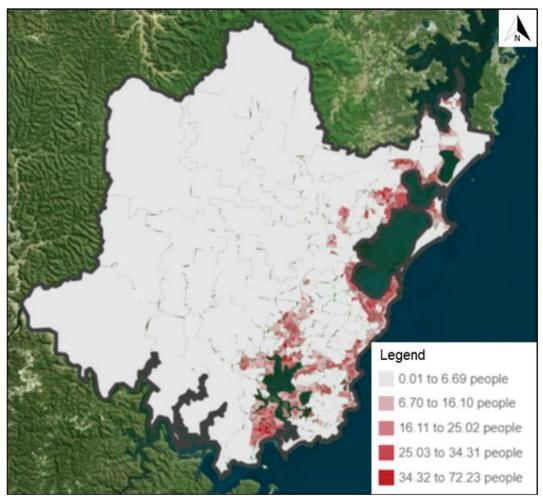
The Central Coast LGA has experienced steady population growth over recent years and had an estimated population of 327,736 people in 2016, (ABS Census of Population and Housing, 2016). The population is dispersed across a number of centres with the most populated centres being Umina Beach / Pearl Beach / Patonga, North Gosford / Wyoming, Terrigal / North Avoca, Berkeley Vale / Chittaway Bay / Glenning Valley and Woy Woy / Blackwall.

The region is characterised by low to medium density residential development and local shopping areas concentrated to the east of the M1. The area to the west of the M1 is characterised by rural land uses, national parks and state forests with a dispersed population.

4.2.2. Current demographics

The ABS defines population density as 'the average number of people per hectare'. Based on the 2016 ABS census data, the suburbs with highest population density are Gorokan, Ettalong / Booker Bay, Blue Haven, East Gosford / Point Frederick and Watanobbi. Population density across the LGA ranges from 0.07 persons per hectare (Mountains) and 27.46 persons per hectare (Gorokan), with an average population density of 1.95 persons per hectare.

Figure 7 shows the population density across Central Coast LGA.

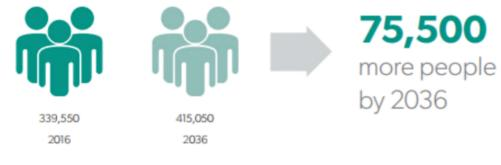


 Source:
 Central Coast Social Atlas (https://atlas.id.com.au/central-coast-nsw)

 Figure 7:
 Location and density of Central Coast population by ABS suburb

4.2.3. Potential future demographics

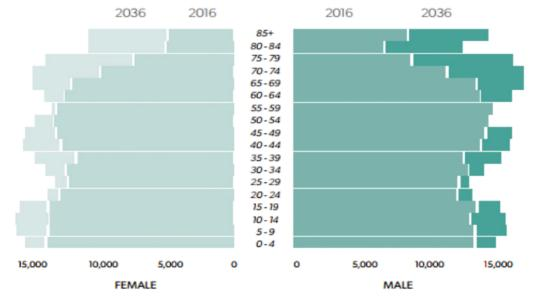
The population of the Central Coast is expected to grow to approximately 415,000 people by 2036. This represents a growth rate of 1% p.a. (compounding annual growth rate) over the next two decades, as shown in Figure 8.



Source: Central Coast Regional Plan 2016 – 2036

Figure 8: Central Coast forecast population between year 2016 and year 2036

26 | P a g e

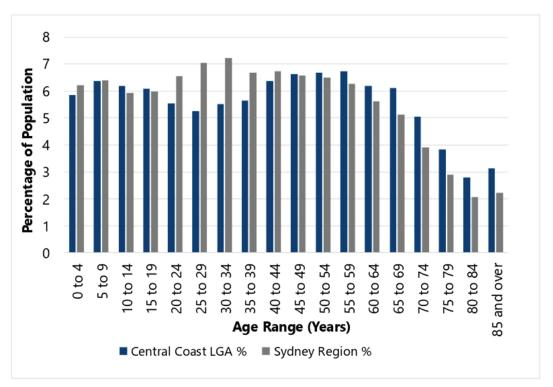


Over the next 20 years, the composition of the resident population is expected to change, with about half of this population growth being 'Seniors' i.e. people who are 65+ years old. Figure 9 illustrates the forecast age distribution of the population.

Source: Central Coast Regional Plan 2016 – 2036

Figure 9: Forecast age distribution between year 2016 and year 2036

The age profile for the Central Coast LGA is presented in Figure 10 with comparisons against Sydney. This comparison indicates that the Central Coast has a smaller proportion of residents aged from 20–39 years and a larger proportion of residents aged 50 years and older. The increase of older people living within the LGA (i.e. 60 years and older) presents current and future challenges for pedestrian access and mobility. Typically, the 'seniors' demographic group requires safe, accessible facilities for various reasons, including reduced mobility, decreased fitness and use of mobility aids.



Central Coast Pedestrian Access and Mobility Plan

Source: Australian Bureau of Statistics

Figure 10: Age profile of Central Coast LGA compared with Sydney Region

An ageing population will increase the number of retirees compared to workers, which is expected to translate into a higher volume of recreational trips. However, a number of recent studies have predicted that the growing senior population will be more productive than previous generations, and this may result in the senior population continuing to be engaged in the workforce in varying capacities.

The following key points need to be considered when planning for an ageing population:

- location, as an ageing population tends to move to more rural locations to escape high paced cities
- services, as more supported housing, health and aged care, leisure, tourism and recreation, and home services are required
- mode, as there is increased pedestrian mode share for the 60+ age group, and reliance on community transport services will increase
- these age groups typically have greater reliance on public transport (and community transport for the 65 + age group)
- accessible facilities, as the elderly typically have reduced mobility.

Given the above, the importance of having available dwellings that are highly accessible for more mobility-impaired pedestrians will increase over the next 18 years.

ABS population forecasts show that the Warnervale / Wallarah / Bushells Ridge area experienced the highest population growth between 2016 and 2036, with a number of major development applications already approved. There has been no construction activity to date related to these approvals and the Warnervale area has been excluded from detailed

consideration in this PAMP. This area should be considered in a future PAMP if this situation changes.

4.2.4. Pedestrian user groups

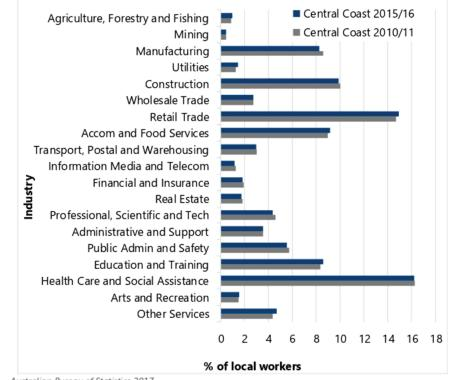
Pedestrian planning considers a number of pedestrian facility user groups based on age and assumed mobility levels. To develop this PAMP, the key pedestrian demographic groups that the plan accommodates were derived from the RMS Guide, as follows:

- infants (ages 0–4)
- pre-school (ages 5–8)
- primary (ages 9–11)
- secondary (ages 12–17)
- young adults (ages 18–25)
- adults (ages 26–59)
 - adults (a) from 26–39 years old
 - o adults (b) from 40–59 years old
- elderly (ages 60+)
 - o elderly (a) from 60-69 years old
 - o elderly (b) 70+ years of age

4.3. Employment in the Central Coast

Employment numbers in the Central Coast LGA are generally steady, with a growth rate of approximately 2% from 2011 to 2016. The Central Coast is expected to experience a 22% increase in the number of jobs by 2036 (Central Coast Regional Plan 2036). This growth will be driven by increased commercial and retail development, manufacturing, construction, resource extraction and agriculture, and by reduced numbers of people commuting out of the region to work.

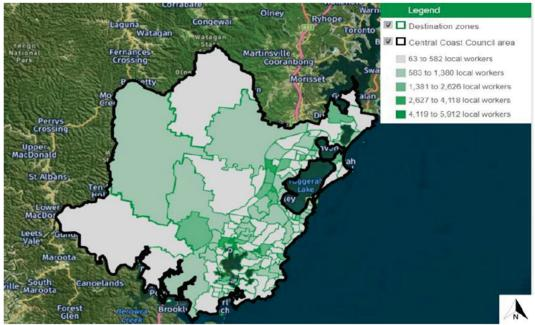
The six major employment sectors for residents within the LGA have not changed substantially from 2011 to 2016. As shown in Figure 11, the Central Coast relies heavily on the health, retail, accommodation, construction, manufacturing, tourism and education sectors.



Source: Australian Bureau of Statistics 2017

Figure 11: Types of occupation from 2011 – 2016

The ABS 2016 employment data includes employment locations for the Central Coast LGA. The locations of highest employment are Gosford, Erina, Wyong and Tuggerah as shown in Figure 12.



Source: Economic Profile for Central Coast LGA (https://economy.id.com.au/central-coast-nsw/employment-locations) Figure 12: Local employment by ABS zone for the Central Coast LGA

30 | P a g e

4.4. Journey to Work data

Pedestrian movement for trips to and from work is typically outside of major CBD's and is typically a small proportion of all pedestrian activity. However, Journey to Work data can provide valuable insight into regular commuting patterns near key employment centres.

The ABS 2016 Journey to Work data provides work locations and the typical modal shares for trips to work by the residents of the LGA. As shown in Figure 13, the majority of Central Coast residents work in the Central Coast area, with a smaller proportion of people working outside the Central Coast in areas such as Sydney, Hornsby, and Lake Macquarie.

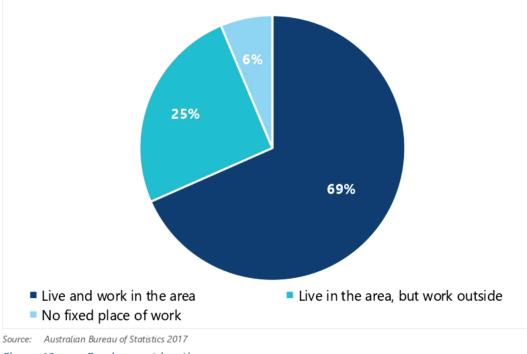
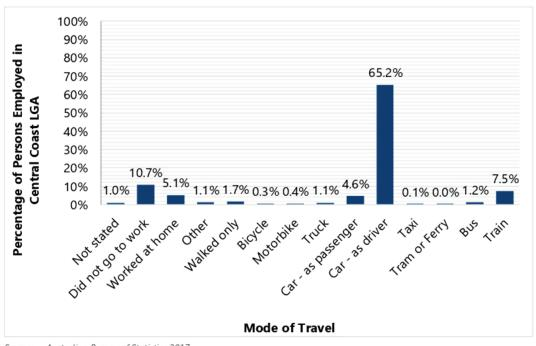


Figure 13: Employment location

The main mode of transport for commuter trips by Central Coast residents (i.e. to and from work) is private vehicles. Figure 14 shows that 70% of people travel to work using private vehicles, either as a driver or passenger, and less than 2% of people walk to work.

Though not captured in the statistics, pedestrian activity forms part of every journey, either at the start or end of each travel mode, as people will move from their vehicle to their destinations i.e. school, sporting fields, work etc. This incidental activity highlights the importance of safe and connected pedestrian facilities.



Source: Australian Bureau of Statistics 2017 Figure 14: Travel share mode

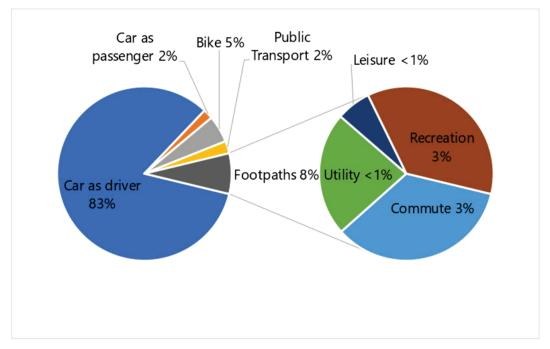
4.5. Transport characteristics

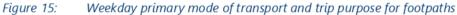
4.5.1. Travel characteristics

As part of this PAMP, an online survey was undertaken to gain an understanding of current travel characteristics. This survey was open to the community for approximately one month from February 2018 to March 2018.

Consistent with the Journey to Work data, the primary mode of transport to work identified by survey participants is private vehicle. This data indicated that travel using footpaths is typically either for recreational trips i.e. to and from parks, beaches, etc. or for commuter trips i.e. from home to work. Figure 15 summarises the results of the online survey showing the primary mode of transport and trip purpose for footpath use.

The survey results also showed that over 85% of pedestrians used footpaths for travel every day or at least once per week. These results show that private vehicles are being used for the majority of the journey and pedestrian trips for a variety of shorter, localised trips to work or for recreational trips outside of work.





4.5.2. Public transport

Pedestrian movement to and from bus stops and train stations is a key consideration for this PAMP. A good coverage of connected, accessible, DDA-compliant paths are valuable to increasing the potential for public transport use and reducing the impacts of private vehicle use.

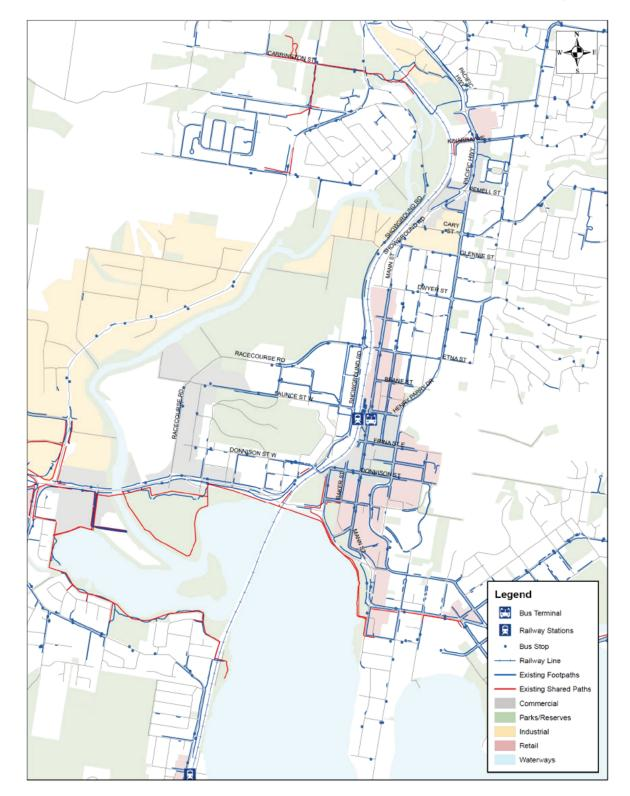
The Central Coast has an extensive public transport network with buses servicing the majority of key centres, and the rail network providing greater regional access to major destinations like Sydney and Newcastle. The rail line runs north-south through the Central Coast with the major train stations located in:

- Warnervale
- Wyong
- Tuggerah
- Gosford
- Woy Woy

In addition, major bus stations are located in:

- Lake Haven
- The Entrance
- Tuggerah
- Bateau Bay
- Erina

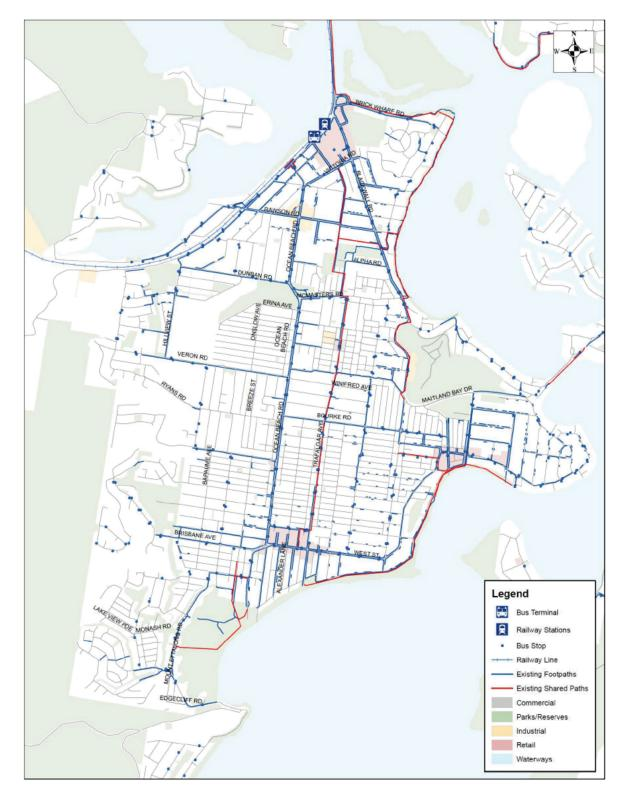
Public transport nodes including bus stops and train stations for Gosford, Woy Woy, The Entrance, Wyong / Tuggerah, Lake Haven, Bateau Bay and Erina are shown in Figure 16 to Figure 22.



Source: Central Coast Council

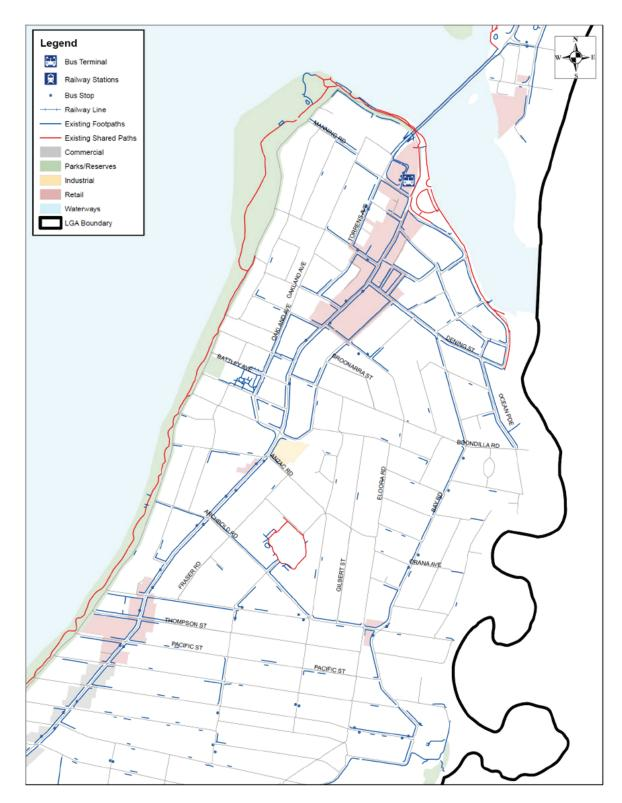
Figure 16:

Gosford bus stops and train stations



Source: Central Coast Council

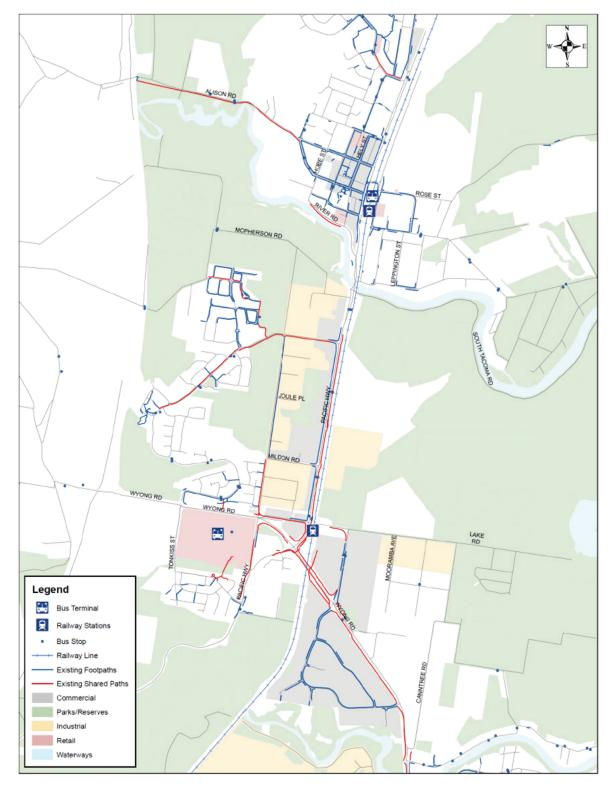




Source: Central Coast Council

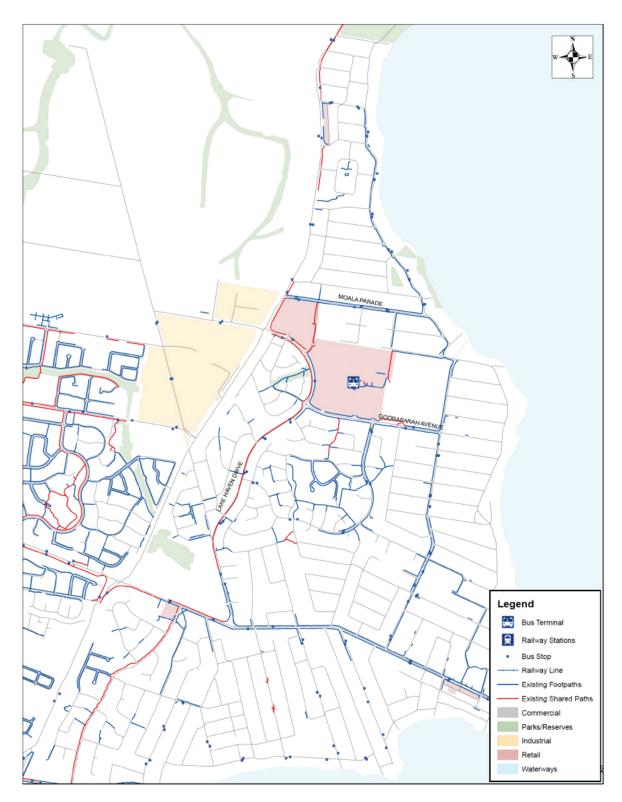
Figure 18: The Entrance bus stops

36 | P a g e



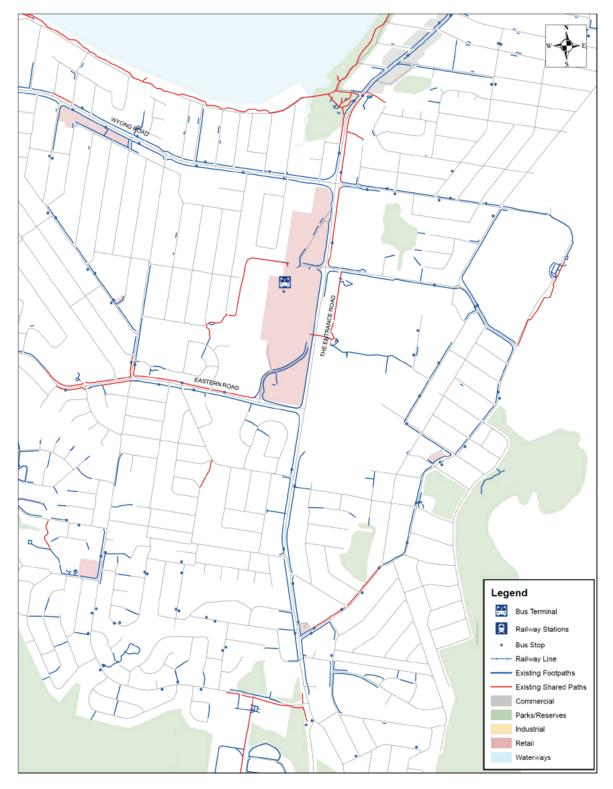
Source: Central Coast Council

Figure 19: Wyong / Tuggerah bus stops and train stations



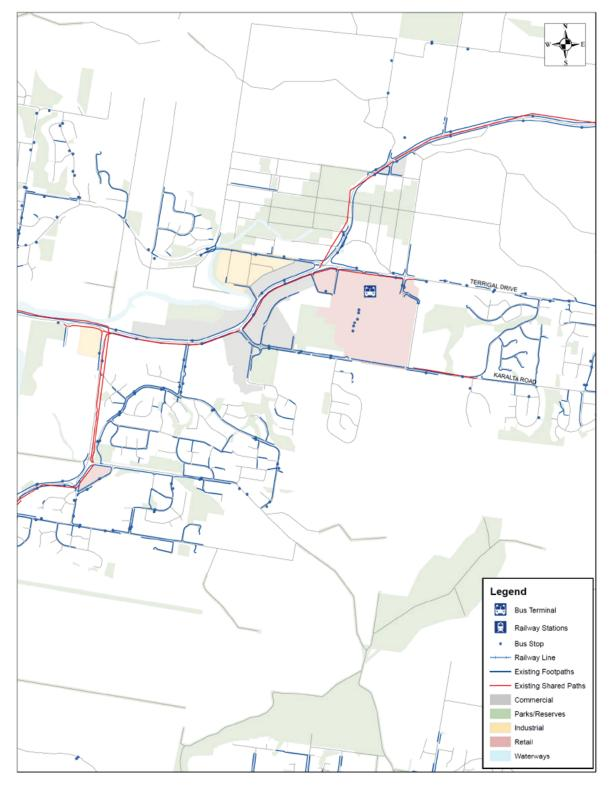
Source: Central Coast Council

Figure 20: Lake Haven bus stops



Source: Central Coast Council





Source: Central Coast Council Figure 22: Erina bus stops

4.6. Summary of the pedestrian activity areas

Table 3 below shows the alignment of areas where the community raised the most issues and the high pedestrian demand areas. The areas that are mentioned two or more times are shown in bold.

Table 3: Summary of areas of Community interest areas and high pedestrian activity areas

Community and stakeholder engagement	High population areas	High employment areas	Key public transport nodes
Gosford	Gosford	Gosford	Gosford
Woy Woy	Woy Woy	Wyong	Wyong
Wyong	The Entrance	Tuggerah	Tuggerah
	Davistown	Erina	The Entrance
	Gorokan		Erina
	Terrigal		Lake Haven
			Bateau Bay

The areas that have both very high levels of community interest and high pedestrian activity are those that are mentioned two or more times in Table 3. These locations are:

- Gosford
- Woy Woy
- Wyong
- Tuggerah
- The Entrance

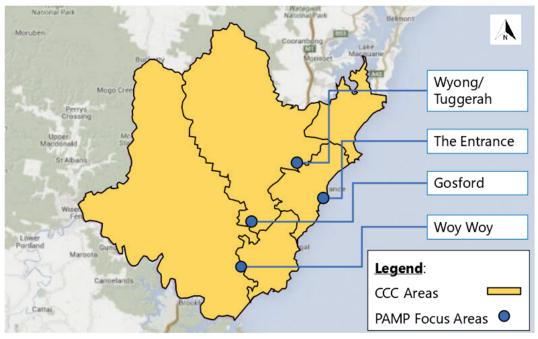
These are the areas that have been defined as the focus areas of this PAMP. This PAMP has focussed on the highest pedestrian activity areas because this is where the greatest value for investment is able to be realised, while acknowledging that investment will also be required out of these 'focus' areas over the next 10 years.

Other areas in Table 3, and all other villages, towns, and rural areas in the LGA have isolated pedestrian facility issues, which have been identified through community engagement. These issues are summarised in general terms in this PAMP and general provisions to address them have been identified.

5. PAMP focus areas

5.1. Overview

Following on from the community and stakeholder engagement, and the review of the characteristics of the Central Coast, four areas of community interest and high pedestrian activity were identified. As shown in Figure 23 these areas are Gosford, Woy Woy, Wyong/Tuggerah and The Entrance. Wyong and Tuggerah have been combined due to their geographical proximity.



Source: Google Maps

Figure 23: PAMP study precincts

Certain land-uses are considered key pedestrian generators and attractors. Typically, these include:

- shopping centres and main streets
- educational facilities
- hospitals and medical centres
- aged care facilities
- childcare centres, pre-schools, out of school hours care facilities
- community halls and facilities, neighbourhood centres, youth centres
- parks and recreational facilities

The following hierarchy of pedestrian needs was adopted for the PAMP:

- Primary Pedestrian Activity Zone: this is typically the main commercial area characterised by consistently high pedestrian attractors and activity i.e. from surrounding residential land uses.
- Secondary Pedestrian Activity Zone: this includes shops, schools, sporting facilities, car parking facilities, clubs, hospitals and community facilities (such as churches) that are not

located within the Primary Pedestrian Activity Zone. These land uses will attract activity, but generally only at certain times of the day or week.

• Tertiary Pedestrian Activity Zone: these include the land uses described as Secondary Pedestrian Activity Generators but are differentiated based on a lower level of activity. These are not located within the Primary Pedestrian Activity Zone.

The types of attractors and generators and the pedestrian activity zones were used to determine the boundary of the focus areas. These areas have been developed in partnership with the Project Steering Group.

5.2. Gosford

Prior to the amalgamation, Gosford was the main centre for the former Gosford Council. This centre includes large areas of retail, commercial and industrial land uses in Gosford, North Gosford, West Gosford, East Gosford and Point Frederick. As a result, the majority of the Central Coast's employment is located in the Gosford area. In terms of key attractors, Gosford includes Central Coast Stadium, Gosford Hospital, Gosford Station and numerous educational facilities.

Gosford was previously included in The Gosford City Centre PAMP in 2009. The focus area boundary for Gosford generally follows that included in the 2009 PAMP.

5.3. Woy Woy

Woy Woy has the largest population of all the ABS districts within the LGA. In terms of generators and attractors there are three retail / commercial areas in Woy Woy, Ettalong Beach and Umina. Ettalong Beach and Umina also include very popular foreshore areas. The area also caters for numerous educational facilities and recreation areas.

Woy Woy was previously included in The Woy Woy Peninsula PAMP in 2004. The focus area boundary for Woy Woy generally follows that included in the 2004 PAMP.

5.4. The Entrance

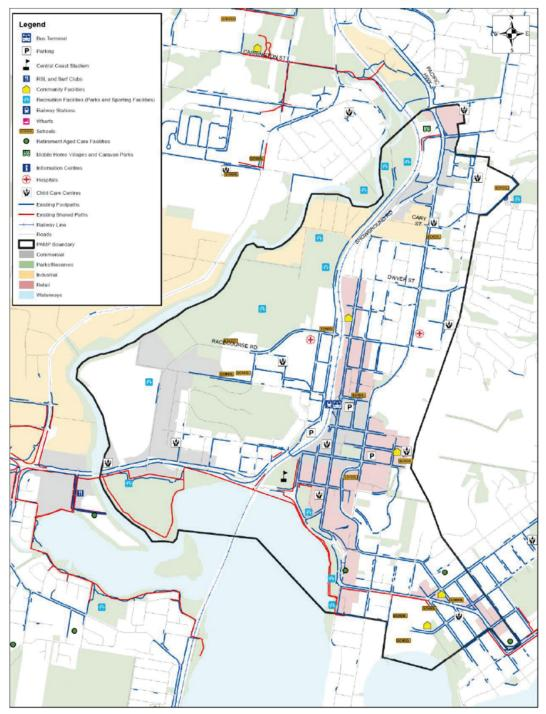
The Entrance is located between two key recreational areas along the beach front and along Tuggerah Lake. The main retail / commercial area is to the north but there is a smaller retail / commercial area to the south in Long Jetty. There is a large strip of visitor accommodation to the north of The Entrance. The focus area boundary includes The Entrance and Long Jetty.

5.5. Wyong / Tuggerah

Prior to the amalgamation, Wyong was the main centre for the former Wyong Council. In terms of key attractors, the Wyong / Tuggerah area contains large areas of retail and commercial development along with recreational destinations located near both Wyong and Tuggerah Stations. There are also numerous educational facilities and a long strip of industrial land use next to the Pacific Highway. The focus area boundary includes the areas surrounding the Wyong and Tuggerah Stations and a long strip between the two.

5.6. Key pedestrian attractors and generators

The key attractors and generators for each focus area are shown in Figure 24 to Figure 27.



Central Coast Pedestrian Access and Mobility Plan

Figure 24: Gosford attractors and generators



Figure 25: Woy Woy attractors and generators

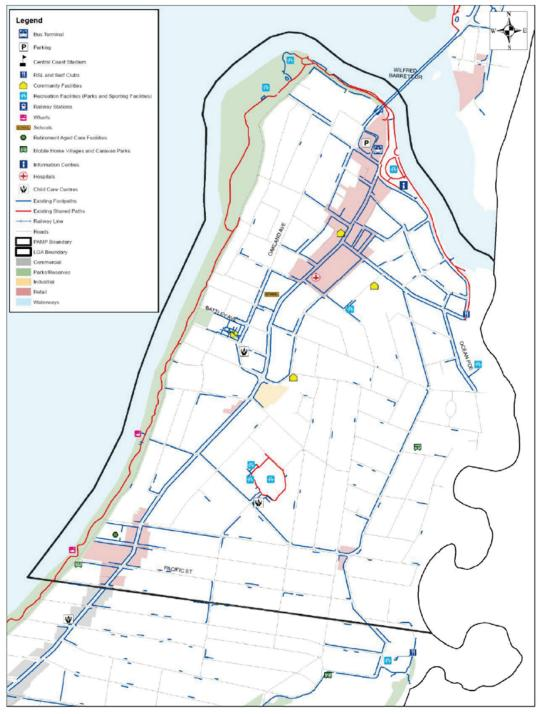


Figure 26: The Entrance attractors and generators

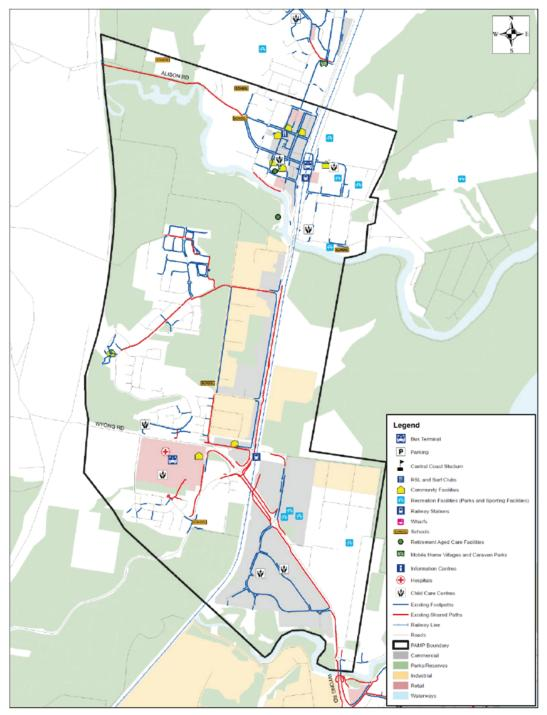


Figure 27: Wyong / Tuggerah attractors and generators

6. Research and review

6.1. Overview

The purpose of this research and review chapter is to align this PAMP with other related plans, as required in the RMS PAMP guideline. The other related plans include State Government plans, Regional plans, including the CCC Bike Plan, other PAMPs, local planning documents and other relevant plans.

Throughout the community and stakeholder engagement process, the DIAP was discussed. This plan has also been specifically included in this review.

6.2. State Government plans

6.2.1. NSW Government's Long-Term Strategic Master Plan (2014)

The NSW Government's Long-Term Strategic Master Plan sets a framework for transport policy and project investment decisions for the next 20 years. The plan recognises population growth within the region, the increasing ageing population, and a trend toward population concentrated urban areas. The plan also recognises the need for additional public and active transport options to complement the high demand on private vehicle use in the region. Key objectives of the NSW Long-Term Strategic Master Plan include:

- improved liveability and reduced social disadvantage
- economic growth and increased productivity
- improved regional development and accessibility
- improved sustainability
- improved safety and security
- improved transport integration process

The Master Plan highlights that 'walking is an important transport mode in our efforts to promote liveability around urban and regional precincts and will be better integrated into the public transport network'. Specific actions outlined in the Master Plan, relevant to the Central Coast PAMP are provided below in Table 4.

Table 4: Relevant Actions within the NSW Long-Term Strategic Master Plan

Theme within Masterplan	Action
Prioritised pedestrian access and amenity around public transport interchanges	Improved safety and lighting and prioritisation of pedestrian desire lines. Better wayfinding through standardised signage and pedestrian infrastructure at public transport interchanges. Enhanced online walking customer information and promotion tools.
A CBD Pedestrian Improvement Program, including improved pedestrian links and pedestrian infrastructure	Commencement of planning for a Pedestrian Hazard Removal Program in the city centre. Ongoing identification of areas for improved pedestrian connections.

CENTRAL COAST

Plan

Theme within Masterplan	Action
Identification of opportunities to improve pedestrian priority at signalised intersections on major urban centre desire lines	Exploration of the use of traffic signal technology and operating protocols to improve pedestrian priority at signalised intersections on major urban desire lines. Evaluation of a pilot scheme for the use of pedestrian countdown timers to improve the safety and convenience of crossings.
Improved pedestrian connections in major urban centres offering safe and convenient travel within and around centres	Identification and mapping of key catchments around major urban centres, in which the information will be used to improve pedestrian access in these catchments. Exploration of Australian Government funding opportunities for walking infrastructure and walkability design guidelines for new developments.
Expansion of the Walking Investment Program, including the construction of pedestrian bridges to connect walking paths safely across busy roads, with a focus on pedestrian access to centres with arterial through-traffic	Development of a NSW walking strategy to improve pedestrian access. The strategy will include investments in better walking information and a review of support for local government investment and walking networks.

6.3. Regional and local plans and strategies

6.3.1. Regional plans

6.3.1.1. Central Coast Regional Transport Plan 2013

The Central Coast Regional Transport Plan sets the direction for the Central Coast for the next 20 years. The plan was prepared with the intent of complementing key directions established in the NSW Long-Term Strategic Master Plan, which include providing better transport services, ensuring effective regulation, and improving transport infrastructure.

This plan outlines key themes and actions that aim to address the main transport related challenges for the Central Coast.

The main themes outlined in the Central Coast Regional Transport Plan include:

- supporting travel to and from the Central Coast region
- supporting travel within the Central Coast region
- supporting travel in major centres and towns in the Central Coast region

Each key theme has several actions. Those actions most relevant to the PAMP relate to pedestrian activity in major centres and towns in the Central Coast region. These actions, as described in the Central Coast Regional Transport Plan, include:

- Roll out the Walking Communities Program by:
 - aiming to deliver state infrastructure investments and contribute to local government initiatives to increase the amount of people that choose to walk as their mode of travel
 - providing dedicated funding to assist local councils to improve walking infrastructure within two-kilometre (km) catchments of city centres and transport interchanges.
- Improve Information about walking and cycling routes and facilities by:
 - promoting the benefits of active transport, improving customer information, and developing guidelines and resources for local government
 - improving online resources (e.g. trip planning) to promote active transport
 - sponsoring events and community programs which promote active transport.
- Improve opportunities for walking and cycling in the, former, City of Gosford by:
 - supporting the implementation of better facilities for walking
 - providing opportunities for, the former, Gosford City Council to seek new active transport links through funding mechanisms.
- Improve opportunities for walking and cycling in, the former, Wyong Shire by:
 - supporting the implementation of better facilities for walking
 - providing opportunities for, the former, Wyong Shire Council to seek new active transport links through funding mechanisms.

6.3.1.2. Central Coast Regional Plan 2036 (2016)

The Central Coast Regional Plan aims to guide the NSW Government's land use planning priorities and decisions over the next 20 years within the CCC LGA. As the overarching framework for the region, priority actions are listed and include detailed land use plans and infrastructure funding decisions.

Transport is a key aspect identified throughout the plan. This includes planning for increased road, public transport, pedestrian and bicycle connections along the Southern Growth Corridor.

6.3.1.3. Central Coast Bike Plan



The aims of the Central Coast Bike Plan are to provide a safe sustainable network for cyclists of all abilities, to increase the continuity and connectivity of existing facilities, to encourage the use of active transport and to align with the community's desires.

The Bike Plan was assembled in accordance with the NSW Roads and Maritime Services (Roads and Maritime) guidelines – How to Prepare a Bike Plan (2012). This Bike Plan responds to issues raised by the community through a comprehensive engagement process conducted for the PAMP and Bike Plan.

The community feedback captured during the engagement process informed the development of the Bike Plan and identified areas of improvement or new infrastructure. The Bike Plan focussed on connections to and between the highest activity areas because this is where the greatest value for investment is able to be realised, while acknowledging that investment will also be required out of these areas over the next 10 years.

The Bike Plan identified a number of priority corridors through a set of criteria that were developed during the community engagement and were adopted from the Roads and Maritime guidelines. The proposed new infrastructure identified in the Bike Plan included

those on the priority corridors. The Bike Plan also identified other localised projects previously identified by Council or raised through community engagement.

The funding available to implement active transport projects, including bicycle paths, depends on Council budget allocations and Council's success in seeking grants from State and Federal Government programs.

6.3.2. Local plans

6.3.2.1. Gosford LEP (2014) and Wyong LEP (2013)

Both Local Environmental Plans (LEP) are the principal plans for guiding and encouraging responsible development. Each LEP is the higher order strategic local plan, which sets direction for the Development Control Plans (DCP). Neither of the LEPs include any specific requirements or controls for pedestrian infrastructure.

6.3.2.2. Gosford DCP (2013) and Wyong DCP (2013)

These Development Control Plans (DCP) identify Council's expectations and requirements for development based on the Gosford and Wyong LEPs. The Gosford DCP does not specify development controls for pedestrian facilities. The Wyong DCP includes specific controls for development that address usability of pedestrian routes, safe crossing points, safety when near vehicles, and lighting.

When the two DCPs are amalgamated into a single DCP for the Central Coast, it would be prudent to base pedestrian infrastructure requirements on the requirements included in the Wyong DCP. These requirements could be detailed further to reflect the findings of the PAMP.

6.3.2.3. Disability Inclusion Action Plan 2017–2021

The DIAP defines a suite of strategies and actions that Council will implement to ensure people with a disability are included and accounted for within the community. The Action Plan has a four-year time-frame.

DIAP actions (KPI's) are categorised into four sections:

- 'Attitudes and Behaviours'
- 'Liveable Communities'
- 'Employment'
- 'Systems and Processes'

Each section includes objectives, strategy areas and key actions. The category that is relevant to the PAMP is 'Liveable Communities'. This category has the objective to 'continuously

improve accessibility, inclusivity and liveability of the local Central Coast community'. The strategy area, within this category, which is relevant to the PAMP is 'creating and improving accessible pedestrian paths of travel', with key actions including:

- develop appropriate PAMPs in key areas
- deliver accessible bus stops and supporting infrastructure including footpaths




6.3.2.4. Wyong Shire Council On-Road Bicycle and Shared Pathway Strategy (2010)

The strategy demonstrates the previous Council's desire to support healthy living and sustainable transport for all members of the community. The strategy focus is on improving the health, the environment, quality of life and wellbeing of residents and visitors to the Shire through providing connections to key destinations and initiatives which encourage and support walking and cycling activity.

The vision for cycling and walking within the Shire is:

- Wyong will be recognised as a bicycle and pedestrian friendly Shire
- The Shire will be connected by a quality formed bicycle and shared pathway network, which provides for safe, convenient and enjoyable experiences
- The community will recognise the important role cycling and walking can make to improving the quality



of life, through promoting healthy lifestyles, social engagement, reduced traffic congestion and improved environmental sustainability.

The strategic objectives of the Strategy are to:

- Connect the Shire's towns and villages with a high quality and formed on-road bicycle and off-road shared pathways network
- Provide an environment in which people feel confident and safe to walk and cycle
- Provide a culture within the Shire where formed on-road bicycle and shared pathways are included as an equal consideration in the planning and design of all form of development
- Provide access for cyclists and pedestrians to high quality supporting infrastructure, such as end of trip facilities to support cycling and walking becoming a part of everyday life
- Encourage the community's use of the on-road bicycle and shared pathway network

There are five key areas in the Action Plan:

- 1 Planning
- 2 Administrative
- 3 Maintenance
- 4 Design & Engineering
- 5 Education and Partnerships

There are three reports documenting the strategy including a background report, strategy document and action plan. A list of 'Proposed priority shared pathway projects' and 'Proposed priority roads for bicycle lane improvements' are included in the Action Plan. Specific targets (such as mode share targets) were not developed as part of the strategy.

6.4. Previous PAMPS

6.4.1. Woy Woy Peninsula PAMP 2004

The Woy Woy Peninsula PAMP outlines, the former, Gosford City Council's approach to improving the pedestrian network's coherence, directness, safety, comfort, attractiveness and equity of success. The key areas of study within the Woy Woy Peninsula PAMP include Woy Woy, Umina Beach, Ettalong Beach, Blackwall and Booker Bay.

The objectives of the Woy Woy Peninsula PAMP report are to:

- improve pedestrian access and priority, particularly in pedestrian dense areas
- improve pedestrian network connectivity and promote safe and convenient crossing of major roads
- identify and resolve causes of pedestrian crash clusters
- improve pedestrian services for people with disabilities though the provision of pedestrian infrastructure
- provide pedestrian links with transport services to achieve an integrated land use and transport network of facilities that comply with best practice and technical standards
- ensure pedestrian facilities are employed in a consistent and appropriate manner
- link existing road users in a coordinated manner i.e. public transport and bike plans
- ensure pedestrian facilities remain appropriate and relevant to the surrounding land use and pedestrian user groups
- accommodate special event needs of pedestrians
- meet obligations under the Commonwealth Disability Discrimination Act (DDA).

To meet these objectives, the methodology of the study involved data review, surveys, community consultation, PAMP routes development, pedestrian audit of routes, action recommendations development, and consideration of Council policies and funding sources. These objectives and methodology have been considered during the development of this PAMP.

The Woy Woy Peninsula PAMP identified access barriers for pedestrians, particularly those people with reduced mobility. Some barriers included:

- lip, step or no kerb ramps
- lack of foot paving and discontinued footpath
- major cracking and raised paving in the path of travel
- poorly placed trees, bus shelters, signage, and seating impinging on paths of travel
- lack of tactile indicators at major crossings

The recommended works for each specific location within the study area is provided at Woy Woy Peninsula PAMP Appendix. These recommended works have been considered in this PAMP.

Arto Transport Planning
Gosfeet City Council
Woy Woy Persinauta Pedestrian Access and Mobility Plan
Final Report
ARUP

6.4.2. Gosford City Centre PAMP 2009

The Gosford City Centre PAMP report outlines, the former Gosford City Council's approach to providing an improved and interconnected pedestrian network in the city centre.

The report was structured according to the NSW Roads and Traffic Authority's (RTA, now RMS) 'How to Prepare a Pedestrian Access and Mobility Plan – An Easy Three Step Guide'.

The objectives of the Gosford City Centre PAMP are identical to the objectives outlined in the Woy Woy Peninsula PAMP. Relevant challenges identified within the Gosford City Centre PAMP report include:



- the topography of some areas form barriers to pedestrian movements, making suitable east to west routes limited
- Faunce Street suffered from poorly arranged commuter parking and lack of pedestrian footpaths, particularly toward the western end of the street near the Henry Kendall High School
- the Gosford Waterfront pedestrian footpath is an attractor for pedestrians and is identified as needing improvement works

The PAMP identified five key pedestrian routes within the city centre that should be improved, as well as recommendations on how to improve these routes.

These challenges have been considered in developing this PAMP.

7. Pedestrian crash data review

7.1. Overview

Pedestrian crash data for the Central Coast LGA was provided for the period 2011 to 2016. Crash statistics are typically assessed over a five-year period, so the data from 2012 to 2016 was analysed. The assessment focused on identifying any trends and crashes clusters within the four focus areas.

During the five-year period there were 227 pedestrian crashes recorded. When broken down by year, the number of crashes has remained relatively unchanged, as shown in Figure 28.

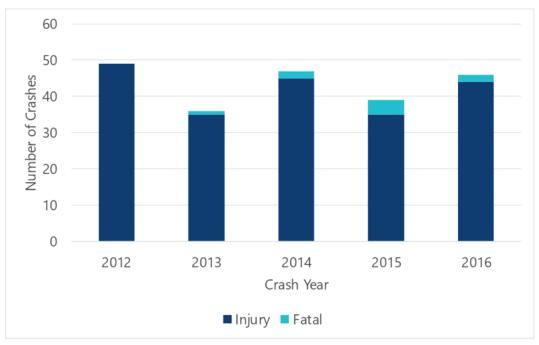
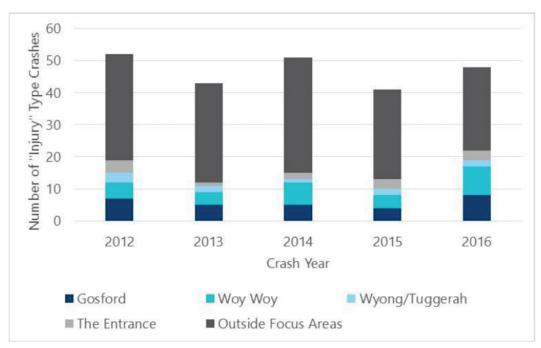


Figure 28: Total number of crashes by severity for the entire LGA

The number of fatal type crashes increased in 2015 but decreased the following year. The number of injury type crashes is significant compared to the number of fatal type crashes. The number of injury type crashes within the focus areas is also significant considering the relatively small size of each focus area, as shown in Figure 29.



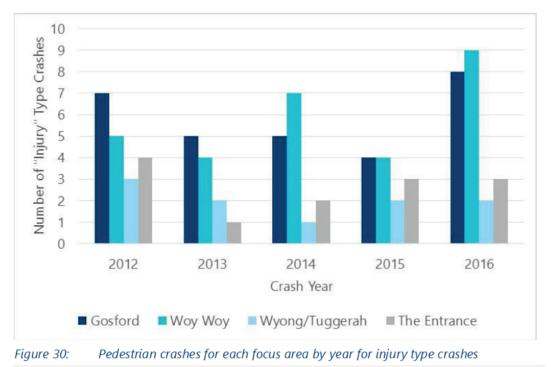
Central Coast Pedestrian Access and Mobility Plan

Figure 29: Total number of injury type crashes for the entire LGA

7.2. Crash summary by focus area

For the four focus areas, the results show that there were 83 pedestrian crashes recorded over the five-year period. Of the 83 pedestrian crashes, two of those were recorded as fatal type crashes with both occurring in the Gosford area in 2015.

The number of injury type crashes is significant compared to the number of fatal type crashes. Figure 23 shows the number of injury type crashes for the four focus areas by year.



^{56 |} Page

The key trends derived from this data are that the majority of injuries occurred in the Gosford and Woy Woy areas along the key commercial corridors where pedestrian activity would be at its greatest. General observations of the pedestrian crash data for each focus area follows:

- Gosford:
 - pedestrian crashes generally occurred along Mann Street and the Central Coast Highway, and a significant number were clustered around the Gosford Train Station
 - $\circ~$ one of the two fatal type crashes occurred in the south of the focus area near a number of schools that are close to the Central Coast Highway
 - the other fatal type crash occurred in the west of the focus area near a number of fast food restaurants close to the Central Coast Highway.
- Woy Woy:
 - $\circ\;$ a significant number of pedestrian crashes were clustered around the Woy Woy Train Station
 - $\circ\;$ a fatal crash occurred close to Woy Woy, but this crash location is outside the PAMP focus area boundary.
- Wyong / Tuggerah: a significant number of pedestrian crashes were clustered around the Wyong Train Station.
- The Entrance: the majority of pedestrian crashes occurred around the main retail / commercial area at the northern end of The Entrance Road.

There are a number of treatments available to address crash clusters in high pedestrian activity areas. The number of crashes close to the main activity centres of each focus area suggests that a treatment that changes the priority from vehicular traffic to pedestrians may be appropriate. This treatment would require further investigation.

The pedestrian crash maps for each focus area are shown in Figure 31 to Figure 34. The pedestrian crash map for the entire LGA has been provided in Appendix E.

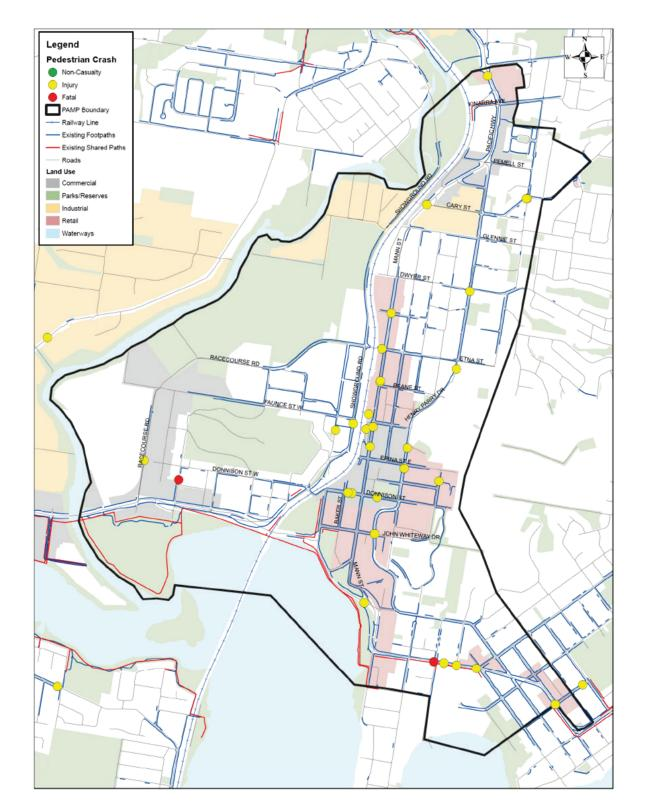


Figure 31: Pedestrian crashes for Gosford focus area

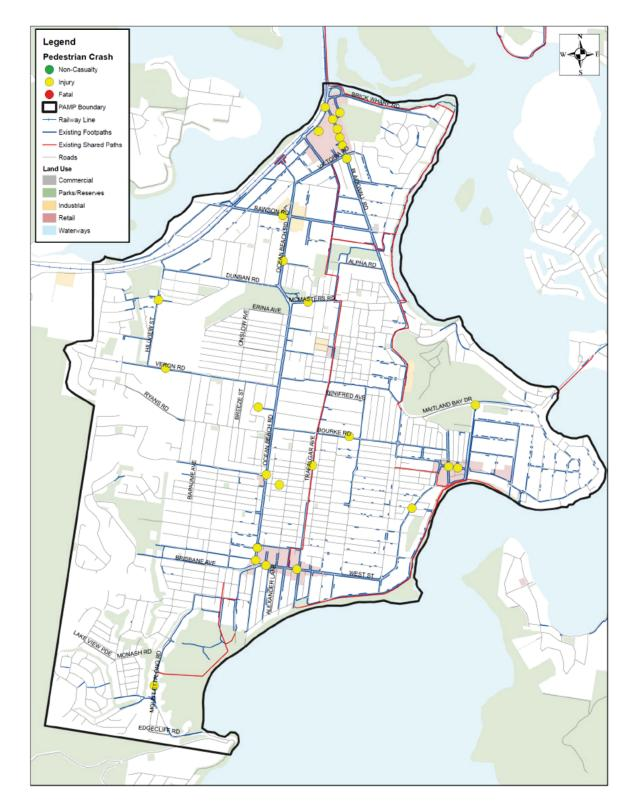


Figure 32: Pedestrian crashes for Woy Woy focus area

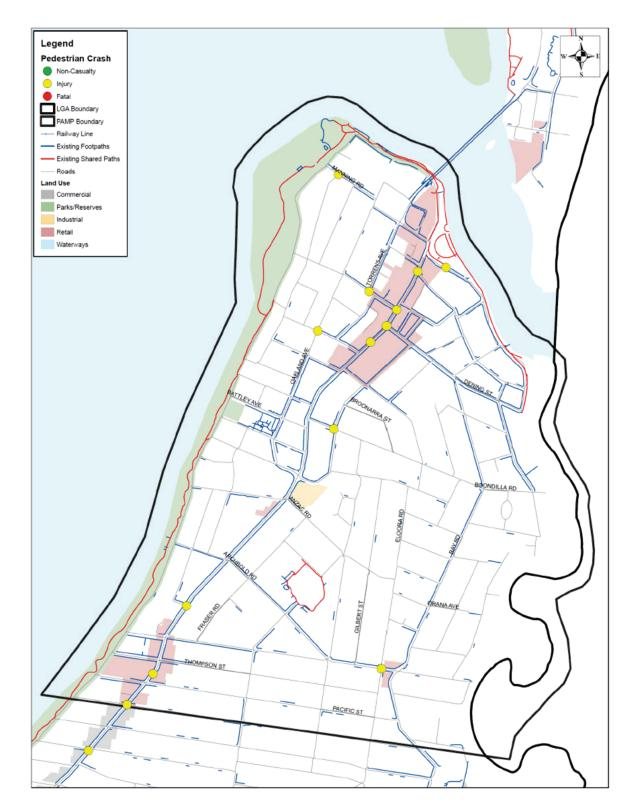


Figure 33: Pedestrian crashes for The Entrance focus area

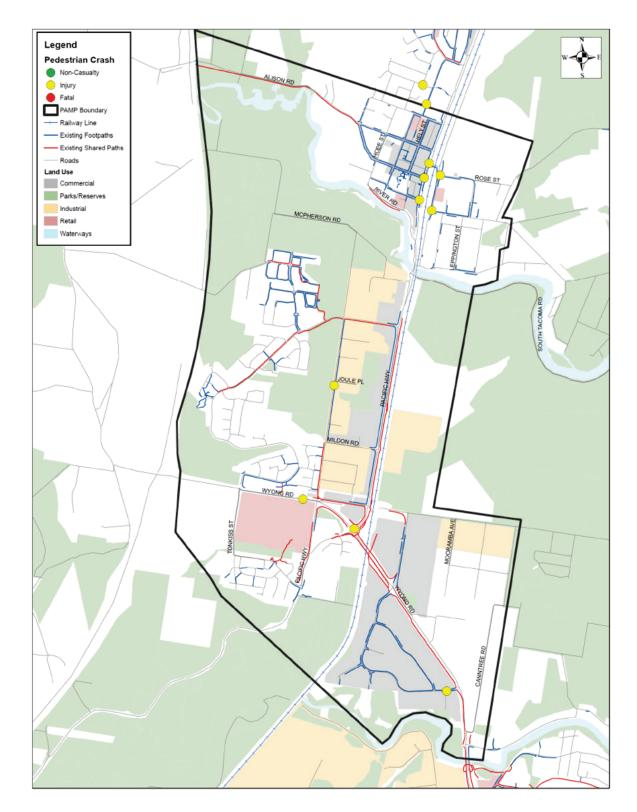


Figure 34: Pedestrian crashes for Wyong / Tuggerah focus area

8. Development of the prioritised pedestrian network

8.1. Overview

The primary purpose of the PAMP is to identify the highest priority pedestrian routes; to then identify what is needed to upgrade or augment infrastructure along these routes, and to prioritise the proposed new infrastructure.

On this basis, PAMP routes and proposed new infrastructure along these defined priority routes have been identified in this chapter. This includes 'new links' and 'link upgrades or improvements' where maintenance is needed.

The CCC has, through its previous investigations, identified a number of potential pedestrian infrastructure improvements across the LGA. Also, through the extensive community and stakeholder engagement process, a wide range of community nominated issues and potential improvements have been identified across the LGA.

The priority of these other pedestrian infrastructure projects identified are considered in the implementation schedules in Chapter 10.

8.2. Pedestrian route hierarchy

The defined PAMP routes provide a network of pedestrian links within the four focus areas. Connecting routes to form networks is important because it encourages their use for many more trip origins and destinations. That is, these connected networks have cumulative benefits for the community. These PAMP routes have also been nominated because they connect the key attractors and generators in each focus area.

The PAMP routes were selected based on the following criteria:

- distance to pedestrian trip attractors and generators
- location of existing pedestrian facilities and connectivity opportunities
- feedback from the community captured during the engagement process i.e. continuous, safe and connected routes
- inclusion in the former Gosford City Centre PAMP, Woy Woy Peninsula PAMP and Wyong Shire Council On-Road Cycleway and Shared Pathway Strategy
- road hierarchy
- location of pedestrian crashes

The PAMP routes were assigned a hierarchy: primary, secondary, or tertiary. A higher order level in the hierarchy was given to routes servicing multiple high trip generators such as town centres and key pedestrian links to train stations, bus stops, schools, and aged care facilities.

A higher priority level was also assigned to links that improved accessibility for mobilityimpaired users or were located closer to mobility-impaired user generators, such as medical facilities. One of the key actions of the DIAP is to improve accessibility to public transport, so this attribute was also considered for allocation of a higher priority.

The criteria for prioritising the PAMP routes is summarised in Table 5 p.63.

Criteria	Major Town Centre	Minor Town Centre	Local Residential Area
Primary link to pedestrian attractors / generators (including public transport and mobility-impaired user services)	Primary	Secondary	Tertiary
Secondary link to pedestrian attractors / generators (including public transport and mobility-impaired user services)	Secondary	Tertiary	Tertiary
Location of pedestrian crashes	Primary	Primary to Secondary	Tertiary
Connections between existing footpaths or towns / villages	Secondary	Secondary to Tertiary	Tertiary
Aligned with concerns from community feedback	Primary	Primary to Secondary	Tertiary
Relation to road hierarchy	Secondary	Tertiary	Tertiary

Table 5: Route Prioritisation System Criteria

Routes or route-segments adjacent to purely residential areas were identified as having a tertiary hierarchy given the low pedestrian trip density in these areas.

The network of PAMP priority routes for each of the four focus areas was developed in close consultation with the CCC. These routes are shown in Figure 35 to Figure 38.

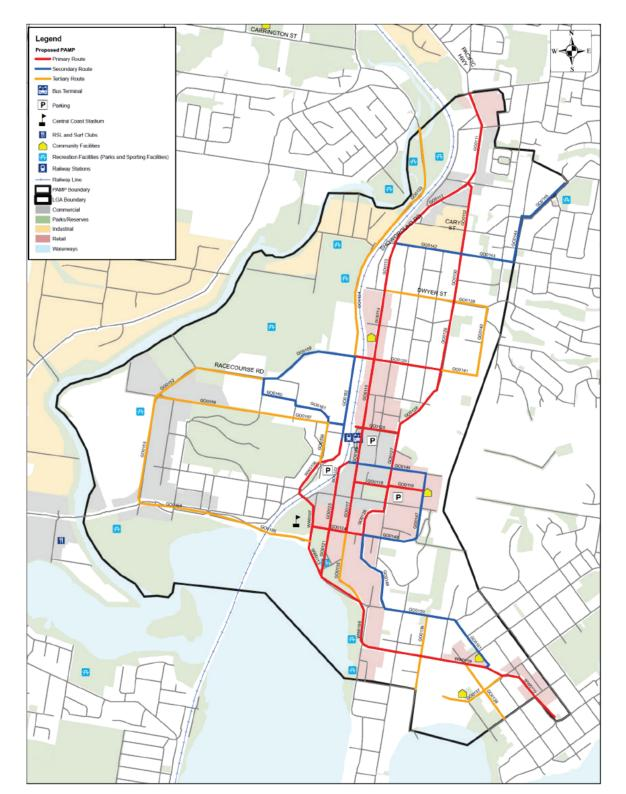


Figure 35: Gosford priority PAMP routes



Figure 36:

Woy Woy priority PAMP routes

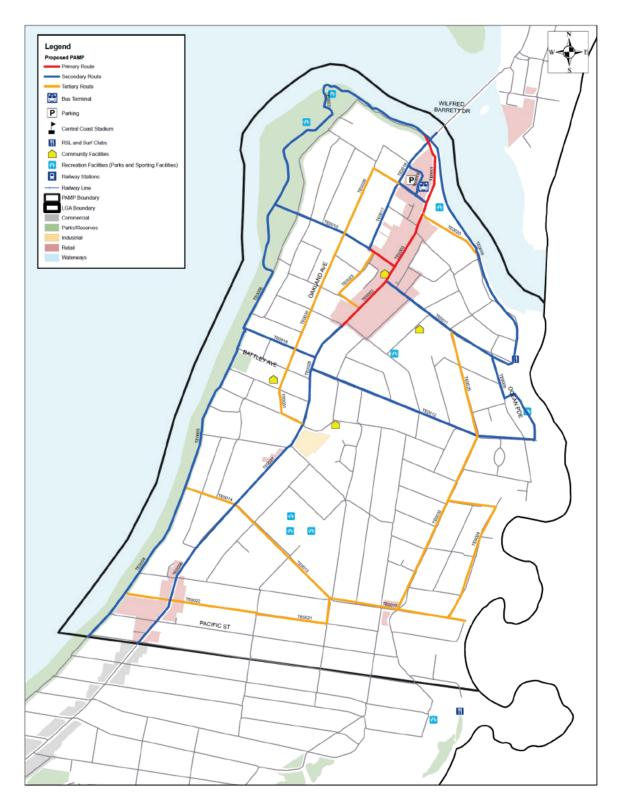


Figure 37: The Entrance priority PAMP routes

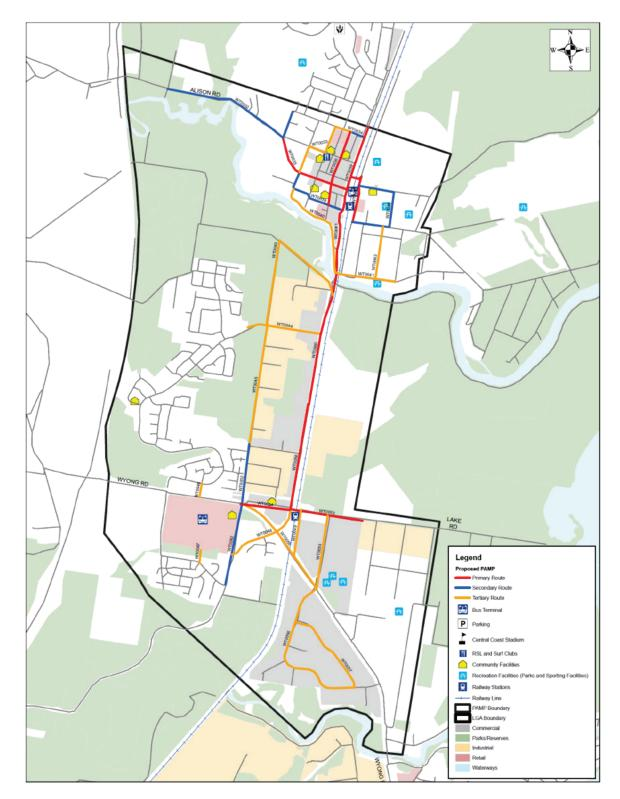


Figure 38: Wyong / Tuggerah priority PAMP routes

8.3. Route segment prioritisation criteria

To assist with the process of prioritising any new or missing links that need to be constructed, and to determine where upgrades need to occur first, each of the PAMP routes was split into smaller sections for scoring purposes. These route segments were created based on:

- PAMP route hierarchy: a single segment can only be one hierarchy i.e. wholly contained within a primary, secondary or tertiary route
- Length of segment: to evenly split the length along the PAMP route, or to split the route at logical locations.

These PAMP route segments were created with the objective of developing an equitable basis for scoring to help establish an even distribution of scoring. A map of the segments and the corresponding segment IDs are provided in Appendix C.

To prioritise each PAMP route segment, a set of criteria and a scoring scheme was developed. The scoring scheme was based on the outline provided within the RMS Guide, and then customised to include additional criteria identified during the community and stakeholder engagement process. The four key criteria identified through this process were:

- separation from road traffic
- safety
- accessibility
- continuity of routes

Separation from road traffic is considered a design criterion, so it is discussed in the design standards section of the PAMP. Safety is a standard criterion in the RMS Guide and was retained for this PAMP.

Accessibility and continuity of routes are not standard criteria. However, these criteria were added because they were specifically identified through the community engagement process. The route segment prioritisation scheme used for this PAMP is shown in Table 6 p.69.

8.4. Criteria details

The attractors and generators included in the criteria are:

- parking stations or parking areas
- RSL and Surf Life Saving Clubs
- community facilities
- recreational facilities
- major public transport nodes e.g. train stations
- jetties
- schools
- aged care facilities
- mobile home villages and caravan parks
- information centres
- hospitals
- child care centres.

Category	Criteria	Performance conditions	Score
Land use	Number of attractors /	more than 5 locations	10
	generators within 200m	3–5 locations	8
		1–2 locations	5
		0 locations	0
	Land use type	retail and commercial	10
		educational facilities	9
		recreational facilities	8
		residential and other	5
Traffic impact	Road hierarchy	state or regional road	5
		local road	3
Safety	Identified pedestrian crashes (five-year average) within 100m	more than 3 reported crashes	10
		3 reported crashes	8
		2 reported crashes	6
		1 reported crash	5
Continuity of	Addition to existing	filling in gaps	10
routes	facilities	extension of existing path	8
Accessibility and	DDA and DAPS Act	achievable	10
inclusion ¹	compliance	not achievable	0
Path type		shared path	5
		pathway	3
Cost and constructability		low	5
		medium	3
		high	1
Total			

Table 6: Criteria and scoring of each PAMP route segment

¹ This is essentially a pass/fail test. If there is little to no possibility that the segment can be made DDA compliant, then it is scored a zero.

The 'Number of attractors / generators within 200m' criterion under the 'Land Use' category was modified from the example provided in the RMS Guide, which shows these as separate criteria i.e. the 'Number of attractors / generators' and the 'Proximity to attractors / generators'). Due to the size and density of the focus areas for this PAMP, a much better spread of scores was achieved by combining the two criteria.

The following criteria from the RMS Guide were not included in this PAMP:

- the 'Future development with attractors / generators' criteria under 'Land Use' category
- the 'Identified hazardous area' criteria under 'Safety' category
- the 'Demonstrated path' criteria under 'Facility Benefits' category

8.5. Scoring system

Scoring of the PAMP route segments is provided in Appendix D. This scoring of the PAMP route segments details how each segment addresses the criteria, and, therefore, how each segment addresses the PAMP objectives. Key explanations for the criteria scoring are:

- Continuity of routes:
 - A score of 10 means that the PAMP route segment is filling in a gap in the network and addressing accessibility for all users and continuity of the network.
 - A score of 8 means that the PAMP route segment is an extension of an existing path, but does not connect to another pathway. Though an extension to a pathway is increasing accessibility, as more users are able to access the pathway, it is not increasing continuity, as a closed loop is not being created.
- Accessibility and inclusion:
 - A score of 10 means that the PAMP route segment was not observed to have any major obstacles that would prevent it from being constructed to a compliant standard. Major obstacles were, for example, steep grades that were not able to be rectified and existing structures that restrict movements.
 - Any PAMP route segment that received a score of 0 had one, or both, of these issues.

The scoring of the PAMP route segments is applied to the **proposed new infrastructure** (i.e. new paths) to prioritise the works.

8.6. Pedestrian route audits

Existing facility audits were undertaken to:

- identify gaps and missing links in the existing network (i.e. for 'new link' projects)
- identify issues, accessibility deficiencies or maintenance needs on existing pedestrian facilities on the PAMP routes

Existing facility audits were undertaken on all high and medium priority PAMP routes to identify issues and potential remedial works. Auditing of issues, or deficiencies, were based on criteria outlined in the Austroads Guide to Road Design Part 6A: Pedestrian and Cyclist Paths.

The audit considered footpaths, kerb ramps, crossings, bus stops and other pedestrian facilities. However, the audit was limited to 'high level' issues that would fundamentally impact on use of the paths or an issue with the path that would prevent or inhibit access to the paths. Minor aesthetic issues such as pavement cracks were not included in the audit.

A checklist was developed, based on the relevant standards, for each issue:

- Missing links:
 - path continuity,
 - public transport
 - schools
 - shops
 - other.
- Maintenance issues:
 - vegetation growing over path

- crossing condition adequate for users
- path conditions that would inhibit accessibility
- other.
- Obstructions to paths:
 - bollards, signs or posts
 - pinch points (narrow path, walls, etc.)
 - other.
- Crossing points:
 - signalised
 - zebra
 - refuge
 - raised
 - none.
- Other issues:
 - cars parked across paths
 - bins on path.

The identified audit issues also considered the comments received during the community and stakeholder engagement, both in general terms and on a location-specific basis on the key routes. Some examples of issues found during the audits are shown in Table 7 below and p.72.

Table 7:Example Audit Issues

Description	Picture
Missing links: A clear pedestrian desire line is observed in the grass between the low brick fence and road. In the background is a School Zone traffic sign meaning that the pedestrians are walking to and from the nearby school.	
Maintenance issues: Vegetation growing over path obstructing path users. The garden bed is constructed behind the property boundary. However, the vegetation within the property has not been cleared recently.	
Obstructions: An approximately three metre (m) wide pathway has been maintained along the Central Coast Highway. However, in some places, during the construction other assets in the vicinity may be overlooked and thus further consideration should be given to issues such as relocation of power poles, street signs, traffic pedestals and kerb	

Description	Picture
ramps, or additional width in these locations.	
Obstructions: The design and construction of the stairs does not allow access for pedestrians of all abilities.	
Crossing points: At this location there were north-south crossings, but no east-west crossings. There are large residential catchments to the east and west of this school so there is likely to be a demand for additional crossings.	
Other issues: This sign was placed on the pathway close to a car parked on the pathway in a steep area.	Contraction of the second seco

During the existing facility audits, it was noted that the Tactile Ground Surface Indicators (TGSI) at kerb ramps or crossing points, where included, were a similar colour to the pavement. This is likely to cause issues for vision impaired pedestrians. Further investigation is needed to assess the colour of TGSIs on the standard CCC pavement colours.

In summary, the number of issues identified during the audits of PAMP routes including missing 'links' and the need for new 'links' were:

- Gosford 217 issues
- Woy Woy 17 issues
- The Entrance 34 issues
- Wyong / Tuggerah 20 issues

The process of identifying missing or new links, and identifying upgrade works on existing facilities has enabled construction works schedules to be defined for the priority PAMP routes, and for these works to be prioritised, as discussed in Chapter 10.

It is important to note that CCC has a separate program for regular pathway maintenance. The works identified in Chapter 10 are for works that would typically fall outside of what would be classed as maintenance works.

9. Design standards

9.1. Overview and reference standards

The design standards to be applied for this PAMP include adopting the principles of Universal Design, which aim to provide all-inclusive access that eliminates the need for adaptation and specialised design for mobility-impaired community members. The National Road Safety Strategy Safe System Approach will also be adopted and where opportunity presents use innovative techniques to achieve the desired outcomes following the principles of safety, accessibility and connectivity.

The design standards adopted for PAMPs typically include a combination of Australian Standards, Austroads Guides, and local RMS technical directions and model drawings. Some of the reference documents used include:

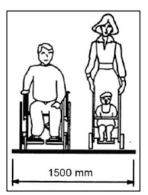
- Footpaths and Kerb Ramps:
 - Australian Standard AS 1428.4.1 2009: design for Access and Mobility
 - o Austroads Guide to Road Design Part 3, Geometric Design
 - Austroads Guide to Road Design Part 6A, Pedestrian and Cycle Paths
 - NSW Bicycle Guidelines (RTA 2005).
- Crossings:
 - o RMS model drawings MD R173.B01.A1
 - Austroads Guide to Road Design Part 4, Intersections and Crossings
 - o Australian Standards AS 1428.1 2009: Design for Access and Mobility
 - Australian Standards AS 1742.10: Pedestrian Control and Protection
 - RMS Technical Direction TDT 2002/12b (Stopping and Parking Restrictions at Intersections and Crossings)
 - o RMS Technical Direction TDT 2001/01a (Pedestrian Refuges)
 - Australian Standards AS 1158.4.
- Bus Stops:
 - o Disability Standards for Accessible Public Transport 2002.

Design standards continually evolve, and it is common to construct new facilities to the updated standards while upgrading existing facilities to these new standards, where it is reasonable to do so. Going forward, design standards should be consistent across the Central Coast LGA. Reference to standards specific to the Central Coast LGA are included in the Civil Works Specification.

9.2. Pathway widths

Historically, CCC standard pathways were 1.2 m wide, but this has recently been updated to 1.5 m. According to the AGRD Part 6A, 1.5 m is sufficient width for a wheelchair and pram to pass simultaneously. This is considered a reasonable standard width and addresses a number of the principles of Universal Design.

The recommended minimum pathway widths for each of the PAMP routes, based on the width requirements of the AGRD Part 6A, is:



73 | Page

- primary PAMP route 2.4 m wide (minimum)
- secondary PAMP route 1.5 m wide (minimum)
- tertiary PAMP route 1.5 m wide (absolute minimum of 1.0 m wide in constrained areas)

In areas of high wheelchair use, a pathway of 1.8 m wide should be considered to allow two wheelchairs to pass simultaneously.

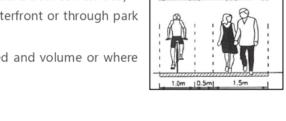
9.3. Shared path widths

The CCC standard drawing for a shared path shows a width of between 2.5 m to 3.0 m wide, consistent with the RMS Standard and Australian Standard AS1742. This width addresses a number of the principles of Universal Design. The recommended shared path widths for the PAMP, as adopted in the NSW Bicycle Guidelines and AGRD Part 6A, are:

- local path 2.5 m wide (e.g. connections to building frontages)
- regional path 3.0 m wide (e.g. connections between centres)
- recreational path 3.5 m wide (e.g. waterfront or through park and recreational areas)

In general, path widths increase with speed and volume or where there are recorded safety issues.

9.4. Kerb ramps



Kerb ramps are used, where required, to provide a smooth transition between path level and road level. In general, the kerb ramp standard drawing applied by CCC is consistent with those of RMS and the Australian Standards.

9.5. Road crossings

Where pathways intersect with roads, crossings are typically required. The type of crossing is dependent on a range of factors including:

- traffic, pedestrian and cyclist volumes
- road speed
- road width and cross section
- sight distances
- road hierarchy
- RMS warrants

These factors also help determine right of way at the crossing. Priority for pedestrians should be considered on each of the primary routes identified within this report. There are a range of treatments and crossing types to achieve this outcome including:

- pedestrian only streets e.g. William Street, Gosford
- shared zone e.g. Alison Road, Wyong
- raised threshold / wombat crossing e.g. The Entrance Road, The Entrance
- zebra crossings e.g. Blackwall Road and Oval Avenue, Woy Woy

Each of these crossing, or treatment types, are typically used near local and neighbourhood centres, which are characterised by high pedestrian activity and low vehicle speeds. These crossings should also be accessible to user groups with specific needs e.g. school children, the elderly, mobility impaired persons, carers and persons with prams.

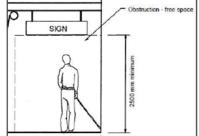
9.6. Gradients

The CCC standard drawings for gradients of pathways and shared paths notes that all paths shall be constructed in accordance with the requirements of Austroads and RMS supplements. In general, this means achieving DDA and DAPS Act compliance.

9.7. Vertical clearance

The CCC standard drawings for pathways and shared paths include a minimum vertical clearance for vegetation of 2.5 m, and a requirement to be constructed according to Austroads and RMS supplements.

The AGRD Part 6A and RMS supplement do not include requirements for situations where the vertical clearance requirement cannot be achieved. Where this requirement cannot be met, adequate measures should be included to alert users of the obstructions. For example, existing pathways through sub-standard height tunnels could have advance warning signage and reflective hazard tape.



9.8. Road cross-section standard drawings

One of the criteria raised during the community and stakeholder engagement was separation from road traffic. CCC road cross-section standard drawings show pathways separated from road traffic by a kerb and gutter. This is consistent with other local Councils and is considered appropriate. Where possible, the separation distance between the traffic lane and path should be maximised.

9.9. Example implementation issues

There were a number of occasions during field audits where the incorrect use of treatments was identified, with an example shown in Figure 39.



Figure 39: Incorrect shared path end treatment near driveway crossover

It is understood that this 'terminal' treatment was installed for numerous reasons, but mainly to highlight the nearby intersection and to restrict unauthorised motorbike access to pathways. However, this example does not physically prevent motorbike access. It is also worth noting that the AGRD Part 6A states that 'it is generally impractical to restrict motorcycles and to do so may result in a hazard for cyclists'. Central Coast Council will only install such terminal treatments when all other considered options have been exhausted or would be insufficient to address matters. Figure 40 shows an example of a typical terminal treatment that although does not adversely obstruct legitimate users, presents such a hazard.



Source: Austroads Guide to Road Design Part 6A: Pedestrian and Cyclist Paths Figure 40: Pathway terminal treatments

76 | P a g e

As a general rule, pathway terminal treatments should not be implemented unless absolutely required. For example, a pathway that intersects with a road and has pedestrian/cyclist and vehicle crashes could warrant a terminal treatment. It is important to note that the purpose of terminal treatments is to highlight the end of pathway.

9.10. Construction Costs

The average cost per metre for the construction of pathways (1.5m wide) and shared paths (2.5m wide) have been developed based on actual construction costs.

The costs used to develop the priority works plan are as follows. It is important to note that the costs should be considered a *minimum* cost:

- pathway 1.5m wide \$250 per metre
- pathway 2.4m wide \$400 per metre
- local shared path 2.5m wide \$450 per metre
- regional shared path 3.0m wide \$540 per metre
- recreational shared path 3.5m wide \$630 per metre

For the proposed new infrastructure, the costs for pathways have been applied based on the hierarchy of the route. Primary routes have been costed as 2.4m wide paths and secondary and tertiary routes have been costed as 1.5m wide pathways. These costs represent a minimum cost, and construction costs would increase for any routes that are identified as shared paths.

The cost of construction for all pathway links will be refined during project development. The final cost of construction could be significantly more subject to topography, existing infrastructure, environmental constraints and the final alignment of each pathway link. Pathway costs are known to range up to \$3,000 per metre as a result of these impacts.

The costs of rectifying issues identified during existing facility audits, such as maintenance works, were developed in consultation with CCC considering other similar projects. The following costs were applied:

- vegetation clearing \$500 per location
- crossing condition (i.e. line marking) \$1,000 per issue location
- path condition (i.e. pavement grinding or patching) \$400 per location
- relocating bollards, posts or signs \$1,000 per location
- relocating power poles and telegraph poles \$20,000 per location
- narrow paths (i.e. modifying retaining wall) \$20,000 per location
- kerb ramp (i.e. re-build) \$2,000 per location
- TGSI (i.e. re-install) \$200 per location

The cost included in the PAMP for these issues is the cost to rectify specific issues, rather than ongoing maintenance costs. This PAMP recognises the CCC has a separate team and separate funding for regular maintenance of pathways. As this PAMP was prepared alongside the Bike Plan, it only considers rectifying issues for pathways and not the shared paths. Rectifying issues for shared paths and cycleways are included in the Bike Plan.

10. Implementation and funding

Central Coast Council acknowledges that sustainability must be considered when developing the active transport network and that a minimal impact approach is key to protecting the environment.

The implementation of the Action Plan will follow and be in accordance with globally recognised sustainability practices and principles. Council will ensure that all appropriate materials, resources and practices are not just cost effective but also environmentally friendly.

In return this approach will actively contribute towards place making, creating important healthy, vibrant and happy neighbourhoods and centres for everyone to enjoy.

10.1. Overview

In developing this PAMP there have been multiple sources of input identifying existing issues and needs, as well as potential projects to address these issues and needs. Some of the identified issues and needs are located outside the PAMP priority areas i.e. Gosford, Woy Woy, Wyong / Tuggerah and The Entrance. Other issues and needs, while located in these defined areas, are not located along the defined 'priority routes' which have been determined using the structured process defined in the RMS guide.

In addition to the defined PAMP process, and to capture the extensive community and stakeholder input received, a series of prioritised works schedules have been created. These works schedules are described below in Table 8.

Schedule	Works Type Definition	Prioritisation Method	Project Source(s)
1	New pathways on PAMP priority routes	As described in Chapter 8	Community-identified and route audits
2	Facility upgrades on PAMP priority routes	As described in Chapter 8	Community identified and route audits
3	Council identified projects	Construction cost divided by number of community responses received	Council-provided GIS file plus community input provided for locations other than PAMP priority routes
4	Other community identified projects	To be determined, but annual funding allocation proposed	Community identified projects located outside PAMP priority routes.

Table 8:Descriptions of the work schedules

10.2. Works prioritised for Schedule 1

Schedule 1 involves proposed new infrastructure on the PAMP priority routes. The full list of projects has been prioritised in Appendix A. The preliminary scoring resulted in a number of segments achieving the same final score. To further differentiate the scoring of these segments, the following process was applied, in order:

- rank based on segment hierarchy e.g. primary, secondary or tertiary
- rank based on cost i.e. lowest to highest cost

Schedule 1 projects for Gosford, Woy Woy, Wyong / Tuggerah and The Entrance are shown in Figures 41 to 44. It is important to note that Figures 41 to 44 may show paths that were constructed prior to the completion of the PAMP.

10.3. Works prioritised for Schedule 2

Schedule 2 involves upgrades to existing pedestrian facilities along the priority routes defined in the PAMP. These works were first prioritised based on segment score, as described in Chapter 8, and then on the basis of the upgrade cost. The scoring of works prioritised in Schedule 2 is included in Appendix A.

Schedule 2 projects for Gosford, Woy Woy, Wyong / Tuggerah and The Entrance are shown in Figures 41 to 44. It is important to note that Figures 41 to 44 may show upgrades to existing facilities that were completed prior to the completion of the PAMP.

10.4. Works prioritised for Schedule 3

The CCC proposed a number of pathways to fill in critical gaps in the existing pathway network which are located outside of the PAMP priority areas and routes.

These 'Other Council Projects' have been included in a separate works schedule, costed and prioritised. Maps showing the location of the 'Other Council Projects' are included in Appendix B. It is important to note that Appendix B may show 'Other Council Projects' that were completed prior to the completion of the PAMP.

As the 'Other Council Projects' are located outside of the PAMP priority areas and routes, these have not been prioritised as part of the PAMP. The 'Other Council Projects' are listed from least expensive to most expensive project. The ranking of works prioritised in Schedule 3 is included in Appendix A.

10.5. Works prioritised for Schedule 4

During the engagement process 1,305 separate pins were dropped across the LGA by community members using the online interactive map. Many of these community identified projects are located outside the PAMP priority areas and routes.

Given the number of projects that need to be evaluated and prioritised, an annual budget is proposed to be allocated by Council to address these issues by location. The projects to be delivered will be determined annually, in consultation with the community and using the scoring criteria detailed in Section 8.4.

10.6. Funding needs summary

In total, more than \$74.2M has been identified to implement all of the projects and programs identified in the four schedules. The funding available to implement active transport projects, particularly pedestrian paths, depends on Council budget allocations and successful grant applications for State and Federal Government programs.

Considering all potential funding sources, a program budget of \$2M per annum would allow 29% of the complete program to be delivered within 10 years. However, projects delivered from the prioritised program will vary from year-to-year based on the available funding.

In summary, each PAMP priority area has the following funding needs over the next 10 years to implement priority projects from Schedules 1 and 2 along the PAMP priority routes:

- Gosford priority area: \$2,871,000
- Woy Woy priority area: \$2,862,000
- Wyong / Tuggerah priority area: \$1,859,000
- The Entrance priority area: \$2,079,000

In addition to the PAMP priority projects, nearly \$48M in 'missing link' projects have been identified for implementation across the entire LGA. These projects are identified in Schedule 3 with funding forecast from Year 7 onwards.

Given the number of local issues and projects identified by the community, a separate location-based annual path improvement funding program is warranted. This funding program, included as Schedule 4, would be used to respond to the highest priority issues and concerns raised by the community through the engagement process or via ongoing customer enquiries.

The priority of the Schedule 4 projects would be determined in consultation with the community and using the scoring criteria detailed in Section 8.4. An annual budget of \$500,000 or 25% of the total annual budget is recommended for this program.

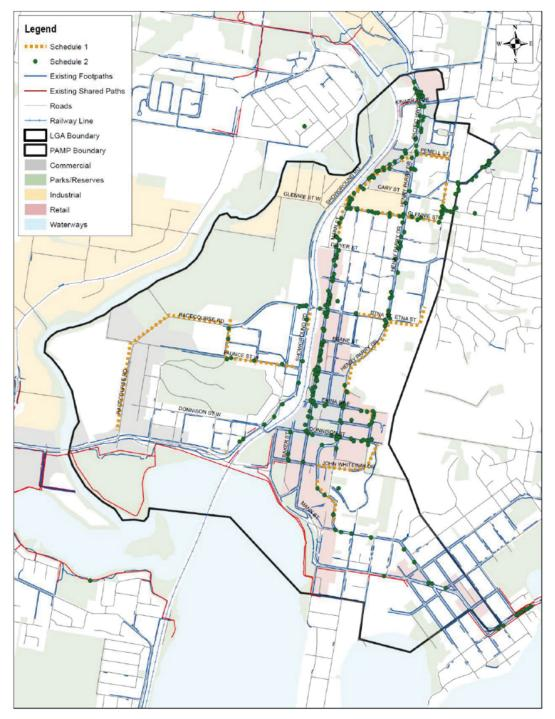


Figure 41: Gosford Works Map (Schedules 1 and 2)

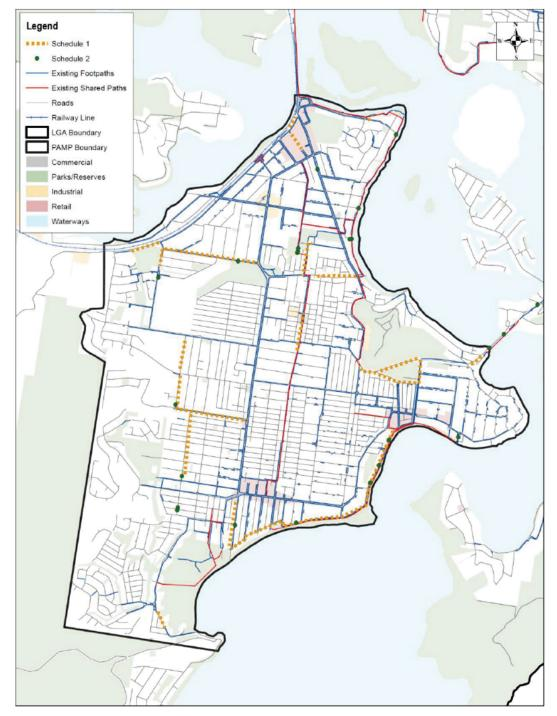


Figure 42: Woy Woy Map (Schedules 1 and 2)

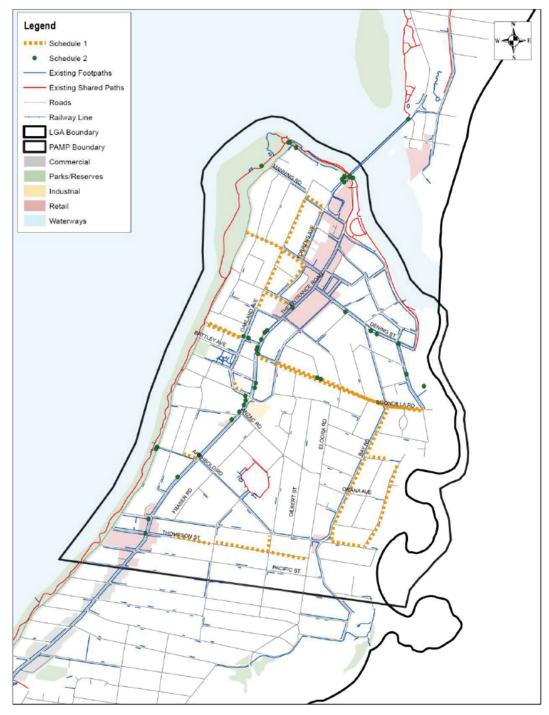


Figure 43: The Entrance (Schedules 1 and 2)

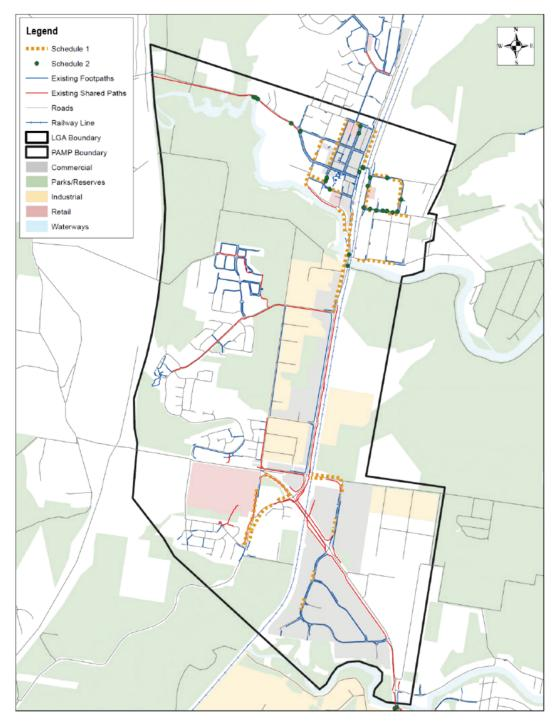


Figure 44: Wyong / Tuggerah (Schedules 1 and 2)

10.7. Potential funding sources

10.7.1. Roads and Maritime Services

RMS will generally fund works on State Roads including crossings and kerb ramps. State Roads are 100% funded by RMS, while works on Regional and Local Roads are Councils responsibility. RMS contributes funding for road crossing facilities and kerb ramps only. Figure 45: Central Coast State & Regional Roads shows the Central Coast State & Regional Roads

Within the study area, the following classifications apply for funding purposes:

 State roads – Pacific Motorway (M1), Pacific Highway (A1), Central Coast Highway (A49) Wyong Road (B74), Sparks Road (B70), Wallarah Road (B70), Main Road (B70), Terrigal Drive (MR505), Avoca Drive (MR504)

All other roads are considered local roads and are under the jurisdiction of CCC. Further details of RMS funding can be found in the 'Council Projects Funded by the RTA, Memorandum of Understanding' June 2009.

10.7.2. Transport for NSW

Works associated with train stations, particularly installing disabled access, is the responsibility of Sydney Trains. The CCC may consider seeking joint funding for works, such as upgrading pedestrian accessibility and linkages to the local road network across the railway line.

10.7.3. Section 7.11 and 7.12 contributions

The Environmental Planning and Assessment Act 1979 contains provisions which allow a consent authority to impose a contribution requiring the dedication of land free of cost or the payment of a monetary contribution, or both, for the provision of public amenities or public services.

Council may seek contributions for new pedestrian facilities in the area to cater for increased demand by new developments provided a contributions plan is in place.

10.7.4. Other funding sources

Other potential funding sources include:

- Council rates
- planning agreements
- works associated with specific services, such as broken or sunken Telstra pits, are usually carried out by the respective service providers
- RMS (formerly RTA) Active Transport and Cycleway grants
- other NSW Government grants, such as NSW Planning dollar-for-dollar grants to councils for the NSW Coastline Cycleway
- Commonwealth Government grants, such as 'Roads to Recovery' funds and Australian Greenhouse Office grants.

A number of these funding sources, such as State government grants have guidelines and specific requirements to meet to be eligible for funding.



Figure 45: Central Coast State & Regional Roads

86 | P a g e

10.8. Works schedules summary

The PAMP is intended to be implemented over a 10-year horizon, which is the usual the life of a PAMP. Work schedules have been created for each works type and divided into:

- Short term: Years 1 to 3
- Medium term: Years 4 to 6
- Long term: Years 7 to 10.

A summary of the funding required by Schedule by time period is provided below.

Schedule	Work Type		ears I-3		ears 4-6		ears -10) Year DTAL	Ye	ar 10+
S.		#	\$	#	\$	#	\$	#	\$	#	\$
1	New pathways on priority routes	46	4.5M	63	4.4M	-	-	109	8.9M	-	-
2	Facility upgrades on priority routes	29	0.3M	259	0.4M	-	-	288	0.7M	-	-
3	Other council identified projects					15	6.1M	15	6.1M	936	53.5 M
4	Other community identified projects	-	1.5M	-	1.5M	-	2.0M	-	5M	-	-
	TOTAL	75	6.3M	322	6.3M	15	8.1M	412	20.7M	936	53.5 M

refers to the number of individual projects

10.9. Monitoring and evaluation

Monitoring and evaluation of the works program is recommended to be managed through a PAMP database. The monitoring program should include:

- a record of all proposed pedestrian works undertaken
- comparison of crash statics before and after implementation
- comparison of pedestrian count information before and after implementation
- an evaluation of what works have attracted the most pedestrians or resulted in the most reduction in crashes
- based on the above (along with land use and road network changes, ongoing community engagement, and council inspections) periodic updating of the PAMP schedules.

11. Conclusions and recommendations

11.1. Conclusions

Feedback captured during the community and stakeholder engagement process for the Bike Plan and PAMP clearly indicated that the Central Coast community values active transport. Through this engagement process, the community has highlighted that accessible, safe and connected pathways are needed in more locations around the LGA.

Most pedestrian crashes were clustered around key activity centres and there was strong community feedback related to the high pedestrian activity areas in Gosford CBD, Woy Woy, and Wyong / Tuggerah. These locations align with the highest pedestrian-generating sources in the LGA based on population, employment clusters, schools and health facilities. The Entrance is also an area where high levels of pedestrian demand are expected.

As a result, Gosford, Woy Woy, Wyong / Tuggerah and The Entrance are the locations where the PAMP priority routes have been defined in accordance with the RMS guidelines. The priority routes have been mapped in Appendix C and scored in accordance with the adopted criteria in Appendix D.

It has also been recognised that the community identified hundreds of issues and improvement ideas during the engagement process. Not all of these ideas and issues were located in the PAMP priority areas, and are instead located throughout the LGA, including clusters of feedback in Tuggerawong, Terrigal, Avoca Beach, Kincumber and Bensville.

Typically, PAMPs focus on providing a schedule of prioritised new pathway links and link upgrades on defined PAMP priority routes. However, the mix of additional project locations and types of projects identified by CCC and the community led to the need to generate four implementation schedules.

These implementation schedules are aligned with available funding mechanisms, and were developed to support the process of prioritising projects and allocating funding. The four schedules are:

- Schedule 1: New pathways on PAMP priority routes
- Schedule 2: Facility upgrades on existing pathways along PAMP priority routes
- Schedule 3: Council identified missing links outside of the PAMP priority routes
- Schedule 4: Other community-identified projects

Schedules 1 to 4 are intended to be rolled-out over a 10-year period (subject to available funding), with Schedules 1 and 2 implemented first followed by Schedule 3. Schedules 1 to 3 have been ranked and costed in Appendix A. Schedules 1 and 3 have been mapped in Appendix B and Schedule 2, facility upgrades on existing pathways, in Appendix F.

For Schedule 4, given the diversity of project locations and types, an annual funding allocation has been proposed. This funding would be used to respond to the highest priority issues and concerns raised by the community through the engagement process or customer enquiries.

11.2. Recommendations

It is recommended that Council implement the Works Schedules identified and described in this PAMP. As part of this process Council will need to source and allocate funding to implement Schedules 1 to 4.

The four schedules outlined in this PAMP have been created with identified and costed projects, which have then been 'banded' into three funding timeframes:

- Short term: Years 1 to 3
- Medium term: Years 4 to 6
- Long-term: Years 7 to 10

Schedule	Work Type		ears I-3		ears 4-6		ars -10) Year OTAL	Ye	ar 10+
Scl		#	\$	#	\$	#	\$	#	\$	#	\$
1	New pathways on priority routes	46	4.5M	63	4.4M	-	-	109	8.9M	-	-
2	Facility upgrades on priority routes	29	0.3M	259	0.4M	-	-	288	0.7M	-	-
3	Other council identified projects					15	6.1M	15	6.1M	936	53.5 M
4	Other community identified projects	-	1.5M	-	1.5M	-	2.0M	-	5M	-	-
	TOTAL	75	6.3M	322	6.3M	15	8.1M	412	20.7M	936	53.5 M

A summary of the implementation plan for the works schedules is outlined below.

refers to number of individual projects

A full list of pathway projects is included in Appendix A for Schedules 1 and 3, along with separate maps for Schedule 2 in Appendix F.

To implement Schedule 4, it is recommended that Council establish internal processes and resources to continue to engage with local communities, to refine the issues and projects identified through the engagement process delivered as part of this PAMP.

In addition to implementing Schedules 1 to 4, and monitoring and reporting on the performance of the PAMP, it is recommended that CCC:

- develop a program of future sub-area local PAMPs or pedestrian studies for areas including Erina, Bateau Bay, Terrigal, Toukley, Lake Haven, Lake Munmorah, Avoca Beach and Kincumber.
- undertake targeted community engagement for the lake edge pathways to find a compromise between the needs of adjacent residents and the needs of the broader community

Appendix A: Works schedules, rankings and costs for proposed new infrastructure

90 | Page

Schedule 1:	: Works	Schedule and Costs	for Proposed Net	w Infrastructure -	PAMP							TOTAL:	\$8,967,3	349
Works Priority	I ID	Road Name	Suburb Name	PAMP Area	To	From	Description of Works	Priority	Length	Total Length Cost	No. of Kerb Ramps	Kerb Ramp Cost	Total Cost	Year
1	34	Etna Street Georgiana Terrance/ John	NORTH GOSFORD	Gosford	Gertrude Street	Henry Parry Drive	2.4m wide path	Primary Route	178	\$71,266	1	\$2,000	\$73,266	1-3
2	11	Whiteway Drive	GOSFORD	Gosford	Henry Parry Drive	Donnison Street	1.5m wide path	Secondary Route	537	\$134,153	10	\$20,000	\$154,153	1-3
3	12	Henry Parry Dr	GOSFORD	Gosford	Georgiana Terrace	Joseph Lloyd Close	1.5m wide path	Secondary Route	371	\$92,761	0	\$0	\$92,761	1-3
4	10	Erina St E/ Albany St N	GOSFORD	Gosford	Henry Parry Drive	Henry Wheeler Place	1.5m wide path	Secondary Route	161	\$40,214	2	\$4,000	\$44,214	1-3
5	24	Pemell St	WYOMING	Gosford	Jarrett Street	Pacific Hwy	2.4m wide path	Primary Route	223	\$89,384	1	\$2,000	\$91,384	1-3
6	33	Pemell St	WYOMING	Gosford	Jarrett Street	Pacific Hwy	2.4m wide path	Primary Route	118	\$47,374	1	\$2,000	\$49,374	1-3
7	13	Henry Parry Dr/ Terama Place	GOSFORD	Gosford	/ Terama Place	Corner Of Henry Parry Drive / Terama Place	2.4m wide path	Primary Route	90	\$35,971	2	\$4,000	\$39,971	1-3
8	17	Rose St/ Ithome Street	WYONG	Wyong	Levitt Street	Warner Ave	1.5m wide path	Secondary Route	317	\$79,294	1	\$2,000	\$81,294	1-3
9	98	Warner Ave	WYONG	Wyong	Leppington Street	Marathon Street	1.5m wide path	Secondary Route	148	\$37,081	1	\$2,000	\$39,081	1-3
10	25	Rose Street	WYONG	Wyong	Howarth Street	Levitt Street	1.5m wide path	Secondary Route	133	\$33,302	0	\$0	\$33,302	1-3
11	99	Warner Ave	WYONG	Wyong	Leppington Street	Byron Street	1.5m wide path	Secondary Route	44	\$10,977	1	\$2,000	\$12,977	1-3
12	101	Warner Ave	WYONG	Wyong	Byron Street	Howarth Street	1.5m wide path	Secondary Route	41	\$10,242	1	\$2,000	\$12,242	1-3
13	100	Warner Ave	WYONG	Wyong	Levitts Street	Byron Street	1.5m wide path	Secondary Route	31	\$7,733	1	\$2,000	\$9,733	1-3
14	16	Pacific Hwy	TUGGERAH	Wyong	Railway Sq	Johnson Road	2.4m wide path	Primary Route	880	\$352,118	4	\$8,000	\$360,118	1-3
15	102	Church Street	WYONG	Wyong	Rankens Ct	Margaret Street	1.5m wide path	Secondary Route	128	\$32,040	2	\$4,000	\$36,040	1-3
16	46	Hargrave Street	WYONG	Wyong	Hope Street	Margaret Street	1.5m wide path	Secondary Route	123	\$30,630	2	\$4,000	\$34,630	1-3
17	96	Hope Street	WYONG	Wyong	Alsion Road	Jennings Road	1.5m wide path	Secondary Route	45	\$11,324	1	\$2,000	\$13,324	1-3
18 19	3	Showground Road Fairview Ave	GOSFORD THE ENTRANCE	Gosford The Entrance	Racecourse Road	Beane Street West Copnor Avenue	1.5m wide path 1.5m wide path	Secondary Route Secondary Route	141 380	\$35,150 \$95,026	1 7	\$2,000 \$14,000	\$37,150 \$109,026	1-3
20	31	Pacific Hwy	WYOMING	Gosford	Tuggerah Parde				179	\$95,026	1	\$14,000 \$2,000	\$73,595	1-3
20	30	Pacific Hwy Pacific Hwy	WYOMING	Gosford	Glennie Street Henry Parry Drive	Cary Street	2.4m wide path 2.4m wide path	Primary Route Primary Route	87	\$71,595	0	\$2,000	\$34,626	1-3
21	30	Pacific Hwy Pacific Hwy	WYOMING	Gosford		Laycock Street Cary Street	2.4m wide path		79	\$34,626	0	\$4,000	\$35,570	1-3
22	1	Boondilla Road	BLUE BAY	The Entrance	Akora Road Gosford Avenue	Ocean Parade	2.4m wide path 1.5m wide path	Primary Route Secondary Route	902	\$225,603	4	\$4,000	\$243,603	1-3
	· · ·	Boondilla Road	BLUE BAY						902	\$219,579	10	\$10,000	\$239,579	
24	36		THE ENTRANCE	The Entrance	Gosford Avenue	Ocean Parade	1.5m wide path	Secondary Route	215	\$219,579 \$53,649		\$20,000	\$239,579 \$57,649	1-3
25	2	View St		The Entrance	Tuggerah Parade	Oakland Avenue	1.5m wide path	Secondary Route			2			
26	35	View St	THE ENTRANCE	The Entrance	Tuggerah Parade	Oakland Avenue	1.5m wide path	Secondary Route	212	\$53,063	4	\$8,000	\$61,063	1-3
27	77	Boondilla Road	THE ENTRANCE	The Entrance	The Entrance Road	Gosford Ave	1.5m wide path	Secondary Route	79	\$19,746		\$4,000	\$23,746	1-3
28	20	Brick Wharf Road	WOY WOY	Way Way	Sonter Ave	North Burge Road	1.5m wide path	Secondary Route	63	\$15,671	0	\$0	\$15,671	1-3
29	76	Boondilla Road	THE ENTRANCE	The Entrance	Gosford Avenue	The Entrance Road	1.5m wide path	Secondary Route	18	\$4,450	6	\$12,000	\$16,450	1-3
30	4	Pacific Hwy	WYOMING	Gosford	Laycock Street	Glennie Street	1.5m wide path	Secondary Route	448	\$111,952	3	\$6,000	\$117,952	1-3
31	9	Batley St N/ Faunce Street West	WEST GOSFORD	Gosford	Racecourse Road	Showground Road	1.5m wide path	Secondary Route	803	\$200,719	10	\$20,000	\$220,719	1-3
32	22	Lone Pine Ave/ Carpenter Street	UMINA BEACH	Woy Woy	Ocean Beach Road	Ryans Road	1.5m wide path	Secondary Route	1145	\$286,250	6	\$12,000	\$298,250	1-3
33	48	Pacific Hwy	WYONG	Wyong	North Road	Robleys Lane	2.4m wide path	Primary Route	334	\$133,556	2	\$4,000	\$137,556	1-3
34	26	Howarth St	WYONG	Wyong	Warner Ave	Rose Street	2.4m wide path	Primary Route	221	\$88,269	0	\$0	\$88,269	1-3
35	43	Henry Parry Dr/ Etna Street	GOSFORD	Gosford	Jarretts Street	Terama Place	2.4m wide path	Primary Route	784	\$313,474	2	\$4,000	\$317,474	1-3
36	27	The Esplanade	ETTALONG BEACH	Woy Woy	Beach Street	Kourung Street	1.5m wide path	Secondary Route	688	\$172,072	3	\$6,000	\$178,072	1-3
37	63	Ocean Beach Road	UMINA BEACH	Woy Woy	West Street/ Sydney Ave Roundabout	The Esplanade	1.5m wide path	Secondary Route	497	\$124,321	4	\$8,000	\$132,321	1-3
38	108	Pacific Hwy	TUGGERAH	Wyong	Gavenlock Road	Tonkiss St	1.5m wide path	Secondary Route	274	\$68,388	2	\$4,000	\$72,388	1-3
39	107	Gavenlock Road	TUGGERAH	Wyong	Wyong Road	Pacific Hwy	1.5m wide path	Secondary Route	156	\$39,073	0	\$0	\$39,073	1-3
40	85	Oakland Ave	THE ENTRANCE	The Entrance	Armidale St	Ashton Ave	1.5m wide path	Tertiary Route	141	\$35,249	2	\$4,000	\$39,249	1-3
41	109	Pacific Hwy	TUGGERAH	Wyong	Gavenlock Road	Tonkiss St	1.5m wide path	Secondary Route	103	\$25,843	0	\$0	\$25,843	1-3
42	84	Oakland Ave	THE ENTRANCE	The Entrance	Fairview Ave	Armidale Street	1.5m wide path	Tertiary Route	96	\$24,084	1	\$2,000	\$26,084	1-3
43	86	Oakland Ave	THE ENTRANCE	The Entrance	Ashton Ave	Campbell Ave	1.5m wide path	Tertiary Route	96	\$24,049	2	\$4,000	\$28,049	1-3
44	110	Gavenlock Road	TUGGERAH	Wyong	Wyong Road	Pacific Hwy	1.5m wide path	Secondary Route	58	\$14,544	0	\$0	\$14,544	1-3
45	28	The Esplanade	UMINA BEACH	Way Way	Norman Street	Kourung Street	1.5m wide path	Secondary Route	1157	\$289,318	9	\$18,000	\$307,318	1-3
46	5	Glennie Street/Jarrett Street	NORTH GOSFORD	Gosford	Pacific Hwy	Cary Street	2.4m wide path	Primary Route	836	\$334,255	26	\$52,000	\$386,255	1-3
47	19	Welcome Street	WOY WOY	Woy Woy	Mcmasters Road	Alpha Road	1.5m wide path	Secondary Route	388	\$97,049	2	\$4,000	\$101,049	4-6
48	6	Pacific Hwy	NORTH GOSFORD	Gosford	Glennie Street	Dwyer Street The Entrance Road/Central	2.4m wide path	Primary Route	235	\$94,131	4	\$8,000	\$102,131	4-6
49	80	Oakland Ave	THE ENTRANCE	The Entrance	Norberta Street	Coast Hwy	1.5m wide path	Tertiary Route	79	\$19,812	3	\$6,000	\$25,812	4-6
50	44	Racecourse Road	WEST GOSFORD	Gosford	Pacific Hwy/ Central Coast Hwy	Batley Street N	1.5m wide path	Tertiary Route	1358	\$339,380	6	\$12,000	\$351,380	4-6
51	14	Maitland Bay Drive/Memorial Ave/Fassifern Street/ Picnic Parade	ETTALONG BEACH	Way Way	Memorial Ave	Maitland Bay Drive	1.5m wide path	Secondary Route	865	\$216,304	7	\$14,000	\$230,304	4-6
52	61	Maitland Bay Dr	BLACKWALL	Woy Woy	Lurline Street	Picnic Parade	1.5m wide path	Secondary Route	452	\$112,953	0	\$0	\$112,953	4-6
53	59	Carpenter St	UMINA BEACH	Woy Woy	Veron Road	Ryans Road	1.5m wide path	Secondary Route	347	\$86,792	4	\$8,000	\$94,792	4-6
54	103	Panonia Rd	WYONG	Wyong	Howarth Street	Marathon Street	1.5m wide path	Tertiary Route	344	\$86,095	0	\$0	\$86,095	4-6
55	62	Maitland Bay Dr	BLACKWALL	Woy Woy	Booker Bay Road	Ocean Grove Road	1.5m wide path	Secondary Route	174	\$43,532	0	\$0	\$43,532	4-6
56	15	Trafalgar Ave	WOY WOY	Woy Woy	Alma Ave	Winifred Ave	1.5m wide path	Secondary Route	430	\$107,442	12	\$24,000	\$131,442	4-6
57	104	Wyong Road	TUGGERAH	Wyong	Gavenlocak Road	Pacific Hwy	1.5m wide path	Tertiary Route	303	\$75,626	2	\$4,000	\$79,626	4-6
58	57	George Street	WOY WOY	Way Way	Brisbane Water Drive	Victoria Road	2.4m wide path	Primary Route	185	\$74,131	1	\$2,000	\$76,131	4-6
59	39	Thompson St	LONG JETTY	The Entrance	Watkins Street	The Entrance Road/ Central Coast Hwy	1.5m wide path	Tertiary Route	212	\$52,950	4	\$8,000	\$60,950	4-6

PAMP Works Schedules

Schedule 1	: Works	Schedule and Costs	for Proposed Net	w Infrastructure -	PAMP							TOTAL:	\$8,967,3	349
Works Priority	ID	Road Name	Suburb Name	PAMP Area	To	From	Description of Works	Priority	Length	Total Length Cost	No. of Kerb Ramps	Kerb Ramp Cost	Total Cost	Year
60	106	Pacific Hwy	TUGGERAH	Wyong	Tambelin Street	Gavenlock Road	1.5m wide path	Tertiary Route	300	\$75,025	0	\$0	\$75,025	4-6
61	105	Pacific Hwy	TUGGERAH	Wyong	Wyong Road	Tambelin Street	1.5m wide path	Tertiary Route	134	\$33,460	0	\$0	\$33,460	4-6
62	56	Brisbane Water Drive	WOY WOY	Woy Woy	George Street	Blackwall Road	2.4m wide path	Primary Route	162	\$64,950	2	\$4,000	\$68,950	4-6
63	29	The Esplanade	UMINA BEACH	Woy Woy	Ocean Beach Road	Norman Street	1.5m wide path	Secondary Route	630	\$157.523	2	\$4,000	\$161.523	4-6
64	41	Jarrett St	WYOMING	Gosford	Cary Street	Maidens Brush Road	1.5m wide path	Secondary Route	126	\$31,432	4	\$8,000	\$39,432	4-6
						Lake Tuggerah/Start Of The								
65	0	Wilfred Barrett Dr	THE ENTRANCE	The Entrance	Bent Street	Entrance Bridge	1.5m wide path	Secondary Route	64	\$15,912	2	\$4,000	\$19,912	4-6
66	45	River Road	WYONG	Wyong	Rankens Crt	Pacific Hwy	1.5m wide path	Tertiary Route	250	\$62,411	0	\$0	\$62,411	4-6
67	97	River Rd/Hope Street	WYONG	Wyong	Jennings Road	Margaret Street	1.5m wide path	Tertiary Route	133	\$33,361	1	\$2,000	\$35,361	4-6
68	114	Reliance Dr	TUGGERAH	Wyong	Colony Close	Teamster Close	1.5m wide path	Tertiary Route	104	\$26,124	0	\$0	\$26,124	4-6
69	113	Reliance Dr	TUGGERAH	Wyong	Pioneer Ave	Wyong Road	1.5m wide path	Tertiary Route	93	\$23.320	0	\$0	\$23.320	4-6
70	8	Riou Street	GOSFORD	Gosford	From Bus Stop	Existing Footpath	1.5m wide path	Tertiary Route	9	\$2,367	0	\$0	\$2,367	4-6
		Memorial Ave/Maitland Bay Dr												
71	21	Rounabout	BLACKWALL	Woy Woy	Maitland Bay Drive	Memorial Ave	1.5m wide path	Tertiary Route	55	\$13,869	2	\$4,000	\$17,869	4-6
72	60	Bapaume Ave	UMINA BEACH	Way Way	Lone Pine Ave	Nowack Ave	1.5m wide path	Secondary Route	665	\$166.317	42	\$84,000	\$250.317	4-6
73	52	Bryant Dr	TUGGERAH	Wyong	Pacific Hwy	Lake Road	2.4m wide path	Primary Route	380	\$151,839	1	\$2,000	\$153.839	4-6
74	51	Bryant Dr	TUGGERAH	Wyong		Western End Of Bryant Drive	2.4m wide path	Primary Route	115	\$46,065	1	\$2,000	\$48,065	4-6
						The Entrance Road/ Central		Printary Roote						
75	83	Ashton Ave	THE ENTRANCE	The Entrance	OakInad Ave	Coast Hwy	1.5m wide path	Tertiary Route	143	\$35,689	6	\$12,000	\$47,689	4-6
76	87	Torrens Ave	THE ENTRANCE	The Entrance	Victoria Ave	Fairview Ave	1.5m wide path	Secondary Route	126	\$31,533	1	\$2,000	\$33,533	4-6
77	82	Copnor Ave	THE ENTRANCE	The Entrance	Fairview Ave	Armidale Street	1.5m wide path	Tertiary Route	95	\$23,769	6	\$12,000	\$35,769	4-6
78	111	Bryant Drive	TUGGERAH	Wyong	Lake Road	Wyong Road	1.5m wide path	Tertiary Route	72	\$18,096	0	\$0	\$18,096	4-6
79	112	Bryant Drive Bryant Drive	TUGGERAH	Wyong	Lake Road	Wyong Road Wyong Road	1.5m wide path	Tertiary Route	51	\$12,640	0	\$0	\$12,640	4-6
									47		5			
80	81	Copnor Ave	THE ENTRANCE	The Entrance	Armidale St	Ashton Ave	1.5m wide path	Tertiary Route	4/	\$11,853	5	\$10,000	\$21,853	4-6
	88	Torrens Ave	THE ENTRANCE	The Entrance	Victoria Ave	Fairview Ave	1.5m wide path	Secondary Route		\$7,811		\$0	\$7,811	
82	89	Torrens Ave	THE ENTRANCE	The Entrance	Coral Street	Victoria Ave	1.5m wide path	Secondary Route	24	\$6,035	0	\$0	\$6,035	4-6
83	71	Bay Road	BLUE BAY	The Entrance	Narrawa Ave	Orana Ave	1.5m wide path	Tertiary Route	217	\$54,265	16	\$32,000	\$86,265	4-6
84	75	Toowoon Bay Road	BLUE BAY	The Entrance	Bay Road	Werrina Parade	1.5m wide path	Tertiary Route	185	\$46,166	4	\$8,000	\$54,166	4-6
85	70	Bay Road	BLUE BAY	The Entrance	Ocean Parade	Narrawa Ave	1.5m wide path	Tertiary Route	148	\$37,014	4	\$8,000	\$45,014	4-6
86	69	Bay Road	BLUE BAY	The Entrance	Boondilla Road	Ocean Parade	1.5m wide path	Tertiary Route	148	\$36,991	2	\$4,000	\$40,991	4-6
87	73	Bay Road	BLUE BAY	The Entrance	Moorah Ave	Beenbah Ave	1.5m wide path	Tertiary Route	129	\$32,276	14	\$28,000	\$60,276	4-6
88	74	Bay Road	BLUE BAY	The Entrance	Beenbah Ave	Toowoon Bay Road	1.5m wide path	Tertiary Route	100	\$24,921	22	\$44,000	\$68,921	4-6
89	72	Bay Road	BLUE BAY	The Entrance	Orana Ave	Koonah Ave	1.5m wide path	Tertiary Route	32	\$7,955	10	\$20,000	\$27,955	4-6
90	58	Mcmasters Road	WOY WOY	Woy Woy	Squirrel Street	Blackwall Road	1.5m wide path	Secondary Route	453	\$113,179	9	\$18,000	\$131,179	4-6
91	18	Moana St/ Dunban Road/	WOY WOY	Woy Woy	Miami Ave	Ocean Beach Road	1.5m wide path	Secondary Route	1220	\$304.898	13	\$26.000	\$330.898	4-6
		Hilview Street	114/01/0			415 0 1			100	8400.000	-	A40.000	8440 000	
92	47	Margaret Street	WYONG	Wyong	North Road	Alison Road	1.5m wide path	Tertiary Route	428	\$106,926	6	\$12,000	\$118,926	4-6
93	95	Hope Street	WYONG	Wyong	Anzac Ave	Alsion Road	1.5m wide path	Tertiary Route	92	\$22,918	-	\$0	\$22,918	4-6
94	94	Hope Street	WYONG	Wyong	Anzac Ave	Alsion Road	1.5m wide path	Tertiary Route	73	\$18,260	1	\$2,000	\$20,260	4-6
95	93	North Road	WYONG	Wyong	Pauline Land	Hely Street	1.5m wide path	Tertiary Route	58	\$14,474	2	\$4,000	\$18,474	4-6
96	91	Oakland Ave	THE ENTRANCE	The Entrance	Coral Street	Fairview Ave	1.5m wide path	Tertiary Route	175	\$43,630	0	\$0	\$43,630	4-6
97	92	Coral Street	THE ENTRANCE	The Entrance	Oakland Ave	Central Coast Hwy	1.5m wide path	Tertiary Route	108	\$27,121	2	\$4,000	\$31,121	4-6
98	90	Oakland Ave	THE ENTRANCE	The Entrance	Coral Street	Fairview Ave	1.5m wide path	Tertiary Route	107	\$26,632	1	\$2,000	\$28,632	4-6
99	23	Railway Street	WOY WOY	Woy Woy	Hilview Street	Shoalhaven Drive	1.5m wide path	Secondary Route	324	\$80,971	0	\$0	\$80,971	4-6
100	42	Jarrett Street	NORTH GOSFORD	Gosford	Etna Street	Burrabil Ave	1.5m wide path	Tertiary Route	137	\$34,373	0	\$0	\$34,373	4-6
101	79	Archbold Road	LONG JETTY	The Entrance	Gallipoli Street	The Entrance Road	1.5m wide path	Tertiary Route	72	\$18,093	1	\$2,000	\$20,093	4-6
102	64	Mount Ettalong Rd	UMINA BEACH	Woy Woy	Sylvania Road	Edgecliff Road	1.5m wide path	Tertiary Route	189	\$47,168	1	\$2,000	\$49,168	4-6
103	40	Thompson St	LONG JETTY	The Entrance	Eloora Road	Watkins Street	1.5m wide path	Tertiary Route	539	\$134,659	8	\$16,000	\$150,659	4-6
104	78	Nirvana Street	LONG JETTY	The Entrance	Toowoon Bay Road	Thompson Street	1.5m wide path	Tertiary Route	92	\$22,922	12	\$24,000	\$46,922	4-6
105	68	Werrina Pde	BLUE BAY	The Entrance	Beenbah Ave	Toowoon Bay Road	1.5m wide path	Tertiary Route	157	\$39,211	8	\$16,000	\$55,211	4-6
106	67	Werrina Pde	BLUE BAY	The Entrance	Blue Street	Beenbah Ave	1.5m wide path	Tertiary Route	153	\$38,161	10	\$20,000	\$58,161	4-6
107	37	Werrina Pde	BLUE BAY	The Entrance	Blue Street	Narrawa Ave	1.5m wide path	Tertiary Route	118	\$29,516	2	\$4,000	\$33,516	4-6
108	38	Narrawa Ave	BLUE BAY	The Entrance	Bay Road	Currawong Street	1.5m wide path	Tertiary Route	107	\$26,664	2	\$4,000	\$30,664	4-6
109	66	Werrina Parade	BLUE BAY	The Entrance	Blue Street	Beenbah Ave	1.5m wide path	Tertiary Route	62	\$15.381	5	\$10,000	\$25,381	4-6

Schedule 2: Wor	rks Sched	ule and Costs for Rec	tificaiton of Audit	Issues									Total	\$704,900
Works Priority*	ID II	D Road Name	Suburb Name	PAMP Area	Priority	Exisity	g Facility Issue Type		Description of Works	Cost Maintenance	Cost Obstruction	Cost Kerb Ramp	Cost TGSI	Total Cost Year
110	AP_350 35	50 HENRY PARRY DR	GOSFORD	Gosford	Primary Route	Vegetation	Pinch points (narrow path, walls, etc.)			\$500	\$20,000	\$0	\$0	\$20,500 1-3
111	AP_351 35	51 HENRY PARRY DR	GOSFORD	Gosford	Primary Route	Vegetation	Pinch points (narrow path, walls, etc.)			\$500	\$20,000	\$0	\$0	\$20,500 1-3
112	AP_355 35	55 HENRY PARRY DR	NORTH GOSFORD	Gosford	Primary Route	Vegetation	Pinch points (narrow path, walls, etc.)			\$500	\$20,000	\$0	\$0	\$20,500 1-3
113	AP_395_35	6 ETNAST	NORTH GOSFORD	Gosford	Primary Route	Vegetation	Pinch points (narrow path, walls, etc.)			\$500	\$20,000	\$0	\$0	\$20,500 1-3
114	AP_91 9	1 PACIFIC HWY	WYOMING	Gosford	Primary Route	Path condition (Impacting accessibility)	Pinch points (narrow path, walts, etc.)		steep lateral slope, chair and vegetation blocking	\$400	\$20,000	\$0	\$0	\$20,400 1-3
115	AP_2 2	2 MANN ST	GOSFORD	Gosford	Primary Route		Pinch points (narrow path, walls, etc.)		Construction site scatfolding	\$0	\$20,000	\$0	\$0	\$20,000 1-3
116	AP 30 3	0 MANN ST	GOSFORD	Gosford	Primary Route		Pinch points (narrow path, walls, etc.)		Temporary fencing	\$0	\$20.000	\$0	\$0	\$20.000 1-3
117	AP 35 3		GOSFORD	Gosford	Primary Route		Pinch points (narrow path, walls, etc.)	+ +	Narrow	\$0	\$20,000	\$0	\$0	\$20,000 1-3
118	AP_38 3	8 MANN ST	GOSFORD	Gosford	Primary Route		Pinch points (narrow path, walls, etc.)	++	Narrow due to wall and power pole	\$0	\$20,000	\$0	\$0	\$20,000 1-3
119	AP_54 5		GOSFORD	Gosford	Primary Route		Pinch points (narrow path, walls, etc.)	+ +		\$0	\$20,000		\$0	\$20,000 1-3
120	AP.56 5	6 MANN ST	GOSFORD	Gosford	Primary Route		Pinch points (narrow path, walls, etc.) Pinch points (narrow path, walls, etc.)	++	signage and verge	\$0	\$20,000	40	\$0	\$20,000 1-3
	AP 148 14		WYOMING	Gosford			Pinch points (narrow path, waits, etc.) Pinch points (narrow path, waits, etc.)	+ +	signage and verge	\$0	\$20,000	30	\$0	\$20,000 1-3
121					Primary Route			+ +	retaining wall narrows path			30		
122	AP_175 17		WYOMING	Gosford	Primary Route		Pinch points (narrow path, walls, etc.)	++	dealership car, phone booth, pole	\$0	\$20,000	30	\$0	\$20,000 1-3
123	AP_249 24		GOSFORD	Gosford	Primary Route		Pinch points (narrow path, walls, etc.)	++		\$0	\$20,000	\$0	\$0	\$20,000 1-3
124	AP_349 34		GOSFORD	Gosford	Primary Route		Pinch points (narrow path, walls, etc.)			\$0	\$20,000	\$0	\$0	\$20,000 1-3
125	AP_449 44		EAST GOSFORD	Gosford	Primary Route		Pinch points (narrow path, walls, etc.)			\$0	\$20,000	\$0	\$0	\$20,000 1-3
126	AP_338 33		GOSFORD	Gosford	Primary Route	Crossing condition		Refuge	mud build up in kerb ramp	\$1,000	\$0	\$2,000	\$0	\$3,000 1-3
127	AP_303 30	13 HENRY PARRY DR	GOSFORD	Gosford	Primary Route	Path condition (Impacting accessibility)		Signalised	kerb ramps misaligned, too narrow, too steep	\$400	\$0	\$2,000	\$0	\$2,400 1-3
128	AP_3 3	B ERINA ST E	GOSFORD	Gosford	Primary Route			Signalised	Misaligned kerb ramp	\$0	\$0	\$2,000	\$0	\$2,000 1-3
129	AP_4 4	ERINA ST E	GOSFORD	Gosford	Primary Route			Signalised	Misaligned kerb ramps	\$0	\$0	\$2,000	\$0	\$2,000 1-3
130	AP 46 4	6 BEANE ST	GOSFORD	Gosford	Primary Route			None	Kerb ramp far from crossing	\$0	\$0	\$2,000	\$0	\$2,000 1-3
131	AP 48 4	8 BEANE ST	GOSFORD	Gosford	Primary Route			None	kerb ramp steep, has ditch	\$0	\$0	\$2,000	\$0	\$2,000 1-3
132	AP 49 4		GOSFORD	Gosford	Primary Route			None	kerb ramp steep, has ditch	\$0	\$0	\$2,000	\$0	\$2,000 1-3
132	AP_58 5		GOSFORD	Gosford	Primary Route	1		Signalised	no complaint kerb ramp	\$0	\$0	\$2,000	\$0	\$2,000 1-3
133	AP_50 5	9 MANN ST	NORTH GOSFORD	Gosford	Primary Route				kerb ramp dich	00 00	\$0	\$2,000	50	\$2,000 1-3
	AP_59 5 AP_67 6		NORTH GOSFORD	Gosford				Signalised		\$0 \$0			\$0 \$0	\$2,000 1-3
135					Primary Route				steep kerb ramp	80	\$0	\$2,000		
136	AP_68 6		NORTH GOSFORD	Gosford	Primary Route			None	misaligred kerb ramp	\$0	\$0	\$2,000	\$0	\$2,000 1-3
137	AP_69 6		NORTH GOSFORD	Gosford	Primary Route			None	sleep kerb ramp	\$0	\$0	\$2,000	\$0	\$2,000 1-3
138	AP_118 11		WYOMING	Gosford	Primary Route			Misc.	misaligned kerb ramp	\$0	\$0	\$2,000	\$0	\$2,000 1-3
139	AP_121 12		WYOMING	Gosford	Primary Route			Misc.	steep kerb ramps	\$0	\$0	\$2,000	\$0	\$2,000 4-6
140	AP_138 13		WYOMING	Gosford	Primary Route			Misc.	misaligned kerb ramps, too steep	\$0	\$0	\$2,000	\$0	\$2,000 4-6
141	AP_242 24	12 MANN ST	NORTH GOSFORD	Gosford	Primary Route			Misc.	steep kerb ramp	\$0	\$0	\$2,000	\$0	\$2,000 4-6
142	AP 245 24		NORTH GOSFORD	Gosford	Primary Route			Signalised	kerb ramps non compliant, misaligned	\$0	\$0	\$2,000	\$0	\$2,000 4-6
143	AP_247 24		GOSFORD	Gosford	Primary Route			Misc.	kerb ramps non compliant and misaligned	\$0	\$0	\$2,000	\$0	\$2,000 4-6
144	AP_252 25	S2 BURNS CR	GOSFORD	Gosford	Primary Route			Misc.		\$0				\$2,000 4-6
									kerb ramps misaligned		\$0	\$2,000	\$0	
145	AP_256 25		GOSFORD	Gosford	Primary Route			Signalised	kerb ramps misaligned	\$0	\$0	\$2,000	\$0	\$2,000 4-6
146	AP_264 20		GOSFORD	Gosford	Primary Route			Signalised	kerb ramp misaligned	\$0	\$0	\$2,000	\$0	\$2,000 4-6
147	AP_271 27		GOSFORD	Gosford	Primary Route			Signalised	narrow, steep kerb ramps, in ditch	\$0	\$0	\$2,000	\$0	\$2,000 4-6
148	AP_272 21	2 HENRY PARRY DR	GOSFORD	Gosford	Primary Route			Signalised	misaligned kerb ramp, steep, in ditch	\$0	\$0	\$2,000	\$0	\$2,000 4-6
149	AP_279 21	79 DONNISON ST	GOSFORD	Gosford	Primary Route			Signalised	kerb ramps misaligned, too ramow, too steep	\$0	\$0	\$2,000	\$0	\$2,000 4-6
150	AP_290 25	0 WILLIAM ST	GOSFORD	Gosford	Primary Route			Signalised	kerb ramps misaligned, too narrow, to steep	\$0	\$0	\$2,000	\$0	\$2,000 4-6
151	AP 302 30	12 HENRY PARRY DR	GOSFORD	Gosford	Primary Route			Signalised	kerb ramp steep	\$0	\$0	\$2,000	\$0	\$2,000 4-6
152	AP 311 31		GOSEORD	Gosford	Primary Route			Signalised	kerb ramps misaligned, too narrow,	\$0	50	\$2,000	\$0	\$2,000 4-6
153	AP_340 34		GOSFORD	Gosford	Primary Route			Misc.	kerb ramp too steep, narrow and misaligned	\$0	\$0	\$2,000	\$0	\$2,000 4-6
154	AP 342 34		GOSFORD	Gosford	Primary Route			None	no kerb ramps	\$0	\$0	\$2,000	\$0	\$2,000 4-6
159	AP 344 34		GOSFORD	Gosford	Primary Route			None	no kero ramps		\$0	\$2,000		\$2,000 4-6
	AP 381 38		NORTH GOSFORD					Misc		\$0			\$0	
156				Gosford	Primary Route				sharp drop at kerb ramp	\$0	\$0	\$2,000	\$0	\$2,000 4-6
157	AP_448 44		EAST GOSFORD	Gosford	Primary Route			Misc.	drop at kerb ramp	\$0	\$0	\$2,000	\$0	\$2,000 4-6
158	AP_345 34		GOSFORD	Gosford	Primary Route	Vegetation	Bollards, Posts, Signs			\$500	\$1,000	\$0	\$0	\$1,500 4-6
159	AP_275 27		GOSFORD	Gosford	Primary Route	Vegetation	Bollards, Posts, Signs	Signalised	narrow footpath area, lateral slope	\$500	\$1,000	\$0	\$0	\$1,500 4-6
160	AP_7 7		GOSFORD	Gosford	Primary Route	Crossing condition			c/acks	\$1,000	\$0	\$0	\$0	\$1,000 4-6
161	AP_313 31	13 HOWARTH ST	WYONG	Gosford	Primary Route	Crossing condition				\$1,000	\$0	\$0	\$0	\$1,000 4-6
162	AP_63 6		NORTH GOSFORD	Gosford	Primary Route		Bollards, Posts, Signs		sign blocking path	\$0	\$1.000	\$0	\$0	\$1,000 4-6
163	AP 89 8		WYOMING	Gosford	Primary Route		Bollards, Posts, Signs	1 1	unused sign pole	\$0	\$1,000	50	\$0	\$1,000 4-6
164	AP_120 12		WYOMING	Gosford	Primary Route		Bollards, Posts, Signs	+ +	power pole blocks path	\$0	\$1,000	50	\$0	\$1,000 4-6
165	AP 123 12		WYOMING	Gosford	Primary Route	1	Bollards, Posts, Signs	+ +	signal pole in way	\$0	\$1,000	40 S0	\$0	\$1,000 4-6
166	AP_125 12		WYOMING	Gosford	Primary Route			++		\$0	\$1,000		\$0	\$1,000 4-6
167	AP_120 14 AP_136 13	6 PACIFIC HWY	WYOMING	Gosford	Primary Noute Primary Route		Bollards, Posts, Signs Bollards, Posts, Signs	+ +	bus plinth narrows path sign blocks path	\$0 \$0	\$1,000	\$0	\$0	\$1,000 4-6
								+				30		
168	AP_137 13		WYOMING	Gosford	Primary Route		Bollards, Posts, Signs	+	pole blocks sign	\$0	\$1,000	\$0	\$0	\$1,000 4-6
169	AP_140 14	80 PACIFIC HWY	WYOMING	Gosford	Primary Route		Bollards, Posts, Signs		pinth narrows path	\$0	\$1,000	\$0	\$0	\$1,000 4-6
170	AP_143 14		WYOMING	Gosford	Primary Route		Bollards, Posts, Signs		signal pole blocking path	\$0	\$1,000	\$0	\$0	\$1,000 4-6
171	AP_145 14		WYOMING	Gosford	Primary Route		Bollards, Posts, Signs		signal pole narrows path	\$0	\$1,000	\$0	\$0	\$1,000 4-6
172	AP_166 16		WYOMING	Gosford	Primary Route		Bollards, Posts, Signs			\$0	\$1,000	\$0	\$0	\$1,000 4-6
173	AP_226 22		NORTH GOSFORD	Gosford	Primary Route		Bollards, Posts, Signs			\$0	\$1,000	\$0	\$0	\$1,000 4-6
174	AP_237 23		NORTH GOSFORD	Gosford	Primary Route		Bollards, Posts, Signs			\$0	\$1,000	\$0	\$0	\$1,000 4-6
175	AP_238 23		NORTH GOSFORD	Gosford	Primary Route		Bollards, Posts, Signs	1 1		\$0	\$1,000	\$0	\$0	\$1,000 4-6
176	AP_246 24		GOSFORD	Gosford	Primary Route		Bollards, Posts, Signs	+ +		\$0	\$1,000	\$0	\$0	\$1,000 4-6
170	AP_274 27		GOSFORD	Gosford			Bolards, Posts, Signs	+ +	name role and simposts is middle of once write	\$0	\$1,000		\$0	
177					Primary Route		Balanta Basta Since	+ +	power pole and signposts in middle of cross walk	\$0 \$0		40	\$0	
	AP_309 30		GOSFORD	Gosford	Primary Route		Bollards, Posts, Signs	+	steep slope		\$1,000	30		\$1,000 4-6
179	AP_347 34		GOSFORD	Gosford	Primary Route		Bollards, Posts, Signs	- I		\$0	\$1,000	\$0	\$0	\$1,000 4-6
180	AP_348 34		GOSFORD	Gosford	Primary Route		Bollards, Posts, Signs			\$0	\$1,000	\$0	\$0	\$1,000 4-6
181	AP_354 35		NORTH GOSFORD	Gosford	Primary Route		Bollards, Posts, Signs			\$0	\$1,000	\$0	\$0	\$1,000 4-6
182	AP_356 35		NORTH GOSFORD	Gosford	Primary Route		Bollards, Posts, Signs			\$0	\$1,000	\$0	\$0	\$1,000 4-6
183	AP_463 46		GOSFORD	Gosford	Primary Route		Bollards, Posts, Signs			\$0	\$1,000	\$0	\$0	\$1,000 4-6
184	AP 141 14		WYOMING	Gosford	Primary Route	Path condition (Impacting accessibility)		1 1	damaged TGSI	\$400	\$0	\$0	\$200	\$600 4-6
185	AP 33 3		GOSFORD	Gosford	Primary Route	Vegetation		+ +	vegetation growing onto path	\$500	\$0	50	\$0	\$500 4-6
185	AP_34 3		GOSFORD	Gosford	Primary Route			++		\$500	\$0		\$0	\$500 4-6
180	AP_34 3 AP_40 4		GOSFORD	Gosford		Vegetation		++	vegetation growing onto path	\$500	\$0	30		\$500 4-6
187			GOSFORD		Primary Route	Vegetation		++	Anna mulas ante ante			\$0	\$0	
	AP_43 4			Gosford	Primary Route	Vegetation			Grass growing onto path	\$500	\$0	\$0	\$0	\$500 4-6
	AP_44 4		GOSFORD	Gosford	Primary Route	Vegetation			service pit and grass	\$500	\$0	\$0	\$0	\$500 4-6
189				Gosford	Primary Route	Vegetation			overhanging tree	\$500	\$0	\$0	\$0	\$500 4-6
189 190	AP_60 6		NORTH GOSFORD											
189 190 191	AP_60 6 AP_65 6	5 MANN ST	NORTH GOSFORD	Gosford	Primary Route	Vegetation			bushes on path	\$500	\$0	\$0	\$0	\$500 4-6
189 190	AP_60 6	5 MANN ST				Vegetation Vegetation			bushes on path Drainage issue, slippery	\$500 \$500	\$0 \$0	\$0 \$0	\$0	

		dule and Costs for Rec											Total	\$704,9	
Works Priority*	ID I			PAMP Area	Priority	Exisiting	a Facility Issue Type	!	Description of Works	Cost Maintenance	Cost Obstruction	Cost Kerb Ramp	Cost TGSI		
193	AP_80 8		NORTH GOSFORD	Gosford	Primary Route	Vegetation			weeds on footpath	\$500	\$0	\$0	\$0	\$500	4-6
194	AP_88 8	88 PACIFIC HWY	WYOMING	Gosford	Primary Route	Vegetation			vegetation in path	\$500	\$0	\$0	\$0	\$500	4-6
195	AP_135 1	35 PACIFIC HWY	WYOMING	Gosford	Primary Route	Vegetation			vegetation blocking path	\$500	\$0	\$0	\$0	\$500	4-6
196	AP 146 1	46 PACIFIC HWY	WYOMING	Gosford	Primary Route	Vegetation			weeds on path	\$500	\$0	\$0	\$0	\$500	4-6
197	AP 149 1	49 PACIFIC HWY	WYOMING	Gosford	Primary Route	Vegetation				\$500	\$0	\$0	\$0	\$500	4-6
198	AP_154 1		WYOMING	Gosford	Primary Route	Vegetation		++	bushes cause narrowing	\$500	\$0	\$0	\$0	\$500	4-6
199	AP_155 1		WYOMING	Gosford				+ +	costies cause randwing	\$500	\$0	\$0	\$0	\$500	4.6
	AP_100 1 AP_157 1				Primary Route	Vegetation		+ +							
200			WYOMING	Gosford	Primary Route	Vegetation				\$500	\$0	\$0	\$0	\$500	4-8
201	AP_159 1		WYOMING	Gosford	Primary Route	Vegetation				\$500	\$0	\$0	\$0	\$500	4-6
202	AP_160 1	160 PACIFIC HWY	WYOMING	Gosford	Primary Route	Vegetation				\$500	\$0	\$0	\$0	\$500	4-6
203	AP_183 1	83 HENRY PARRY DR	WYOMING	Gosford	Primary Route	Vegetation			long grass	\$500	\$0	\$0	\$0	\$500	4-6
204	AP_243 2	MANN ST	NORTH GOSFORD	Gosford	Primary Route	Vegetation			trip hazard	\$500	\$0	\$0	\$0	\$500	4-6
205	AP_373 3		WYOMING	Gosford	Primary Route	Vegetation				\$500	\$0	\$0	\$0	\$500	4-6
	AP 376 3		WYOMING	Gosford	Primary Route			+ +				40		\$500	4-6
206						Vegetation		+ +		\$500	\$0	\$0	\$0		
207	AP_380 3		NORTH GOSFORD	Gosford	Primary Route	Vegetation				\$500	\$0	\$0	\$0	\$500	4-6
208	AP_384 3		NORTH GOSFORD	Gosford	Primary Route	Vegetation				\$500	\$0	\$0	\$0	\$500	4-6
209	AP_385 3		NORTH GOSFORD	Gosford	Primary Route	Vegetation				\$500	\$0	\$0	\$0	\$500	4-6
210	AP_28 1		GOSFORD	Gosford	Primary Route	Path condition (Impacting accessibility)			Hole in footpath	\$400	\$0	\$0	\$0	\$400	4-6
211	AP 32 3	32 MANN ST	GOSFORD	Gosford	Primary Route	Path condition (Impacting accessibility)			lose debris	\$400	\$0	\$0	\$0	\$400	4-6
212	AP_36 3		GOSFORD	Gosford	Primary Route	Path condition (Impacting accessibility)			Cracks in path	\$400	\$0	\$0	\$0	\$400	4-6
	AP_39 3		GOSFORD	Gosford		Path condition (Impacting accessibility)		+ +		\$400		50		\$400	4-6
213					Primary Route			+ +	sippery due to water, drainage		\$0	30	\$0		
214	AP_41 4		GOSFORD	Gosford	Primary Route	Path condition (Impacting accessibility)		+	Bump, trip hazard	\$400	\$0	30	30	\$400	4-6
215	AP_52 5		GOSFORD	Gosford	Primary Route	Path condition (Impacting accessibility)			steep incline	\$400	\$0	\$0	\$0	\$400	4-6
216	AP_55 5		GOSFORD	Gosford	Primary Route	Path condition (Impacting accessibility)			slippery, drainage	\$400	\$0	\$0	\$0	\$400	4-6
217	AP_61 (61 MANN ST	NORTH GOSFORD	Gosford	Primary Route	Path condition (Impacting accessibility)			Uneven surface	\$400	\$0	\$0	\$0	\$400	4-6
218	AP_62 (62 MANN ST	NORTH GOSFORD	Gosford	Primary Route	Path condition (Impacting accessibility)			uneven surface	\$400	\$0	\$0	\$0	\$400	4-6
219	AP_64 (NORTH GOSFORD	Gosford	Primary Route	Path condition (Impacting accessibility)			uneven surface	\$400	\$0	\$0	\$0	\$400	4-6
220	AP 66 6	66 MANN ST	NORTH GOSFORD	Gosford	Primary Route	Path condition (Impacting accessibility)		+ +	uneven peth	\$400	\$0	\$0	\$0	\$400	4-6
	AP_71 7	71 MANN ST	NORTH GOSFORD	Gosford		Path condition (impacting accessibility)		+					80	\$400	
221					Primary Route	Path condition (Impacting accessibility)		+	Drop next to be path	\$400	\$0	\$0	30		4-6
222	AP_72 7		NORTH GOSFORD	Gosford	Primary Route	Path condition (Impacting accessibility)		+	Bump in path	\$400	\$0	\$0	\$0	\$400	4-6
223	AP_74 7		NORTH GOSFORD	Gosford	Primary Route	Path condition (Impacting accessibility)			steep ramp	\$400	\$0	\$0	\$0	\$400	4-6
224	AP_77 7	77 MANN ST	NORTH GOSFORD	Gosford	Primary Route	Path condition (Impacting accessibility)			bump in path	\$400	\$0	\$0	\$0	\$400	4-6
225	AP_78 7	78 MANN ST	NORTH GOSFORD	Gosford	Primary Route	Path condition (Impacting accessibility)			sloped ground	\$400	\$0	\$0	\$0	\$400	4-6
226	AP_86 8	96 PACIFIC HWY	WYOMING	Gosford	Primary Route	Path condition (Impacting accessibility)			steep path with vegetation	\$400	\$0	\$0	\$0	\$400	4-6
227	AP_101 1		WYOMING	Gosford	Primary Route	Path condition (Impacting accessibility)			gravel path	\$400	\$0	\$0	\$0	\$400	4-6
	AP_103 1		WYOMING	Gosford	Primary Route	Path condition (Impacting accessibility)		+ +	no link, walk on road	\$400	\$0	\$0	80	\$400	4-6
228	AP 129 1		WYOMING					+ +		\$400		30	\$0	\$400	
229				Gosford	Primary Route	Path condition (Impacting accessibility)		+ +	fence missing		\$0	\$0			4-6
230	AP_130 1		WYOMING	Gosford	Primary Route	Path condition (Impacting accessibility)			service pit causes ditch	\$400	\$0	\$0	\$0	\$400	4-6
231	AP_150 1	50 PACIFIC HWY	WYOMING	Gosford	Primary Route	Path condition (Impacting accessibility)			uneven path, ditch	\$400	\$0	\$0	\$0	\$400	4-8
232	AP_162 1	62 PACIFIC HWY	WYOMING	Gosford	Primary Route	Path condition (Impacting accessibility)			gravel, slippery	\$400	\$0	\$0	\$0	\$400	4-6
233	AP 244 2	MANN ST	NORTH GOSFORD	Gosford	Primary Route	Path condition (Impacting accessibility)			uneven ground	\$400	\$0	\$0	\$0	\$400	4-6
234	AP_339 3		GOSFORD	Gosford	Primary Route	Path condition (Impacting accessibility)				\$400	\$0	\$n	\$0	\$400	4-6
235	AP_341 3		GOSFORD	Gosford	Primary Route	Path condition (Impacting accessibility)		+ +	uneven ground, trip hazard	\$400	\$0	\$1	80	\$400	4-6
	AP_360 3	IND HENRY PARRY DR	NORTH GOSEORD	Gosford				+ +				30	40	\$400	
236					Primary Route	Path condition (Impacting accessibility)		+ +	uneven ground	\$400	\$0	\$0	\$0		4-6
237	AP_366 3		NORTH GOSFORD	Gosford	Primary Route	Path condition (Impacting accessibility)			uneven ground, trip hazard	\$400	\$0	\$0	\$0	\$400	4-6
238	AP_371 3		WYOMING	Gosford	Primary Route	Path condition (Impacting accessibility)				\$400	\$0	\$0	\$0	\$400	4-6
239	AP_379 3	179 HENRY PARRY DR	WYOMING	Gosford	Primary Route	Path condition (Impacting accessibility)				\$400	\$0	\$0	\$0	\$400	4-6
240	AP 167 1	67 PACIFIC HWY	WYOMING	Gosford	Primary Route	Path condition (Impacting accessibility)	Misc.		sharp drop	\$400	\$0	\$0	\$0	\$400	4-8
241	AP 450 4		EAST GOSFORD	Gosford	Primary Route	Path condition (Impacting accessibility)		Signalised	very sleep gradient	\$400	\$0	\$n.	\$0	\$400	4-6
242	AP_464 4		GOSFORD	Gosford	Primary Route	Path condition (Impacting accessibility)		Signalised	damaged keep ranp	\$400	\$0	\$0	\$0	\$400	4-6
	AP 5		GOSFORD					agrasses						\$200	
243				Gosford	Primary Route	Misc.			TGSI similar colour to footpath	\$0	\$0	\$0	\$200		4-6
244	AP_13 1		GOSFORD	Gosford	Primary Route	Misc.			TGSI similar colour to footpath	\$0	\$0	\$0	\$200	\$200	4-6
245	AP_14 1		GOSFORD	Gosford	Primary Route	Misc.			TGSI similar colour to footpath	\$0	\$0	\$0	\$200	\$200	4-6
246	AP_17 1		GOSFORD	Gosford	Primary Route	Misc.			No TGSI at base of stairs	\$0	\$0	\$0	\$200	\$200	4-8
247	AP_19 1	19 MANN ST	GOSFORD	Gosford	Primary Route	Misc.			TGSI similar colour to footpath	\$0	\$0	\$0	\$200	\$200	4-6
248	AP_21 2		GOSFORD	Gosford	Primary Route	Misc.		1 1	TGSI similar colour to footpath	\$0	\$0	\$0	\$200	\$200	4-6
249	AP_22 2	22 FAUNCE ST	GOSFORD	Gosford	Primary Route	Misc.			TGSI similar colour to footpath	\$0	\$0	\$0	\$200	\$200	4-6
250	AP 26 2	26 MANN ST	GOSFORD	Gosford	Primary Route	Misc.		+ +	TGSI similar colour to footpath	\$0	\$0	\$0	\$200	\$200	4-6
250	AP_248 2		GOSFORD	Gosford	Primary Route	Misc.		++	TGSI similar colour to footpath	\$0	\$0		\$200	\$200	4-6
								+				\$0			
252	AP_250 2		GOSFORD	Gosford	Primary Route	Misc.		+	TGSI similar colour to footpath	\$0	\$0	\$0	\$200	\$200	4.6
253	AP_251 2	151 MANN ST	GOSFORD	Gosford	Primary Route	Misc.			TGSI similar colour to footpath	\$0	\$0	\$0	\$200	\$200	4-6
254	AP_253 2	53 BURNS CR	GOSFORD	Gosford	Primary Route	Misc.			TGSI similar colour to footpath	\$0	\$0	\$0	\$200	\$200	4-6
255	AP_254 2	154 MANN ST	GOSFORD	Gosford	Primary Route	Misc.			TGSI similar colour to footpath	\$0	\$0	\$0	\$200	\$200	4-6
256	AP_255 2	155 ERINA ST E	GOSFORD	Gosford	Primary Route	Misc.			TGSI similar colour to footpath	\$0	\$0	\$0	\$200	\$200	4-6
257	AP 257 2		GOSFORD	Gosford	Primary Route	Misc.			TGSI similar colour to footpath	\$0	\$0	\$0	\$200	\$200	4-6
	AP_258 2		GOSFORD	Gosford	Primary Route	Misc.		+ +	TGSI similar colour to footpath	\$0	\$0	\$0	\$200	\$200	4-6
258	AP_200 2 AP_267 2		GOSFORD			Misc.		+				40		\$200	
259				Gasford	Primary Route			+	TGSI similar colour to footpath	\$0	\$0	30	\$200		4-6
260	AP_268 2		GOSFORD	Gosford	Primary Route	Misc.		- I	TGSI similar colour to footpath	\$0	\$0	\$0	\$200	\$200	4-6
261	AP_343 3		GOSFORD	Gosford	Primary Route	Misc.			TGSI similar colour to footpath	\$0	\$0	\$0	\$200	\$200	4-6
262	AP_16 1	16 MANN ST	GOSFORD	Gosford	Primary Route		Misc.		No TGSI at stairs base	\$0	\$0	\$0	\$200	\$200	4-6
263	AP_126 1	26 PACIFIC HWY	WYOMING	Gosford	Primary Route	Misc.	Misc.		damaged TGSI	\$0	\$0	\$0	\$200	\$200	4-6
264	AP 8		GOSFORD	Gosford	Primary Route			Signalised	TGSI similar colour to footpath	\$0	\$0	\$0	\$200	\$200	4-6
	AP_325 3		GOSFORD	Gosford	Secondary Route	Vegetation	Pinch points (narrow path, walls, etc.)		1 Stati Strong Wildow W 100 Peri	\$500	\$20.000	\$0	\$0	\$20,500	4.6
					Secondary Pools	vegenawn		+ +							
265	AP_174 1		GOSFORD	Gosford	Secondary Route		Pinch points (narrow path, walls, etc.)	+		\$0	\$20,000	\$0	\$0	\$20,000	4-6
265 266			GOSFORD	Gosford	Secondary Route		Pinch points (narrow path, walls, etc.)			\$0	\$20,000	\$0	\$0	\$20,000	4-6
265 266 267	AP_291 2	84 GLENNIE ST	NORTH GOSFORD	Gosford	Secondary Route	Path condition (Impacting accessibility)			steep kerb ramp	\$400	\$0	\$2,000	\$0	\$2,400	4-6
265 266	AP_84 8		WYOMING	Gosford	Secondary Route	Path condition (Impacting accessibility)			kerb ramp has dtch, narrow	\$400	\$0	\$2,000	\$0	\$2,400	4-6
265 266 267 268	AP_84 8 AP_185 1	65 GLENNIE ST						Misc.			\$0		44	\$2,000	4-6
265 266 267 268 269	AP_84 8 AP_185 1	65 GLENNIE ST	WYOMING	Gosford	Secondary Route										
265 266 267 268 269 270	AP_84 8 AP_185 1 AP_85 8	85 GLENNE ST 85 GLENNE ST	WYOMING	Gosford	Secondary Route				narrow, steep, ditch at kerb ramp	\$0		\$2,000	\$0		
265 266 267 268 269 270 271	AP_84 8 AP_185 1 AP_85 8 AP_196 1	85 GLENNE ST 85 GLENNE ST 96 HALCYON ST	WYOMING WYOMING	Gosford	Secondary Route	Mine		Misc.	non compliant kerb ramp	\$0	\$0	\$2,000	\$0	\$2,000	4-6
265 266 267 268 269 270 271 271 272	AP_84 8 AP_185 1 AP_85 8 AP_196 1 AP_197 1	85 GLENNIE ST 85 GLENNIE ST 96 HALCYON ST 197 MAIDENS BRUSH RD	WYOMING WYOMING WYOMING	Gosford Gosford	Secondary Route Secondary Route	Misc.		Misc. Misc.	non compliant kerb ramp non compliant kerb ramp	\$0 \$0	\$0 \$0	\$2,000 \$2,000	\$0 \$0	\$2,000 \$2,000	4-6 4-6
265 266 267 268 269 270 271 271 272 273	AP_84 8 AP_185 1 AP_85 8 AP_196 1 AP_196 1 AP_197 1 AP_202 2	85 GLENNIE ST 95 GLENNIE ST 196 HALCYON ST 197 MAIDENS BRUSH RD 102 MAIDENS BRUSH RD	WYOMING WYOMING WYOMING WYOMING	Gosford Gosford Gosford	Secondary Route Secondary Route Secondary Route	Misc.		Misc. Misc. Misc.	non compliant kerb ramp non compliant kerb ramp no kerb ramps to cross	\$0 \$0 \$0	\$0 \$0 \$0	\$2,000 \$2,000 \$2,000	\$0 \$0 \$0	\$2,000 \$2,000 \$2,000	4-6 4-6 4-8
265 266 267 268 269 270 271 271 272	AP_84 8 AP_185 1 AP_85 8 AP_196 1 AP_197 1	85 QLENNIE ST 85 GLENNIE ST 96 HALCYON ST 97 MAIDENS BRUSH RD 102 MAIDENS BRUSH RD 104 MAIDENS BRUSH RD	WYOMING WYOMING WYOMING	Gosford Gosford	Secondary Route Secondary Route	Misc.		Misc. Misc.	non compliant kerb ramp non compliant kerb ramp	\$0 \$0	\$0 \$0	\$2,000 \$2,000	\$0 \$0	\$2,000 \$2,000	4-8

Schedule 2 PAMP Audit Issues

lorks Priority"	ID ID	e and Costs for Rec Rec Nume		PAMP Area	Dimite		g Facility Issue Type		Description of Works	Cost Maintenance	Cast Obstanting	Cast Keth Dans	Total	\$704 Total Cost
icins Priority*		DUNBAR WAY	NORTH GOSFORD		Priority	Costs	g Facility Issue Type	Nines		Cost Maintenance	Cost Obstruction		Cost TGSI	\$2,000
2/0	AP_228 228 AP_230 230	GLENNIE ST	NORTH GOSFORD	Gosford	Secondary Route			None	no kerb ramp	30	30	\$2,000	\$0	\$2,000
277				Gosford	Secondary Route			None	no kerb ramps	\$0	\$0	\$2,000		
278	AP_233 233	GLENNIE ST	WYOMING	Gosford	Secondary Route			None	no kerb ramp, missing link	\$0	\$0	\$2,000	\$0	\$2,000
279	AP_293 293	ALBANY ST N	GOSFORD	Gosford	Secondary Route			None	no kerb ramps	\$0	\$0	\$2,000	\$0	\$2,000
280	AP_305 305	ERINA ST E	GOSFORD	Gosford	Secondary Route			Refuge	misaligned kerb ramp	\$0	\$0	\$2,000	\$0	\$2,000
281	AP_328 328	ALBANY ST N	GOSFORD	Gosford	Secondary Route			None	no kerb ramps	\$0	\$0	\$2,000	\$0	\$2,000
282	AP_331 331	ALBANY ST N	GOSFORD	Gosford	Secondary Route			Misc.		\$0	\$0	\$2,000	\$0	\$2,000
	AP 409 409	RACECOURSE RD	GOSFORD						misaligned kerb ramps					\$2,000
283				Gosford	Secondary Route			None	no kerb ramps	\$0	\$0	\$2,000	\$0	
284	AP_181 181	GLENNIE ST	WYOMING	Gosford	Secondary Route		Bollards, Posts, Signs			\$0	\$1,000	\$0	\$0	\$1,000
285	AP_200 200	MAIDENS BRUSH RD	WYOMING	Gosford	Secondary Route		Bollards, Posts, Signs			\$0	\$1,000	\$0	\$0	\$1,000
285	AP_201 201	MAIDENS BRUSH RD	WYOMING	Gosford	Secondary Route		Bollards, Posts, Signs		sign slanted, blocking path	\$0	\$1,000	\$0	\$0	\$1,000
287	AP_206 206	MAIDENS BRUSH RD	WYOMING	Gosford	Secondary Route		Bollards, Posts, Signs		power pole and sign blocking path	\$0	\$1,000	\$0	\$0	\$1,000
288	AP_209 209	MAIDENS BRUSH RD	WYOMING	Gosford	Secondary Route		Bollards, Posts, Signs	+ +	part for an all the second sec	\$0	\$1,000	\$0	\$0	\$1,000
	AP_225 225	GLENNE ST	WYOMING	Gosford	Secondary Route		Bollards, Posis, Jugits	++				30		\$1,000
289							Bollards, Posts, Signs			\$0	\$1,000	\$0	\$0	
290	AP_288 288	DONNISON ST	GOSFORD	Gosford	Secondary Route		Bollards, Posts, Signs			\$0	\$1,000	\$0	\$0	\$1,000
291	AP_329 329	ALBANY ST N	GOSFORD	Gosford	Secondary Route		Bollards, Posts, Signs			\$0	\$1,000	\$0	\$0	\$1,000
292	AP_330 330	ALBANY ST N	GOSFORD	Gosford	Secondary Route		Bollards, Posts, Signs			\$0	\$1,000	\$0	\$0	\$1,000
293	AP_408 408	RACECOURSE RD	GOSFORD	Gosford	Secondary Route		Bollards, Posts, Signs			\$0	\$1.000	\$1	\$0	\$1,000
294	AP_452 452	HENRY PARRY DR	EAST GOSFORD	Gosford	Secondary Route		Bollards, Posts, Signs			\$0	\$1,000	\$0	\$0	\$1,000
							bolards, Posts, Jigns	++				47		
295	AP_455 455	HENRY PARRY DR	GOSFORD	Gosford	Secondary Route		Bollards, Posts, Signs			\$0	\$1,000	\$0	\$0	\$1,000
296	AP_456 456	HENRY PARRY DR	GOSFORD	Gosford	Secondary Route		Bollards, Posts, Signs			\$0	\$1,000	\$0	\$0	\$1,000
297	AP_468 468	ALBANY ST N	GOSFORD	Gosford	Secondary Route		Bollards, Posts, Signs			\$0	\$1,000	\$0	\$0	\$1,000
298	AP 213 213	HALCYON ST	WYOMING	Gosford	Secondary Route	Vanatation				\$500	\$0	\$0	\$0	\$500
						Vegetation		++						
299	AP_215 215	1\$I\$ ST	WYOMING	Gosford	Secondary Route	Vegetation		+		\$500	\$0	20	\$0	\$500
300	AP_224 224	GLENNIE ST	NORTH GOSFORD	Gosford	Secondary Route	Vegetation				\$500	\$0	\$0	\$0	\$500
301	AP_227 227	GLENNIE ST	NORTH GOSFORD	Gosford	Secondary Route	Vegetation				\$500	\$0	\$0	\$0	\$500
302	AP_229 229	GLENNIE ST	NORTH GOSFORD	Gosford	Secondary Route	Vegetation				\$500	\$0	\$0	\$0	\$500
	AP_231 231	GLENNE ST	NORTH GOSFORD	Gosford				++				40 80		\$500
303	HP_631 231				Secondary Route	Vegetation		++		\$500	\$0	30	\$0	
304	AP_232 232	GLENNIE ST	NORTH GOSFORD	Gosford	Secondary Route	Vegetation				\$500	\$0	\$0	\$0	\$500
305	AP_235 235	GLENNIE ST	NORTH GOSFORD	Gosford	Secondary Route	Vegetation	Misc.			\$500	\$0	\$0	\$0	\$500
306	AP_414 414	BATLEY ST N	GOSFORD	Gosford	Secondary Route	Vegetation				\$500	\$0	\$0	\$0	\$500
307	AP_451 451	HENRY PARRY DR	EAST GOSFORD	Gosford	Secondary Route			+ +		\$500	\$0	\$0	\$0	\$500
						Vegetation								
308	AP_461 461	HENRY PARRY DR	GOSFORD	Gosford	Secondary Route	Vegetation				\$500	\$0	\$0	\$0	\$500
309	AP_199 199	MAIDENS BRUSH RD	WYOMING	Gosford	Secondary Route	Path condition (Impacting accessibility)			uneven ground	\$400	\$0	\$0	\$0	\$400
310	AP_207 207	MAIDENS BRUSH RD	WYOMING	Gosford	Secondary Route	Path condition (Impacting accessibility)			no footpath to school, damaged path	\$400	\$0	\$0	\$0	\$400
311	AP 212 212	HALCYON ST	WYOMING	Gosford	Secondary Route	Path condition (Impacting accessibility)		+ +	uneven ground, trip hazard	\$400	\$0	40	80	\$400
			NORTH GOSEORD					++		\$400		3/		\$400
312	AP_222 222	GLENNIE ST		Gosford	Secondary Route	Path condition (Impacting accessibility)			uneven ground, no footpath		\$0	\$0	\$0	
313	AP_282 282	CHURCH ST	WYONG	Gosford	Secondary Route	Path condition (Impacting accessibility)				\$400	\$0	\$0	\$0	\$400
314	AP_298 298	ERINA ST E	GOSFORD	Gosford	Secondary Route	Path condition (Impacting accessibility)				\$400	\$0	\$0	\$0	\$400
315	AP_300 300	ERINA ST E	GOSFORD	Gosford	Secondary Route	Path condition (Impacting accessibility)				\$400	\$0	\$1)	\$0	\$400
316	AP_453 453	HENRY PARRY DR	POINT FREDERICK	Gosford	Secondary Route	Both condition (Impacting accounting)		+ +		\$400	\$0	\$0	\$0	\$400
						Path condition (Impacting accessibility)		++					au	
317	AP_454 454		GOSFORD	Gosford	Secondary Route	Path condition (Impacting accessibility)				\$400	\$0	\$0	\$0	\$400
318	AP_467 467	ALBANY ST N	GOSFORD	Gosford	Secondary Route	Path condition (Impacting accessibility)				\$400	\$0	\$0	\$0	\$400
319	AP_304 304	ERINA ST E	GOSFORD	Gosford	Secondary Route	Misc			TGSI similar colour to footpath	\$0	\$0	\$0	\$200	\$200
320	AP_79 79	DWYER ST	NORTH GOSFORD	Gosford	Tertiary Route	Path condition (Impacting accessibility)		Misc.		\$400	\$0	\$2,000	\$0	\$2,400
	NP_13 13	MANN ST	NORTH GOSFORD			Past condition (impacing accessionly)			kerb ramps misaligned, steep, vegetation growing					\$2,000
321	AP_241 241			Gosford	Tertiary Route			None	no kerb ramps	\$0	\$0	\$2,000	\$0	
322	AP_420 420	FAUNCE ST W	GOSFORD	Gosford	Tertiary Route			Misc.	kerb ramp too steep	\$0	\$0	\$2,000	\$0	\$2,000
323	AP_421 421	FAUNCE ST W	GOSFORD	Gosford	Tertiary Route			None	no kerb ramps	\$0	\$0	\$2,000	\$0	\$2,000
324	AP_413 413	BATLEY ST N	GOSFORD	Gosford	Tertiary Route		Bollards, Posts, Signs			\$0	\$1,000	\$0	\$0	\$1,000
	AP_383 383	DWYER ST	NORTH GOSFORD	Gosford	Tertiary Route	Mandafar	and an a serie of the	++						\$500
325			NUKTH GUSPORD			Vegetation		++		\$500	\$0	\$0	\$0	
326	AP_417 417	FAUNCE ST W	WEST GOSFORD	Gosford	Tertiary Route	Vegetation				\$500	\$0	\$0	\$0	\$500
327	AP_37 37	THE ENTRANCE ROAD	LONG JETTY	The Entrance	Secondary Route		Pinch points (narrow path, walls, etc.)			\$0	\$20,000	\$0	\$0	\$20,000
328	AP_172 172	WILFRED BARRETT DR	THE ENTRANCE	The Entrance	Secondary Route		Pinch points (narrow path, walls, etc.)			\$0	\$20,000	\$0	\$0	\$20,000
329	AP_29 29	THE ENTRANCE ROAD	LONG JETTY	The Entrance	Secondary Route		and the second s	None	missing kerb ramp	\$0	\$0	\$2,000	\$0	\$2,000
550	AP_20 20 AP_53 53		LONG JETTY											
330				The Entrance	Secondary Route			Signalised	all kerb ramps at each crossing too steep	\$0	\$0	\$2,000	\$0	\$2,000
331	AP_73 73	TUGGERAH PDE	LONG JETTY	The Entrance	Secondary Route			None	kerb ramp too steep	\$0	\$0	\$2,000	\$0	\$2,000
332	AP_131 131	DENING ST	THE ENTRANCE	The Entrance	Secondary Route			None	kerb ramp too steep	\$0	\$0	\$2,000	\$0	\$2,000
333	AP 20 20	THE ENTRANCE ROAD	THE ENTRANCE	The Entrance	Secondary Route		Bollards, Posts, Signs			\$0	\$1,000	\$0	\$0	\$1,000
334	AP_127 127	OCEAN PDE	THE ENTRANCE	The Entrance	Secondary Route		Bollards, Posts, Signs	++		\$0	\$1,000	\$0	\$0	\$1,000
		DENING ST	THE ENTRANCE				Collecte Cente Cines	++				40	40	
335	AP_128 128			The Entrance	Secondary Route		Bollards, Posts, Signs			\$0	\$1,000	20	30	\$1,000
336	AP_152 152	TUGGERAH PDE	THE ENTRANCE	The Entrance	Secondary Route		Bollards, Posts, Signs			\$0	\$1,000	\$0	\$0	\$1,000
337	AP_173 173	LYNCH CR	THE ENTRANCE	The Entrance	Secondary Route		Bollards, Posts, Signs			\$0	\$1,000	\$0	\$0	\$1,000
338	AP_434 434	LYNCH CR	THE ENTRANCE	The Entrance	Secondary Route		Bollards, Posts, Signs			\$0	\$1,000	\$0	\$0	\$1,000
339	AP_437 437		THE ENTRANCE	The Entrance	Secondary Route		Bollards, Posts, Signs			\$0	\$1,000	40 60	\$0	\$1,000
						March fea	ovnarva, e vara, orgina	++	and some dable			<i>qu</i>		
340	AP_9 9	THE ENTRANCE ROAD	THE ENTRANCE	The Entrance	Secondary Route	Vegetation			path way debris	\$500	\$0	\$0	\$0	\$500
341	AP_15 15		THE ENTRANCE	The Entrance	Secondary Route	Vegetation				\$500	\$0	\$0	\$0	\$500
342	AP_18 18	THE ENTRANCE ROAD	THE ENTRANCE	The Entrance	Secondary Route	Vegetation				\$500	\$0	\$0	\$0	\$500
343	AP_27 27	THE ENTRANCE ROAD	LONG JETTY	The Entrance	Secondary Route			++		\$500	\$0	\$0	\$0	\$500
343	AP 75 75	TUGGERAH PDE	LONGJETTY			Vegetation		+ +		\$500	\$0	din.	\$0	\$500
				The Entrance	Secondary Route	Vegetation						30	4.4	
345	AP_124 124	OCEAN PDE	THE ENTRANCE	The Entrance	Secondary Route	Vegetation				\$500	\$0	\$0	\$0	\$500
46	AP_161 161	THE ENTRANCE ROAD	THE ENTRANCE	The Entrance	Secondary Route	Vegetation				\$500	\$0	\$0	\$0	\$500
347	AP 168 168	WILFRED BARRETT DR	THE ENTRANCE	The Entrance	Secondary Route	Vegetation				\$500	\$0	\$0	\$0	\$500
348	AP 11 11		THE ENTRANCE	The Entrance	Secondary Route			+ +		\$400	\$0	\$0	\$0	\$400
						Path condition (Impacting accessibility)		++				30		
349	AP_12 12		THE ENTRANCE	The Entrance	Secondary Route	Path condition (Impacting accessibility)				\$400	\$0	\$0	\$0	\$400
350	AP_31 31	THE ENTRANCE ROAD	LONG JETTY	The Entrance	Secondary Route	Path condition (Impacting accessibility)				\$400	\$0	\$0	\$0	\$400
351	AP_42 42		LONGJETTY	The Entrance	Secondary Route	Path condition (Impacting accessibility)				\$400	\$0	\$0	\$0	\$400
352	AP 50 50	THE ENTRANCE ROAD	LONGJETTY	The Entrance	Secondary Route	Path condition (Impaction accessible)		++		\$400		40	\$0	\$400
				The Entrance		Path condition (Impacting accessibility)		++			\$0	30		
353	AP_119 119		THE ENTRANCE	The Entrance	Secondary Route	Path condition (Impacting accessibility)				\$400	\$0	\$0	\$0	\$400
	AP_133 133	PARK RD	THE ENTRANCE	The Entrance	Secondary Route	Path condition (Impacting accessibility)				\$400	\$0	\$0	\$0	\$400
354	AP_156 156	TUGGERAH PDE	THE ENTRANCE	The Entrance	Secondary Route	Path condition (Impacting accessibility)				\$400	\$0	\$0	\$0	\$400
354			THE ENTRANCE	The Entrance	Secondary Route	Path condition (Impacting accessibility)		++		\$400	\$0	44 44	\$0	\$400
355														
355 356	AP_158 158	TUGGERAH PDE				B 4 12 1 1						40		
355		TUGGERAH PDE WILFRED BARRETT DR OAKLAND AVE	THE ENTRANCE THE ENTRANCE	The Entrance The Entrance	Secondary Route	Path condition (Impacting accessibility)		Refuge	kerb ramp southern side	\$400 \$0	\$0 \$0	\$0 \$2,000	\$0	\$400 \$2,000

Schedule 2: Wo	rks Schedu	le and Costs for Rect	tificaiton of Audit	Issues									Total	\$704,9	900
Works Priority*	ID ID	Road Name	Suburb Name	PAMP Area	Priority	Exision	g Facility Issue Type		Description of Works	Cost Maintenance	Cost Obstruction	Cost Kerb Ramp	Cost TGSI	Total Cost	Year
359	AP_57 57		LONG JETTY	The Entrance	Tertiary Route			None	kerb ramp too steep	\$0	\$0	\$2,000	\$0	\$2,000	4-6
360	AP_6 6	THE ENTRANCE ROAD	THE ENTRANCE	The Entrance	Tertiary Route		Bollards, Posts, Signs			\$0	\$1,000	\$0	\$0	\$1,000	4-6
361	AP_587 587	THE ESPLANADE	ETTALONG BEACH	Wey Wey	Secondary Route	Vegetation	Pinch points (narrow path, walls, etc.)			\$500	\$20,000	\$0	\$0	\$20,500	4-6
362	AP_591 591	THE ESPLANADE	ETTALONG BEACH	Woy Woy	Secondary Route		Pinch points (narrow path, walls, etc.)			\$0	\$20,000	\$0	\$0	\$20,000	4-6
363	AP_505 505	DUNBAN RD	WOY WOY	Woy Woy	Secondary Route			Misc.	steep kerb ramps	\$0	\$0	\$2,000	\$0	\$2,000	4-6
364	AP_526 526	BATHURST ST	UMINA BEACH	Woy Woy	Secondary Route		Bollards, Posts, Signs			\$0	\$1,000	\$0	\$0	\$1,000	4-6
365	AP_590 590	THE ESPLANADE	ETTALONG BEACH	Wey Wey	Secondary Route		Bollards, Posts, Signs			\$0	\$1,000	\$0	\$0	\$1,000	4-6
366	AP_499 499		WOY WOY	Wey Wey	Secondary Route	Vegetation	Misc.			\$500	\$0	\$0	\$0	\$500	4-6
367	AP_530 530	BATHURST ST	UMINA BEACH	Wey Wey	Secondary Route	Vegetation				\$500	\$0	\$0	\$0	\$500	4-6
368	AP_573 573		UMINA BEACH	Wey Wey	Secondary Route	Vegetation				\$500	\$0	\$0	\$0	\$500	4-6
369	AP_593 593	FERRY RD	ETTALONG BEACH	Wey Wey	Secondary Route	Vegetation				\$500	\$0	\$0	\$0	\$500	4-6
370	AP_624 624		MOA MOA	Wey Wey	Secondary Route	Vegetation				\$500	\$0	\$0	\$0	\$500	4-6
371	AP_563 563	OCEAN BEACH RD	UMINA BEACH	Woy Woy	Secondary Route	Path condition (Impacting accessibility)				\$400	\$0	\$0	\$0	\$400	4-6
372	AP_620 620	HENRY PARRY DR	MOA MOA	Wey Wey	Secondary Route	Path condition (Impacting accessibility)			Damaged reflector	\$400	\$0	\$0	\$0	\$400	4-6
373	AP_621 621	FARNELL RD	WOY WOY	Woy Woy	Secondary Route	Path condition (Impacting accessibility)			Damaged reflector	\$400	\$0	\$0	\$0	\$400	4-6
374	AP_622 622	BRICK WHARF RD	WOY WOY	Wey Wey	Secondary Route	Path condition (Impacting accessibility)			Damaged reflectors	\$400	\$0	\$0	\$0	\$400	4-6
375	AP_623 623		MOA MOA	Woy Woy	Secondary Route	Path condition (Impacting accessibility)				\$400	\$0	\$0	\$0	\$400	4-6
376	AP_625 625	EDWARD ST	WOY WOY	Woy Woy	Secondary Route	Path condition (Impacting accessibility)				\$400	\$0	\$0	\$0	\$400	4-6
377	AP_661 661	MAITLAND BAY DR	BLACKWALL	Wey Wey	Secondary Route	Path condition (Impacting accessibility)		None	bike path continues on other side, no crossing	\$400	\$0	\$0	\$0	\$400	4-6
378	AP_297 297	HELY ST	WYONG	Wyong	Primary Route	Vegetation				\$500	\$0	\$0	\$0	\$500	4-6
379	AP_310 310	HOWARTH ST	WYONG	Wyong	Primary Route	Vegetation				\$500	\$0	\$0	\$0	\$500	4-6
380	AP_312 312		WYONG	Wyong	Primary Route	Vegetation				\$500	\$0	\$0	\$0	\$500	4-6
381	AP_265 265	PACIFIC HWY	WYONG	Wyong	Primary Route	Path condition (Impacting accessibility)				\$400	\$0	\$0	\$0	\$400	4-6
382	AP_266 266	PACIFIC HWY	TUGGERAH	Wyong	Primary Route	Path condition (Impacting accessibility)				\$400	\$0	\$0	\$0	\$400	4-6
383	AP_306 306	PACIFIC HWY	WYONG	Wyong	Primary Route	Path condition (Impacting accessibility)				\$400	\$0	\$0	\$0	\$400	4-6
384	AP_308 308		WYONG	Wyong	Primary Route	Path condition (Impacting accessibility)				\$400	\$0	\$0	\$0	\$400	4-6
385	AP_333 333	ALISON RD	WYONG	Wyong	Secondary Route	Vegetation	Bollards, Posts, Signs			\$500	\$1,000	\$0	\$0	\$1,500	4-6
386	AP_332 332		WYONG	Wyong	Secondary Route	Path condition (Impacting accessibility)	Bollards, Posts, Signs			\$400	\$1,000	\$0	\$0	\$1,400	4-8
387	AP_299 299		WYONG	Wyong	Secondary Route	Crossing condition				\$1,000	\$0	\$0	\$0	\$1,000	4-6
388	AP_321 321		WYONG	Wyang	Secondary Route	Crossing condition				\$1,000	\$0	\$0	\$0	\$1,000	4-6
389	AP_317 317	WARNER AVE	WYONG	Wyong	Secondary Route		Bollards, Posts, Signs			\$0	\$1,000	\$0	\$0	\$1,000	4-6
390	AP_318 318	WARNER AVE	WYONG	Wyong	Secondary Route		Bollards, Posts, Signs			\$0	\$1,000	\$0	\$0	\$1,000	4-6
391	AP_319 319		WYONG	Wyong	Secondary Route		Bollards, Posts, Signs			\$0	\$1,000	\$0	\$0	\$1,000	4-6
392	AP_320 320		WYONG	Wyong	Secondary Route		Bollards, Posts, Signs			\$0	\$1,000	\$0	\$0	\$1,000	4-6
393	AP_324 324		WYONG	Wyong	Secondary Route	Vegetation				\$500	\$0	\$0	\$0	\$500	4-6
394	AP_336 336		WYONG	Wyong	Secondary Route	Vegetation				\$500	\$0	\$0	\$0	\$500	4-6
395	AP_322 322		WYONG	Wyong	Secondary Route	Path condition (Impacting accessibility)				\$400	\$0	\$0	\$0	\$400	4-6
396	AP_334 334		WYONG	Wyong	Secondary Route	Path condition (Impacting accessibility)				\$400	\$0	\$0	\$0	\$400	4-6
397	AP_335 335	ALISON RD	WYONG	Wyong	Secondary Route	Path condition (Impacting accessibility)				\$400	\$0	\$0	\$0	\$400	4-8

"Schedule 2 priority follows on from Schedule 1

Schedule 2 PAMP Audit Issues

Schedule	3: Works			Infrastructure - Other Council Projects							TOTAL:		53,548,172	
Works Priority		Road Name	Suburb Name	To	From	Description of Work		Length	Total Length Cost	No. of Kerb Ramps	Kerb Ramp Cost	Total Cost	Cost_Rank	Year
-	1017	Manns Road	WEST GOSFORD	Full length, From Existing at Stockyard Place	Wananda Road		Other Council Projects	2850	\$712,500		\$0	\$712,500	1	7-10
	981	Scenic Highway	TERRIGAL	Charles Kay Drive	Avoca Drive (west side) Shared Path		Other Council Projects	2800	\$700,000		\$0	\$700,000	2	7-10
	1090	Berrys Head Road	NARARA	to Cul de Sac on both sides	Full length from Pacific Hwy	1.5m wide path	Other Council Projects	2400	\$600,000		\$0	\$600,000	3	7-10
	492	Pollock Avenue	TACOMA	Warner Avenue	Pollock Avenue	1.5m wide path	Other Council Projects	1959	\$489,648	2	\$4,000	\$493,648	4	7-10
	955	Rabaul Avenue	UMINA BEACH	Continued to Hobart Avenue	From Lone Pine Avenue to Perth Street	1.5m wide path	Other Council Projects	1400	\$350,000	24	\$48,000	\$398,000	5	7-10
-	927	Del Monte Place	COPACABANA	Del Monte Place - to Oceano Street	Del Monte Place - from Segura Street	1.5m wide path	Other Council Projects	1500	\$375,000		\$0	\$375,000	6	7-10
	1108	Nagari Road	WOYWOY	to existing at HN286 Railway Street	Full length from Dillons Track (Woy Woy Landfil)	1.5m wide path	Other Council Projects	1500	\$375,000		\$0	\$375,000	7	7-10
	875	Barrenjoey Road	BLACKWALL	West Street	Maitland Bay Drive	1.5m wide path	Other Council Projects	1475	\$368,776	2	\$4,000	\$372,776	8	7-10
	909	Albany Street	POINT FREDERICK	Pioneer Park	Duke Street (East side)	1.5m wide path	Other Council Projects	1300	\$325,000		\$0	\$325,000	9	7-10
	973	Alan Street	NIAGARA PARK	Railway Crescent	Sylvan Valley Close	1.5m wide path	Other Council Projects	1200	\$300.000	6	\$12,000	\$312,000	10	7-10
	133	Booker Bay Road	BOOKER BAY	Maitland Bay Drive	Bogan Road	1.5m wide path	Other Council Projects	1164	\$291,004	2	\$4,000	\$295,004	11	7-10
	1095	Veron Road	WOYWOY	Hilview Street, north side.	Ocean Beach Road	1.5m wide path	Other Council Projects	1160	\$290,000		\$0	\$290.000	12	7-10
	956	Bronzewing Drive	ERINA	Looping around to HN112	From Karalta Road on even number side	1.5m wide path	Other Council Projects	1100	\$275,000	2	\$4,000	\$279,000	13	7-10
		Sunrise Ave	HALEKULANI	Macleav Drive	Lukela Ave	1.5m wide path	Other Council Projects	1066	\$266.534	2	\$4,000	\$270.534	14	7-10
<u> </u>	215	Araluen Drive	HARDYS BAY	HN186	HN40	1.5m wide path	Other Council Projects	1000	\$250,000	4	\$8,000	\$258,000	15	7-10
· ·		MacDonalds Road	LISAROW		From existing at school	1.5m wide path	Other Council Projects	1000	\$250,000		\$0,000	\$250,000	15	10+
· ·	1078	Gilda Drive	NARARA	with The Ridgeway, one side only inc K&G, drainage, proper				1000	\$250,000		\$0 \$0	\$250,000	10	
· ·	910			Gida Drive Footpath Construction	Gilda Drive Footpath Construction	1.5m wide path	Other Council Projects							10+
	162	Summerfand Road	SUMMERLAND POINT	Heritage Walk	Kanangra Drive	1.5m wide path	Other Council Projects	965	\$241,352	2	\$4,000	\$245,352	18	10+
	970	Empire Bay Drive	DALEYS POINT	Greenfield Road	Peridon Avenue	1.5m wide path	Other Council Projects	910	\$227,500	8	\$16,000	\$243,500	19	10+
	971	Turpentine Street	WYOMING	HN8 (south side)	Warrawilla Road	1.5m wide path	Other Council Projects	900	\$225,000	8	\$16,000	\$241,000	20	10+
	1029	Lake Shore Drive	NORTH AVOCA	Guigong Road	Bradleys Road	1.5m wide path	Other Council Projects	960	\$240,000		\$0	\$240,000	21	10+
	991	Barrenjoey Road	ETTALONG	West Street	Uligandi infill to	1.5m wide path	Other Council Projects	950	\$237,500		\$0	\$237,500	22	10+
	996	Glenrock Parade	TASCOTT	Opposite Murrumbooee Place	Opposite HN256	1.5m wide path	Other Council Projects	930	\$232,500		\$0	\$232,500	23	10+
	1051	Cheero Point Road	CHEERO POINT	From intersection with Pac Hwy to end	Full length - Shared Path	1.5m wide path	Other Council Projects	930	\$232,500		\$0	\$232,500	24	10+
	1070	Avoca Drive	AVOCA BEACH	to The Round Drive, southern side.	Hilside Drive	1.5m wide path	Other Council Projects	920	\$230.000		50	\$230.000	25	10+
	130	Ryans Road	UMINA BEACH	Carpenter Street	Ocean Beach Road	1.5m wide path	Other Council Projects	774	\$193.546	16	\$32,000	\$225.546	26	10+
<u> </u>	888	Kincumber Crescent	DAVISTOWN	HN100 Koorabel Ave	Pine Avenue, one side	1.5m wide path	Other Council Projects	900	\$225,000	14	\$0	\$225,000	20	10+
<u> </u>		Scaysbrook Drive	KINCUMBER	Scaysbrook Drive - Remove existing footpath and	Scaysbrook Drive - Remove existing footpath and	1.5m wide path 1.5m wide path	Other Council Projects	900	\$225,000		50	\$225,000	27	10+
<u> </u>	921		LISAROW					900	\$225,000		\$0 \$6,000	\$225,000 \$218,500		
· · ·	932	Tuggerah Street		To existing opposite McGrath Close	(western side) from existing north of Soccer club entry	1.5m wide path	Other Council Projects			3			29	10+
	315	Warnervale Rd	HAMLYN TERRACE	Virginia Rd	Minnesota Road	1.5m wide path	Other Council Projects	832	\$207,908	2	\$4,000	\$211,908	30	10+
	944	Terrigal Drive	TERRIGAL	To Bellbird Avenue	Replace existing footpath from HN160	1.5m wide path		800	\$200,000	5	\$10,000	\$210,000	31	10+
-	1062	Karina Drive	NARARA	Full length, one side only	Full length, one side only	1.5m wide path	Other Council Projects	840	\$210,000		\$0	\$210,000	32	10+
-	782	Griffith Street	MANNERING PARK	Griffith Street	Vales Road	1.5m wide path	Other Council Projects	822	\$205,399	2	\$4,000	\$209,399	33	10+
	181	Pacific Hwy	LAKE MUNMORAH	Kangaroo Ave	Tall Timbers Road	1.5m wide path	Other Council Projects	813	\$203,209	2	\$4,000	\$207,209	34	10+
	147	Kanangra Drive	GWANDALAN	Heritage Walk	Summerland Road	1.5m wide path	Other Council Projects	807	\$201.651	2	\$4,000	\$205,651	35	10+
	1011	Paton Street	WOYWOY	Charlon Street	Rayson Road	1.5m wide path	Other Council Projects	775	\$193,750	4	\$8,000	\$201,750	36	10+
· ·		Mackilop Road	KINCUMBER SOUTH			1.5m wide path		800	\$193,730		\$0,000	\$200,000	37	10+
· · ·	890		UMINA BEACH	Humphries Rd inc K&G, drainage, retaining wall	Full length, western side from Empire Bay Dr		Other Council Projects		\$195.807		\$4.000	\$199.807	37	
· ·	129	Haynes Ave/Lovel Road		Veron Road	Lone Pine Ave	1.5m wide path	Other Council Projects	783		2				10+
•	748	Yeramba Road	SUMMERLAND POINT	Summerland Road	Illawong Road	1.5m wide path	Other Council Projects	767	\$191,788	2	\$4,000	\$195,788	39	10+
	392	Albatross Road	BERKELEY VALE	Lakedge Ave	Platypus Road	1.5m wide path	Other Council Projects	766	\$191,575	2	\$4,000	\$195,575	40	10+
	124	Nelson Street	UMINA BEACH	Ocean Beach Road	Springwood Street	1.5m wide path	Other Council Projects	756	\$188,995	2	\$4,000	\$192,995	41	10+
	882	Hilcrest Street	TERRIGAL	ead End at HN92 south eastern side inc Ped Refuge in Hillore	From existing opposite HN15	1.5m wide path	Other Council Projects	750	\$187,500	2	\$4,000	\$191,500	42	10+
	182	Pacific Hwy	LAKE MUNMORAH	Kangaroo Ave	Carters Road	1.5m wide path	Other Council Projects	749	\$187,309	2	\$4,000	\$191,309	43	10+
	128	Britannia Street	UMINA BEACH	Ocean Beach Road	Springwood Street	1.5m wide path	Other Council Projects	746	\$186.491	2	\$4.000	\$190.491	44	10+
	146	Kanangra Drive	GWANDALAN	Bonny Boy Way	Paraweena Road	1.5m wide path	Other Council Projects	742	\$185.394	2	\$4,000	\$189,394	45	10+
· · ·			NORTH GOSFORD					737	\$184,236		\$4,000	\$188,236	45	
· ·	121	Gertrude Street		Glennie Street	Etna Street	1.5m wide path	Other Council Projects			2			40	10+
· ·	1099	Manns Road	NARARA	Dell Road - retaining reqd in locations up to 800sqm	Narara Creek Road western side.	1.5m wide path	Other Council Projects	750	\$187,500		\$0	\$187,500	47	10+
	842	Orchid Way	WADALBA	Huida Road	Figtree Blvd	1.5m wide path	Other Council Projects	731	\$182,816	2	\$4,000	\$186,816	48	10+
	949	The Scenic Road	MACMASTERS BEACH	To Warri Crescent	Eastern side From Lakeside Drive	1.5m wide path	Other Council Projects	725	\$181,250	2	\$4,000	\$185,250	49	10+
	724	O'Leander Street	NORAVILLE	Brisbane Road	Evans Rd	1.5m wide path	Other Council Projects	694	\$173,586	2	\$4,000	\$177,586	50	10+
-	913	Settlers Road	GUNDERMAN	To Old Great North Road (Devines Hill)	From Amenties Block (Shared Path)	1.5m wide path	Other Council Projects	680	\$170,000	3	\$6,000	\$176,000	51	10+
	1088	Kingsview Drive	UMINA BEACH	The Palisade max grade 20%	Carpenter St	1.5m wide path	Other Council Projects	700	\$175,000		\$0	\$175,000	52	10+
	969	Del Rio Drive	COPACABANA	Del Monte	Pueblo Street	1.5m wide path	Other Council Projects	675	\$168,750	2	\$4.000	\$172,750	53	10+
	938	John Whiteway Drive	GOSFORD	Complete inner loop with in fill between existing	Missing sections	1.5m wide path	Other Council Projects	640	\$160,000	4	\$8,000	\$168,000	54	10+
	1003	Glenrock Parade	KOOLEWONG	HN219	Opposite HN252	1.5m wide path	Other Council Projects	660	\$165,000	1	\$2,000	\$167,000	55	10+
<u> </u>			NARARA	Manns Road	Existing path at Skate Park (east side)	1.5m wide path	Other Council Projects	660	\$165,000	,	\$0	\$165,000	56	10+
· · ·	983	Showground Road											57	
· · ·	1065	Adelaide Avenue	UMINA BEACH	Sydney Avenue - Complete each side	Full length, either side, Fitzroy Street	1.5m wide path	Other Council Projects	650	\$162,500		\$0	\$162,500		10+
· ·	1077	Watership Downs Close	TERRIGAL	via Watership Downs Close & Duffys Road	Link Charles Kay Drive to Terrigal BMX track via	1.5m wide path	Other Council Projects	650	\$162,500		\$0	\$162,500	58	10+
	1093	Hiltop Road	WAMBERAL	McGee Avenue	Plymouth Drive	1.5m wide path	Other Council Projects	650	\$162,500		\$0	\$162,500	59	10+
	1023	Robin Crescent	WOYWOY	Victoria Road	North Burge Road (south side)	1.5m wide path	Other Council Projects	640	\$160,000	1	\$2,000	\$162,000	60	10+
	980	Willoughby Road	TERRIGAL	Aspen Avenue	Fairway Drive	1.5m wide path	Other Council Projects	620	\$155,000	2	\$4,000	\$159,000	61	10+
-	131	Moana St	WOY WOY	Rawson Road	Dunbah Road	1.5m w/de path	Other Council Projects	616	\$153,975	2	\$4,000	\$157,975	62	10+
	394	Jeannie Cr	BERKELEY VALE	Bundilla Parade	Kilkenny Parade	1.5m wide path	Other Council Projects	626	\$156,461	0	\$0	\$156,461	63	10+
	749	Yeramba Road	SUMMERLAND POINT	Illawong Road	Warrina Avenue	1.5m wide path	Other Council Projects	608	\$151,941	2	\$4,000	\$155,941	64	10+
	1085	Onslow Avenue	WOYWOY	Erina Avenue either side	Veron Road	1.5m wide path	Other Council Projects	620	\$155,000		50	\$155,000	65	10+
	1005		UMINA BEACH	Albion Street	West Street	1.5m wide path	Other Council Projects	591	\$147,748	3	\$4,000	\$151,748	66	10+
		Springwood Street Daiton Street	WYOMING	Albion Street betwixt Roselands Ave, Veronica Cres, Dalton St		1.5m wide path 1.5m wide path	Other Council Projects	600	\$147,748 \$150.000	<u>é</u>	\$4,000	\$151,748 \$150.000	67	10+
· · ·	886		NARARA		Through the drainage reserves				\$150,000		50	\$150,000		
· ·	1038	Mangrove Road		Narara Valley Drive	towards Driftwood Ave	1.5m wide path	Other Council Projects	600					68	10+
•	1053	Point Road	MOONEYMOONEY	From intersection with Pac Hwy	Full length, both sides	1.5m wide path	Other Council Projects	600	\$150,000		\$0	\$150,000	69	10+
	1094	North Burge Road	WOYWOY	North Burge Road Footpath Construction.	North Burge Road Footpath Construction - Full length	1.5m wide path	Other Council Projects	600	\$150,000		\$0	\$150,000	70	10+
-	1114	Ocean View Drive	WAMBERAL	to HN97	Infill from HN27	1.5m wide path	Other Council Projects	600	\$150,000		\$0	\$150,000	71	10+
-	161	Summerland Road	SUMMERLAND POINT	Omega Ave	Heritage Walk	1.5m wide path	Other Council Projects	574	\$143,406	2	\$4,000	\$147,406	72	10+
	123	Australia Ave	UMINA BEACH	Bapaume Ave	Ocean Beach Road	1.5m wide path	Other Council Projects	548	\$136,901	5	\$10,000	\$146,901	73	10+
	714	Pacific Hwy	CHARMHAVEN	Wallarah Creek	Lowana Avenue	1.5m wide path	Other Council Projects	570	\$142,520	2	\$4,000	\$146,520	74	10+
<u> </u>		Emora Avenue	DAVISTOWN	Davistrium Road	From Malinva Road (north side)	1.5m wide path		580	\$145,000		\$0	\$145,000	75	10+
· · ·	965						Other Council Projects							
<u> </u>	422	Macarthur St	KILLARNEY VALE	Roberston Road	Hume Blvd	1.5m wide path	Other Council Projects	563	\$140,671	2	\$4,000	\$144,671	76	10+
	186	Acacia Ave	LAKE MUNMORAH	Boronia Rd	Queens Road	1.5m wide path	Other Council Projects	559	\$139,824	2	\$4,000	\$143,824	77	10+
-	936	Empire 8 ay Drive	EMPIRE BAY	To Poole Close	From existing path south side of School (opp HN229)	1.5m wide path	Other Council Projects	550	\$137,500	2	\$4,000	\$141,500	78	10+
	1063	Patonga Drive	PATONGA	ve) Along Patonga Dr entirely (565m)or to HN20 then stairs a	From HN51	1.5m wide path	Other Council Projects	565	\$141,250		\$0	\$141,250	79	10+
	214	Naturia Ave	BUDGEWOI	Tenth Ave	Alexandra Street	1.5m wide path	Other Council Projects	536	\$133,890	2	\$4,000	\$137,890	80	10+
	518	Narrunga Ave	BUFF POINT	Narambi Avenue	Woodland Parkway	1.5m wide path	Other Council Projects	524	\$130,996	2	\$4,000	\$134,996	81	10+
	463	Jones Avenue	TOUKLEY	Hammond Road	Fravent Street	1.5m wide path	Other Council Projects	518	\$129,589	2	\$4,000	\$133,589	82	10+
<u> </u>		Tall Timbers Road	KINGFISHER SHORES	Karoola Ave	Scraysbrooke Ave		Other Council Projects	508	\$129,509		\$4,000	\$133,309	83	10+
<u> </u>	256	Woolana Ave	BUDGEWOI	Lukela Ave	Woodlawn Drive		Other Council Projects	508	\$126,878	2	\$4,000	\$130,878	83	10+
· ·	219	Woorana Ave	BUDGEWO	Luketa Ave	woodrawn Drive	1.5m were path	Uner Council Projects	506	\$126,510	Z	\$4,000	\$130,510	04	10+

Schedule	3: Works	s Schedule and Cost	ts for Proposed New	Infrastructure - Other Council Projects							TOTAL:		\$53,548,172	
Works Priority	ID	Road Name	Suburb Name	To	From	Description of Work	Priority	Length	Total Length Cost	No. of Kerb Ramps	Kerb Ramp Cost	Total Cost	Cost_Rank	Year
<u> </u>	175	Ivy Ave	CHAIN VALLEY BAY	Lloyd Ave	Scaysbrook Ave	1.5m wide path	Other Council Projects	504	\$125,879	2	\$4,000	\$129,879	85	10+
- · - +	116	Anzac Road	LONG JETTY EAST GOSFORD	Eloora Road	The Entrance/Central Coast Hwy Southern side from Wattle Street	1.5m wide path	Other Council Projects	501 450	\$125,217 \$112,500	2	\$4,000 \$14.000	\$129,217 \$126,500	86 87	10+
<u> </u>	923	Athorp Street Narara Valley Drive	NARARA	Southern side to Coburg Street.	Southern side from Wattle Street Manns Road	1.5m wide path 1.5m wide path	Other Council Projects Other Council Projects	450	\$112,500	/	\$14,000	\$126,500 \$125.000	88	10+
	993	Casey Drive	WATANOBBI	Deane Street Somers Drive	De Lisie Drive	1.5m wide path	Other Council Projects	483	\$125,000	2	54 000	\$125,000	89	10+
<u> </u>	686 707	Lakedge Ave	BERKELEY VALE	Gregory Street	Emerald Place	1.5m wde path 1.5m wide path	Other Council Projects	483	\$120,719	2	\$4,000	\$124,719 \$124,690	90	10+
<u> </u>			ETTALONG BEACH		Broken Bay Road	1.5m wide path	Other Council Projects	469	\$120,090	2	\$6,000	\$123,363	90	10+
· · ·	126 1066	Lagoon St Steyne Road	SARATOGA	Springwood Street to opp Willaroo Rd, may inc retaining wall for majority	South side from HN82	1.5m wide path 1.5m wide path	Other Council Projects	460	\$115,000	4	\$6,000	\$123,363	91	10+
		Veron Road	UMINA BEACH	To HN227	From existing path Naroo Road	1.5m wide path	Other Council Projects	450	\$112,500	5	\$10,000	\$122,500	93	10+
	939 415	Brooke Ave	KILLARNEY VALE	Yangoora St	Hume Blvd	1.5m wide path	Other Council Projects	468	\$117,028	2	\$4,000	\$121,000	94	10+
	951	Avoca Drive	KINCUMBER	To Joolah Road	From Tilba Street (north side)	1.5m wide path	Other Council Projects	450	\$112,500	4	\$8.000	\$120,500	95	10+
	957	Priestley Parade	POINT CLARE	To Sunnyside Avenue	From Wendy Drive	1.5m wide path	Other Council Projects	430	\$107,500	6	\$12,000	\$119,500	96	10+
	929	Carmel Crescent	KARIONG	To Mitchell Drive	From Langford Drive (North side)	1.5m wide path	Other Council Projects	430	\$107,500	5	\$10,000	\$117,500	97	10+
	1060	Clarence Road	SPRINGFIELD	to Digny Rd inc K&G and drainage - Full length	from end of existing at bottom of the hill eastern side	1.5m wide path	Other Council Projects	450	\$112,500		\$0	\$112,500	98	10+
	1109	Davis Street	BOOKER BAY	Booker Bay Rd to Booker Bay Rd	Full length	1.5m wide path	Other Council Projects	450	\$112,500		\$0	\$112,500	99	10+
	1112	Excelsior Street	LISAROW	Railway Crescent	Cambourn Dr	1.5m wide path	Other Council Projects	450	\$112,500		\$0	\$112,500	100	10+
	178	Elabana Ave	CHAIN VALLEY BAY	Lloyd Ave	Scaysbrook Ave	1.5m wide path	Other Council Projects	432	\$107,880	2	\$4,000	\$111,880	101	10+
	430	Thomas Mitchell Road	KILLARNEY VALE	Robert Bourke Street	Eastern Road	1.5m wide path	Other Council Projects	425	\$106.375	2	\$4,000	\$110.375	102	10+
	122	Dwyer Street	NORTH GOSFORD	Mann Street	Henry Parry Drive	1.5m wide path	Other Council Projects	425	\$106,182	2	\$4,000	\$110,182	103	10+
	974	Avoca Drive	KINCUMBER	Ballarok Road	Empire Bay Dr - (Replace AC path)	1.5m wide path	Other Council Projects	440	\$110,000		\$0	\$110,000	104	10+
	1052	Greenfield Road	EMPIRE BAY	etion eastern side from Empire Bay Drive to Rosella Rd & H	Rickard Road	1.5m wide path	Other Council Projects	440	\$110,000		\$0	\$110,000	105	10+
	1096	Young Street	WEST GOSFORD	Donnison Street West - eastern side	Faunce Street West	1.5m wide path	Other Council Projects	440	\$110,000		\$0	\$110,000	106	10+
	191	Anita Ave	LAKE MUNMORAH	Hartog Ave	Terence Ave	1.5m wide path	Other Council Projects	421	\$105,329	2	\$4,000	\$109,329	107	10+
-	917	Terrigal Drive	TERRIGAL	Install new footpath along southern side to HN410/439	Install new footpath along southern side from HN394/397	1.5m wide path	Other Council Projects	380	\$95,000	7	\$14,000	\$109,000	108	10+
	590	Bruce Rd	BUFF POINT	Narambi Road	Buff Point Avenue	1.5m wide path	Other Council Projects	411	\$102,716	2	\$4,000	\$106,716	109	10+
	120	Wells Street	EAST GOSFORD	Susan Street	Wattle Street	1.5m wide path	Other Council Projects	407	\$101,796	2	\$4,000	\$105,796	110	10+
	651	Kerry Crescent	BERKELEY VALE	Gregory Street	Emerald Place	1.5m wide path	Other Council Projects	405	\$101,281	2	\$4,000	\$105,281	111	10+
-	1074	Beachcomber Parade	NORTH AVOCA	Lake Shore Dr	Full length - Bradleys Rd	1.5m wide path	Other Council Projects	420	\$105,000		\$0	\$105,000	112	10+
	1079	Flathead Road	ETTALONG	North and South	Infill Footpath - Various sections	1.5m wide path	Other Council Projects	420	\$105,000		\$0	\$105,000	113	10+
	876	Leppington St	WYONG	Warner Avenue	Panonia Road	1.5m wide path	Other Council Projects	402	\$100,515	2	\$4,000	\$104,515	114	10+
	648	Kerry Cr	BERKELEY VALE	Emerald Place	Gregory Street	1.5m wide path	Other Council Projects	396	\$98,912	2	\$4,000	\$102,912	115	10+
	1061	Henry Parry Drive	GOSFORD	and HN68 to meet current standards	lace/reconstruct existing on eastern side from Georgiana Ter	1.5m wide path	Other Council Projects	410	\$102,500		\$0	\$102,500	116	10+
	950	Faunce Street West	GOSFORD	To Batley Street North (2 sections 150m & 250m)	Infill missing sections - North side from Racecourse Road	1.5m wide path	Other Council Projects	400	\$100,000	1	\$2,000	\$102,000	117	10+
	332	Bottlebrush Drive	GLENNING VALLEY	Jacaranda Ave	Bundeena Road	1.5m wide path	Other Council Projects	391	\$97,813	2	\$4,000	\$101,813	118	10+
	656	Kerry Crescent	BERKELEY VALE	Jean Ave	Kurraba Parade	1.5m wide path	Other Council Projects	401	\$100,267	0	\$0	\$100.267	119	10+
	745	The Entrance Road	BATEAU BAY	Coleridge Road	Whalans Road	1.5m wide path	Other Council Projects	385	\$96,257	2	\$4,000	\$100,257	120	10+
	164	Ginganup Road	SUMMERLAND POINT	Government Road	Cams Blvd	1.5m wide path	Other Council Projects	385	\$96,194	2	\$4,000	\$100,194	121	10+
	664	Woolana Ave	HALEKULANI	Lilo Avenue	Ulana Avenue	1.5m wide path	Other Council Projects	385	\$96,185	2	\$4,000	\$100,185	122	10+
	864	The Entrance Road	BATEAU BAY	Whalans Road	Passage Road	1.5m wide path	Other Council Projects	385	\$96,136	2	\$4,000	\$100,136	123	10+
	967	McMasters Road	WOYWOY	Blackwall Road	Lake Road southern side	1.5m wide path	Other Council Projects	360	\$90.000	5	\$10,000	\$100.000	124	10+
	1001	Maidens Brush Road	WYOMING	Remove and replace	Maidens Brush Road - Fronting HN180 (Henry	1.5m wide path	Other Council Projects	400	\$100.000		\$0	\$100.000	125	10+
	1042	Blue Bell Drive	WAMBERAL	Pitt Road	Wairakei Rd inc Matawai Avenue prob East side	1.5m wide path	Other Council Projects	400	\$100.000		\$0	\$100,000	126	10+
-	395	Kerry Cres	BERKELEY VALE	Jubilee Parade	Jean Ave	1.5m wide path	Other Council Projects	383	\$95.747	2	\$4,000	\$99,747	127	10+
	992	Scenic Highway	TERRIGAL	Ash Street	Tiarri Crescent	1.5m wide path	Other Council Projects	380	\$95.000	2	\$4,000	\$99,000	128	10+
	759	Geoffrey Road	CHITTAWAY POINT	Geoffrey Road	Church Road	1.5m wide path	Other Council Projects	378	\$94,562	2	\$4,000	\$98,562	129	10+
	297	Stanley Street	KANWAL	Kaye Ave	Phylis Ave	1.5m wide path	Other Council Projects	376	\$93,918	2	\$4.000	\$97,918	130	10+
	1089	Glenrock Parade	KOOLEWONG	Koolewong Railway Station level crossing	Berala Avenue	1.5m wide path	Other Council Projects	390	\$97,500		\$0	\$97,500	131	10+
	824	Chittaway Road	OURIMBAH	Ourimbah Park	The Boulevarde	1.5m wide path	Other Council Projects	372	\$93.052	2	\$4.000	\$97,052	132	10+
	465	Moss Avenue	TOUKLEY	Yaralla Street	Moss Avenue	1.5m wide path	Other Council Projects	370	\$92,416	2	\$4,000	\$96,416	133	10+
	968	Booker Bay Road	BOOKER BAY	Biba Avenue	Opposite Flathead Road HN62	1.5m wide path	Other Council Projects	350	\$87,500	4	\$8,000	\$95,500	134	10+
	731	Elcora Road	LONG JETTY	Toowoon Bay Road	Anzac Road	1.5m wide path	Other Council Projects	365	\$91,167	2	\$4,000	\$95,167	135	10+
	979	Bogan Road	BOOKER BAY	Davis Street	Booker Bay Road (west side) missing gaps	1.5m wide path		340	\$85,000	5	\$10,000	\$95,000	136	10+
	201	Dianne Ave	LAKE MUNMORAH	Acacia Ave	Anita Ave	1.5m wide path	Other Council Projects	361	\$90.374	2	\$4,000	\$94,374	137	10+
	393	Bundilla Parade	BERKELEY VALE	Panorama Parade	Lakedge Ave	1.5m wide path	Other Council Projects	361	\$90,360	2	\$4,000	\$94,360	138	10+
	843	Van Stappen Road	WADALBA	Van Stappen Road	Orchid Way	1.5m wide path	Other Council Projects	360	\$90,076	2	\$4,000	\$94,076	139	10+
	502	Dudley Street	GOROKAN	Wallarah Road	Ocean View Road	1.5m wide path	Other Council Projects	360	\$90,032	2	\$4,000	\$94,032	140	10+
	638	Teraglin Drive	CHAIN VALLEY BAY	Teraglin Drive	Mulloway Road	1.5m wide path	Other Council Projects	357	\$89,207	2	\$4,000	\$93,207	141	10+
	895	Eve Street	NARARA	Belbowrie Ave	Full length, either side, from Maliwa Road	1.5m wide path	Other Council Projects	370	\$92,500	-	\$0	\$92,500	142	10+
	468	Mildon Rd	TUGGERAH	Pacific Highway	Gavenlock Road	1.5m wide path	Other Council Projects	353	\$88,256	2	\$4,000	\$92,256	143	10+
	865	The Entrance Road	BATEAU BAY	Passage Road	Coleridge Road	1.5m wide path	Other Council Projects	351	\$87,703	2	\$4,000	\$91,703	144	10+
	885	Bounty Hill Road	MACMASTERS BEACH	Tudibaring Park, and access to MacMasters Beach	The Scenic Road to Tudibaring Park, and access to	1.5m wide path	Other Council Projects	365	\$91,250		\$0	\$91,250	145	10+
-	665	Wyong Road	KILLARNEY VALE	Wyong Road	Cornish Avenue	1.5m wide path	Other Council Projects	347	\$86,665	2	\$4,000	\$90,665	146	10+
	354	Swadling Street	LONG JETTY	Watkins Street	Lindsay Street	1.5m wide path	Other Council Projects	346	\$86,395	2	\$4,000	\$90,395	147	10+
	127	Uligandi St	ETTALONG BEACH	Springwood Street	Barrenjoey Road	1.5m wide path	Other Council Projects	342	\$85,503	2	\$4,000	\$89,503	148	10+
	552	Queens Rd	LAKE MUNMORAH	Anita Avenue	Acada Avenue	1.5m wide path	Other Council Projects	341	\$85,169	2	\$4,000	\$89,169	149	10+
	804	Westbrook Parade	GOROKAN	Westbrook Parade	Coraldeen Ave	1.5m wide path	Other Council Projects	339	\$84.851	2	\$4,000	\$88,851	150	10+
	119	Moorah Ave/Orana Ave	LONG JETTY	Eloora Road	Currawong Street	1.5m wide path	Other Council Projects	338	\$84,483	2	\$4,000	\$88,483	151	10+
	922	Charles Kay Drive	TERRIGAL	Charles Kay Drive - Footpath 350m from upper	Charles Kay Drive - Footpath 350m from upper	1.5m wide path	Other Council Projects	350	\$87,500	-	\$0	\$87,500	152	10+
	889	Koorabel Avenue	COPACABANA	Full length, south side	Full length, south side	1.5m wide path	Other Council Projects	350	\$87,500		\$0	\$87,500	153	10+
			ETTALONG	Infill on northern side between Springwood St	Barrenjoey Rd exc K&G	1.5m wide path	Other Council Projects	350	\$87,500		\$0	\$87,500	154	10+
	1048	Palm Street			Infill between existing from HN152	1.5m wide path	Other Council Projects	350	\$87,500		\$0	\$87,500	155	10+
-	1048	Palm Street Railway Street	WOYWOY	HN110 on north western side							\$4,000		156	10+
	1071			HN110 on north western side Swan Ave	Western End Of Victoria Street	1.5m wide path	Other Council Projects	332	\$82,927		\$4,000	\$86,927		
	1071 286	Railway Street	WOY WOY NORAH HEAD		Western End Of Victoria Street	1.5m wide path	Other Council Projects Other Council Projects	332 327	\$82,927 \$81,684	2	\$4,000 \$4,000	\$86,927 \$85,684	156	
	1071 286 176	Railway Street Victoria St	WOY WOY NORAH HEAD CHAIN VALLEY BAY	Swan Ave		1.5m wide path 1.5m wide path		327	\$81,684	2	\$4,000	\$85,684	157	10+
-	1071 286 176 428	Railway Street Victoria St Lloyd Ave Sturt Street	WOY WOY NORAH HEAD	Swan Ave Ivy Ave Brooke Ave	Western End Of Victoria Street Bridge Ave Flinders Ave	1.5m wide path 1.5m wide path 1.5m wide path	Other Council Projects Other Council Projects	327 320		2 2 2 2 2 2 2 2 2 2 2 2 2 2 2 2 2 2 2 2			157 158	10+
	1071 286 176 428 172	Railway Street Victoria St Lloyd Ave Sturt Street Cams Blvd	WOY WOY NORAH HEAD CHAIN VALLEY BAY KILLARNEY VALE SUMMERLAND POINT	Swan Ave hy Ave Brooke Ave Cudgee Ave	Western End Of Victoria Street Bridge Ave Filnders Ave Kultaroo Road	1.5m wide path 1.5m wide path 1.5m wide path 1.5m wide path	Other Council Projects Other Council Projects Other Council Projects	327 320 319	\$81,684 \$80,071 \$79,803	2 2 2 2 2	\$4,000 \$4,000 \$4,000	\$85,684 \$84,071 \$83,803	157 158 159	10+ 10+ 10+
	1071 286 176 428 172 204	Railway Street Victoria St Lloyd Ave Sturt Street	WOY WOY NORAH HEAD CHAIN VALLEY BAY KILLARNEY VALE	Swan Ave Ivy Ave Brooke Ave	Western End Of Victoria Street Bridge Ave Flinders Ave	1.5m wide path 1.5m wide path 1.5m wide path	Other Council Projects Other Council Projects Other Council Projects	327 320	\$81,684 \$80,071	2 2 2 2 2 2 2	\$4,000 \$4,000	\$85,684 \$84,071	157 158	10+
-	1071 286 176 428 172 204 613	Railway Street Victoria St Lloyd Ave Sturt Street Cams Blvd Weemala Street Ocean Parade	WOYWOY NORAH HEAD CHAIN VALLEY BAY KILLARNEY VALE SUMMERLAND POINT BUDGEWOI BLUE BAY	Swan Ave hy Ave Booke Ave Cudgee Ave Lake Street Boondia Road	Western End Cf Victoria Street Bridge Ave Finders Ave Kultaroo Road Namiga Drive Ocean Parade	1.5m wide path 1.5m wide path 1.5m wide path 1.5m wide path 1.5m wide path 1.5m wide path	Other Council Projects Other Council Projects Other Council Projects Other Council Projects Other Council Projects	327 320 319 319 317	\$81,684 \$80,071 \$79,803 \$79,650 \$79,334	2 2 2 2 2 2 2 2 2	\$4,000 \$4,000 \$4,000 \$4,000 \$4,000	\$85,684 \$84,071 \$83,803 \$83,650 \$83,334	157 158 159 160 161	10+ 10+ 10+ 10+ 10+ 10+
- - - - - - - - - - -	1071 286 176 428 172 204 613 397	Railway Street Victoria St Lloyd Ave Sturt Street Cams Bivd Weemala Street	WOYWOY NORAH HEAD CHAIN VALLEY BAY KILLAPNEY VALE SUMMERLAND POINT BUDGEWOI	Swan Ave by Ave Booke Ave Cudgee Ave Lake Street Boondia Road Greenwood Ave	Western End Of Victoria Street Bridge Ave Filinders Ave Kullaron Road Nannigal Drive	1.5m wide path 1.5m wide path 1.5m wide path 1.5m wide path 1.5m wide path	Other Council Projects Other Council Projects Other Council Projects Other Council Projects	327 320 319 319	\$81,684 \$80,071 \$79,803 \$79,650	2 2 2 2 2 2 2 2 2 2 2 2 2 2	\$4,000 \$4,000 \$4,000 \$4,000 \$4,000	\$85,684 \$84,071 \$83,803 \$83,650 \$83,334 \$82,469	157 158 159 160 161 162	10+ 10+ 10+ 10+
-	1071 286 176 428 172 204 613 397 170	Railway Street Victoria St Lloyd Ave Sturt Street Cams Blvd Weemala Street Ocean Parade Kilkenny Parade Cams Blvd	WOYWOY NORAH HEAD CHAIN VALLEY BAY KILLARNEY VALE SUMMERLAND POINT BUDGEWOI BLUE BAY BERKELEY VALE SUMMERLAND POINT	Swan Ave hy Are Booke Ave Cudgee Ave Lake Street Boondlia Rad Greenwood Ave Birrabang Are	Westem End of Victoria Street Bridge Ave Finders Ave Kultaro Road Namigal Othe Ocean Parade Jaunie Ces Indra Ave	1.5m wide path 1.5m wide path 1.5m wide path 1.5m wide path 1.5m wide path 1.5m wide path 1.5m wide path	Other Council Projects Other Council Projects Other Council Projects Other Council Projects Other Council Projects Other Council Projects Other Council Projects	327 320 319 319 317 314 313	\$81,684 \$80,071 \$79,803 \$79,650 \$79,334 \$78,469 \$78,469 \$78,311	2 2 2 2 2 2 2 2 2 2 2 2 2 2 2 2 2 2 2	\$4,000 \$4,000 \$4,000 \$4,000 \$4,000 \$4,000 \$4,000	\$85,684 \$84,071 \$83,803 \$83,650 \$83,334 \$82,469 \$82,311	157 158 159 160 161 162 163	10+ 10+ 10+ 10+ 10+ 10+ 10+
· · · · · · ·	1071 286 176 428 172 204 613 397 170 153	Railway Street Victoria St Lioyd Ave Sturt Street Cama Bivd Weemala Street Ocean Parade Kilkenny Parade Cama Bivd Paraweena Road	WOYWOY NORAH HEAD CHAIN VALLEY BAY KILLARNEY VALE SUMMERLAND POINT BLIDGEWOI BLIDE BAY BERKELEY VALE SUMMERLAND POINT GWANDALAN	Swan Ave by Ave Brooke Ave Cudgee Are Lake Street Bonodia Road Greenwood Ave Birrabung Ave Kananga Drive	Western End Of Victoria Street Bridga Av Filoders Ave Kutarico Road Namiga Ohre Ocean Parade Jaannie Oces India Ave Goorawin Street	1.5m wide path 1.5m wide path	Other Council Projects Other Council Projects Other Council Projects Other Council Projects Other Council Projects Other Council Projects Other Council Projects	327 320 319 319 317 314 313 311	\$81,684 \$80,071 \$79,803 \$79,650 \$79,334 \$78,469 \$78,311 \$77,844	2 2 2 2 2 2 2 2 2 2 2 2 2 2 2 2 2	\$4,000 \$4,000 \$4,000 \$4,000 \$4,000 \$4,000 \$4,000 \$4,000	\$85,684 \$84,071 \$83,803 \$83,650 \$83,334 \$82,469 \$82,311 \$81,844	157 158 159 160 161 162 163 164	10+ 10+ 10+ 10+ 10+ 10+ 10+ 10+
• • • • • • • • • • • • • • • • • • •	1071 286 176 428 172 204 613 397 170 153 713	Railway Street Victoria St Lioyd Ave Sturt Street Came Bvd Weemala Street Ocean Parade Kilkenny Parade Came Bvd Paraweena Road Lakedge Ave	WOYWOY NORAH HEAD CHAIN VALLEY BAY KILLARNEY VALE SUMMERLAND POINT BUDGEWOI BLUE BAY BERKELEY VALE SUMMERLAND POINT	Swan Ave hy Are Booke Ave Cudgee Ave Lake Street Boondlia Rad Greenwood Ave Birrabang Are	Western End Of Victoria Street Bridge Ave Filoders Ave Kuttaro Road Nannigal Drive Ocean Parade Jeannie Cires Indra Ave Gooraam Street Lakedge Ave	1.5m wide path 1.5m wide path 1.5m wide path 1.5m wide path 1.5m wide path 1.5m wide path 1.5m wide path	Other Council Projects Other Council Projects Other Council Projects Other Council Projects Other Council Projects Other Council Projects Other Council Projects	327 320 319 319 317 314 313	\$81,684 \$80,071 \$79,803 \$79,650 \$79,334 \$78,469 \$78,469 \$78,311	2 2 2 2 2 2 2 2 2 2 2 2 2 2 2 2 2 2 2	\$4,000 \$4,000 \$4,000 \$4,000 \$4,000 \$4,000 \$4,000	\$85,684 \$84,071 \$83,803 \$83,650 \$83,334 \$82,469 \$82,311	157 158 159 160 161 162 163	10+ 10+ 10+ 10+ 10+ 10+ 10+
	1071 286 176 428 172 204 613 397 170 153 713 1056	Railway Street Victoria St Lloyd Ave Sturt Street Came Brvd Weemala Street Ocean Parade Kilkenny Parade Cama Bivd Paraweena Road Lakedge Ave Algona Avenue	WOYWOY NORAH HEAD CHAIN VALLEY BAY KILLARNEY VALE SUMMERLAND POINT BUDGEWOI BUJE BAY BERKELEY VALE SUMMERLAND POINT GWANDALAN BERKELEY VALE KINCUMBER	Swan Ave by Ave Brooke Ave Cudgee Ave Lake Street Bondia Road Greenwood Ave Birabang Ave Kananga Drive Shanon Parade Seabreste Avenue	Western End Of Victoria Street Bridga Ave Finders Ave Kalaroo Road Namiga Ohre Ocean Parade Jaannie Oces India Ave Goorawin Street Lakedge Ave Full length, ether skie, from Avoca Drive to	1.5m wide path 1.5m wide path	Other Council Projects Other Council Projects	327 320 319 319 317 314 313 311 311 325	\$81,684 \$80,071 \$79,650 \$79,334 \$78,469 \$78,311 \$77,844 \$77,771 \$81,250	2 2 2 2 2 2 2 2 2 2 2 2 2 2 2 2 2 2	\$4,000 \$4,000 \$4,000 \$4,000 \$4,000 \$4,000 \$4,000 \$4,000 \$4,000 \$4,000 \$4,000	\$85,684 \$84,071 \$83,803 \$83,650 \$83,334 \$82,469 \$82,311 \$81,844 \$81,771 \$81,250	157 158 159 160 161 162 163 164 165 166	10+ 10+ 10+ 10+ 10+ 10+ 10+ 10+ 10+ 10+
	1071 286 176 428 172 204 613 397 170 153 713	Railway Street Victoria St Lioyd Ave Sturt Street Came Bvd Weemala Street Ocean Parade Kilkenny Parade Came Bvd Paraweena Road Lakedge Ave	WOYWOY NORAH HEAD CHAIN VALLEY BAY KILLARHEY YALE SUMMERLAND POINT BLUE BAY BERRELEY VALE SUMMERLAND POINT GWINIDALAN BERRELEY VALE	Swan Ave hy Are Booke Ave Cudgee Ave Lake Steet Boondlia Rand Greenwood Ave Birrabang Are Kananga Drive Shannon Parade	Western End Of Victoria Street Bridge Ave Filoders Ave Kuttaro Road Nannigal Drive Ocean Parade Jeannie Cires Indra Ave Gooraam Street Lakedge Ave	1.5m wide path 1.5m wide path	Other Council Projects Other Council Projects	327 320 319 319 317 314 313 311 311	\$81,684 \$80,071 \$79,603 \$79,550 \$79,334 \$78,469 \$78,311 \$77,644 \$77,771	2 2 2 2 2 2 2 2 2 2 2 2 2 2 2 2 2 2 2	\$4,000 \$4,000 \$4,000 \$4,000 \$4,000 \$4,000 \$4,000 \$4,000 \$4,000	\$85,684 \$84,071 \$83,803 \$83,850 \$83,334 \$82,469 \$82,311 \$81,844 \$81,771	157 158 159 160 161 162 163 164 165	10+ 10+ 10+ 10+ 10+ 10+ 10+ 10+ 10+

Wook Prozy O Read Name Socie Name To - 286 Victoria Am TOUNLEY Height Statu - 285 Victoria Am TOUNLEY Height Statu - 276 Parton Stay Read LONA JETTY Waterin Statu - 726 Parton Statu CAST COSPERD Motion Statu - 726 Sherig Vesch COSPERD Motion Statu - 726 Sherig Vesch Post Cluster Partona Anzeroa - 724 Sherig Vesch Partona Anzeroa Partona Anzeroa - 724 Anzoa Dine KNUMAL Partona Anzeroa - 728 Readiconter Frande TOUNLEY Louisana Read - 728 Readiconter Frande TOUNLEY Louisana Read - 729 Parton Hybridy HAMANIAL Waterona Read - 729 Partona Shered TOUNLEY Louisana Read - 729 Partonasha TOUNLEY Louisana R	Fices Geoffrey Read Crossingham Siteet Nvana St Onarnhaven Avenue Brougham Steet (mili) Brinbane Water Drive	1.5m wide path 1.5m wide path 1.5m wide path 1.5m wide path	Other Council Projects Other Council Projects	Length 309 308	Total Length Cost \$77,167 \$77.055	No. of Kerb Ramps 2	Kerb Ramp Cost \$4,000	Total Cost \$81,167	Cost_Rank	Year
	Crossingham Street Nivana St Charmhaven Avenue Brougham Street (infil)	1.5m wide path 1.5m wide path				2				
St. Toosen Bay Read LONK JETTY Waters 9. - 755 Pack Flyphay CHARRAVEN Jety Annue - 1024 Stort Street POINT CLARE HING End of road - 1024 Stort Street POINT CLARE HING End of road - 1024 Stort Street POINT CLARE HING End of road - 1024 Stort Street Packana Aveua Stort Street - 1024 Stort Stort Street Packana Aveua Stort Stort Street - 1024 Stort S	Nivana St Charmhaven Avenue Brougham Street (infili)	1.5m wide path	Other Council Projects	308					169	10+
	Charmhaven Avenue Brougham Street (infili)		Others Council Designate	307		2	\$4,000 \$4.000	\$81,055 \$80,690	170	10+
- 989 Altrop Street POST COSPORD Cobug Street - 1924 Street Street POST CLARE HIGE for fraad - 1916 Orambare Ave Bellerus Street Bellerus Street - 924 Aroca Dire KINCARES Histal Zections In H28 - 803 Westroand Prazide COLVERY Dollery Street - 803 Westroand Prazide COLVERY Dollery Street - 808 Palor Street ColVERY Dollery Street - 808 Watroonga Rd KANWAL Watroonga Rd KANWAL - 809 Pactor Hybray HAAL N1 TERRACE Crasige Avenue - 804 Pactor Hybray Mathewall Crasige Avenue - 804 First Ave TOURLY Lacoad Ave - 804 Adop Street ColVERY VALE Lacoad Ave - 810 Garaade Street ColVERY VALE Lacoad Ave - 910 Contamad Street	Brougham Street (infil)	1.5m wide path	Other Council Projects Other Council Projects	307	\$76,690 \$76,555	2	\$4,000	\$80,690	171	10+
1024 Sord Sheet FORT CLARE HOR End of setting - 744 Stept Meach Or Stept LY EACH Betrue Sheet - 754 Stept Meach Or Stept Meach Or Persona Avenue - 554 Avoca Drive NRXUMBER Install Zectorias In Y428 - 658 Pactor Hybray HAM IT TERRACE Louisiana Read - 752 Polick Avenue TACOMA Avenue Read - 752 Polick Avenue TACOMA Avenue Read - 639 Pactor Hybray HAM IT TERRACE Louisiana Read - 639 Pactor Hybray HAM IT TERRACE Orage Avenue - 761 Lobay B Matricorga Re Matricorga Re - 764 Avenue ReACH Orage Avenue Orage Avenue - 764 Avenue ReACH Orage Avenue Orage Avenue - 764 Avenue ReACH Orage Avenue Orage Avenue - 764 Avenue ReACH Orage Avenue		1.5m wide path	Other Council Projects	300	\$80,000		\$0,000	\$80,555	172	10+
		1.5m wide path	Other Council Projects	320	\$80,000		\$0 \$0	\$80,000	173	10+
Image: state in the image of the i		1.5m wide path		304	\$75,959	2	\$4,000	\$79,959	174	10+
isol Avoca Dire (RINCUMBER Install 2 sections to PK28 - 803 Westroomer Prande CORKVAN Durleigh Stret - 828 Pactic Inghawy TAXOMA Jensen Road - 828 Pactic Inghawy TAXOMA Jensen Road - 829 Watroonga Rd KAWWAL Watroonga Rd KAWWAL - 829 Watroonga Rd KAWWAL Pacro Road Pacro Road - 829 Watroonga Rd KAWWAL Pacro Road Pacro Road - 829 Pactor Road Crigger Avenue Crigger Avenue Lakedge Avenue - 840 Batt Avenue Collary Pactor Road Collary Road Collary Road - 840 Batt Avenue Batt Avenue Collary Road Collary Road Collary Road - 841 Collary Road	Kirrang Street Charmhaven Ave	1.5m wide path	Other Council Projects	303	\$75,838	2	\$4,000	\$79,838	175	10+
Bits Westbrock Pleases CORCIVAL Duding Steel - 268 Beachcomber Plande TOURLEY Duding Steel - 752 Pelock Avenue TACOMA Junisana Boad - 751 Lindrag Sta WahNERVALE Catage Avenue - 751 Lindrag Sta WahNERVALE Lindrag Sta Sparts Road - 849 Rakedpa Ave DEREITEY Val.E Lindrag Avenue Sparts Road - 849 Chitanay Road CHTTAWAYE BAV Chitanay Road Contartawen Street - 849 Chitanay Road CHTTAWAYE BAV Lindrag Road Cult Tawayen Street - 327 Chitanay Road CHTTAWAYE BAV Lindrag Road Cult Avenue - 338 Chitanay Road CHTTAWAYE BAV L	Install 2 sections from Island View Drive	1.5m wide path		310	\$77,500	1	\$2,000	\$79,500	176	10+
- Beachcomber Plande TOURLEY Durleigh Street - 853 Pecker Highway TACOMA Jensen Road - 853 Pecker Highway TACOMA Jensen Road - 829 Wahroonga Rd KANWAL Waroonga Rd - 828 Wahroonga Rd KANWAL Pearos Road - 828 Wahroonga Rd KANWAL Pearos Road - 829 Pecker Hybway HABL MY TERACE Conge Avenue - 829 Finst Ave TOURLEY Leonard Ave - 849 Finst Ave TOURLEY Lakedge Ave - 843 Advo Street Commout Read Commout Read - 845 Advo Street Commout Read Commout Read Commout Read - 840 Contract Read Contract Read Contract Read Contract Read - 841 Sandper Paor Critter Read Contract Read Contract Read - 852 Sandpe Paor <td>Westbrook Parade</td> <td>1.5m wide path</td> <td>Other Council Projects</td> <td>301</td> <td>\$75.374</td> <td>2</td> <td>\$4,000</td> <td>\$79,374</td> <td>178</td> <td>10+</td>	Westbrook Parade	1.5m wide path	Other Council Projects	301	\$75.374	2	\$4,000	\$79,374	178	10+
	Crown Street	1.5m wide path		301	\$75,255	2	\$4,000	\$79,255	179	10+
- Police Avenue TACOMA Jensen Road - 829 Wahroonga Rd KANWAL Watroonga Rd - 828 Wahroonga Rd KANWAL Pearce Road - 828 Wahroonga Rd KANWAL Pearce Road - 829 Prefic Hybnay HAUL NT TERRACE Conge Avenue - 249 First Ave TOURLEY Lonard Ave - 840 Lakedge Ave BERRELEY VALE Lakedge Ave - 843 Atho Street Constraint Read Constraint Read - 919 Charmay Read Constraint Read Constraint Read - 310 Lomands Tor WATAVOBB Nothcord Avenue - 320 Charmay Read ChartRAVA BAY Lakedge Ave - 310 Lomands Tor WATAVOBB Nothcord Avenue - 310 Lomands Tor WATAVOBB Nothcord Avenue - 834 Sparks Road WOCNGARARH Haman Road WOCNGARARH	Pacific Highway	1.5m wide path	Other Council Projects	300	\$75.040	2	\$4,000	\$79,040	180	10+
Image: space in the space of the s	Polick Avenue	1.5m wide path	Other Council Projects	300	\$75,015	2	\$4,000	\$79,015	181	10+
	Wahroonga Rd	1.5m wide path	Other Council Projects	300	\$75.012	2	\$4.000	\$79.012	182	10+
	Wahroonga Rd	1.5m wide path	Other Council Projects	300	\$75.008	2	\$4,000	\$79,008	183	10+
- 781 Lindsy S1 WARNERVALE Link To Spark Road - 246 First Ave TOURLEY Leonard Ave - 645 Annol Street CANTON BEACH Consingham Street - 645 Annol Street CUMPREAVE Lakedge Ave - 651 Grammaven Ave CHARRHAVEN Charmhaven Ave - 511 Gramwen Street BUFF POINT Existing at H03 and H04 at end of old exac - 633 Categr Diva WATANOBB Northoot Avenue - 232 Chittaway Road CHITAWY FBAY Lakedge Ave - 310 Lomandra Tce HAALWY FBAY Lakedge Ave - 237 Tall Timben Road KINGPISHER SHORES Kanoaba Ave - 514 Gorokan Drive LAKE HAVEN Duham Road - 167 Illawong Road SUMMERLAND POINT Muraban Road - 989 Lynneth Dressent EAST GOSFORD Well Ston assent side - 991 Lynneth Dressent EQUINKING Point Avenue - 993 Lynneth Dressent EQUINKING From Koelweng Ralwy Stato - 1905 Giernosc Parade KOQLEWONG From Koelw	Lousiana Road	1.5m wide path	Other Council Projects	300	\$75,003	2	\$4,000	\$79,003	184	10+
- 249 First.ive TOURLEY Leonad Ave - 840 Likedop Ave BERRELYVALE Lakadop Ave - 840 Likedop Ave CANTCM BEACH Cossingham Steet - 819 Charmhaven Ave Charmhaven Ave - 511 Giraneen Street BUFF POINT Mäingtan Way - 689 Sandpiper Pisco GREEN POINT Existing at NS3 and HSA at end of uid e sac - 322 Chittaway Road CHITTAWAY BAY Lakadog Ave - 328 Chittaway Road KINGFISHER SHORES Kancola Ave - 574 Gorokan Drive LAKE HAVEN Duham Road - 1071 Bianong Road SUMAWERAL Existing ath HAV29 - 1015 Maina Road SUMA	Aldenham Road	1.5m wide path	Other Council Projects	300	\$74,919	2	\$4,000	\$78,919	185	10+
	Fravent Street	1.5m wide path		295	\$73,827	2	\$4,000	\$77,827	186	10+
- 458 Athol Street CANTON BEACH Consentations Neet - 819 Charnhaven Ave Chardbankepin Charnhaven Ave - 511 Graveen Street BUFF FOINT Millington Way - 809 Sandper Place GREEN POINT Existing at NS3 and HGA at end of uid e sac - 322 Chittaway Road CHITTAWAY BAY Detention Manual - 328 Chittaway Road CHITTAWAY BAY Lakedge Ave - 328 Chittaway Road CHITTAWAY BAY Lakedge Ave - 329 Chittaway Road KINGFINSER SHORES Kancola Ave - 574 Gorokan Drive LARE HAVEN Dutham Road - 167 Itaway Road SUMMELLAND POINT Mustaban Road - 1693 Lynnefit Crescont EAST GOS/GO Wei Stone astern side - 1025 Greinock Parade KOOCNARSAL Existing path at HX29 - 1025 Greinock Parade KOOCNARSAL Hittawat Road	Bundila Parade	1.5m wide path		295	\$73,656	2	\$4,000	\$77,656	187	10+
- 819 Charmhere Are CH4RBHAVEN Charmhere Are - 511 Gravesen Strett BUEF POINT Millington Way - 809 Sandpiger Place GREEN POINT Existing at Ht03 and Ht04 at end of uld exac - 922 Chittaway Rbad OHTT MAY RbaY Existing at end of uld exac - 938 Chittaway Rbad OHTT MAY RbaY Labedge Ave - 310 Lonanda Tce HAMLIN TERRACE Hearty Rd - 834 Sparks Road WOONGARBAH Havestha Road - 927 Tal Timbers Read KIKGPISHER SHORES Karoota Are - 939 Lynnete Orescent EAST GOSPOD Well 3 con assens ender - 939 Lynnete Orescent EAST GOSPOD Well 3 con assens ender - 1015 Mitras Road TERRGAL HN04 - 1027 Telpas Strett BOOKRE RAY Boarder Bay Road - 1035 Giernode Parade KOOLEY Boanare Bay Road - <td>Hargraves Street</td> <td>1.5m wide path</td> <td>Other Council Projects</td> <td>294</td> <td>\$73,615</td> <td>2</td> <td>\$4,000</td> <td>\$77,615</td> <td>188</td> <td>10+</td>	Hargraves Street	1.5m wide path	Other Council Projects	294	\$73,615	2	\$4,000	\$77,615	188	10+
- S11 Graveen Steet BUFF POINT Milington Way - 899 Sandper Place GREEN POINT Existing at NS3 and HGA at end of ould e sac - 227 Chittaway Road CHITTAWAY BAY Detron Road - 328 Chittaway Road CHITTAWAY BAY Lakedge Are - 328 Chittaway Road CHITTAWAY BAY Lakedge Are - 329 Chittaway Road CHITTAWAY BAY Lakedge Are - 329 Chittaway Road WOONGARBAH Hamshin Road - 327 Tai Timben Road SUMMELLAND POINT Mustaban Road - 167 Iliaong Road SUMMELLAND POINT Mustaban Road - 167 Iliaong Road SUMMELLAND POINT Mustaban Road - 1015 Milara Road Tesneg Art NSR Board and HOA - 1027 Telopea Steet BOOKER BAY Booker Bay Road - 1025 Geronck Parade KOOLNOLS From Kookerseng Rahway Staton -	Charmhaven Ave	1.5m wide path	Other Council Projects	302	\$75.555	1	\$2,000	\$77,555	189	10+
	Kula Close	1.5m wide path	Other Council Projects	294	\$73,550	2	\$4,000	\$77,550	190	10+
- 327 Chittaway Poad OHITTAWAY BAY Oberon Read - 663 Carey Drive WATANOBB Northcott Arenue - 326 Chittaway Road OHITTAWAY BAY Lakedge Are - 310 Lomandra Tce HAM, NI TERRACE Hamiyn Ra - 327 Tai Timben Road WOONDARRAH Hawath Road - 527 Gorokan Drive LARE HAVEN Durham Road - 167 Bizong Road SUMBELIAND POINT Mutama Road - 880 Angus Arenue WYOMING b Deat end - 893 Lynnefit Crescont EAST GOS/GOD Wei St on eastern side - 1015 Mitara Road TERRGAL Existing pain at HA29 - 1023 Telepea Street BOOKER BAY Booker Bay Road - 1025 Geronock Parade KOOLNOVA Bachwall Road schooker galaway Staton - 1029 Frient Room Statue Road MOYWOY Bachanal Road schooker galaway Staton	Full length from James Sea Drive	1.5m wide path	Other Council Projects	310	\$77,500		50	\$77,500	191	10+
- 683 Cately Drive WATANOBBI Northood Avenue - 336 Chittaway Road OHTTAMAY BAY Lakedge Ave - 310 Lonanda Toe HAM, WI TERRACE Hamiyn Road - 834 Sparks Road WOO'NGARRAH Hawatha Road - 827 Tal Timbers Road KINGPISHER SHORES Karoola Ave - 846 Sparks Arenue UVAN No Untam Road - 874 Gooraka Drive LAKE HAVEN Dutham Road - 860 Angue Avenue WONNING b Dead end - 863 Alinga Drive WAMBERAL Existing path at HV29 - 1015 Mitrae Road TERRGAL HIN4 - 1027 Telopea Street BOURLEY Leonard Ave - 1035 Glennox-Parade KOOLEWONG From Koolewong Raving Staton - 1043 Shelly Bach Rd SUMMERLAND POINT Summeriand Point Recreastion Reserve - 1053 Glennox-Parade </td <td>Aston Wilde Ave</td> <td>1.5m wide path</td> <td>Other Council Projects</td> <td>293</td> <td>\$73,183</td> <td>2</td> <td>\$4,000</td> <td>\$77,183</td> <td>192</td> <td>10+</td>	Aston Wilde Ave	1.5m wide path	Other Council Projects	293	\$73,183	2	\$4,000	\$77,183	192	10+
- 328 Chittawy Road OHTTAWAY BAY Lakege Are - 310 Lomanda Tee HAM, WI TERRACE Hamdyn Road - 834 Sparks Road WOONGARRAH Hawath Road - 257 Tal Timbers Road WIONGARRAH Hawath Road - 167 Baoong Road SUMMELAUND POINT Musban Road - 167 Baoong Road SUMMELAUND POINT Musban Road - 880 Angus Avenue WYOMING b Dead end - 898 Adinga Drive WAMERAL Existing pain at HX39 - 1015 Mitara Road TERRGAL H104 - 1022 Telopes Street BOCKER IAY Booker Bay Road - 1035 Genoxib Parade KOUNDAG Frank Konewang Raiway Staton - 1039 Frank Road KOUNDAG Bata Bay Road - 1039 Frank Road SUMMERLAUND POINT Summetarden Point Road - 1031 Sumbart Road Road <t< td=""><td>Hasluck Drive</td><td>1.5m wide path</td><td>Other Council Projects</td><td>291</td><td>\$72,766</td><td>2</td><td>\$4,000</td><td>\$76,766</td><td>193</td><td>10+</td></t<>	Hasluck Drive	1.5m wide path	Other Council Projects	291	\$72,766	2	\$4,000	\$76,766	193	10+
- 310 Lonanda Toe HAIL YI TERRACE Hampin PB - 834 Sparks Road WOO'NGARRH Hampin PB - 257 Tal Timben Road KINGPISHER SHORES Karoola Are - 1574 Goorkan Drive LARE HWEN Durham Road - 167 Illawong Road SUMMERLAND POINT Musban Road - 860 Angus Avenue WO'NING De Dead end - 863 Angus Avenue WO'NING De Dead end - 988 Adinga Drive WAMBERAL Existing path at HV29 - 1015 Mitras Road TERRGAL HIN4 - 1027 Telopes Street BOURER V Boorker Bay Road - 1035 Glennox-Parade KOOLEWONG From Koolewong Rawy Station - 1045 Faranil Road WOYWOY Blackwall Road actobs Buye Road - 412 Recristion Reserve SUMMERLAND POINT Summeriand Point Recreasion Reserve - 1039 <t< td=""><td>Aston Wilde Ave</td><td>1.5m wide path</td><td>Other Council Projects</td><td>291</td><td>\$72,657</td><td>2</td><td>\$4,000</td><td>\$76,657</td><td>194</td><td>10+</td></t<>	Aston Wilde Ave	1.5m wide path	Other Council Projects	291	\$72,657	2	\$4,000	\$76,657	194	10+
Bit Sparks Read WOONGARRAH Hearding Road 227 Tai Timbers Road KING/Fister SHORES Naroola Are 197 Baroong Road SUMMERLAND POINT Murban Road 197 Baroong Road SUMMERLAND POINT Murban Road 880 Argus Avenue WYOMING b Dead end 988 Adinga Drive WAMBERAL Existing pain at H239 1015 Maran Road TERRGAL H104 1022 Telopes Street BOCKER RAY Booker Bay Road 1023 Feins Aventhere Street TOUINLEY Leonad Ave 248 First Aventhere Street TOUINLEY Leonad Ave 309 Frank Road Raw Station WOYWOY Blackwait Road acrioss Burge Road - 451 Sinty Beach Rd SHLLY DELACH Bateus Bay Road - 153 Gentaven Avenue BATELY DELACH Bateus Bay Road - 154 Desine Road WOYWOY Blackwait Road acrioss Burge Road - 151 Fore Road MACMASTERS EBACH T	Lakewood Drive	1.5m wide path	Other Council Projects	289	\$72,326	2	\$4,000	\$76,326	195	10+
- 257 Tail Timbers Read KINCPISHER SHORES Kanoba Are - 574 Gookan Drive LAKE MVEN Durham Road - 167 Illaworg Road SUMMERLAND POINT Muraban Road - 880 Argue Arence WYOMING D. Dead end - 880 Argue Arence WYOMING D. Dead end - 893 Lynnetic Orescent EAST GOSPORD Well Ston eastern side - 1015 Mitrae Road TERRGAL HIND4 - 1027 Tropes Street BOOKER BAY Booker Bay Road - 1035 Giernock Parade KOOLEWONG From Kooleworg Radwerd State - 1039 Fanal Road WOYWOY Blackwall Road colone Reve - 1039 Fanali Road WOYWOY Blackwall Road colone Reve - 451 Shrigh Beach Rd SHELLY DEACH Behau Bay Road - 754 Creethiven Avenue WOVWOY Blackwall Road colone Rose - 153	Sparks Road	1.5m wide path		302	\$75,530	0	\$0	\$75,530	196	10+
574 Gonkan Drive LARE HWEN Duhan Road 197 Barong Road SUMMELLANP POINT Munaban Road 880 Argin Avenue WYOMING Exel End Softward 983 Lynnelt Dresont EAST GOS/GOD Well Si on eastern side 988 Aidinga Drive WAMERAL Existing pain and HV29 1015 Mitara Road TERRGAL Existing pain and HV29 1015 Telopea Street BOCKER RAY Booker Bay Read 1012 Telopea Street BOCKER RAY Booker Bay Read 248 Finst AverFeel Street TOURLEY Leonard Ave 910 Bacination Reasone WCYWOY Blackwall Road across Burge Read - 411 Summeliant Point Recadulo Reasone WCYWOY Blackwall Road across Burge Read - 451 Shely Beach Rad SHELLYDE ZAH Beata Bay Road - 451 Shely Beach Rad WCYWOY Blackwall Road across Burge Read - 451 Shely Beach Rad WCYWOY Blackwall Road across Burge Read - 451 Shely Deach Rad WCYWOY Blackwall Road across Burge Read - 451 Shely Deach Rad WCYWOY Blackwall Road across Burge Read - 75	Scraysbrooke Ave	1.5m wide path	Other Council Projects	286	\$71,504	2	\$4,000	\$75,504	197	10+
	Nathan Place	1.5m wide path	Other Council Projects	286	\$71,469	2	\$4,000	\$75,469	198	10+
- 880 Argus Avenue WYONING Ib Deat end - 883 Lynnelt Crescott EAST GOS/GRD Weil St on eastern side - 988 Addinga Drive WAMBERAL Existing path at H2/3 - 1015 Mattan Road TERRGAL H104 - 1022 Telopes Street BOCKER BAY Booker Bay Road - 1035 Genoxok Parade KOCLWONG From Kookerong Raiway Staton - 1039 Frint AvenSreet Street TOLINLEY Leonad Ave - 1039 Frint AvenSreet Street SUMMERLANP PORT Summertand Port Recreadons Reserve - 1039 Frint Road WOYWOY Blackwail Road acrioss Burge Road - 115 Genower Avenue BNTLLY ERANT Barba Bay Noad - 740 The Somm Road WOALEX BORDER Street Noad - 715 Genower Avenue BNTLLY ERANT Barba Bay Noad Bornead Avenue - 741 Howerth Sined WOALEX Borne	Yeramba Road	1.5m wide path	Other Council Projects	285	\$71,154	2	\$4,000	\$75,154	199	10+
- 693 Lynnete Crescent EAST GOSFORD Well St on easies mide - 998 Aldriga Drive WAMBERAL Existing path at HV29 - 1015 Mitara Road TERRGAL HN04 - 1027 Trispes Street BOOKER NAY Booker Bay Road - 1035 Giernock Parade KOQLEWONG From Kooleworg Rayley Station - 2.48 First Ame/Fest Street TOUNLEY Leonard Ave - 1039 Famili Road WOYWOY Bisckwall Road and Street - 1039 Famili Road SHMLERLAND POINT Summerland Point Records Reserve - 451 Shreigh Bach Rd SHLERLAND Shreiture BATAU BAY Shreiture And Cose - 451 Shreigh Bach Rd SHELLY BEACH Beakwall Road and Shreiture And Shreiture Shreiture And Shreiture - 451 Shreigh Bach Rd SHELLY BEACH Bornard Cose Shreiture And Shreiture - 452 The Sonin Road MACASTERS BEACH To Gerral Road Inorthade)	Full length southern side from Wyoming Rd	1.5m wide path		300	\$75,000		\$0	\$75,000	200	10+
- 988 Addinga Drive WAMBEPAL Existing path HV29 - 1015 Mitana Road TERRGAL HN04 - 1015 Mitana Road TERRGAL HN04 - 1025 Geronck Parade KOCKER BAY Booker Bay Road - 1035 Geronck Parade KOCKER BAY Booker Bay Road - 1035 Geronck Parade KOCWING From Kookereng Balway Sation - 1039 Frant Awe/Fes Street TOURLEY Leonard Ave - 1039 Frant Roade WOYWOY Blackwait Port Roor Station Reserve - 1039 Frant Roade WOYWOY Blackwait Road across Burge Road - 115 Galipol Road LONA / TO Excells BEACH To Semi Road none - 1049 Tenga Drive ERUA Mit Consert Excells BEACH Notesta Stotes Rampe, NN1 - 1049 Tenga Drive ERUA Mit Connect exating in too sectors in K web Rampe, NN1 - 1049 Tenga Drive CRUA Mit Averne </td <td>2 sections from Emma James Street</td> <td>1.5m wide path</td> <td>Other Council Projects</td> <td>300</td> <td>\$75.000</td> <td></td> <td>\$0</td> <td>\$75,000</td> <td>201</td> <td>10+</td>	2 sections from Emma James Street	1.5m wide path	Other Council Projects	300	\$75.000		\$0	\$75,000	201	10+
- 1015 Mitrais Road TERRGAL HIN4 - 1027 Tetopea Steet BOOKER BAY Booker Bay Road - 1035 Glenock Parade BOOKER BAY Booker Bay Road - 2.48 Fint AverNet Street TOURLEY Leonard Ave - 2.48 Fint AverNet Street TOURLEY Leonard Ave - 1039 Famel Road WOYWOY Blackwall Road Add - 415 Shely Beach Rd SHELVERAH Shelward Street - 1039 Famel Road WOYWOY Blackwall Road add - 115 Gallopi Road LONG JETTY Nothertal Street - 937 The Sonic Road MACMASTERS BEACH To Gerda Road (north ade) - 491 Houwerth Street WXALBA Politox Averue - 1049 Terrigal Drive ERNA Ril- Connect existing into sections in C Ketb Rampo, HN2 - 254 Ninth Ave TOURLEY Frivent Siteet - 802	HN67	1.5m wide path	Other Council Projects	300	\$75.000		\$0	\$75,000	202	10+
Image: space of the s	HN23 connect road	1.5m wide path		300	\$75,000		50	\$75,000	203	10+
- 1035 Glenock Parade KOCLEWOND Prom Koelenog Rakely Station - 248 Finit AverNets Street TOULLEY Leonard Ave - 812 Reclassion Reserve Summeliand Point Summeliand Point Summeliand Point - 1039 Paraeli Road WOYWOY Bischault Road actions Reserve - 1039 Paraeli Road WOYWOY Bischault Road actions Reserve - 1051 Gelighuren Averue BATEAU BAY Shemood Code - 115 Galigoni Road LONG JETY Norbortal Street - 937 The Sonic Road MACMASTERS BEACH To Gerda Road profind alei) - 481 Howards Street WX0ALBA Palock Averue - 1049 Terriga Drive ERNA Bit-Connect existing into sections in C kerb Ramps, HNI - 254 Ninth Ave TOURLEY Fraverals Fraverals - 641 Eatem Road TUBBIt UNBI Northway Bearant Gin - 822 Ke	HN6	1.5m wide path	Other Council Projects	300	\$75,000		\$0	\$75,000	204	10+
- 248 First Ave/Fest Street TOURLEY Lenard Ave/ 81 Summistant Point Summistant Point Summistant Point Summistant Point - 1039 Paranil Road SUMMESLAND POINT Summistant Point Recreation Burge Road - 451 Shelp Basch Rd SHELLYDE ZAH Bateau Bay Road - 754 Creativer-Avenue BatTau Summistant Point Road MCVYWCY Bateau Bay Road - 754 Creativer-Avenue BatTau Bay Road Check Streat BatTau Streat - 751 Policok Avenue WXXNO Warner Avenue WXXNO - 1049 Tenga Drive EQUA Y Flevent 3 Flevent 3 - 1049 Tenga Drive EQUA Y Flevent 3 Flevent 3 - 801 Avenue ChatTON BLACH Variant Avenue No - 802 Flevent 3 Dividine Grint No No No - 802 Social Arma CANTON BLACH No No	to Mowarra Close - eastern side	1.5m wide path	Other Council Projects	300	\$75,000		\$0	\$75,000	205	10+
Bit Summerland Point Summerland Dist Summerland Point Summerland Point Parent Road Summerland Point Revealson Reserve - 1039 Famili Road WOYWOY Blackwall Road acrises Burge Road - 451 Shelly Boach Rd SHELLY DEACH Balaxa Bay Road - 754 Creditiverin Avenue BATEAU SAY Shemood Code - 155 Galipol Road MUCALSA Shemood Code - 937 The Somin Road MUCAASTERS BEACH To Gena Road (non side) - 481 Howards Steet WXXALBA Poilock Avenue Poilock Avenue - 1049 Tergal Drive ERNA BL - Connect exiting in two sections in Kerb Ramps, HW - 4041 Medren Gien MARALE Poilock Avenue Yaraii Street - 642 Nrith Ave TOURLEY Friewert 8 Friewert 8 - 6431 Eatem Road TUBU MBI North-Uniteriand Way Friewert 8 - 802 Point CARET ON BACCH Yaraiis Street Street	James Road		Other Council Projects	281	\$70,275	2	\$4,000	\$74,275	206	10+
Instrume Image Reserve WOYWOY Blackwall Read entropy 1039 Findel Reserve BATEAU DAY Blackwall Read entropy 451 String Read String VB Ach Na String VB Ach Na - 753 Contriburon havenue BATEAU DAY Shansue Bay Read - 7151 Calipol Read LOKG / LETY Norberts Street - 7151 The Scenic Road MACMASTERS BEACH To Cerels Read Information - 401 Howarh Street WDAL BA Polick Amoune - 4031 Howarh Street WDAL BA Polick Amoune 1049 Terrigit Drive ERHA Gronect existing in two sections in Keth Ramps, IN12 - 444 Keefers Gian MARDI Deloraine Gin - 802 Perk CANTON BEACH Yasatis Street - 8042 Ferders Gian DAVISTOWN HeHA Pine Amound - 1028 Lill PIII Street DAVISTOWN HeHA Pine Amound - 1026 Weingino Street	Government Road	1.5m wide path	Other Council Projects	281	\$70,249	2	\$4,000	\$74,249	207	10+
- 451 Shelly Beach Rd SHELLY DEACH Bateau Bay Road - 754 Orselly Beach Rd BATEAU DAY Sherwood Cose - 115 Gallpol Road LONG JETTY Norbetal Street - 937 The Sonin Road MCANASTERS EBACH To Grafi Road porth wide) - 481 Howarth Street WYONG Warner Arrune - 751 Polick Arenue WOLAL BA Patick Arenue - 751 Polick Arenue WDAL BA Patick Arenue - 254 Ninfh Are TOUL EY Faraent Si - 444 Kenfers Gran MARD Delorance In Kink Barpa, HO - 452 Park CANTON BRACH Yamita Sinet - 862 Park CANTON BRACH Yamita Sinet - 862 Reading Cres NORAH HEAD Geration City - 862 Reading Cres NORAH HEAD Geration City - 862 Lake LMARI MARCAH Nacasia Aree						2				
754 Orseffaven Avenue BATEAU BAY Sherood Code 115 Galapio Road LOKG JETY Norbreta Street 937 The Somic Road MKOASTERS BEACH To Gerda Road morb wate) -481 Howarh Street WYONG Warner Avenue -751 Potock Avenue WXOALBA Potock Avenue -1049 Terrigal Drive ERNA 61 - Concect existing in too sections in Kerb Ramps, IND -1049 Terrigal Drive ERNA 61 - Concect existing in too sections in Kerb Ramps, IND -244 Nrifin Ave TOUR EY Fravent St -6444 Kerlen Clan MARD Detraine Clin -802 Park CANTON BEACH Yaralis Stert -801 Eastern Road TUBU MBI North-International Way -222 Kendal Cres NORAH HEAD Geration Cl -887 Coopee Road POINT CLAPE In Bit missing Inks on ontherm side -1058 Usington Street UANSTOWN HHAP Pine Avenue -1015 Weington Street UANINORAH Acatal Ave <td>Waterfront inc Kerb Ramps</td> <td>1.5m wide path</td> <td>Other Council Projects</td> <td>280</td> <td>\$70,000</td> <td>2</td> <td>\$4,000</td> <td>\$74,000</td> <td>208</td> <td>10+</td>	Waterfront inc Kerb Ramps	1.5m wide path	Other Council Projects	280	\$70,000	2	\$4,000	\$74,000	208	10+
- 115 Galipol Road LONG JETTY Norberts Steet - 937 The Sonic Road MACMASTES EEACH To Grafi Road porth wide) - 481 Howarth Steet WYONG Warner Avenue - 751 Polick Avenue WYONG Warner Avenue - 751 Polick Avenue WDALBA Polick Avenue - 254 Ninfh Ave TOULEY Fravent SI - 444 Kerlers Gran MARDI Delorance Gran - 861 Eastern Road TUMBI UMBI Northumbride Gran - 862 Park CANTON BEACH Yamits Street - 862 Kenfers Gran NORAH HEAD Geration CI - 862 Kenfers Gran NORAH HEAD Geration CI - 862 Kenfers Gran NORAH HEAD Geration CI - 862 Like LMARD Northum Kend Site Med - 105 Weington Steet UMINSTOWN HeMAT Prine Avenue	North Of Shelly Beach Road	1.5m wide path	Other Council Projects	279	\$69,672	2	\$4,000	\$73,672	209	10+
937 The Some Road MAXASTERS BEACH To Gends Road more were - 441 Howarh Steet WVDALBA Polick Avenue 751 Polick Avenue WVDALBA Polick Avenue 1049 Terrigal Drive ERINA Elicitation in Kebr Rampa, H01 1049 Terrigal Drive ERINA Elicitation in Kebr Rampa, H01 244 Kenters Glen MARDI Delorane Gln 802 Park CANTON BEACH Yaralis Steet 801 Extern Road TUBU MBI North Avenue 212 Kendal Cres NORAH HEAD Genration Cl 802 Park CANTON BEACH Yaralis Steet 803 Cooper Road PORT CLAPE to the end. 1028 Lill PIIS Stret DANTSTOWN HH47 Pine Avenue 10105 Weington Stret UMIN BEACH Haigraves Stret 202 Bronia Road FORPESTERS BEACH One side 203 Victoria Avenue CANTON BEACH Haigraves Stret 204 Victoria Avenue <td< td=""><td>Parkview PI</td><td>1.5m wide path</td><td></td><td>279</td><td>\$69,627</td><td>2</td><td>\$4,000</td><td>\$73,627</td><td>210</td><td>10+</td></td<>	Parkview PI	1.5m wide path		279	\$69,627	2	\$4,000	\$73,627	210	10+
- 481 Howarth Steet WYCNG Warner Avenue - 751 Polick Avenue WXALBA Polick Avenue - 1049 Terrigal Drive ERNA fil: Connect existing in two section in K with Ramps, HMI - 254 Nrth Ave TOUR EY Fravert St - 444 Kerfers Gin MARD Detraine Gin - 802 Park CANTON BRACH Yaralis Street - 881 Eastern Road TUMBI UMBI Nother HeAD - 887 Coopge Road POINT CLARE to The end - 887 Coopge Road POINT CLARE to The end - 1028 UIII Phi Street UAINA REACH Harguess Street - 1028 UIII Phi Street UAINA REACH Harguess Street - 202 Boron Braad FORRESTERS BEACH Harguess Street - 1021 Kidaes Street ULARE MUMORAH Acada Ave - 1021 Kidaes Street UL	Anzac Road	1.5m wide path	Other Council Projects	278	\$69,560	2	\$4,000	\$73,560	211	10+
- 751 Polics Avenue WADALBA Polics Avenue - 1049 Terrigal Drive ERNA 61- Connect existing in two sections in Keb Ramps, H01 - 1049 Terrigal Drive ERNA 61- Connect existing in two sections in Keb Ramps, H01 - 444 Keefens Glein MARDI Delorane Gln - 6444 Keefens Glein MARDI Varaital Steet - 6444 Keefens Glein MARDI Varaital Steet - 691 Examer Road TULBIL UMBI North-International Way - 292 Kendal Cres NORAH HEAD Geration Cl - 897 Coopee Road PORT CLAPE To the end. - 105 Weington Street UANIS DECAH Haigraves Street - 105 Weington Street UANIS NARCHAH Acacia Ave - 202 Bronia Road FORPESTERS BEACH One side - 105 Weington Street UANIS NARCHAH Acacia Ave - <t< td=""><td>From Namatjira Drive (south end)</td><td>1.5m wide path</td><td>Other Council Projects</td><td>260</td><td>\$65,000</td><td>4</td><td>\$8,000</td><td>\$73,000</td><td>212</td><td>10+</td></t<>	From Namatjira Drive (south end)	1.5m wide path	Other Council Projects	260	\$65,000	4	\$8,000	\$73,000	212	10+
International Construction ERNA Iffil- Connect existing in two sections inc keth Ramps, HN2 - 254 Ninh Ave TOURLEY Fravent St - 444 Keefens Gien MARD Delorance Gin - 862 Park CANTON BRACH Yaralis Steet - 861 Eastern Road TUMBI UMBI Northumberland Way - 887 Coopse Road PORT CLAPE Io Breaddon Cl - 887 Coopse Road PORT CLAPE Io Breaddon Cl - 1058 Weilington Street UMINA BEACH In Street delocation Cl - 202 Boronia Road LAVEL MURINA BEACH In Street delocation on onthem side - 1105 Weilington Street UMINA BEACH In Street delocation on onthem side - 202 Boronia Road LAVELEN/MERCH Mastrao Road Action Ave - 202 Boronia Road LAVELEN/MERCH Actainon Road Actainon Road - 202 Boronia Road LAVELEN/MERCH Actainon	Howarth Street	1.5m wide path		276	\$68,907	2	\$4,000	\$72,907	213	10+
- 254 Nrtiñ Are TOURLEY Fravet St. - 644 Kerfen Cien MARD Delorane Gin - 802 Park CANTON BEACH Yaralia Steet - 801 Exatem Road TUMBI UMBI North-Interfaced Way - 801 Exatem Road TUMBI UMBI North-Interfaced Way - 801 Exatem Road POINT CLAPE To the end. - 803 Coopee Road POINT CLAPE To the end. - 1005 Weington Steet UMIN BEACH Hittmissig Inks on northerm side - 264 Victoria Are CANTON BEACH Hargares Street - 265 Sweding Street UCNANCRAH Acata Are - 1066 Sweding Street UCNANC	Jensen Road	1.5m wide path	Other Council Projects	275	\$68,794	2	\$4,000	\$72,794	214	10+
Joint Description LARD: Delicities Clin - 462 Park CATTON BEACH Yamils Street - 661 Exatem Road TUME! UABI Nationariand Way - 661 Exatem Road TUME! UABI Nationariand Way - 661 Exatem Road TUME! UABI Nationariand Way - 292 Kendad Ores NORAH HEAD Genation Cl - 862 Cooper Road POINT CLARE to The end. - 1053 Weington Street UABIA BEACH In Binstage Insk on nothern side - 202 Boronia Road FORRESTERS BEACH One side - 203 Stoon Bay Road FORRESTERS BEACH One side - 1072 Kidae Street BENSVILE Kalatoo Road - 366 Sweetingtheet CANTON BEACH Charcon Brad - 1072 Kidae Street CANTON BEACH Consinghuan Street - 369 Sweading Street CANTON BEACH Con		1.5m wide path	Other Council Projects	275	\$68,750	2	\$4,000	\$72,750	215	10+
- B02 Park CANTON BEACH Yaralis Steet - 801 Extern Road TUBBI UABI Northumberland Way - 202 Kendal Cres NORAH HEAD Geration CI - 887 Coopee Road PORT CLAPE to the end. - 1028 Lill PIII Stret DANISTOWN HH47 Pine Avenue - 1036 Weinsfon Steet UAMIN BEACH In Bit massing links on northern side - 204 Victoria Ave CANTON BEACH Hagraves Stret - 202 Boronia Road FORPESTERS BEACH One side - 203 Stoon Bay Road FORPESTERS BEACH One side - 1057 Kidam Stret BEINSVILLE Kalaroo Road - 1058 Steed BECH Consingham Steed - 1058 Steed CORNERAL BEACH Consingham Steed - 1058 Brinan Avenue (NOTH) KINCUMBER acent to HN18 abloch Rain & Avoca Drive and some dinai - 1058 <td>Key Street</td> <td>1.5m wide path</td> <td>Other Council Projects</td> <td>271</td> <td>\$67,857</td> <td>2</td> <td>\$4,000</td> <td>\$71,857</td> <td></td> <td>10+</td>	Key Street	1.5m wide path	Other Council Projects	271	\$67,857	2	\$4,000	\$71,857		10+
Bit Eastern Road TUMBI (MBI Northumberley Way 292 Kendal Cres NORAH HEAD Geration (2) 887 Coopee Road POINT CLARE Io The end. 1028 LIB FII Street DAINT CLARE Io The end. - 1028 LIB FII Street DAINT CLARE Io The end. - 1028 LIB FII Street DAINT CN BEACH In BI missing Inits on northern side - 2026 Mellington Street UARINA BEACH In BI missing Inits on northern side - 2026 Boronia Road LARE MUNRORAH Acada Ave - 697 Spoon Bay Road FORRESTERS BEACH One site - 1012 Kidaes Street BEINSTILE Kalaton Road - 1012 Kidaes Street CONTON BEACH Consingham Street - 1012 Kidaes Street CONTON BEACH Consingham Street - 1068 Streater Three CANTON BEACH Consingham Street - 1068 Bernan Anonce Noth Notto	Brickendon Ave	1.5m wide path	Other Council Projects	268	\$67,008	2	\$4,000	\$71,008	217	10+
- 292 Kendal Cres NORAH HEAD Genetation C1 - 887 Coope Road POINT CLAPE Ib the end. - 1028 Lill PIII Stret DANISTOWN HN47 Pine Avenue - 1056 Weington Stret DANISTOWN HN47 Pine Avenue - 1056 Weington Stret UMINA BEACH In Stimastig Inks on northerm side - 204 Victoria Ave CANTON BEACH Hargaves Stimet - 202 Boronia Road FORPESTERS BEACH One side - 897 Spoon Bay Road FORPESTERS BEACH One side - 1067 Kidans Stret BEINSVILE Kalanoo Road - 1068 Swading Street UDN0 RBACH Consingham Street - 1068 Boronia Avenue (NOIMER) KincLUBAY Yangoons Street - 1068 Brinan Avenue (NOIMER) KincLUBAY Markey Avenue - 1068 Brinan Avenue (NOIMER) KincLUBAY Markey Avenue - 9	Moss Avenue	1.5m wide path	Other Council Projects	266	\$66,453	2	\$4,000	\$70,453	218	10+
- B87 Coopee Road POINT CLARE To the end. - 1028 LLB PIL Street DAVISTOWN HN47 Pine Avenue - 1105 Wellingtin Street LMIINA BEACH In 81 missing Inika onothern side - 264 Victoria Aven CANTON BEACH Heads Avenue - 264 Victoria Aven CANTON BEACH Heads Avenue - 262 Spoonis Boy Road FORESTIFIES BEACH Acadia Avenue - 897 Spoonis Bay Road FORESTIFIES BEACH Acadia Avenue - 1012 Ridaws Street BENSVILLE Kalanoo Road - 1012 Ridaws Street CANTON BEACH Consensphere - 1012 Ridaws Avenue CANTON BEACH Consinghum Street - 1012 Ridaws Avenue CANTON BEACH Consinghum Street - 1016 Bernini Avenue (Noth) NOLUMBEAH Charbon Marine - 1016 Bernini Avenue (Noth) NOLUMBEAH Chitaus Avenue (Notheand Venue	Mawson Drive	1.5m wide path	Other Council Projects	265	\$66,232	2	\$4,000	\$70,232	219	10+
- 1028 Lill Pill Street DAVISTOWN HH47 Pine Avenue - 1056 Weington Street UMINA BEACH In Bit massing links on northern side - 264 Victoria Ave CANTON BEACH Hargaves Street - 202 Boronia Road LAVE LUMINGRAH Acacia Ave - 203 Boronia Road FORPESTERS BEACH One side - 897 Spoon Bay Road FORPESTERS BEACH One side - 1072 Kidans Street BEINSVILLE Kalanoo Road - 356 Swading Street LONG JETTY Watans Street - 739 Park BATEAU BAY Yangoora Street - 1068 Brinnan Avenue (NOMER) acent to HN18 abloon Rain Cavoca Drive and some diai - 505 Brownies Street OURINBER Controls Rain Cavoca Drive and some diai - 505 Brownies Street OURINBER Controls Rain Cavoca Drive and some diai - 505 Brownies Street DURIT CLARE To Tania Drive and some d	Koala Close		Other Council Projects	264	\$66,065	2	\$4,000	\$70,065	220	10+
Instruction Weilington Street UMIIINA BEACH In 18 mainty links on onthem side 204 Victoria Avr CANTON BRACH Hargatves Street 202 Boronia Road LAKE MURANDRAH Acada Ave 897 Spoon Bay Road FORRESTRES BEACH One side - 1012 Kidare Street BENSVILLE Kataroo Road - 1012 Kidare Street BENSVILLE Kataroo Road - 356 Swading Street LONG JETTY Wataros Street - 404 Moss Averue CANTON BEACH Consinghum Street - 404 Moss Averue CANTON BEACH Consinghum Street - 1068 Bernan Averue (Noth) KNIXLANBRER acent to HNIX aBioton Rain c.vicoa Drive and some drain - 505 Brownies Street OURINBER ChartON MARCH Chrawing Mark - 515 Brownies Street OURINBER Acent to HNIX aBioton Rain C.vicoa Drive and some drain - 535 Brownies Street DURIT CLARE To Train Drive Stree	Full length from Alukea Avenue	1.5m wide path	Other Council Projects	280	\$70,000		\$0	\$70,000	221	10+
- 264 Victoria Ave CANTON BEACH Hargares Street - 202 Boronia Raad LAKE NUMNGRAH Acacia Ave - 897 Spoon Bay Road FORPESTERS BEACH One aide - 1072 Kidara Street BEINSVILE Kalarao Road - 356 Saading Street LONG JETTY Watans Street - 464 Moss Avenue CANTON BEACH Consingham Street - 739 Park BATEAU BAY Yangoora Street - 1068 Bernan Avenue (NOTH) KINCLUMBER acent to HNI a Bioton R In <i>c</i> Avoca Drive and some drait - 555 Brownies Street OURINBER Chittown Myroue - 590 Creativeron Avenue BATEAU BAY Marcey Avenue - 593 Brownies Street OURINBER Chittawn Myroue - 593 Braitowen Avenue BATEAU BAY Macauley RI - 593 Shakespaare Amenue BATEAU BAY Macauley RI - 5	Digara Avenue	1.5m wide path	Other Council Projects	280	\$70,000		\$0	\$70,000	222	10+
- 202 Boronia Road LAKE NUMNORAH Acada Ave - 897 Spoon Bay Road FORRESTERS BEACH One side - 1072 Kidam Street BEHSVILLE Kalaxo Road - 596 Swading Street LONG VETTY Washing Street - 596 Swading Street LONG VETTY Washing Street - 739 Pak BATEAU DAY Yangoota Street - 1066 Brennan Avenue (Noth) KINCUMEER acent to HN1a Ballook Rd inc Avica Drive and some drait - 606 Deravies Street OLRIMBAH Chitawar Avenue - 906 Deraviera Street OLRIMBAH Chitawar Avenue - 906 Deraviera Street OLRIMBAH Chitawar Mareue - 915 Brisbare Water Drive PONT CLARE To Taria Drive - 933 Darone Road HOLGATE To Taria Drive - 933 Paroo Road HOLGATE From McMared -Full lengh, east side -	In fill missing links on northern side	1.5m wide path	Other Council Projects	280	\$70,000	-	\$0		223	10+
Ger Spon Bay Road FORESTES BEACH One side 1072 Kidkar Street BEKSYILE Kalasoo Road Consignam Street UONG JETTY Watkins Street Ger Street UONG JETTY Watkins Street Street UONG JETTY Watkins Street Ger Street UONG JETTY Watkins Street Street UONG JETTY Watkins Street Street UONG JETTY Watkins Street Ger Street UONG JETTY Watkins Street Street UONG JETTY WATKING JETTY Watkins Street UONG JETTY WATKING JETTY Street UNIT Street UNIT Street UNIT Street Street UNIT Street UNIT Street UNIT Street UNIT Street Street UNIT Street UNIT Street UNIT Street UNIT Street Street UNIT Street UNIT Street UNIT Street UNIT Street Street UNIT Street UNIT Street UNIT Street UNIT Street Street UNIT Street UNIT Street UNIT Street UNIT Street Street UNIT Street UNIT Street UNIT Street UNIT Street UNIT Street Street UNIT Street UNIT Street UNIT Street UNIT Street UNIT Street Street UNIT Street UNIT Street UNIT Street UNIT Street UNIT Street Street UNIT Street UNIT Street UNIT Street UNIT Street UNIT Street Street UNIT Street UNIT Street UNIT Street UNIT Street UNIT Street	Crossingham Street	1.5m wide path	Other Council Projects	263	\$65,735	2	\$4,000	\$69,735	224	10+
1072 Kidam Street BENSVLLE Kalaxo Pood - 556 Swading Street LOK0 /LETY Wahin Street - 646 Moss Avenue CANTON BEACH Consistightment - 739 Park BATELU BAY Yangbora Street - 1068 Bernnan Avenue (Nofft) KNICUMBER acent to HN1a Ballonik Ra Iric Anoa Drive and some drait - 1068 Brownies Street OLRIMBAH Chitawy Radio - 950 Creativern Avenue BATELU BAY Morely Avenue - 953 Brownies Street OLRIMBAH Chitawy Road - 953 Shakepaare Avenue BATEAU BAY Macauley Ra - 953 Paroo Road HOLGATE To Taria Drive - 953 Paroo Road HOLGATE From Michawa F- Full length, east side - 964 Terrigal Drive TERRIGAL HOES/462 - 553 Krinkorth Street MAVERING PARK Warwring Road - 305 Ki	Anita Ave	1.5m wide path	Other Council Projects	261	\$65,298 \$68,750	2	\$4,000 \$0	\$69,298	225	10+
Steel Seeding Street LONG JETTY Watkins Street GATON BEACH Consingham Street GATON BEACH Consingham Street GATON BEACH Consingham Street GATON BEACH Consingham Street Signame Street GATON BEACH Consingham Street Signame Street Signame Street DURINBER acent to HNI a Ballock RB in: Avoca Drive and some drail Signame Street Signame Street DURINBER acent to HNI a Ballock RB in: Avoca Drive and some drail Signame Street Signame Street DURINBER Signame Street Signame Signame Street Si	Full length	1.5m wide path	Other Council Projects Other Council Projects	275	\$68,750 \$68,750		50	\$68,750 \$68,750	226	10+
464 Moss Avenue CANTON BEACH Cossingham Steet 779 Park BATEAU BAY Vargoord Steet 1068 Brennan Avenue North) KINCUMBER acent to HNTa Bationk RI in Auco Drive and some drai 855 Brownels Street OURIMBEH Cottable Contraction of the State North 950 Cresthaven Avenue BATEAU BAY Moriey Avenue 915 Brisbare Water Drive POINT CLARE To Taria Drive 933 Shategeare Avenue BATEAU BAY Moriey Avenue 933 Pareo Road HOLGATE From Modaster Ra - Full length, east side 966 Terngal Drive TERRIGAL HOLGATE AVENUEL ROSEs and the State State Radio State 965 Terngal Drive TERRIGAL HOLGATE 965 Kennerhster BATEAU BAY WORKAH 305 Kilpa Road WYORKAH Cottam Rd 409 Million Road TUGGERAH	Eastern side HN32	1.5m wide path		275	\$68,750	2	\$0 \$4.000	\$68,750 \$68,475		
Typ Park BATEAU BAY Yangood Street Toga Bernana Aanue (North) KINCUMBER aanto to HNTa Batilox Re inc. Accoa Drive and some dhai B55 Brownies Street OURINBER aanto to HNTa Batilox Re inc. Accoa Drive and some dhai S50 Creatework Armue BATEAU BAY Annue BATEAU BAY S15 Brishare Water Drive BATEAU BAY Mod S15 Brishare Water Drive BATEAU BAY Macauley R4 S15 Brishare Water Drive BATEAU BAY Macauley R4 S15 Brishare Water Drive BATEAU BAY Macauley R4 S15 Paros Road HOLGATE To Taria Brive S15 Paros Road HOLGATE To HA23 access 1033 Dunnom Street BLACKWALL From Kicklawa R4 S05 Yenga Drive TERRGAL HOLGATE HOLGATE, S055 Kipa Road WYONGAH Cottam R4 S05 Kipa Road WYONGAH Cottam R4 Getam R4 Gotam R4	Gleesons Lane Yaralla Street	1.5m wide path	Other Council Projects	258	\$64,475 \$64,257		\$4,000 \$4,000	\$68,475	228	10+
1088 Brennan Avenue Riorth) KINCUMBER acent to FRita Ballook RI in Accord Drive and some daal 855 Brownies Street OURIMBEH Chittaway Road 960 Crestbaver Avenue BATEAU BAY Morey Avenue 915 Brisbare Valer Drive POINT CLARE To Taila Drive 915 Brisbare Valer Drive DOINT CLARE To Taila Drive 933 Shategoare Avenue BATEAU BAY Macauley Ro 933 Paroo Road HOLGATE From MotAsser Rd - Full lengt 966 Terrigat Drive TERRIGAL HOLGATE HOLGARE Rd - Full lengt 968 Terrigat Drive TERRIGAL HOLGATE WAVENER Rd - Full lengt 953 Kenisorh Street MAWRERING PARK Wavening Road 305 Kilpa Road WYCNKGAH Cottam Rd 409 Milon Road TUGGERAH Greenick Road	Park	1.5m wide path 1.5m wide path	Other Council Projects Other Council Projects	257	\$64,257 \$63,904	2	\$4,000	\$67,904	230	10+
655 Brownies Street OLRINBAH Chitaway Mond 590 CreativareAvenue BATEAU BAY Mond 915 Brisbare Water Drive PORT CLARE To Tania Drive 915 Brisbare Water Drive PORT CLARE To Tania Drive 915 Shateware BATEAU BAY Macauley R4 915 Paros Road HOLGATE To H423 access 1033 Dunnom Street BLACKWALL From McMaters R4 - Ful length, east side 966 Terrigal Drive TERRGAL HOLGATE NUMERING Access 965 Terrigal Drive TERRGAL HOLGATE Working Access 905 Kipa Road WYCNKGAH Cottam R4 905 Kipa Road TUGGERAH Gottam R4		1.5m wide path 1.5m wide path	Other Council Projects	256	\$67,500		\$4,000	\$67,904	230	10+
- 560 Citesthaven Avenue BATEAU BAY Morey Avenue 915 Brisbare Water Dive POINT CLARE To Tania Drive - 538 Shakespeare Avenue BATEAU BAY Macadey Rd - 538 Shakespeare Avenue BATEAU BAY Macadey Rd - 533 Paroo Road HOLGATE To HK23 accesses - 1033 Dumore Street BLACKWALL From Modasere Rd - Full length, east side - 966 Terngal Drive TERRGAL H0256442 - 553 Kenisorth Street MAVERING PARK Warvirley Road - 305 Klipa Road WYCNKGAH Cottam Rd - 469 MUGGERAH Gateware/KR Aud	Browniee Street	1.5m wide path 1.5m wide path	Other Council Projects	270	\$63,028	3	54.000	\$67,028	231	10+
915 Brisbare Water Drive POINT CLARE To Tania Drive - \$38 Shakespare Avenue BATEAU BAY Macadey Rd - \$93 Paroo Road HOLGATE To Tania Drive - \$953 Paroo Road HOLGATE To Tania Drive - \$963 Paroo Road HOLGATE To Tania Drive - \$965 Kenskowski BLACKWALL From McMasters Rd - HoldSkidez - \$966 Ternigal Drive TERRGAL HOLGSkidez - \$965 Kenikorth Street MANINERING PARK Waverley Road - \$305 Kipa Road WYONGAH Cottam Rd - \$469 MUGR Road TUGGERAH Goatem	Browniee Street Lancaster Parade	1.5m wide path 1.5m wide path	Other Council Projects Other Council Projects	252	\$63,028	2	\$4,000	\$67,028	232	10+
- S18 Shakespeare Avenue BATEAU BAY Macadey Rd 963 Patoo Road HOLGATE To H423 access - 1033 Dummor Street BLACRWALL From McMasters Rd - Full length, east side - 966 Terrigal Drive TERRIGAL H0256442 - 966 Terrigal Drive TERRIGAL H0256442 - 563 Kenishorth Street MANNERING PARK Warriery Road - 305 Klipa Road WYCNGAH Cottam Rd - 469 Mülon Road TUGGERAH Garwenick Road	From Koolinda (south side)	1.5m wide path 1.5m wide path		250	\$62,540	2	\$4,000	\$66,540	233	10+
		1.5m wide path 1.5m wide path	Other Council Projects	250	\$62,500	2	\$4,000	\$65,500	234	10+
1033 Dummore Street BLACKWALL From McMasters Rd - Hields, east side 966 Tengal Drive TERRIGAL HI2G6442 965 Kenilkurth Street MANNERING PARK Wavring Road 305 Kilpa Road WYONGAH Cottam Rd 469 Million Road TUGGERAH Generatics Road	Kipling Drive From Wattle Tree Road	1.5m wide path 1.5m wide path	Other Council Projects Other Council Projects	247	\$61,822 \$65.000		\$4,000	\$65,000	235	10+
- 966 Terngal Drive TERRGAL H0256442 - 553 Keniskorth Stevet MANNERRING PARK Wavering Road - 305 Klipa Road WYCNKGAH Cottam Rd - 469 Mildon Road TUGGERAH Gottam Rd	Wyalong Road	1.5m wide path 1.5m wide path	Other Council Projects	260	\$65,000		50	\$65,000	230	10+
- 563 Kenikerth Steet MANNERING PARK Wavelie Road - 305 Kilpa Road WYONGAH Cottam Rd - 469 Mildon Road TUGGERAH Gaveniock Road	East Mobbs Road (south side)			260	\$62,500	4	\$2,000	\$64,500	237	10+
- 305 Kilpa Road WYONGAH Cottam Rd - 469 Mildon Road TUGGERAH Gavenlock Road	East Mooos Hoad (south side) The Cut	1.5m wide path 1.5m wide path	Other Council Projects Other Council Projects	250	\$62,500 \$60,327	2	\$2,000	\$64,500 \$64,327	238	10+
- 469 Mildon Road TUGGERAH Gavenlock Road	Muravai Road	1.5m wide path 1.5m wide path	Other Council Projects	241	\$60,327	2	\$4,000	\$64,327 \$64,320	239	10+
	Tindal Road	1.5m wide path 1.5m wide path		241	\$60,320	2	\$4,000	\$64,320	240	10+
 1110 Narrawa Avenue FBINA to existing on CC Hwy outside HN277 The Entrance Bd 	Southern Side from HN39a	1.5m wide path 1.5m wide path	Other Council Projects	241	\$64,000		\$4,000	\$64,170		10+
In the second seco	Delaware Road	1.5m wide path 1.5m wide path		256	\$63,750		\$0 \$0	\$63,750	242 243	10+
		1.5m wide path 1.5m wide path	Other Council Projects	255	\$63,750 \$57,500	3	\$0 \$6,000	\$63,750	243	10+
	Augusta Street east for 150m North side for 80m	1.5m wide path 1.5m wide path	Other Council Projects Other Council Projects	230	\$57,500	3	\$6,000	\$63,500 \$63,311	244	10+
- 694 Britania Dr WATANOBBI Famol Place - 304 Kipa Road WYONGAH Cottam Rd	Argyle Street Wahroonga Road	1.5m wide path 1.5m wide path	Other Council Projects	237	\$59,311	2	\$4,000	\$62,878	245	10+
				235	\$58,741	2	\$4,000	\$62,741	240	10+
	Bateau Bay Road HN27- northern side	1.5m wide path 1.5m wide path	Other Council Projects Other Council Projects	235	\$58,741 \$62,500	2	\$4,000	\$62,741 \$62,500	247	10+
				250	\$62,500		\$0 \$4,000	\$62,500	248	
	Boondilla Road Lamb Close	1.5m wide path 1.5m wide path	Other Council Projects Other Council Projects	234	\$58,469 \$58.351	2	\$4,000 \$4.000	\$62,469 \$62,351	249 250	10+
	Eloora Road		Other Council Projects Other Council Projects	233	\$58,351	2	\$4,000	\$62,351 \$62,008	250	10+
732 Eloora Road LONG JETTY Anzac Road	L Eloofa Hoad	1.0m wae path	Coner Council Projects	232	1 330,000	1 2	34,000	302,000		1 10*

				Infrastructure - Other Council Projects							TOTAL:		\$53,548,172	
Vorks Priority	ID	Road Name	Suburb Name	То	From	Description of Work	Priority	Length	Total Length Cost	No. of Kerb Ramps	Kerb Ramp Cost	Total Cost	Cost_Rank	Year
	798	Park Weemala Street	KILLARNEY VALE BUDGEWOI	Tasman Avenue Lake Street	Yangoora Street	1.5m wide path 1.5m wide path	Other Council Projects Other Council Projects	231	\$57,730 \$57,575	2	\$4,000 \$4,000	\$61,730 \$61,575	252 253	10+
		Wahroonga Road	KANWAL	Hughes Ave	Cudgegong St Pearce Road	1.5m wide path	Other Council Projects	230	\$57,575	2	\$4,000	\$61,491	253	10+
	299 805	Westbrook Parade	GOROKAN	Coraldeen Ave	Goobarabah Avenue	1.5m wide path	Other Council Projects	230	\$57,479	2	\$4,000	\$61,479	255	10+
-	836	Pardalote Way/ Kite Cres	HAMLYN TERRACE	Pardakte Way' Kite Cres	Hamlyn Road	1.5m wide path	Other Council Projects	229	\$57,366	2	\$4,000	\$61,366	256	10+
	786	Coleridge Rd	BATEAUBAY	Coleridge Rd	Shakespeare Avenue	1.5m wide path	Other Council Projects	229	\$57,195	2	\$4,000	\$61,195	257	10+
	543	Waverley Road	MANNERING PARK	Waverley Road	Vales Road	1.5m wide path	Other Council Projects	228	\$57,057	2	\$4,000	\$61,057	258	10+
-	716	Mclachlan Avenue	LONG JETTY	Bellevue Street	Lindsay Street	1.5m wide path	Other Council Projects	226	\$56,401	2	\$4,000	\$60,401	259	10+
	715	Mdachlan Avenue	SHELLY BEACH	Grandview Street	Belevue Street	1.5m wide path	Other Council Projects	226	\$56.377	2	\$4,000	\$60,377	260	10+
	366	Pacific St	LONG JETTY	Nirvana Street	Floora Road	1.5m wide path	Other Council Projects	224	\$56,119	2	\$4,000	\$60,119	261	10+
	631	Mckellar Blvd	BLUE HAVEN	Kawana Avenue	Turner Close	1.5m wide path	Other Council Projects	224	\$55,923	2	\$4,000	\$59,923	262	10+
	767	Bungary Road	NORAH HEAD	View Street	Soldiers Point Drive	1.5m wide path	Other Council Projects	223	\$55,770	2	\$4.000	\$59,770	263	10+
	753	Pollock Avenue	TACOMA	Pollock Avenue	Pollock Avenue	1.5m wide path	Other Council Projects	222	\$55,586	2	\$4.000	\$59,586	264	10+
	279	Bungary Rd	NORAH HEAD	Park Street	Henderson Street	1.5m wide path	Other Council Projects	222	\$55,553	2	\$4,000	\$59,553	265	10+
	227	Ulana Ave	HALEKULANI	Laelana Ave	Walu Ave	1.5m wide path	Other Council Projects	221	\$55,346	2	\$4,000	\$59,346	266	10+
	195	Terence Ave	LAKE MUNMORAH	Clarence Street	Rosemount Ave	1.5m wide path	Other Council Projects	221	\$55,222	2	\$4,000	\$59,222	267	10+
	500	Gorokan Drive	LAKE HAVEN	Clydebank Street	Lake Haven Drive	1.5m wide path	Other Council Projects	221	\$55,175	2	\$4,000	\$59,175	268	10+
	280	Bungary Rd	NORAH HEAD	Henderson Street	Cliff Street	1.5m wide path	Other Council Projects	220	\$55,115	2	\$4,000	\$59,115	269	10+
	142	Winbin Cres	GWANDALAN	Orana Road	Koowong Road	1.5m wide path	Other Council Projects	220	\$55,073	2	\$4,000	\$59,073	270	10+
	1013	Day Street	WYOMING	Renwick Street	Kinarra Avenue	1.5m wide path	Other Council Projects	220	\$55,000	2	\$4,000	\$59,000	271	10+
-	1075	Maliwa Road	NARARA	to Jirrang Road inc kerb ramps at school crossing	Manns Road northern side.	1.5m wide path	Other Council Projects	220	\$55,000	2	\$4,000	\$59,000	272	10+
-	901	Ocean View Road	ETTALONG	Remove and upgrade clay paved	Remove and upgrade clay paved	1.5m wide path	Other Council Projects	235	\$58,750		\$0	\$58,750	273	10+
	339	Bundeena Road	GLENNING VALLEY	Hakea Pl	Bornaderry Cres	1.5m wide path	Other Council Projects	219	\$54,629	2	\$4,000	\$58,629	274	10+
	630	Mckellar Blvd	BLUE HAVEN	Roper Road	Kawana Avenue	1.5m wide path	Other Council Projects	219	\$54,626	2	\$4,000	\$58,626	275	10+
	213	Natuna Ave	BUDGEWO	Alexandra Street	Noela Place	1.5m wide path	Other Council Projects	218	\$54,460	2	\$4,000	\$58,460	276	10+
-	277	Park Street	NORAH HEAD	Hargraves Street	Bungary Road	1.5m wide path	Other Council Projects	218	\$54,376	2	\$4,000	\$58,376	277	10+
-	282	Bungary Rd	NORAH HEAD	Macquarie St	Cliff Street	1.5m wide path	Other Council Projects	215	\$53,860	2	\$4,000	\$57,860	278	10+
-	353	Swadling Street	LONG JETTY	The Entrance Road	Lindsay Street	1.5m wide path	Other Council Projects	231	\$57,806	0	\$0	\$57,806	279	10+
	386	Gallipoli Street	LONG JETTY	Archbold Road	Anzac Road	1.5m wide path	Other Council Projects	215	\$53,691	2	\$4,000	\$57,691	280	10+
	1101	Glennie Street	NORTH GOSFORD	Henry Parry Dr, southern side	In fill from Pacific Highway	1.5m wide path	Other Council Projects	230	\$57,500		\$0	\$57,500	281	10+
	1106	Caroline Street	EAST GOSFORD	Webb Street	Victoria Street	1.5m wide path	Other Council Projects	230	\$57,500		\$0	\$57,500	282	10+
	233	Mccrea Blvd	SAN REMO	Goorama Ave	Liamena Ave	1.5m wide path	Other Council Projects	214	\$53,380	2	\$4,000	\$57,380	283	10+
	498	Woodward Ave	WYONG	Cohen Street	Outler Drive	1.5m wide path	Other Council Projects	213	\$53,321	2	\$4,000	\$57,321	284	10+
	839	Cresthaven Ave	BATEAU BAY	Sherwood Close	Parkview Place	1.5m wide path	Other Council Projects	212	\$53,120	2	\$4,000	\$57,120	285	10+
-	517	Narambi Road	BUFF POINT	Lome Street	Buff Point Avenue	1.5m wide path	Other Council Projects	212	\$52,878	2	\$4,000	\$56,878	286	10+
-	666	Mingara Road	TUMBI UMBI	Hansens Road	Wyong Road	1.5m wide path	Other Council Projects	211	\$52,822	2	\$4,000	\$56,822	287	10+
-	645	Manchurian Way	WADALBA	Mascord Avenue	Manchurian Way	1.5m wide path	Other Council Projects	209	\$52,360	2	\$4,000	\$56,360	288	10+
-	911	Sun Valley Road	GREEN POINT	James Sea Drive	Corrella Avenue	1.5m wide path	Other Council Projects	225	\$56,250		\$0	\$56,250	289	10+
	966	Kings Avenue	TERRIGAL	HN97	HN59 (north side)	1.5m wide path	Other Council Projects	225	\$56,250		\$0	\$56,250	290	10+
	240	St Lawrence Ave	BLUE HAVEN	Murchison CI	Roper Road	1.5m wide path	Other Council Projects	208	\$52,005	2	\$4,000	\$56,005	291	10+
	283	Bungary Rd	NORAH HEAD	Macquarie St	Mitchell Street	1.5m wide path	Other Council Projects	208	\$51,973	2	\$4,000	\$55,973	292	10+
-	242	Lady Laurel Drive	BLUE HAVEN	White Swan Ave	White Swan Ave	1.5m wide path	Other Council Projects	207	\$51,836	2	\$4,000	\$55,836	293	10+
	363	Pacific St	LONG JETTY	Bank Lane	Watkins Street	1.5m wide path	Other Council Projects	207	\$51,788	2	\$4,000	\$55,788	294	10+
	154	Aldinga Road	GWANDALAN	Rakumba Road	Parraweena Road	1.5m wide path	Other Council Projects	206	\$51,550	2	\$4,000	\$55,550	295	10+
	462	Jones Avenue	TOUKLEY	Barnard Crescent	Barnard Crescent	1.5m wide path	Other Council Projects	206	\$51,548	2	\$4,000	\$55,548	296	10+
-	982	Kalakau Avenue	FORRESTERS BEACH	Opposite HN79	HN4 South Scenic Road	1.5m wide path	Other Council Projects	220	\$55,000		\$0	\$55,000	297	10+
	322	Rivercak Dr	MARDI	Silverbirch Ave	Honeygum Way	1.5m wide path	Other Council Projects	203	\$50,639	2	\$4,000	\$54,639	298	10+
	976	Racecourse Road	GOSFORD	Tennis Courts Car park	Pedestrian crossing west balley Street	1.5m wide path	Other Council Projects	210	\$52,500	1	\$2,000	\$54,500	299	10+
	1004	Narara Valley Drive	NARARA	HN63	Yurunga Avenue	1.5m wide path	Other Council Projects	210	\$52,500	1	\$2,000	\$54,500	300	10+
	833	Sparks Road	WOONGARRAH	Sparks Road	Hiawatha Road	1.5m wide path	Other Council Projects	201	\$50,202	2	\$4,000	\$54,202	301	10+
-	485	Jennings Road	WYONG	Jennings Road Access	Hope Street	1.5m wide path	Other Council Projects	200	\$50,060	2	\$4,000	\$54,060	302	10+
	148	Parraweena Road	GWANDALAN	Pinaroo Road	Aldinga Road	1.5m wide path	Other Council Projects	200	\$50,034	2	\$4,000	\$54,034	303	10+
-	778	Farnol Place	WATANOBBI	Brittania Drive	Farnol Place	1.5m wide path	Other Council Projects	199	\$49,798	2	\$4,000	\$53,798	304	10+
	896	Digby Road	SPRINGFIELD	Digby Road West Full length	Digby Road West Full length	1.5m wide path	Other Council Projects	215	\$53,750		\$0	\$53,750	305	10+
	247	Peel St	TOUKLEY	Rowland Tce	Lakeview St	1.5m wide path	Other Council Projects	199	\$49,637	2	\$4,000	\$53,637	306	10+
-	194	Terence Ave	LAKE MUNMORAH	Anthony Street	Clarence Street	1.5m wide path	Other Council Projects	197	\$49,284	2	\$4,000	\$53,284	307	10+
	607	Ocean Parade	THE ENTRANCE	Central Coast Highway	Bayview Avenue	1.5m wide path	Other Council Projects	197	\$49,280	2	\$4,000	\$53,280	308	10+
	149	Parraweena Road	GWANDALAN	Moonah Place	Gamban Road	1.5m wide path	Other Council Projects	197	\$49,267	2	\$4,000	\$53,267	309	10+
	561	Cresthaven Avenue	BATEAU BAY	Lancaster Parade	Dunning Avenue	1.5m wide path	Other Council Projects	196	\$48,963	2	\$4,000	\$52,963	310	10+
	143	Koowong Road	GWANDALAN	Winbin Cres	Noamunga Cres	1.5m wide path	Other Council Projects	195	\$48,751	2	\$4,000	\$52,751	311	10+
-	205	Weemala Street	BUDGEWO	Mimosa Road	Bato Street	1.5m wide path	Other Council Projects	194	\$48,498	2	\$4,000	\$52,498	312	10+
	774	Nikko Road	WARNERVALE	Wyreema Road	Warnervale Road	1.5m wide path	Other Council Projects	194	\$48,409	2	\$4,000	\$52,409	313	10+
-	334	Bottlebrush Drive	GLENNING VALLEY	Honeysuckle Place	Torellia Way	1.5m wide path	Other Council Projects	193	\$48,318	2	\$4,000	\$52,318	314	10+
	245	Pinehurst Way	BLUE HAVEN	The Link	Lady Laurel Drive	1.5m wide path	Other Council Projects	192	\$48,095	2	\$4,000	\$52,095	315	10+
	572	Gorokan Drive	LAKE HAVEN	Gorokan Drive	Renee Close	1.5m wide path	Other Council Projects	192	\$48,043	2	\$4,000	\$52,043	316	10+
	1103	Kurrawa Avenue	POINT CLARE	rn side to existing underpass inc 4 x kerb ramps & crossing/	From Alukea Avenue, eastern side crossing to	1.5m wide path	Other Council Projects	160	\$40,000	6	\$12,000	\$52,000	317	10+
	870	Craigie Avenue	KANWAL	Wiowera Road	Walker Avenue	1.5m wide path	Other Council Projects	191	\$47,842	2	\$4,000	\$51,842	318	10+
	513	Buff Point Avenue	BUFF POINT	Girraween Street	Mundara Close	1.5m wide path	Other Council Projects	191	\$47,837	2	\$4,000	\$51,837	319	10+
	236	St Lawrence Ave	BLUE HAVEN	Reef Way	Roper Road	1.5m wide path	Other Council Projects	190	\$47,552	2	\$4,000	\$51,552	320	10+
	693	Brittania Dr	WATANOBBI	Charmian Cr	Farnol Place	1.5m wide path	Other Council Projects	189	\$47,244	2	\$4,000	\$51,244	321	10+
	347	Redmyre Street	LONG JETTY	Shelly Beach Drive	Northern End Of Redmyre Street	1.5m wide path	Other Council Projects	188	\$46,914	2	\$4,000	\$50,914	322	10+
	337	Bottlebrush Drive	GLENNING VALLEY	Appletree Cl	Bundeena Road	1.5m wide path	Other Council Projects	187	\$46,652	2	\$4,000	\$50,652	323	10+
	615	Park Road	THE ENTRANCE	Shore Park	Dening Street	1.5m wide path	Other Council Projects	186	\$46,408	2	\$4,000	\$50,408	324	10+
	192	Anthony St	LAKE MUNMORAH	Terence Ave	Kellys Road	1.5m wide path	Other Council Projects	185	\$46,347	2	\$4,000	\$50,347	325	10+
	509	Kula Close	BUFF POINT	Girraween Street	Buff Point Park	1.5m wide path	Other Council Projects	184	\$46,122	2	\$4,000	\$50,122	326	10+
-	341	Bundeena Road	GLENNING VALLEY	Bornaderry Cres	Bomaderry Cres	1.5m wide path	Other Council Projects	184	\$46,014	2	\$4,000	\$50,014	327	10+
	998	Kurrawyba Avenue	TERRIGAL	South Missing 2 sections 15m & 60m	North Missing 2 sections 50m & 75m	1.5m wide path	Other Council Projects	200	\$50,000		\$0	\$50,000	328	10+
	1034	Wyoming Street	BLACKWALL	Blackwall Road - Full length northern side	Dunmore Street	1.5m wide path	Other Council Projects	200	\$50,000		\$0	\$50,000	329	10+
	1076	The Esplanade	ETTALONG	Bangalow Street	Beach Street Western side	1.5m wide path	Other Council Projects	200	\$50,000		\$0	\$50,000	330	10+
	690	De Lisle Drive	WATANOBBI	Casey Drive	Cowan Street	1.5m wide path	Other Council Projects	183	\$45,726	2	\$4,000	\$49,726	331	10+
	860	Pacific Highway	HAMLYN TERRACE	Pacific Highway	Craigle Avenue	1.5m wide path	Other Council Projects	182	\$45,618	2	\$4,000	\$49,618	332	10+
-	536	Seabrook Avenue	BATEAU BAY	Curzon Avenue	Banks Close	1.5m wide path	Other Council Projects	182	\$45,592	2	\$4,000	\$49,592	333	10+
	515	Narambi Road	BUFF POINT	Cox Close	Kroft Road	1.5m wide path	Other Council Projects	182	\$45,564	2	\$4,000	\$49,564	334	10+
	718	Bungary Road	NORAH HEAD	Mitchell St	Maitland Street		Other Council Projects	182	\$45,427		\$4.000	\$49.427	335	10+

Des Des Description Description Part of the second	chedule :	3: Works	s Schedule and Cost	ts for Proposed New I	Infrastructure - Other Council Projects							TOTAL:		53,548,172	
- 0.0 Mongene Martine Martine Martine Late Martine Description Sole	Vorks Priority				To	From		Priority		Total Length Cost	No. of Kerb Ramps		Total Cost		Year
Image Del Margin Mar											2				10+
1 5.0 Conta Co	-										2				10+
1 1.00 Mark Mark Mark Mark Mark Mark Mark Mark											2			338	10+
1 1 <th< td=""><td></td><td></td><td></td><td></td><td></td><td></td><td></td><td></td><td></td><td></td><td>2</td><td></td><td></td><td></td><td>10+</td></th<>											2				10+
1.1 1.0 1.00 <											2				10+
1.1 1.9 7.90 <											6				10+
1 1											2				10+
1 1						Pasania Driva					2				10+
1. 1.0 Long Long Long Long Long Long Long Long		596									2				10+
1 10 Mode Mod	-										2				10+
1 0.9 Using 0.000 0.0000 0.00000 0.00000	-										2				10+
1 1				WYONG	William Street				177	\$44,290	2	\$4,000	\$48,290		10+
1.0.110.120.1							1.5m wide path	Other Council Projects			2				10+
<td></td> <td></td> <td></td> <td></td> <td></td> <td></td> <td></td> <td></td> <td></td> <td>\$47,500</td> <td></td> <td></td> <td>\$47,500</td> <td></td> <td>10+</td>										\$47,500			\$47,500		10+
1.1.01Open bysicMet DiffereResultantEngland						HN81 Eastern side									10+
1.6.3.Media one and many and ma	-	610	Ocean Parade		Beach Street		1.5m wide path	Other Council Projects			2	\$4,000			10+
-1. -0.1 Interaction Total Same Use part of the state of			Bellbird Avenue	TERRIGAL	To Terrigal Drive	From Grasslands Avenue	1.5m wide path	Other Council Projects	165	\$41,250	3	\$6,000	\$47,250	353	10+
				TOUKLEY					173		2		\$47,216	354	10+
			Guardian Road	WATANOBBI	Nicole CI	Forster Avenue	1.5m wide path	Other Council Projects	172	\$42,980	2	\$4,000	\$46,980	355	10+
1.31 1.93.1 1.96.0.1 9.93.0 1.93.0 1.9			Brava Ave	SAN REMO	Costa Ave	Northern End Of Brava Ave	1.5m wide path	Other Council Projects	171	\$42,787	2	\$4,000	\$46,787	356	10+
0.3. Opene (AM)		313	Hamlyn Rd	HAMLYN TERRACE	Warnervale Rd	Kite Cres			171	\$42,760	2	\$4,000	\$46,760	357	10+
1. 103 Bend State With Bale Pertain Bale The space Decision Bale Mode State State Decision Bale Decision Bale <thdecision bale<="" th=""> Decision Bale</thdecision>			Cresthaven Ave	BATEAU BAY	Sherwood Close	Belford Avenue	1.5m wide path	Other Council Projects	170		2	\$4,000		358	10+
		144		GWANDALAN							2				10+
- -			Renwick Street		Pacific Highway										10+
			Cresthaven Avenue			Morley Avenue					2				10+
- -					Hargraves Street						2			362	10+
- 0. Open Desk Open Desk Open Desk Use of all open Desk			Cutler Drive	WYONG	Cutler Drive	Cutier Park	1.5m wide path	Other Council Projects			2		\$45,546	363	10+
							1.5m wide path	Other Council Projects			2				10+
101 Deep leaks D 94(1) 106 Log D 106 Log D 106 D			Boonieview Street	LONG JETTY		Captain Cook Cres	1.5m wide path	Other Council Projects		\$41,469	2	\$4,000		365	10+
				SHELLY BEACH						\$41,466	2	\$4,000	\$45,466	366	10+
NM NMCONT Rescal Data Bane alors Simulation <			Robson Avenue		Carreela Close		1.5m wide path	Other Council Projects			2				10+
- 333 Bedina Dra Column Value Toring on your part of the pa					Riveroak Drive		1.5m wide path	Other Council Projects			2				10+
- 100 The Ringery Here Risk 100/007 From Operate Reserve and PRI 10 Reserv			Bottlebrush Drive	GLENNING VALLEY	Torrellia Way	Jacaranda Ave	1.5m wide path	Other Council Projects	164	\$41,044	2	\$4,000	\$45,044		10+
- Open Test New Barl First Standing agent for Col of strategy and the standard sta		863	The Entrance Road	BATEAU BAY	Bellevue Rd	Whalans Road	1.5m wide path	Other Council Projects	164	\$41,033	2	\$4,000	\$45,033	370	10+
. Opp Name Board Pittice Naching agene (Diric) of interary and Diric Naching agene (Diric) of interary agene (Diric) of		935	The Ridgeway	LISAROW	To Entry to The Orchards Retirement VIIIage	From Opposite Bannerman Road (existing) (North side)	1.5m wide path	Other Council Projects	180	\$45,000		\$0	\$45,000	371	10+
(a) Just Berle (b)										\$45,000		\$0	\$45,000	372	10+
- 6h Kau Amou Officities Too sing Point (15) 81/2 20 81/20 91/20 - 61/6 Coste Prose KULCON Derivative Market 150 mid pin 000000000000000000000000000000000000	-		Lake Street	BUDGEWOI		Ocean Street	1.5m wide path	Other Council Projects	164	\$40,974	2	\$4,000	\$44,974	373	10+
- 614 Own Pape BUE BAY Own Pape Bin Robit 15m alog PM Own Count Pape 13m			Kauai Avenue	CHITTAWAY BAY	Kauai Avenue	Chittaway Road	1.5m wide path	Other Council Projects	162	\$40,532	2	\$4,000	\$44,532	374	10+
- 2% Centerse-forme MURUUM During barne Aver Fordy Pict 198 99,800 2 4,000 44,300 271 - 000 The Same Baar MURUUM Construction 15 mide pain District Construction 198 199.00			Ocean Parade	BLUE BAY	Ocean Parade	Bay Road	1.5m wide path	Other Council Projects	159	\$39,752	2	\$4,000	\$43,752	375	10+
. 2% CenterName MRULU MY Denno plane Autor Today III State (1) State (2) State		958	Kirkness Avenue	NORTH GOSFORD	To Jarrett Street	From #10 (west side)	1.5m wide path	Other Council Projects	175	\$43,750		\$0	\$43,750	376	10+
· Yrd Keylca Jr. BATELU BAY Amer Foday Pin Hunder Dany Service 158 159. 2 H, H, D 40000 4000 4000			Cresthaven Avenue	BATEAU BAY	Dunning Avenue	Aurora Place	1.5m wide path	Other Council Projects	158	\$39,580	2	\$4,000	\$43,580	377	10+
• 1907 The Source Road MOUASTERS REACH Owne Drive Name by the Source Read part 1918 337 3 81,000 81,300 338 - 21.0 Exclusion Read Data Source Read Data Source Read 198 198 <t< td=""><td></td><td></td><td>Anne Findlay Pl</td><td>BATEAU BAY</td><td>Anne Findlay Pl</td><td>Anne Findlay PI</td><td></td><td></td><td></td><td></td><td>2</td><td></td><td></td><td>378</td><td>10+</td></t<>			Anne Findlay Pl	BATEAU BAY	Anne Findlay Pl	Anne Findlay PI					2			378	10+
2 211 BUDGEN00 Own Strett Une Bret 15m displit 00m Count Pipets 15m 333.00 2 84.000 84.333.00 335.00 4 Mymers Amar GHAMANDI Name and Michae Count Pipets 15m			The Scenic Road	MACMASTERS BEACH	Ocean Drive	Namatiira Drive (south end)	1.5m wide path	Other Council Projects	150	\$37,500	3	\$6,000	\$43,500	379	10+
• 948 Wyers Aeros CHARDANCE Name are any organization 15 mid spath Other Council Pipesth 165 155.00 151.00 151.00 <			Erudgeree Street		Ocean Street	Uwa Street	1.5m wide path	Other Council Projects			2				10+
1 1908 Hands Seen South JARADA Perturbis Read H13D Entry 1.5 make pair (memory sees) 00m Council Prices 1910 911.2 12.000 912.200				CHARMHAVEN	Narara Ave	Panorama Avenue	1.5m wide path	Other Council Projects	158	\$39,387	2	\$4,000	\$43,387	381	10+
· ·				NARARA	Fountains Road	HN13 Existing					1				10+
			Playford Road	KILLARNEY VALE	Park	Playford Road	1.5m wide path	Other Council Projects	157	\$39,223	2	\$4,000	\$43,223	383	10+
1 164 Pack Hybow DDYALSON Wertworth Annual Pack Hybow 15m alle gam 15m all			Bottlebrush Drive	GLENNING VALLEY	Appletree Close	Honeysuckle Place	1.5m wide path	Other Council Projects	157	\$39,191	2	\$4,000	\$43,191	384	10+
1 7.0 Am Indig Pace BAX Mark 15m MB path Other Council Pacets 155 533.81 2 50.00 50.20 - 54.6 Bonatery Ces GL BNANG VALLY Bernague P Bundeers Ces 55.6 53.8 53.05 2 50.00 50.20 50.00 50.20 50.00 50.20 50.00		746	Pacific Highway	DOYALSON	Wentworth Avenue	Pacific Highway	1.5m wide path	Other Council Projects	156	\$38,885	2	\$4,000	\$42,885	385	10+
· 331 Bonneters Rest LONG JETTY Captan Cox Ces Nuthern for OB Doncivers Breat 1.5 mile gath Other Cound Presch 155 338,28 2 40,00 422,28 337 - 163 Sommetara Road GWANDAAN Tentola Road Kananga Dre 5.m wide gath Other Cound Presch 155 338,400 2 44,000 442,200 309 - 110 Butters Bread UNANDAAN Tentola Road Tentola Road 150 150,400 2 40,00 422,200 309 - 110 Butters Bread UNANDAAN Westers And		742	Ann Findlay Place	BATEAU BAY	Ann Findlay Place				155	\$38.831	2	\$4,000	\$42,831	386	10+
· ·				LONG JETTY	Captain Cook Cres	Northern End Of Boonieview Street			155	\$38,828	2	\$4,000	\$42,828	387	10+
· 133 Summetand Road GWANDAW Tentoda Road LSAMW Tentoda Road LSAMW Tentoda Road LSAMW Cetock Road road not state and month and and monthand monthand month and monthand month and month and month and mon			Bornaderry Cres	GLENNING VALLEY	Bermagui PI	Bundeena Road	1.5m wide path	Other Council Projects	155	\$38,706	2	\$4,000	\$42,706		10+
· Bit Outcod Road USAROW Cutock Road rundt ask anouth Tradingar Ale To Contre HNB 1.5m wide pain Diter Count Prepets 170 94-250 90			Summerland Road	GWANDALAN	Tiembula Road	Kanangra Drive			155	\$38,640	2	\$4,000	\$42,640	389	10+
1102 Budion Street UARIM BERACH Weilingen Sile around Trataligar. Am Infel tom H8 1.5m sate path Other Council Precists 170 542,500 542,500 542,500 542,500 542,500 542,500 542,500 542,500 542,500 542,500 542,533 2 54,000 542,523 533 - 771 Emu Dive Sharkebo Offer Council Precists 151 533,535 2 54,000 542,533 393 - 770 Harbox Street BXTEAU DAY Resource PC Bittau Bay Road 15m sate path 0ffer Council Precists 151 537,756 2 54,000 541,853 395 - 6000 Augusta Street UARIM REACH Weight Precisit 15m sate path 0ffer Council Precists 151 537,756 2 54,000 541,850 395 - 758 Horgane Sheet UARIM REACH Weight Precisit 15m sate path Other Council Precists 157 537,560 2 54,000 541,520 400		881			Cutrock Road / north side east from Coachwood Drive		1.5m wide path	Other Council Projects	170			\$0	\$42,500	390	10+
655 Harasod Ose MANIERIS PARK Regiment Park Vales Raid 1.5m alegath Other Council Prepets 154 338,423 2 94,000 \$42,233 332 - 771 Env Dive SAN REMUS Gooarna Avenue Env Dive 1.5m alegath 0 free Council Prepets 153 \$33,253 2 \$4,000 \$42,028 \$393 - 770 Harboo Street SAN TEAU BAY Reserve Dr Bittab Bay Road 1.5m alegath Dree Council Prepets 151 \$37,568 2 \$4,000 \$41,668 396 - 663 Lid Avenue Heignaves Street MiRN HEA/H Dref Avenue The Eignavade 1.5m alegath Dref Council Prepets 150 \$37,568 2 \$4,000 \$41,668 396 - 276 Hergaves Street NCAH HEA/D Rosing Road 1.5m alegath Dref Council Prepets 149 \$37,544 2 \$4,000 \$41,542 4001 - 374 Brands Padi Dref Council Prepets 149 \$37,545			Bullion Street	UMINA BEACH	Wellington St& around to Trafalgar Ave	InFill from H6	1.5m wide path	Other Council Projects	170	\$42,500		\$0	\$42,500	391	10+
. 2g7 Pearse Ave TOURLEY Nohd O Pearse Ave Mosa Ave 15m kep ah Other Council Prepets 153 <				MANNERING PARK	Rayment Park						2	\$4,000			10+
. 771 Emu Drive 1.5m wide path Other Council Prycista 152 \$33,066 2 \$4,000 \$42,068 394 - 760 Hutov Street BATEAU BAY Reserve Dr Bateau Bay Rodal 1.5m wide path Other Council Prycista 151 \$33,766 2 \$4,000 \$41,156 395 - 500 Augusta Street UNRAL Street The Esplanade 1.5m wide path Other Council Prycista 150 \$33,756 2 \$4,000 \$41,156 396 - 278 Hingraves Street NORAL HEXD Rodaly Prize Bodomerang Road 1.5m wide path Other Council Prycista 149 \$37,342 2 \$4,000 \$41,344 398 - 714 Carma Bivd SUMMERLAND POINT Quaral Prace Baser age Road 1.5m wide path Other Council Prycista 149 \$37,342 2 \$4,000 \$41,350 400 \$41,50 400 \$41,50 400 \$41,50 401 \$41,50 \$41,50 \$41,50 \$41,50 \$41,50 \$41,50 \$41,50 \$41,50 \$41,50 \$41,50 \$41,					North Of Pearce Ave		1.5m wide path	Other Council Projects			2				10+
1780 Harbour Shreetu BHAZAU BAY Reserve Dr Batelau Bay Road 1.5m wide path Other Council Prejects 151 337,756 2 94,000 941,755 937 - 1000 Augusta Street UMINA BEACH West Street The Explanade 1.5m wide path Other Council Prejects 150 337,550 2 94,000 941,950 997 - 278 Hurgvas Street UMINA BEACH West Street The Explanade 1.5m wide path Other Council Prejects 149 337,560 2 94,000 \$41,364 998 - 773 Elora Road LONG JETTY Ebora Road 15m wide path Other Council Prejects 149 337,362 2 94,000 \$41,355 402 - 1044 Banadery Cree UMIAREA APARK Hull length, on side don's apport 16m of signapati four side path Other Council Prejects 149 337,355 2 94,000 \$41,350 402 - 1050 South Street UMIAN BEACH Infleastern side four sectors.		771	Emu Drive	SAN REMO	Goorama Avenue	Emu Drive			152	\$38,066	2	\$4,000	\$42,066	394	10+
- 663 LL6 Avenue 1.5m wide pail Other Council Projects 151 \$37,660 2 \$4,000 \$41,680 396 - 100 Augusta Street NDRAH HEAD Weis Street The Espanade 1.5m wide pail Other Council Projects 190 \$37,760 2 \$4,000 \$41,840 396 - 7.78 Horos Road LDK6 JETY Boomsang Road 1.5m wide pail Other Council Projects 149 \$37,340 2 \$4,000 \$41,840 396 - 7.74 Came Boyd SLMMERLAND POINT Qurai Place Bage Road 1.5m wide pail Other Council Projects 149 \$37,352 2 \$4,000 \$41,820 401 - 1044 Banalgo Cole NADAPR PARK Ful length, one side orit, apport 165m 15m wide pail Other Council Projects 169 \$37,352 2 \$4,000 \$41,820 402 - 1044 Baselpa Cohe Nade pair Nother Council Projects 165 \$41,250 \$45,050 \$41,250 \$45,050<		780	Harbour Street		Reserve Dr	Bateau Bay Road					2				10+
. 276 Hargenes Steet NORAH HEAD Rolp Flace Budgeson Road 1.5m wide path Other Council Projects 149 57.734 2 54.000 541.984 398 - 173 Econe Road SUMMERLAND POINT Quarial Place Borneaug Road 1.5m wide path Dher Council Projects 149 537.354 2 54.000 541.982 400 - 344 Borneaugr Cess Output Name Bigits Place 1.5m wide path Dher Council Projects 149 537.352 2 54.000 541.952 401 - 1044 Banalgo Cines NAMADAR ARAK Ful Incight, one side only, appox 155m Ful Incight, one side only, appox 155m 15m wide path Dher Council Projects 165 541.250 50 541.950 402 - 1050 South Street UAMADAR ARAK Ful Incight, one side only, appox 155m Ful Incight, one side only, appox 150m 15m wide path Oher Council Projects 165 541.250 50 541.950 402 - 1050 South Street			Lilo Avenue			Woolana Avenue			151	\$37,668	2			396	10+
· 733 Elsora Rade LONG JETTY Elsora Rade 15m wide put Other Council Prejects 149 537,342 2 84,000 841,349 399 - 174 Cara Bird SUMMELAND POINT Guernage Tage 15m wide put 10m eCouncil Prejects 149 537,342 2 54,000 541,325 401 - 1944 Baraadery Cres GLENNIXO VALLEY Bernague Tage 15m wide put 0ther Council Prejects 169 537,420 2 54,000 541,325 401 - 1940 Baraadery Cres GLENNIXO VALLEY Bernague Tage 15m wide put 0ther Council Prejects 169 537,120 2 54,000 541,120 402 - 595 Shadepare Anenue Baraatorise Tage 15m wide put 0ther Council Prejects 169 557,150 2 54,000 541,120 405 - 597 Aberthamer Ohre Market MAD Ohre 15m wide put 0ther Council Prejects 147 556,637 2 54,000		1000									2				10+
· 733 Elsora Rade LUNG-JETTY Elsora Rade 15m wide put Other Council Prejects 149 537,349 2 54,000 541,349 399 - 174 Caran Bird SUMMELAN DPOINT Guara Place 18m wide put Other Council Prejects 149 537,342 2 54,000 541,355 401 - 1944 Barandery Cres GLENNINO VALLEY Bernague P Birgola Place 15m wide put Other Council Prejects 169 537,452 2 54,000 541,355 401 - 1905 South Street UNIMA EEA/AH Infiti eastern side four sections. 15m wide put Other Council Prejects 169 541,250 400 541,250 403 - 590 South Street UNIMA EEA/AH Infitiaatern side four sections. 15m wide put Other Council Prejects 169 547,150 2 54,000 541,250 403 - 697 The Entrance Road BUTAVILISHY Creatmare Anenue Lumtry Drixe 15m wide put Oth		276	Hargraves Street								2				10+
· 174 Came Bird SUMMERLAND POINT Gurral Place Itemang Add 1.5m wide public 1.6m 37,3% 2 94,000 941,3%2 400 - 1344 Bonalga/Cose NALQARA PARK Full mergh, one side oriz, apport 165m 15m wide public 169 537,3%2 2 54,000 541,350 401 - 1044 Banalga/Cose NALQARA PARK Full mergh, one side oriz, apport 165m 15m wide public 165 541,250 - 50 541,250 402 402 - 1059 Shukespeare Annue BATEAU BAY Wordsworth Annue Coleridge Road 15m wide public 166 541,250 - 50 54,000 541,190 404 - 686 The Entrain Dr Wordsworth Annue Coleridge Road 15m wide public 16m 537,150 2 54,000 540,193 405 - 697 Petrnain Dr Wordsworth Annue Lumby Drive 15m wide public 16m 558,653 2 54,000 540,067		733	Eloora Road								2				10+
- 1044 Bealag Case NACARA PARK Full ength, one side oriz, apport 165m 1-Full ength, one side oriz, apport 165m 1.5m wide park Other Council Projects 165 341,250 50 510 51,250 402 - 1050 Stock Street UMINA REACH In file autem oids four sections. In file autem coll in file autem oids four sections. 15m wide park 16er Council Projects 196 537,150 2 54,000 541,150 403 - 599 Shakespeare Annue BATEAU BAY Wordsworth Annue Caledidge Road 15m wide park 196 537,150 2 54,000 541,150 403 - 319 Abert Waner Ohne WANE RVALE Alderham Rid 51m wide park 15m wide park 16m cCancil Projects 147 336,637 2 54,000 540,687 406 - 697 Britminia Dr WATAVOBBI Cedar Close Termspan Place 15m wide park 0fm cCancil Projects 147 336,667 2 54,000 540,687 406 406,627 2		174									2				10+
1044 Baralga Cose NUAQARA PARK Full angly, one side ordy, apport 165m Full angly, one side ordy, apport 165m 15m wide park Other Council Prejects 165 541,250 50 514 512 402 0. 500 Strukte NuMARA REACH In fill eastern side four sections. In fill eastern section 15m wide park 16m of Council Prejects 169 537,150 2 54,000 541,120 403 0 866 The Entom Prove BATEAU BAY Wordsworth Annue Coleridge Road 15m wide park 0her Council Prejects 148 537,015 2 54,000 541,125 403 0 MBE The Entom Dre WARPE RVALE Aldernham Rd Strukters Rd 15m wide park 0her Council Prejects 148 556,633 2 54,000 540,693 406 0 Markman Drev WATAVOBB Code Close Tempson Place 15m wide park 0her Council Prejects 147 556,637 2 54,000 540,692 406 0 Routhoot Ane VATAVOBB Cod					Bermagui Pl	Bilgola Place					2				10+
1000 South Street UMINA BEA/OH In file antern side four sections. 1.5m wide put bit for Council Projets. 165 541,250 - 50 541,250 403 441 - 59 Shakapeare Anenue BATKAU BAY Wordsouth Anenue Coleidsg Raad 1.5m wide put 16m cloanal Projects 168 537,190 2 54,000 541,105 405 - 598 Abternational Mamer One WARPER/RALE Alkerham Rd 1.5m wide put Other Council Projets 148 537,057 2 54,000 542,052 466 - 697 Brittama Dr WARPER/RALE Alkerham Rd 1.5m wide put Other Council Projets 147 556,687 2 54,000 540,687 403 - 159 Govermmert Road StuMBELAND POINT Stummertand Point Roorsafing Reare 15m wide put Other Council Projets 147 556,687 2 54,000 540,687 409 - 159 Governmert Road StuttAlexet Projets Reare 15m wide put Other Council Projets					Full length, one side only, approx 165m	Full length, one side only, approx 165m									10+
· B66 The Entrance Road BATEAU BAY Cresthwere Annue Lumby Drive 15 m wide path Other Council Projects 148 \$37,015 2 \$4,000 \$49,105 405 - 319 Abert Warrer Dine WARP/ERALE Allerham Rd 51 m wide path Other Council Projects 148 \$37,015 2 \$4,000 \$49,105 405 - 697 Brittania Dr WARP/ERALE Allerham Rd 51 m wide path Other Council Projects 147 \$55,637 2 \$4,000 \$40,687 406 - 159 Governmerk Dad SUMMERLAND POINT Summerland Point Rooreable Review Gordon Are 15 m wide path Other Council Projects 147 \$55,637 2 \$4,000 \$40,682 406 - 459 Jones Avenue TOUNE KY Hammond Road Barnard Cres 15 m wide path Other Council Projects 147 \$55,637 2 \$4,000 \$40,692 406 - 451 Jones Avenue TOUNE KY Hammond Road B		1050			In fill eastern side four sections.	In fill eastern side four sections.									10+
- 319 Abert Waner Dhre WARPERVALE Aldernham Rd St Abars Rd 1.5m wide path Other Council Prigets 148 \$55,639 2 \$4,000 \$40,929 406 - 697 Britmian Dr WATAHOBBI Meadow Rd 1.5m wide path Other Council Prigets 147 \$55,637 2 \$4,000 \$40,083 407 - 680 Nethrost Ave WATAHOBBI Coder Gose Tempson Place 15m wide path Other Council Prigets 147 \$58,687 2 \$4,000 \$40,082 408 - 159 Government Road SUMMESLAND POINT Summerial Road Good Ave 15m wide path Other Council Prigets 147 \$58,677 2 \$4,000 \$40,082 408 - 658 Eastern Road NELAPREY VALE Maxeon D Grands Road 15m wide path Other Council Prigets 146 \$55,603 2 \$4,000 \$40,062 440,64 411 - 014 Burdara Aremoue WARRERAL Exetinpath A, RHV											2				10+
- 997 Britman Dr WATAV008B Meadow Rd 1.5m wide pail Other Council Projects 147 155.687 2 54.000 540.687 4607 - 650 Northoot Ave 15m wide pail Other Council Projects 147 155.687 2 54.000 540.687 460 - 159 Governmert Road SUMMERLAND POINT Summertaind Point Rooreadin Reserve Gordon Ave 15m wide pail Other Council Projects 147 356.687 2 54.000 540.627 409 - 650 Northoor Reserve TOUNLEY VALE Manson Dr Grande Pace Sim wide pail Other Council Projects 146 356.637 2 54.000 540.623 410 - 459 Jones Avenue TOUNLEY Hammond Road Barnard Cres 15m wide pail Other Council Projects 146 356.637 2 54.000 540.605 411 - 1014 Burdara Avenue 15m wide pail Other Council Projects 140 355.030 2											2				10+
- 697 Brittmin Dr WATAV00BI Meadow Rd 1.5m wide pail Other Council Prepets 147 536,687 2 54,000 540,687 400 - 650 Northoot Ave WATAV00BI Columner Road 51,000 167 536,687 2 54,000 540,687 408 - 159 Governmert Road SUMMERLAND POINT Summertind Point Rocreation Reserve Gordon Ave 1.5m wide pail Other Council Prepets 147 536,627 2 54,000 540,622 409 - 459 Jones Avenue TOURLEY Mammond Road Barnard Cres 1.5m wide pail Other Council Prepets 146 536,623 2 54,000 540,625 410 - 459 Jones Avenue TOURLEY Hammond Road Barnard Cres 1.5m wide pail Other Council Prepets 146 536,023 2 54,000 540,603 411 - 1014 Burdar Avenue Materia Marnue 1.5m wide pail Other Council Prepets 146											2				10+
- 680 Northoott Ave WATAV08B Cedar Close Tempson Place 1.5m wide public View Council Projects 147 \$35,667 2 \$4,000 \$40,667 408 - 159 Governmert Road SUMMEE/LAVE DOINT Summerial Projects 167 \$35,667 2 \$4,000 \$40,667 408 - 862 Eastern Road NUMEE/LAVE VIALE Manson Dr Grandia Place 15m wide publi Dher Council Projects 146 \$36,632 2 \$4,000 \$40,662 410 - 459 Jones Annue TOULE/Y Hammond Road Barrand Ces 15m wide publi Dher Council Projects 146 \$36,604 2 \$4,000 \$40,602 411 - 1014 Bundara Annua VMMEE/AL Lake View Road Exating public All HC Anla Annua 15 m wide publi Dher Council Projects 144 \$36,103 2 \$4,000 \$40,052 413 - 427 Shaw Road NLAPREY VIALE Wyong Road Edension thous of nicro is end fielt 15m wid		697									2				10+
- 862 Eastern Road NULLARREY VALE Nameson Dr. Grands Plade 15m wide path Other Council Prigets 146 538.633 2 54.000 540.023 410 - 459 Jones Avenue TOURLEY Hammon Road Barnad Ces 15m wide path Other Council Prigets 146 538.633 2 54.000 540.002 410 - 1014 Bundara Avenue TSm wide path Other Council Prigets 136 538.633 2 54.000 540,000 411 - 1014 Bundara Avenue WAMBERAL Lake View Road Exeting path Apt 161,2A via Avenue 1.5m wide path Other Council Prigets 130 332,200 4 540,000 540,000 440,000		680									2				10+
- 862 Eastern Road KILLARNEY VALE Manson Dr Grandia Place 1.5m wide path Other Council Projects 146 \$55,653 2 \$4,000 \$496,823 410 - 459 Jones Avenue ULAURLEY VALE Harmon Road Barrana Cres 1.5m wide path Other Council Projects 146 \$55,654 2 \$4,000 \$496,820 411 - 1014 Bundran Annue WAMERAL Lake View Road Exating path Ad HV2 Afla Avenue 1.5m wide path Other Council Projects 104 \$53,000 4 \$8,000 \$40,000 \$413 - 427 Shaw Road NILLARNEY VALE Wyong Road Fendale St 1.5m wide path Other Council Projects 144 \$35,002 2 \$40,000 \$40,002 414 - 427 Shaw Road NILLARNEY VALE Wyong Road Fendale St 1.5m wide path Other Council Projects 144 \$35,002 2 \$40,000 \$40,002 414 - 1066 Paotic Avenue ETTAL,OH											2				10+
- 1014 Bundera Answur WAMBERAL Lake Vers Road Exating path Ad (HIC) Alla Annue 1.5m wide path Other Council Prigets 130 \$32,500 4 \$8,000 \$40,500 412 - 653 Runkly Steet BATELU BAY Baramun6 Place Sirra Are 1.5m wide path Other Council Prigets 144 \$33,100 2 \$40,000 \$40,002 413 - 427 Shaw Road NILLARIEY VALE Wyong Road Pendae St. 1.5m wide path Other Council Prigets 144 \$38,1002 2 \$40,000 \$40,002 413 - 1066 Place Annue ETTAL,OHS neinH31 & H02 toth toked meach Edension flom back of whops one of fierb 1.5m wide path Other Council Prigets 160 \$40,000 30 \$40,002 415 - 1066 Place Annue ETTAL,OHS neinH31 & H02 toth toked meach Edension flom back of whops one of fierb 1.5m wide path Other Council Prigets 160 \$40,000 30 \$40,000 316 \$40,000 30 \$40,000			Eastern Road	KILLARNEY VALE	Mawson Dr	Grandis Place	1.5m wide path	Other Council Projects			2				10+
- 1014 Bundrar Axenue WAMBERAL Lake Vew Road Exiting path Adj. HV2 Arla Axenue 1.5m wide path Other Council Projects 130 \$32,00 4 88,000 \$40,500 412 - 635 Routhly Steet BaTRAU BAY Batramania Piace Similar Axenue 1.5m wide path Other Council Projects 144 \$36,100 2 \$4,000 \$40,500 413 - 427 Shaw Road NLLARVEY VALE Wyong Road Femdale 51 15m wide path Other Council Projects 144 \$36,100 2 \$4,000 \$40,000 413 - 1066 Paotic, Avenue ETAL,ONG nearH31 & KD2 both soles 80m each Extension from back of alops to end of kerb 1,5m wide path Other Council Projects 160 \$40,000 \$40 416 - 300 Abert Wame Dhive WARNER/RALE Rakey Road Abertham Rd 1,5m wide path Other Council Projects 144 \$35,803 2 \$4,000 \$39,960 416 - 450 Dog Trap Rd OU											2				10+
· 427 Shaw Read HLLARREY VALE Wyong Read Femdale St. 1.5m wide path Other Council Projects 144 \$36,032 2 \$4,000 \$416 - 1086 Paudic Avenue ETALONG near H31 & H32 both sides 80m each Extension thom back of shops to end of kerb 1.5m wide path Other Council Projects 160 \$40,000 \$415 - 320 Abert Wanne Drive WARNE RVALE Raitway Road Abertham Rd 1.5m wide path Other Council Projects 144 \$35,803 2 \$4,000 \$39,983 416 - 320 Abert Wanne Drive WARNE RVALE Raitway Road Abertham Rd 1.5m wide path Other Council Projects 144 \$35,803 2 \$4,000 \$39,963 416 - 450 Dog Trap Rd OURINBAH Leeder Road Dog Trap Roundbourt 1.5m wide path Other Council Projects 142 \$35,560 2 \$4,000 \$39,960 417 - 173 Caram Bird SUMMERELANAD PDINT Kultaroo Road <											4				10+
1086 Plantic Avenue ETTAL.ONG nearH31 & H02 both sides 80m each Extension from back of shops to end of kerb 1.5m wide path Other Council Projects 160 \$40,000 30 \$40,000 415 - 320 Abert Wamer Drive WAP/ER/ALE Railway Road Aldersham Rd 1.5m wide path Other Council Projects 144 \$35,983 2 \$4,000 \$39,983 416 - 450 Dog Trap Rd OURINBAH LeederRoad Dog Trap Roundabourt 1.5m wide path Other Council Projects 144 \$35,983 2 \$4,000 \$39,983 416 - 173 Carma Bivd SUMMER/LAVP POINT Kularoo Road Gurain Pace 1.5m wide path Other Council Projects 142 \$35,545 2 \$4,000 \$39,950 417 - 173 Carma Bivd SUMMER/LAVP POINT Kularoo Road Gurain Pace 1.5m wide path Other Council Projects 142 \$35,545 2 \$4,000 \$39,9545 418		853			Barramundi Place						2				10+
- 320 Abert Wamer Drive WAP/ER/XLE Railway/Road Addenham /Rd 15m wide path Other Council Projects 144 \$35,983 2 \$4,000 \$339,983 416 - 450 Dog Tmap Roundabourt 1.5m wide path Other Council Projects 142 \$35,560 2 \$4,000 \$339,560 417 - 173 Came Bivd SUMMER/LAVA POINT Kultaroo Road Gurani Pace 1.5m wide path Other Council Projects 142 \$35,540 2 \$4,000 \$339,545 418		427				1 de induite de					2				10+
- 450 Dog Trap Rd OURINIBAH Leeder Road Oog Trap Roundabount 1.5m wide pail Other Council Presets 142 355,650 2 \$4,000 339,550 417 - 173 Caram Bird SUMMERLAND POINT Kilanoo Road Guarai Race 1.5m wide pail Other Council Presets 142 355,545 2 \$4,000 339,550 417		1086			near H31 & H32 both sides 80m each										10+
- 450 Dog Trap Rd OURINIBAH Leeder Road Oog Trap Roundabount 1.5m wide pail Other Council Presets 142 355,650 2 \$4,000 339,550 417 - 173 Caram Bird SUMMERLAND POINT Kilanoo Road Guarai Race 1.5m wide pail Other Council Presets 142 355,545 2 \$4,000 339,550 417		320									2				10+
- 173 Cams Blvd SUMMERLAND POINT Kullaroo Road Gurrai Place 1.5m wide path Other Council Projects 142 \$35,545 2 \$4,000 \$39,545 418					Leeder Road	Dog Trap Roundabount	1.5m w/de path	Other Council Projects			2				10+
- 852 Ruihby Steet BATEAU BAY Bosun Close Barramundi Place 1.5m wide path Other Council Projects 142 \$35.526 2 \$4.000 \$339.526 419		173			Kullaroo Road	Gurrai Place					2	\$4,000			10+
		852	Rushby Street	BATEAU BAY	Bosun Close	Barramundi Place	1.5m wide path	Other Council Projects	142	\$35,526	2	\$4,000	\$39,526	419	10+

				Infrastructure - Other Council Projects							TOTAL:		\$53,548,172	
Norks Priority	ID	Road Name	Suburb Name	To	From	Description of Work	Priority	Length	Total Length Cost	No. of Kerb Ramps	Kerb Ramp Cost	Total Cost	Cost_Rank	Year
	232	Woolana Ave Pacific St	HALEKULANI LONG JETTY	Ulara Ave	Doyle Ave Watkins Street	1.5m wide path	Other Council Projects	142	\$35,489 \$35,451	2	\$4,000	\$39,489 \$39,451	420	10+
	364			Nirvana Street		1.5m wide path	Other Council Projects			2	\$4,000		421	10+
	531	The Corso	GOROKAN BUFF POINT	Ocean View Road	Suncrest Pde		Other Council Projects	142	\$35,439	2	\$4,000	\$39,439	422	10+
-	557	Bruce Road		Mootay Close	Narambi Road		Other Council Projects	142	\$35,406	2	\$4,000	\$39,406	423	10+
-	571	Gorokan Drive	LAKE HAVEN	Cristopher Crescent	Gorokan Drive	1.5m wide path		141	\$35,285	2	\$4,000	\$39,285	424	10+
-	597	Shakespeare Ave	BATEAU BAY	Kipling Drive	Masefield Avenue	1.5m wide path	Other Council Projects	141	\$35,168	2	\$4,000	\$39,168	425	10+
-	278	Bungary Road	NORAH HEAD	Park Street	Wilfred Barrett Drive	1.5m wide path		140	\$35,084	2	\$4,000	\$39,084	426	10+
	221	Ulana Ave	HALEKULANI	Manoa Road	Sunrise Ave		Other Council Projects	140	\$34,947	2	\$4,000	\$38,947	427	10+
	455	Hammond Road	TOUKLEY	Jones Ave	Fravent St	1.5m wide path	Other Council Projects	139	\$34,839	2	\$4,000	\$38,839	428	10+
-	1032	Coburg Street	EAST GOSFORD	Lushington Street (west side)	Wells Street	1.5m wide path	Other Council Projects	155	\$38,750		\$0	\$38,750	429	10+
-	837	Budgewoi Rd	NORAVILLE	Main Road	Ada Avenue	1.5m wide path	Other Council Projects	137	\$34,348	2	\$4.000	\$38,348	430	10+
	321	Silverbirch Ave	MARDI	Riveroak Drive	Riveroak Drive		Other Council Projects	137	\$34,190	2	\$4.000	\$38,190	431	10+
	832	Park	HAMLYN TERRACE	Lakewood Drive	Park	1.5m wide path	Other Council Projects	136	\$34.042	2	\$4,000	\$38.042	432	10+
	416	Hume Blvd	KILLARNEY VALE	Brooke Ave	Shortland Ave	1.5m wide path	Other Council Projects	135	\$33.796	2	\$4,000	\$37,796	433	10+
	657	Kurraba Parade	BERKELEY VALE	Kerry Crescent	Kurraba Parade	1.5m wide path	Other Council Projects	134	\$33,584	2	\$4,000	\$37,584	434	10+
<u> </u>	314	Warnervale Rd	HAMLYN TERRACE	Hamiyo Rd	Stan Johnson Drive	1.5m wide path	Other Council Projects	134	\$33,514	2	\$4,000	\$37,514	435	10+
<u> </u>		Ward Street	GOSFORD	To existing at HN8	From Holden Street		Other Council Projects	150	\$37,500	4	\$0	\$37,500	436	10+
<u> </u>	942		GOSFORD										430	
<u> </u>	919	Donnison Street	AVOCA BEACH	To HN207	Olm Handrail south side of Donnison Street from John White		Other Council Projects Other Council Projects	150	\$37,500 \$37,500		\$0 \$0	\$37,500 \$37,500	43/	10+
	928	Avoca Drive			From Eastern end of bridge	1.5m wide path								10+
-	1047	North Crescent	NORTH GOSFORD	From Glennie Street to	Oakglen Rd	1.5m wide path	Other Council Projects	150	\$37,500		\$0	\$37,500	439	10+
	1104	Avoca Drive	KINCUMBER	to entrance of Uniting Church.	& realign existing path to school boundary from Avoca Drive		Other Council Projects	150	\$37,500		\$0	\$37,500	440	10+
	238	St Lawrence Ave	BLUE HAVEN	Daintree Cr	Daintree Cr	1.5m wide path	Other Council Projects	133	\$33,354	2	\$4,000	\$37,354	441	10+
	410	Kauai Ave	CHITTAWAY BAY	Chittaway Road	Moui Ave	1.5m wide path	Other Council Projects	133	\$33.302	2	\$4,000	\$37,302	442	10+
. 1	402	Tumbi Creek Road	BERKELEY VALE	Bon Mace Close	Clare Mace Cres	1.5m wide path		133	\$33,243	2	\$4,000	\$37,243	443	10+
	568	Robson Ave	GOROKAN	Wyuna Close	Gorokan Drive	1.5m wide path	Other Council Projects	132	\$32.947	2	\$4.000	\$36.947	444	10+
	655	Kerry Crescent	BERKELEY VALE	Kurraba Parade	Jean Ave	1.5m wide path	Other Council Projects	132	\$32,941	2	\$4,000	\$36,941	445	10+
		Armidale Street	THE ENTRANCE	Oakland Avenue	Copnor Avenue			132	\$32,649	<u>6</u>	\$4,000	\$36,649	446	10+
	627	Armoale Street	THE ENTRANCE KANWAL				Other Council Projects	131	\$32,649 \$32,644	2	\$4,000 \$4,000	\$36,649	446	
	747	0		Pacific Highway	Gavin Way	1.5m wide path	Other Council Projects			2				10+
-	688	De Lisle Drive	WATANOBBI	Gowrie Cl	Ninian Cl	1.5m wide path	Other Council Projects	130	\$32,571	2	\$4,000	\$36,571	448	10+
-	258	James Road	TOUKLEY	Thomas Road	Norman Street	1.5m wide path	Other Council Projects	129	\$32,206	2	\$4,000	\$36,206	449	10+
-	605	Norberta Street	THE ENTRANCE	Oakland Avenue	The Entrance Road	1.5m wide path	Other Council Projects	129	\$32,158	2	\$4,000	\$36,158	450	10+
	117	Kitchener Road	LONG JETTY	Anzac Road	Sutton Ave	1.5m wide path	Other Council Projects	127	\$31,843	2	\$4,000	\$35,843	451	10+
	578	Carol Close	LAKE MUNMORAH	Carol Close	Elizabeth Bay Drive	1.5m wide path	Other Council Projects	127	\$31,794	2	\$4,000	\$35,794	452	10+
	198	Rosemount Ave	LAKE MUNMORAH	Azalea Close	Elizabeth Bay Road	1.5m wide nath	Other Council Projects	127	\$31,781	2	\$4.000	\$35,781	453	10+
	177	Llovd Ave	CHAIN VALLEY BAY	Bridge Ave	Elabana Ave	1.5m wide path	Other Council Projects	127	\$31,657	2	\$4,000	\$35,657	454	10+
<u> </u>		Guardian Road	WATANOBBI	Weaver Cr	Coronet Park	1.5m wide path	Other Council Projects	127	\$31,645	2	\$4,000	\$35,645	455	10+
<u> </u>	703									2				
	626	Armidale Street	THE ENTRANCE	Copnor Avenue	Oakland Avenue	1.5m wide path	Other Council Projects	125	\$31,204	2	\$4,000	\$35,204	456	10+
-	691	Brittania Dr	WATANOBBI	Pacific Highway	Watanobbi Park	1.5m wide path		125	\$31,193	2	\$4,000	\$35,193	457	10+
	816	Noamunga Crescent	GWANDALAN	Koowong Road	Rocco Lane		Other Council Projects	125	\$31,168	2	\$4,000	\$35,168	458	10+
-	401	Panorama Parade	BERKELEY VALE	Bundilla Parade	Lakedge Ave	1.5m wide path	Other Council Projects	124	\$31,076	2	\$4,000	\$35,076	459	10+
-	1092	Picnic Parade	ETTALONG	Maitland Bay Drive	Northern end infill, eastern side from Flathead Road	1.5m wide path	Other Council Projects	140	\$35,000		\$0	\$35,000	460	10+
	695	Brittania Dr	WATANOBBI	Argyle Street	Camden Way	1.5m wide path	Other Council Projects	124	\$30,940	2	\$4,000	\$34,940	461	10+
	671	Hutton Road	THE ENTRANCE NORTH	Bondi Rd	Coogee Avenue	1.5m wide path	Other Council Projects	124	\$30,939	2	\$4.000	\$34,939	462	10+
	357	Watkins Street	LONG JETTY	Swaling Street	Sud St		Other Council Projects	124	\$30,908	2	\$4,000	\$34,908	463	10+
	454	Fravent St	TOUKLEY	Hammond Road	Main Road	1.5m wide path	Other Council Projects	124	\$30,900	2	\$4.000	\$34,901	464	10+
<u> </u>		Minnesota Road	WOONGARRAH	Minnesota Road	Hawatha Road			124	\$30,801	2	\$4,000	\$34,901	465	10+
	868					1.5m wide path				2				
	514	Narambi Road	BUFF POINT	Bruce Road	Cox Close	1.5m wide path	Other Council Projects	123	\$30,786	2	\$4,000	\$34,786	466	10+
	675	Hutton Road	THE ENTRANCE NORTH	Hutton Road	Roberts Street	1.5m wide path	Other Council Projects	123	\$30,627	2	\$4,000	\$34,627	467	10+
	179	Pacific Hwy	LAKE MUNMORAH	Tall Timbers Road	Colongra Bay Road	1.5m wide path	Other Council Projects	122	\$30,533	2	\$4,000	\$34,533	468	10+
	302	Wahroonga Road	KANWAL	Hughes Ave	Discombe Ave	1.5m wide path	Other Council Projects	122	\$30,479	2	\$4,000	\$34,479	469	10+
-	335	Bottlebrush Drive	GLENNING VALLEY	Honeysuckle Place	Paim Close		Other Council Projects	122	\$30.419	2	\$4.000	\$34,419	470	10+
	820	Charmhaven Ave	CHARMHAVEN	Chamhaven Ave	Charmhaven Ave	1.5m wide path	Other Council Projects	121	\$30.264	2	\$4.000	\$34,264	471	10+
		Wahroonga Rd	KANWAL	Wahroonga Rd	Wahroonga Rd	1.5m wide path	Other Council Projects	121	\$30.167	2	\$4,000	\$34,167	472	10+
<u> </u>	830	Bent Street	THE ENTRANCE	Wilfred Barret Drive	Oakland Avenue	1.5m wide path	Other Council Projects	120	\$30,006	2	\$4,000	\$34,006	473	10+
<u> </u>	606			Annual between Orders Dri						2			474	
<u> </u>	1045	Woy Woy Road	HORSFIELD BAY	Access between Cuigoa Rd	forsfield Rd inc K&G, retaining walls, drainage, Ramps, refug	1.5m wide path	Other Council Projects	120	\$30,000	2	\$4,000	\$34,000		10+
-	274	Read St	CANTON BEACH	Belebowrie Street	Northern End Of Read Street	1.5m wide path	Other Council Projects	120	\$29,972	2	\$4,000	\$33,972	475	10+
-	692	Brittania Dr	WATANOBBI	Guardian Drive	Chaiman Crescent	1.5m wide path	Other Council Projects	120	\$29,940	2	\$4,000	\$33,940	476	10+
-	1113	Tom Close	LISAROW	to cul de sac - either side	Full length from Pemberton Boulevarde		Other Council Projects	135	\$33,750		\$0	\$33,750	477	10+
	905	Empire Bay Drive	BENSVILLE	Nerang Rd	Hunty Rd	1.5m wide path		135	\$33,750		\$0	\$33,750	478	10+
	1043	Mara Close	MOONEYMOONEY	From Point Road, full length.	From Point Road, full length.	1.5m wide path	Other Council Projects	135	\$33,750		\$0	\$33,750	479	10+
-	1069	Brisbane Water Drive	WEST GOSFORD	HN274	Coorumbine Creek north to	1.5m wide path	Other Council Projects	135	\$33,750		\$0	\$33,750	480	10+
	654	Kerry Crescent	BERKELEY VALE	Erin Ave	Kurraba Parade	1.5m wide path	Other Council Projects	119	\$29,730	2	\$4,000	\$33,730	481	10+
			NARARA	HN26 Coolawin Circle inc 3 x kerb ramps	Penico Ciose (Infil)		Other Council Projects	110	\$27,500	3	\$6,000	\$33,500	482	10+
	881	Coolawin Circle						118	\$29,492	2	\$4,000	\$33,492	483	10+
 +	883			Slate Park		1.5m wide nath	Other Council Projects 1				\$4,000	\$33,482	484	10+
-	717	Budgewoi Rd	BUDGEWO	Slade Park	Budgewoi Rd	1.5m wide path	Other Council Projects			2				
-	717	Budgewoi Rd Government Road	BUDGEWOI SUMMERLAND POINT	Gordon Ave	Omega Ave	1.5m wide path	Other Council Projects	118	\$29,482	2				
-	717 160 959	Budgewoi Rd Government Road Beane Street West	BUDGEWOI SUMMERLAND POINT GOSFORD	Gordon Ave From Racecourse Road	Omega Ave To existing path at car park entry opp HN15	1.5m wide path 1.5m wide path	Other Council Projects Other Council Projects	118 125	\$29,482 \$31,250	2	\$2,000	\$33,250	485	10+
	717 160 959 776	Budgewoi Rd Government Road Beane Street West Chairman Crescent	BUDGEWOI SUMMERLAND POINT GOSFORD WATANOBBI	Gordon Ave From Racecourse Road Chairman Crescent	Omega Ave To existing path at car park entry opp HN15 Eventt Place	1.5m wide path 1.5m wide path 1.5m wide path	Other Council Projects Other Council Projects Other Council Projects	118 125 116	\$29,482 \$31,250 \$29,077	2 1 2	\$2,000 \$4,000	\$33,250 \$33,077	485 486	10+
	717 160 959 776 564	Budgewoi Rd Government Road Beane Street West Chairman Crescent The Cut	BUDGEWOI SUMMERLAND POINT GOSFORD WATANOBBI MANNERING PARK	Gordon Ave From Racecourse Road Chairman Crescent Keniworth Street	Omega Ave To existing path at car park entry opp HN15 Event Place Peweril Street	1.5m wide path 1.5m wide path 1.5m wide path 1.5m wide path	Other Council Projects Other Council Projects Other Council Projects Other Council Projects	118 125 116 116	\$29,482 \$31,250 \$29,077 \$29,058	2 1 2 2	\$2,000 \$4,000 \$4,000	\$33,250 \$33,077 \$33,058	485 486 487	10+ 10+ 10+
	717 160 959 776	Budgewoi Rd Government Road Beane Street West Chairman Crescent	BUDGEWOI SUMMERLAND POINT GOSFORD WATANOBBI MANNERING PARK KANWAL	Gordon Ave From Racecourse Road Chairman Crescent	Omega Ave To existing path at car park entry opp HN15 Eventt Place	1.5m wide path 1.5m wide path 1.5m wide path 1.5m wide path 1.5m wide path	Other Council Projects Other Council Projects Other Council Projects	118 125 116 116 116	\$29,482 \$31,250 \$29,077	2 1 2 2 2	\$2,000 \$4,000 \$4,000 \$4,000	\$33,250 \$33,077 \$33,058 \$33,049	485 486 487 488	10+ 10+ 10+ 10+
-	717 160 959 776 564 869	Budgewoi Rd Government Road Beane Street West Chairman Crescent The Cut	BUDGEWOI SUMMERLAND POINT GOSFORD WATANOBBI MANNERING PARK	Gordon Ave From Racecourse Road Chairman Crescent Keniworth Street	Omega Ave To existing path at car park entry opp HN15 Event Place Peweril Street	1.5m wide path 1.5m wide path 1.5m wide path 1.5m wide path	Other Council Projects Other Council Projects Other Council Projects Other Council Projects	118 125 116 116	\$29,482 \$31,250 \$29,077 \$29,058	2 1 2 2 2 2 2	\$2,000 \$4,000 \$4,000	\$33,250 \$33,077 \$33,058	485 486 487	10+ 10+ 10+
-	717 160 959 776 564 869 436	Budgewoi Rd Government Road Beane Street West Chairman Crescent The Cut Wallarah Road	BUDGEWOI SUMMERLAND POINT GOSFORD WATANOBBI MANNERING PARK KANWAL MARDI	Gordon Ave From Racecourse Road Chairman Crescent Kenilworth Street Walker Avenue Woodbury Park Drive	Omega Ave To existing path at car park entry opp HN15 Eventt Place Pevent Street Wallarah Road	1.5m wide path 1.5m wide path 1.5m wide path 1.5m wide path 1.5m wide path	Other Council Projects Other Council Projects Other Council Projects Other Council Projects Other Council Projects	118 125 116 116 116	\$29,482 \$31,250 \$29,077 \$29,058 \$29,049	2 1 2 2 2 2 2 2 2	\$2,000 \$4,000 \$4,000 \$4,000	\$33,250 \$33,077 \$33,058 \$33,049	485 486 487 488 488 489	10+ 10+ 10+ 10+ 10+
-	717 160 959 776 564 869 436 263	Budgewoi Rd Government Road Beane Street West Chairman Crescent The Cut Wallarah Road Brickendon Ave	BUDGEWOI SUMMERLAND POINT GOSFORD WATANOBBI MANNERING PARK KANWAL	Ordson Ave From Racecourse Road Chairman Crescont Kenlavorh Street Walker Avenue Woodbury Park Drive Haurgaves Street	Onega Ave To existing path at car park entry opp HV15 Event1 Pace Peven1 Street Watarah Road Hawtonn Pace Main Road	1.5m wide path 1.5m wide path 1.5m wide path 1.5m wide path 1.5m wide path 1.5m wide path 1.5m wide path	Other Council Projects Other Council Projects Other Council Projects Other Council Projects Other Council Projects Other Council Projects Other Council Projects	118 125 116 116 116 116 116	\$29,482 \$31,250 \$29,077 \$29,058 \$29,049 \$28,919	2 1 2 2 2 2 2 2 2	\$2,000 \$4,000 \$4,000 \$4,000 \$4,000	\$33,250 \$33,077 \$33,058 \$33,049 \$32,919	485 486 487 488	10+ 10+ 10+ 10+ 10+ 10+
	717 160 959 776 564 869 436 263 1010	Budgewoi Rd Government Road Beane Street West Chairman Crescent The Cut Wallarah Road Brickendon Ave Athol Street Hilicrest Street	BUDGEWOI SUMMERLAND POINT QOSFORD WATANOBBI MANNERING PARK KANWAL MARDI TOURLEY TERRIGAL	Cordon Ave From Rececourse Road Charman Crescent Kenikooth Street Walker Avenue Woodbury Park Drive Hear Woodbury Park Drive Hear Street northem side. Avound the bend	Onlega Ave To existing path at car park entry opp HV15 Event Place Peeral Street Watarah Road Hawthorn Place Main Road From existing opposter HV15 Hillcrest Street	1.5m wide path 1.5m wide path 1.5m wide path 1.5m wide path 1.5m wide path 1.5m wide path 1.5m wide path	Other Council Projects Other Council Projects	118 125 116 116 116 116 116 115 130	\$29,482 \$31,250 \$29,077 \$29,058 \$29,049 \$28,919 \$28,842 \$32,500	2 1 2 2 2 2 2 2	\$2,000 \$4,000 \$4,000 \$4,000 \$4,000 \$4,000 \$4,000 \$0	\$33,250 \$33,077 \$33,058 \$33,049 \$32,919 \$32,842 \$32,500	485 486 487 488 489 490 490 491	10+ 10+ 10+ 10+ 10+ 10+ 10+ 10+
	717 160 959 776 564 869 436 263 1010 1091	Budgewoi Rd Government Road Beane Street West Chairman Crescent The Cut Walarah Road Brickendon Ave Athol Street Hillcrest Street Gerda Road	BUDGEWOI SUMMERLAND POINT OOSFORD WATANOBBI MANNERING PARK KANWAL MARCI TOUKLEY TERRIGAL MACMASTERS BEACH	Orston Ave Prom Racrosurse Baad Chairman Crescent Kenikodh Street Walter Avenue Woodbuy Park Drive Heysons Street northem side. Around the bend Marine Parade	Omiga Ave To existing park erry cop HV15 Event Place Peneril Street Wataran Road Hawhorn Road Main Road Prom existing opposet HV15 Hilloret Street From Add through Benavie Res	1.5m wide path 1.5m wide path	Other Council Projects Other Council Projects	118 125 116 116 116 116 115 130 130	\$29,482 \$31,250 \$29,077 \$29,058 \$29,049 \$28,919 \$28,842 \$32,500 \$32,500	2 1 2 2 2 2 2 2	\$2,000 \$4,000 \$4,000 \$4,000 \$4,000 \$4,000 \$0 \$0 \$0	\$33,250 \$33,077 \$33,058 \$33,049 \$32,919 \$32,842 \$32,500 \$32,500	485 486 487 488 489 490 491 492	10+ 10+ 10+ 10+ 10+ 10+ 10+ 10+
	717 160 959 776 564 869 436 263 1010 1091 311	Budgewol Rd Government Road Beane Street West Chairman Crescent The Cut Walarah Road Brickendon Ave Athol Street Hitcrest Street Gerda Road Pardalobe Way/ Kite Cres	BUDGEWOI SUMMERLAND POINT OOSFORD WATANOBBI MINNERING PARK KANWAL MARCH TOUKLEY TERROAL MACMASTERS BEACH HAMLIN TERRACE	Ooston Ave From Racecourse Road Chairman Creacent Kenlauoth Street Walker Avenue Woodbury Park Drive Hargraves Street HH45 Ena Street northem side. Around the bend Matrine Parado Pardalok WaryKte Cres	Oninga Ave To existing path at car park entry opp HN15 Event Pace Peveni Street Waltarah Road Hawhorn Pace Main Road From existing opposite HN15 Hilknest Street From Road through Benavie Res Cedawood Road	1.5m wide path 1.5m wide path	Other Council Projects Other Council Projects	118 125 116 116 116 116 116 115 130 130 114	\$29,482 \$31,250 \$29,057 \$29,058 \$29,049 \$28,919 \$28,842 \$32,500 \$32,500 \$32,500 \$28,445	2 1 2 2 2 2 2 2 2 2 2 2 2 2 2 2 2 2 2 2	\$2,000 \$4,000 \$4,000 \$4,000 \$4,000 \$0 \$0 \$0 \$0 \$4,000	\$33,250 \$33,077 \$33,058 \$33,049 \$32,919 \$32,842 \$32,500 \$32,500 \$32,500 \$32,445	485 486 487 488 489 490 491 492 493	10+ 10+ 10+ 10+ 10+ 10+ 10+ 10+ 10+
	717 160 959 776 564 869 436 263 1010 1091 311 815	Budgewol Rd Government Road Beane Street West Chairman Crescent The Cut Walarah Road Bickendon Ave Athol Street Hilicrest Street Gerda Road Pardatole Way KRC Cres Suncrest Pde	BUDGEWOI SUMMERLAND POINT OOSFORD WATANOBBI MANNEINS PARK KANWAL MARDI TOURLEY TERRÖAL MACMASTERS BEACH HAML'NI TERRACE OOROKAN	Conston Ave Prom Raceosurse Road Chairman Creatoret Kenikuoth Street Walter Avenue Woodbury Park Drive House Street northem side. Around the bend House Street northem side. Around the bend Matrine Parade Partacle Way/Kte Cres The Corso	Oringa Ave To existing path at car park entry cop HN15 Event Place Perent Street Watarah Road Hoshorn Roce Main Road Prom existing opporter HN15 Hillorest Street From existing opporter HN15 Hillorest Street From Load through Benavie Res Cedatwood Road Gibert Awnue	1.5m wide path 1.5m wide path	Other Council Projects Other Council Projects	118 125 116 116 116 116 115 130 130 130 114 113	\$29,482 \$31,250 \$29,077 \$29,058 \$29,049 \$28,842 \$32,500 \$32,500 \$32,500 \$32,500 \$32,500 \$32,500 \$32,500 \$32,500 \$32,500	2 1 2 2 2 2 2 2 2 2 2 2 2 2 2 2 2	\$2,000 \$4,000 \$4,000 \$4,000 \$4,000 \$4,000 \$0 \$0 \$0 \$0 \$4,000 \$4,000	\$33,250 \$33,077 \$33,058 \$33,049 \$32,919 \$32,842 \$32,500 \$32,500 \$32,245 \$32,253	485 486 487 488 489 490 491 492 493 493 494	10+ 10+ 10+ 10+ 10+ 10+ 10+ 10+ 10+ 10+
	717 160 959 776 564 869 436 263 1010 1091 311 815 760	Budgewol Rd Government Road Beane Street West Chairman Crescent The Cut Walarah Road Brickendon Ave Athol Street Hilcrest Street Hilcrest Street Gerda Road Pardalote Way/ Kite Cree Suncrest Pde Shave Road	BUDGEWOL SUMMERLAND PORT GOSFORD WATANOBB MANNERING PARK KNIWAL MARCH TOURLEY TERRGAL MACMASTERS BEACH HAMLINI TERRACE GOROKAN KILLAPREY VALE	Ordson Ave From Raceocurse Road Chairman Crescent Kenikooth Street Walker Avenue Woodbury Park Drive Hargarees Street HH45 Ena Street northem side. Arcund he bend Matrixe Parade Pardatole Way/Kite Cres The Cores Wyong Road	Onings Ave To existing path at car park entry opp HV15 Event Pace Pevel Street Waitarah Road Hawfrom Pace Main Road From existing opposite HV15 Hilcrest Street From Road through Benavie Res Cedawood Road Gibert Avenue Frendaë Street	1.5m wide path 1.5m wide path	Other Council Projects Other Council Projects	118 125 116 116 116 116 115 130 130 114 113 113	\$29,482 \$31,250 \$29,077 \$29,058 \$29,049 \$28,919 \$28,842 \$32,500 \$32,500 \$32,500 \$32,500 \$32,500 \$32,500 \$32,500 \$32,500 \$32,445 \$28,353 \$28,353	2 1 2 2 2 2 2 2 2 2 2 2 2 2 2 2 2 2	\$2,000 \$4,000 \$4,000 \$4,000 \$4,000 \$4,000 \$0 \$0 \$0 \$4,000 \$4,000 \$4,000 \$4,000	\$33,250 \$33,077 \$33,058 \$33,049 \$32,919 \$32,842 \$32,500 \$32,500 \$32,455 \$32,253 \$32,353	485 486 487 488 490 490 491 492 493 494 495	10+ 10+ 10+ 10+ 10+ 10+ 10+ 10+ 10+ 10+
	717 160 959 776 564 869 436 263 1010 1091 311 815 760 634	Budgewol Pd Government Poad Beans Street West Chaiman Crescent The Cut Walarah Road Brickendon Ave Arbol Street Hitrest Street Gerda Road Pardaidok Way Kde Cres Suncrest Pde Shaw Road Vales Road	BUDGEWOI SUMMERLAND POINT OOSFORD WATANOBBI MANNERING PARK KANWAL MANDI TOURLEY TERROAL MACMASTERS BEACH HAML'IN TERRACE OGROWAN KILLARNEY VALE MANNERING PARK	Conston Ave Prom Raceosurse Road Chairman Creacent Kenitauch Street Walker Avenue Woodbury Park Drive Hargzees Street HH45 Ena Street northem side. Andord the bend Marrine Parade Partable Way/Kite Cres The Cores Wyong Road Harwood Close	Crings Ave To existing path at car park entry cop HN15 Event Place Perent Street Watarah Road Hoshorn Roce Main Road From existing opporter HN15 Hillorest Street From existing opporter HN15 Hillorest Street From Acad through Denavie Res Cedatwood Road Cibert Avenue Fendale Street Vales Road	1.5m wide path 1.5m wide path	Other Council Projects Other Council Projects	118 125 116 116 116 116 115 130 130 114 113 113	\$29,442 \$31,250 \$29,077 \$29,058 \$29,049 \$28,949 \$32,500 \$33,500 \$33,500 \$28,445 \$28,353 \$28,445 \$28,353 \$28,342 \$38,340	2 1 2 2 2 2 2 2 2 2 2 2 2 2 2 2 2 2	\$2,000 \$4,000 \$4,000 \$4,000 \$4,000 \$4,000 \$0 \$0 \$0 \$0 \$4,000 \$4,000 \$4,000 \$4,000 \$4,000	\$33,250 \$33,077 \$33,058 \$33,049 \$32,919 \$32,842 \$32,500 \$32,500 \$32,500 \$32,500 \$32,500 \$32,445 \$32,353 \$32,342 \$32,340	485 486 487 489 490 491 491 492 493 494 495 496	10+ 10+ 10+ 10+ 10+ 10+ 10+ 10+ 10+ 10+
	717 160 959 776 564 869 436 263 1010 1091 311 815 760	Budgewol Rd Governmere Rbad Beane Street West Oriannan Crescent The Cut Walarah Road Brickendon Ave Anol Street Heicreit Street Gerda Road Dardaloit Way Kito Cres Suncrest Pole Share Road Vales Road Lakedge Ave	BUDGEWO SUMMERLAND DONT GOSFORD WATAHOBII MANNERING PAPK KANWAL MARCH TOURLEY TERRIGAL MICHASTERS BEACH HAMLINI TERRACE GOROKAI KILLARIEY VALE BERKELEY VALE	Conston Ave Prom Racecourse Road Chairman Crescent Kenikuoth Steet Walker Avenue Woodbury Park Drive Hargraves Steet HH55 Ena Steet northem side. Around the bend Marine Parade Paradole WaryKite Cres The Corso Wyong Road Harwood Close Jean Ave	Omoga Ave To existing path at car park entry opp Hi15 Event Place Walarah Road Haathorn Race Main Road From esisting oppoate Hi15 Hilcrest Street From Boad through Benavie Res Cedawood Road Gibert Avenue Fandae Street Vales Road Elane Avenue	1.5m wide path 1.5m wide path	Other Council Projects Other Council Projects	118 125 116 116 116 115 130 130 130 130 114 113 113 113	\$29,482 \$31,250 \$29,077 \$29,068 \$29,049 \$28,919 \$28,842 \$33,500 \$32,500 \$32,500 \$32,500 \$32,500 \$32,445 \$28,342 \$28,342 \$28,342 \$28,342 \$28,342	2 1 2 2 2 2 2 2 2 2 2 2 2 2 2 2 2 2 2 2	\$2,000 \$4,000 \$4,000 \$4,000 \$4,000 \$0 \$0 \$0 \$4,000 \$4,000 \$4,000 \$4,000 \$4,000 \$4,000 \$4,000 \$4,000	\$33,250 \$33,077 \$33,058 \$33,049 \$32,919 \$32,942 \$32,500 \$32,500 \$32,500 \$32,500 \$32,445 \$32,353 \$32,342 \$32,342 \$32,342 \$32,342 \$32,340	485 486 487 488 490 490 491 492 493 494 495 496 496 497	10+ 10+ 10+ 10+ 10+ 10+ 10+ 10+ 10+ 10+
	717 160 959 776 564 869 436 263 1010 1091 311 815 760 634 711	Budgewol Rd Governmere Rbad Beane Street West Oriannan Crescent The Cut Walarah Road Brickendon Ave Anol Street Heicreit Street Gerda Road Dardaloit Way Kito Cres Suncrest Pole Share Road Vales Road Lakedge Ave	BUDGEWO SUMMERLAND DONT GOSFORD WATAHOBII MANNERING PAPK KANWAL MARCH TOURLEY TERRIGAL MICHASTERS BEACH HAMLINI TERRACE GOROKAI KILLARIEY VALE BERKELEY VALE	Conston Ave Prom Racecourse Road Chairman Crescent Kenikuoth Steet Walker Avenue Woodbury Park Drive Hargraves Steet HH55 Ena Steet northem side. Around the bend Marine Parade Paradole WaryKite Cres The Corso Wyong Road Harwood Close Jean Ave	Omoga Ave To existing path at car park entry opp Hi15 Event Place Walarah Road Haathorn Race Main Road From esisting oppoate Hi15 Hilcrest Street From Boad through Benavie Res Cedawood Road Gibert Avenue Fandae Street Vales Road Elane Avenue	1.5m wide path 1.5m wide path	Other Council Projects Other Council Projects	118 125 116 116 116 116 115 130 130 114 113 113	\$29,482 \$31,250 \$29,077 \$29,068 \$29,049 \$28,919 \$28,842 \$33,500 \$32,500 \$32,500 \$32,500 \$32,500 \$32,445 \$28,342 \$28,342 \$28,342 \$28,342 \$28,342	2 1 2 2 2 2 2 2 2 2 2 2 2 2 2 2 2 2 2 2	\$2,000 \$4,000 \$4,000 \$4,000 \$4,000 \$0 \$0 \$0 \$4,000 \$4,000 \$4,000 \$4,000 \$4,000 \$4,000 \$4,000 \$4,000	\$33,250 \$33,077 \$33,058 \$33,049 \$32,919 \$32,942 \$32,500 \$32,500 \$32,500 \$32,500 \$32,445 \$32,353 \$32,342 \$32,342 \$32,342 \$32,342 \$32,340	485 486 487 488 490 490 491 492 493 494 495 496 496 497	10+ 10+ 10+ 10+ 10+ 10+ 10+ 10+ 10+ 10+
	717 160 959 776 564 869 436 263 1010 1091 311 815 760 634 711 308	Budgewon Rd Government Road Beans Street Viest Chaimman Crescent The Cot Wallarah Road Brickendon Ave Ahnol Street Gerda Road Padalotte Way Kito Cres Suncrest Pde Shave Road Liakedge Ave Sun Creti Road	BUDGEWO SUMMERLAND POINT OGSFORD WATANOBBI MAINLEINING PAR KANWAL MARCH TOURLEY TERRRGAL MACMASTERS BEACH HALLARKEY VALE MAINLERRGAL GOROKAN KELLARKEY VALE MAINLERND PAR BERRELEY VALE	Control Ave Prom Raceosurse Road Chairman Crescent Keniteuch Street Woldbury Park Drive Hargaxes Street HM45 Ena Street northem side. Around the bend Marrise Parade Partalok WayiKta Cles The Cores Wyong Road Harrood Close Jean Ave Weatm End Of Sun Ochid Road	Oninga Ave To existing path at car park entry cop HN15 Event Place Perent Sireet Walarah Road Hawthorn Place Main Road Prom existing oppoate HN15 Hilknest Street Finn Road through Benaive Res Cedanwood Road Gibbert Avenue Fendale Street Vales Road Elane Avenue Easter End Of Sun Ochd Road	1 Sm wide path 1 Sm wide path	Other Council Projects Other Council Projects	118 125 116 116 116 116 115 130 130 114 113 113 113 113 113	\$29,442 \$31,250 \$29,077 \$29,058 \$29,049 \$28,919 \$28,842 \$32,500 \$32,500 \$32,604 \$32,500 \$32,445 \$28,342 \$28,342 \$28,342 \$28,342 \$28,345 \$28,345	2 1 2 2 2 2 2 2 2 2 2 2 2 2 2 2 2 2 2 2	\$2,000 \$4,000 \$4,000 \$4,000 \$4,000 \$4,000 \$0 \$4,000 \$4,000 \$4,000 \$4,000 \$4,000 \$4,000	\$33,250 \$33,077 \$33,058 \$33,049 \$32,919 \$32,842 \$32,500 \$32,245 \$32,250 \$32,245 \$32,245 \$32,245 \$32,245 \$32,242 \$32,242 \$32,242 \$32,242 \$32,242	485 486 487 488 489 490 491 492 493 494 495 495 496	10+ 10+ 10+ 10+ 10+ 10+ 10+ 10+ 10+ 10+
	717 160 959 776 564 869 436 263 1010 1091 311 815 760 634 711 308 272	Budgewol Ri Governmer Road Bears Street West Chainna Conscent The Cut Walarah Road Sickendon Aw Ahnd Street Hilcreat Steet Gerda Road Vales Road Vales Road Lakedge Ave Sun Orchid Road Cochane Are	BUDGEWO SUMMERLAND DON'T GOSFORD WATAROBI MANNERING PAPK KANWAL MARDI TOURLEY TERRIGAL MICAUSTERS BEACH HAMLINI TERRACE GOROKAN KILLARIEY VALE BERKELEY VALE WOONGARBAH CANTON BEACH	Conton Ave Prom Racecourse Road Chairman Crescent Kenikuoth Steet Wolder Avenue Woodbury Park Drive Hargaraes Steet HH45 Ena Uter northem side. Around the bend Marine Parade Paradice Waryfride Cres The Corso Wyong Road Harwood Close Jean Ave Western End Of Sun Orchid Road Betebourte Street	Omoga Ave To existing path at car park entry opp Hi15 Eventit Place Perent Street Walarah Road Haarborn Race Main Road From esisting oppoate Hi15 Hilcrest Street From Road through Benavie Res Cedawood Road Gibert Avenue Faredae Street Vales Road Elaine Avenue Eastern End Of Sun Orchol Road Northern Codriane Ave	1.5m wide path 1.5m wide path	Other Council Projects Other Council Projects	118 125 116 116 116 116 115 130 130 130 114 113 113 113 113 113	\$29,482 \$31,250 \$29,077 \$29,058 \$29,049 \$28,049 \$28,049 \$33,500 \$33,500 \$33,500 \$33,500 \$33,500 \$33,500 \$32,440 \$28,340 \$28,340 \$28,340 \$28,351 \$28,340 \$28,351 \$28,352 \$28,355 \$28,35	2 1 2 2 2 2 2 2 2 2 2 2 2 2 2 2 2 2 2 2	\$2,000 \$4,000 \$4,000 \$4,000 \$4,000 \$0 \$0 \$4,000 \$4,000 \$4,000 \$4,000 \$4,000 \$4,000 \$4,000 \$4,000 \$4,000 \$4,000	\$33,250 \$33,077 \$33,058 \$33,049 \$32,919 \$32,842 \$33,500 \$32,244 \$32,242 \$33,242 \$33,242 \$33,242 \$33,242 \$33,242 \$33,244	485 486 487 488 489 490 491 492 493 494 495 496 496 496 499 499	10+ 10+ 10+ 10+ 10+ 10+ 10+ 10+ 10+ 10+
	717 160 959 9776 564 869 263 1010 1091 1091 1091 1091 1091 1091 815 760 634 711 308 272 647	Budgewon Rd Governmert Road Beans Street Viest Chaiman Crescent The Cut Walarah Road Brickendon Ave Ahol Street Heirost Street Gerda Road Pardalok Way Ket Cres Share Road Lakedge Ave Lakedge Ave Sun Orthi Road Cootnane Ave Kerry Cresont	BLOGEWO SUMMERLAND FORMT GOSFORD WATANOBI MWINERING PARK KAWWAL MARCH TORK, EY TERROAL MACHASTERS BEACH HAUL IN TERRACE GOROGAH KILLARKEY VALE BERKELEY VALE WOONGARRAH GANTON BEACH BERKELEY VALE	Control Ave Prom Raceosurse Road Chairman Crescent Kenitauch Street Walker Avenue Woodbury Park Drive Heagrase Street HM45 Ena Street northem side. Around the bend Marrise Paradale Paradale Way/Kte Cles The Cores Wayng Road Harriso Around Close Jean Ave Usam Are Weatim End Of Sun Ochid Road Betelowner Street Kerry Crescent	Oninga Ave To existing path at car park entry cop He15 Event Place Perent Sireet Walarah Road Haakhorn Place Man Road Prom existing copported He15 Hilknest Street From existing copported He15 Hilknest Street From Aud through Benaive Res Celdarwood Road Othert Avenue Fendale Street Vales Road Elastem Evenue Eastern Evd Of Sun Ochid Road Northern Codmare Ave Jean Avenue	1 Sm wide path 1 Sm wide path	Other Council Projects Other Council Projects	118 125 116 116 116 116 130 130 130 114 113 113 113 113 113	\$29,482 \$31,250 \$29,077 \$29,058 \$29,049 \$20,919 \$20,842 \$35,560 \$35,560 \$35,560 \$28,455 \$28,455 \$28,455 \$28,353 \$28,354 \$28,354 \$28,353 \$28,354 \$28,354 \$28,354 \$28,354 \$28,356 \$28,36	2 1 2 2 2 2 2 2 2 2 2 2 2 2 2 2 2 2 2 2	\$2,000 \$4,000 \$4,000 \$4,000 \$4,000 \$4,000 \$4,000 \$4,000 \$4,000 \$4,000 \$4,000 \$4,000 \$4,000 \$4,000 \$4,000 \$4,000 \$4,000	\$33,250 \$33,077 \$33,058 \$33,049 \$32,919 \$32,842 \$33,500 \$32,245 \$32,253 \$32,342 \$33,342 \$33,342 \$33,240 \$32,245 \$32,245 \$32,244 \$32,244 \$32,244	485 486 487 488 489 491 491 492 493 493 494 495 494 495 496 497 498 499 500	10+ 10+ 10+ 10+ 10+ 10+ 10+ 10+ 10+ 10+
	717 160 959 776 564 869 263 1010 1091 1091 1091 815 760 634 815 760 634 711 308 272 647 592	Budgewol Rd Governmere Rbad Bears Street West Crainina Conscent The Cut Walarah Road Bickendon Aw Ahol Street Hilcreat Steet Gerda Rbad Datable Way Rds Cres Suncrest Pde Shaw Road Uales Road Lakedge Ave Sun Crchil Road Cordnane Are Kerry Crescent Lakin Street	BUDGEWO SUMMERLAND DONT OGSFORD WATAROBI MANNERING PARK KANWAL MARDA TOURLEY TERRIGAL MICHAALSTERS BEACH HAALINI TERRACE GOROKAH KILLARIEY VALE BORDELY VALE BATEAU BAY	Conton Ave Prom Racecourse Road Chairman Crescent Kenikuoth Steet Walker Avenue Woodbury Park Drive Hargraves Steet HH55 Ena Steet northem side. Around the bend Metrice Parade Paradole WaryKite Cres The Corso Wyong Road Harwood Close Jean Ave Western End Of Sun Oschild Road Betelowine's Breet Kenry Crescent Atona Avenue	Omoga Ave To existing path at car park entry opp Hi15 Eventi Place Perent Street Walarah Road Haarborn Race Main Road From existing oppoate H115 Hilcrest Street From Road through Benavie Res Cedawood Road Gibert Avenue Eastern End Of Sun Orchol Road Nothen Codriane Ave Jaan Avenue Parkalde Avenue	1.5m wide path 1.5m wide path	Other Council Projects Other Council Projects	118 125 116 116 116 116 130 130 130 114 113 113 113 113 113 113 113 113	\$29,482 \$31,250 \$29,077 \$29,058 \$29,049 \$28,949 \$32,500 \$28,445 \$32,500 \$28,445 \$28,353 \$28,342 \$28,353 \$28,342 \$28,353 \$28,342 \$28,353 \$28,354 \$28,353 \$28,355 \$28,244 \$28,255 \$28,002	2 2 2 2 2 2 2 2 2 2 2 2 2 2 2 2 2 2 2	\$2,000 \$4,000 \$4,000 \$4,000 \$4,000 \$4,000 \$0 \$4,000 \$4,000 \$4,000 \$4,000 \$4,000 \$4,000 \$4,000 \$4,000 \$4,000 \$4,000 \$4,000	\$33,250 \$33,077 \$33,058 \$33,049 \$32,919 \$32,842 \$33,500 \$32,245	445 486 487 489 490 491 492 493 494 493 494 495 496 496 496 496 499 500 501	10+ 10+ 10+ 10+ 10+ 10+ 10+ 10+ 10+ 10+
	717 160 959 9776 564 869 263 1010 1091 1091 1091 1091 1091 1091 109	Budgewon Rd Governmert Road Beans Street Viest Chaiman Crescent The Cut Walarah Road Brickendon Ave Ahol Street Heirost Street Gerda Road Pardalok Way Ket Cres Share Road Lakedge Ave Lakedge Ave Sun Orthi Road Cootnane Ave Kerry Cresont	BLOGEWO SUMMERLAND FORMT GOSFORD WATANOBI MWINERING PARK KAWWAL MARCH TORK, EY TERROAL MACHASTERS BEACH HAUL IN TERRACE GOROGAH KILLARKEY VALE BERKELEY VALE WOONGARRAH GANTON BEACH BERKELEY VALE	Control Ave Prom Raceosurse Road Chairman Crescent Kenitauch Street Walker Avenue Woodbury Park Drive Heagrase Street HM45 Ena Street northem side. Around the bend Marrise Paradate Paradate Way/Kte Cles Dradate Way/Kte Cles The Cores Wayng Road Harriso Close Jean Ave Usam Are Usam Are Weatern End Of Sun Ochid Road Betelowner Street Kerry Crescent	Oninga Ave To existing path at car park entry cop He15 Event Place Perent Sireet Walarah Road Haakhorn Place Man Road Prom existing copported He15 Hilknest Sireet From existing copported He15 Hilknest Sireet From Aud through Benaive Res Celdarwood Road Othert Avenue Ferndale Siteet Vales Road Elastern Evenue Eastern Evd Of Sun Ochid Road Northern Cochrane Ave Jean Avenue	1 Sm wide path 1 Sm wide path	Other Council Projects Other Council Projects	118 125 116 116 116 116 130 130 130 114 113 113 113 113 113	\$29,482 \$31,250 \$29,077 \$29,058 \$29,049 \$20,919 \$20,842 \$35,560 \$35,560 \$35,560 \$28,455 \$28,455 \$28,455 \$28,353 \$28,354 \$28,354 \$28,353 \$28,354 \$28,354 \$28,354 \$28,354 \$28,356 \$28,36	2 1 2 2 2 2 2 2 2 2 2 2 2 2 2 2 2 2 2 2	\$2,000 \$4,000 \$4,000 \$4,000 \$4,000 \$4,000 \$4,000 \$4,000 \$4,000 \$4,000 \$4,000 \$4,000 \$4,000 \$4,000 \$4,000 \$4,000 \$4,000	\$33,250 \$33,077 \$33,058 \$33,049 \$32,919 \$32,842 \$33,500 \$32,245 \$32,253 \$32,342 \$33,342 \$33,342 \$33,240 \$32,245 \$32,245 \$32,244 \$32,244 \$32,244	485 486 487 488 489 491 491 492 493 493 494 495 494 495 496 497 498 499 500	10+ 10+ 10+ 10+ 10+ 10+ 10+ 10+ 10+ 10+

				Infrastructure - Other Council Projects							TOTAL:		\$53,548,172	
orks Priority	ID	Road Name	Suburb Name	To	From	Description of Work	Priority	Length	Total Length Cost	No. of Kerb Ramps	Kerb Ramp Cost	Total Cost	Cost_Rank	Year
	441	Green Close	MARDI	Western End Of Green Close	Eastern End Of Green Close		Other Council Projects	112	\$27,896	2	\$4,000	\$31,896	504	10+
	404	Ocean Street	BUDGEWO	Cudgegong St	Lake Street		Other Council Projects	111	\$27,874	2	\$4,000	\$31,874	505	10+
	303	Wahroonga Road	WYONGAH	Discombe Ave	Swan Street		Other Council Projects	111	\$27,872	2	\$4,000	\$31,872	506	10+
	365	Pacific St	LONG JETTY	Nirvana Street	Watkins Street		Other Council Projects	111	\$27,815	2	\$4,000	\$31,815	507	10+
-	850	Rushby Street	BATEAU BAY	Bateau Bay Road	Lakin Street		Other Council Projects	111	\$27,791	2	\$4,000	\$31,791	508	10+
-	653	Kerry Crescent	BERKELEY VALE	Colleen St	Erin Avenue		Other Council Projects	111	\$27,777	2	\$4,000	\$31,777	509	10+
-	608	Bayview Avenue	THE ENTRANCE	Ocean Parade	Bayview Avenue	1.5m wide path	Other Council Projects	111	\$27,765	2	\$4,000	\$31,765	510	10+
	673	Hutton Road	THE ENTRANCE NORTH	Roberts Street	Hutton Road	1.5m wide path	Other Council Projects	110	\$27,532	2	\$4,000	\$31,532	511	10+
-	871	Craigle Avenue	KANWAL	Craigle Avenue	Wlowera Road	1.5m wide path	Other Council Projects	110	\$27,485	2	\$4,000	\$31,485	512	10+
-	307	Murrawal Road	WYONGAH	Coolabah Rd	Coolabah Road		Other Council Projects	110	\$27,382	2	\$4.000	\$31,382	513	10+
	569	Parraweena Road	GWANDALAN	Tunkuwalin Park	Kanangra Drive		Other Council Projects	109	\$27,351	2	\$4.000	\$31,351	514	10+
-	854	Chittaway Road	OURIMBAH	Chittaway Road	Browniee Street		Other Council Projects	109	\$27,334	2	\$4,000	\$31,334	515	10+
-		Soldiers Point Drive	NORAH HEAD	Lawson Street	Maitland Street	1.5m wide path		109	\$27,245		\$4,000	\$31,245	516	10+
-	289	Summerfand Point												
	813	Recreation Reserve	SUMMERLAND POINT	Summerland Point Recreation Reserve	Cams Blvd		Other Council Projects	109	\$27,164	2	\$4,000	\$31,164	517	10+
-	184	Boronia Rd	LAKE MUNMORAH	Pacific Hwy	Acacia Ave	1.5m wide path	Other Council Projects	108	\$27,114	2	\$4,000	\$31,114	518	10+
-	556	Bias Avenue	BATEAU BAY	Bias Avenue	Pheasant Avenue	1.5m wide path	Other Council Projects	108	\$27,113	2	\$4,000	\$31,113	519	10+
	640	The Ridge	WADALBA	Gider Road	Mascord Avenue	1.5m wide path	Other Council Projects	108	\$26.985	2	\$4.000	\$30,985	520	10+
-	503	Lyle Street	LAKE HAVEN	Lake Haven Drive	Crowe Street		Other Council Projects	107	\$26,711		\$4,000	\$30,711	521	10+
-		Soldiers Point Drive	NORAH HEAD	Mathews St	Victoria Street		Other Council Projects	106	\$26.539	2	\$4.000	\$30,539	522	10+
	287	Lindsay St	LONG JETTY	Koorinda Avenue	Waterview Street		Other Council Projects	106	\$26,538		\$4,000	\$30,538	523	10+
	857						Other Council Projects							
	190	Anita Ave	LAKE MUNMORAH	Lauren Ave	Hartog Ave			106	\$26,424	2	\$4,000	\$30,424	524	10+
	185	Boronia Rd	LAKE MUNMORAH	Pacific Hwy	Acacia Ave			106	\$26,407	2	\$4,000	\$30,407	525	10+
	220	Woolana Ave	BUDGEWOI	Woodlawn Drive	Della Ave		Other Council Projects	106	\$26,379	2	\$4,000	\$30,379	526	10+
	431	Yangoora Street	KILLARNEY VALE	Hume Blvd	Brooke Ave		Other Council Projects	105	\$26,280	2	\$4,000	\$30,280	527	10+
	825	Chittaway Road	OURIMBAH	Chittaway Road	Ourimbah Park	1.5m wide path	Other Council Projects	105	\$26,237	2	\$4,000	\$30,237	528	10+
	405	Ocean Street	BUDGEWOI	Cudgegong St	Ourringo Street		Other Council Projects	105	\$26,183	2	\$4,000	\$30,183	529	10+
	135	Orana Road	GWANDALAN	Winbin Cres	Murraba Cres			105	\$26,169	2	\$4,000	\$30,169	530	10+
-			EAST GOSFORD	HN160 western side	York Street north to		Other Council Projects	100	\$30,000	<u> </u>	\$94,000	\$30,109	530	10+
	900	Albany Street	WYONGAH					120	\$25.904	2	54.000			10+
	306	Murrawal Road		Cooranga Road	Kilpa Road		Other Council Projects			2		\$29,904	532	
	849	Elgata Street	BATEAU BAY	Biara St	Wandella Avenue		Other Council Projects	103	\$25,836	2	\$4,000	\$29,836	533	10+
	593	Lakin Street	BATEAU BAY	Parkside Avenue	Bias Avenue		Other Council Projects	103	\$25,828	2	\$4,000	\$29,828	534	10+
	271	Belebowrie Street	CANTON BEACH	Hibbard Street	Cochrane Ave		Other Council Projects	103	\$25,802	2	\$4,000	\$29,802	535	10+
-	209	Ocean Street	BUDGEWOI	Cudgegong Street	Lake Street	1.5m wide path	Other Council Projects	103	\$25,683	2	\$4,000	\$29,683	536	10+
	157	Aldinga Road	GWANDALAN	Collendina Road	Winbin Cres	1.5m wide path	Other Council Projects	103	\$25,639	2	\$4,000	\$29,639	537	10+
	208	Ocean Street	BUDGEWO	Ourringo Street	Oudgegong Street	1.5m wide path	Other Council Projects	102	\$25,559	2	\$4.000	\$29,559	538	10+
	662	Lilo Avenue	HALEKULANI	Manoa Road	Delia Avenue		Other Council Projects	102	\$25,484		\$4,000	\$29,484	539	10+
-			NORAH HEAD	Soldiers Point Drive	Paterson Street		Other Council Projects	102	\$25,442		\$4.000	\$29,442	540	10+
	768	Bungary Road Lady Laurel Dr	BLUE HAVEN	White Swan Ave	Colorado Drive			102	\$25,492		\$4,000	\$29,428	540	10+
•	244		CANTON REACH				Other Council Projects			2				
-	275	Belbowrie St		Read Street	Evans Road		Other Council Projects	101	\$25,353	2	\$4,000	\$29,353	542	10+
-	187	Anita Ave	LAKE MUNMORAH	Agatha Ave	Dianne Ave	1.5m wide path	Other Council Projects	101	\$25,266	2	\$4,000	\$29,266	543	10+
-	591	Gavin Way	LAKE HAVEN	Gavin Way	Glading Cl	1.5m wide path	Other Council Projects	101	\$25,204	2	\$4,000	\$29,204	544	10+
	400	Lakedge Ave	BERKELEY VALE	Dublin Lane	Elanie Ave	1.5m wide path	Other Council Projects	101	\$25,197	2	\$4,000	\$29,197	545	10+
-	391	Albatross Road	BERKELEY VALE	Platypus Road	Cygnet Drive	1.5m wide path	Other Council Projects	101	\$25,174	2	\$4,000	\$29,174	546	10+
	259	Thomas Road	TOUKLEY	James Road	Lakeview Street		Other Council Projects	100	\$25,090	2	\$4,000	\$29,090	547	10+
-	920	Donnison Street	GOSFORD	Donnison Street Opposite Albany Street North	Donnison Street to HN142	1.5m wide path	Other Council Projects	100	\$25.000		\$4.000	\$29,000	548	10+
		Lilo Avenue	HALEKULANI	Surrise Avenue	Huene Avenue		Other Council Projects	100	\$24,999		\$4,000	\$28,999	549	10+
•	660									2				
•	456	Hammond Road	TOUKLEY	Evans Road	Fravent St		Other Council Projects	99	\$24,774	2	\$4,000	\$28,774	550	10+
•	288	Soldiers Point Drive	NORAH HEAD	Mathews St	Maitland Street	1.5m wide path	Other Council Projects	99	\$24,741	2	\$4,000	\$28,741	551	10+
-	212	Marina Street	BUDGEWO	Tenth Ave	Natuna Ave		Other Council Projects	99	\$24,736	2	\$4,000	\$28,736	552	10+
-	290	Soldiers Point Drive	NORAH HEAD	Lawson St	Mitchell Street	1.5m wide path	Other Council Projects	99	\$24,711	2	\$4,000	\$28,711	553	10+
	719	Goorama Avenue	SAN REMO	Richardson Road	Perouse Avenue	1.5m wide path	Other Council Projects	99	\$24,696	2	\$4,000	\$28,696	554	10+
	649	Tumbi Creek Road	BERKELEY VALE	Bon-Mace CI	Culvulia Street	1.5m wide path	Other Council Projects	99	\$24,685	2	\$4.000	\$28,685	555	10+
	346	Heather Ave	GLENNING VALLEY	Berkeley Road	Eastern End Of Heather Ave		Other Council Projects	99	\$24,641	2	\$4,000	\$28,641	556	10+
	460	Jones Avenue	TOUKLEY	Nicholson Cr	Fravent St		Other Council Projects	98	\$24,580	2	\$4,000	\$28,580	557	10+
	644	Glider Road	WADALBA	The Ridge	Glider Road			98	\$24,518	2	\$4,000	\$28,518	558	10+
										<u>é</u>			559	
	301	Hughes Ave	KANWAL	Buna Road	Monash Road		Other Council Projects	98	\$24,479	2	\$4,000	\$28,479		10+
	874	Anzac Avenue	WYONG	Porter Street	Anzac Avenue		Other Council Projects	98	\$24,474	2	\$4,000	\$28,474	560	10+
	241	Bulueridge Drive	BLUE HAVEN	Roper Rd	Wongala Ave		Other Council Projects	97	\$24,366	2	\$4,000	\$28,366	561	10+
	584	Dudley Street	GOROKAN	Goobarabah Avenue	Melrose Avenue		Other Council Projects	97	\$24,357	2	\$4,000	\$28,357	562	10+
-	667	Hicks Lane	TUMBI UMBI	Hicks Lane	Hansens Road		Other Council Projects	97	\$24,353	2	\$4,000	\$28,353	563	10+
-	519	Oakland Ave	THE ENTRANCE	Bent Street	Coral Street	1.5m wide path	Other Council Projects	97	\$24,243	2	\$4,000	\$28,243	564	10+
	637	Mulloway Road	CHAIN VALLEY BAY	Tarwhine Avenue	Teraglin Drive	1.5m wide path	Other Council Projects	96	\$24,100	2	\$4,000	\$28,100	565	10+
	371	Nivana St	LONG JETTY	Stella St	Afred St		Other Council Projects	96	\$24.090	2	\$4.000	\$28,090	566	10+
		Nivana St	LONG JETTY	Elsiemer St	Padic St		Other Council Projects	96	\$23.965	2	\$4,000	\$27,965	567	10+
	372	Cutler Drive	WYONG					96		<u> </u>	\$4,000		568	
	477			Harvey Street	Outler Drive		Other Council Projects		\$23,921	2		\$27,921		10+
	407	Weemala Street	BUDGEWOI	Cudgegong St	Ourringo Street	1.5m wide path	Other Council Projects	95	\$23,846	2	\$4,000	\$27,846	569	10+
	598	Shakespeare Avenue	BATEAU BAY	Masefield Ave	Wordsworth Avenue		Other Council Projects	95	\$23,845	2	\$4,000	\$27,845	570	10+
	228	Walu Ave	HALEKULANI	Ahina Ave	Ulana Ave		Other Council Projects	95	\$23,739	2	\$4,000	\$27,739	571	10+
	453	Dunleigh Street	TOUKLEY	Tamar Ave	Main Road	1.5m wide path	Other Council Projects	95	\$23,681	2	\$4,000	\$27,681	572	10+
	723	O'Leander Street	NORAVILLE	Wilfred Barrett Dr	Brisbane Street	1.5m wide path	Other Council Projects	95	\$23.661	2	\$4.000	\$27,661	573	10+
	740	Reserve Dr	BATEAU BAY	Harbour Street	Point Street		Other Council Projects	95	\$23,629	2	\$4,000	\$27,629	574	10+
		Narambi Road	BUFF POINT	Narambi Road	Lorne Street		Other Council Projects	94	\$23,564	2	\$4,000	\$27,564	575	10+
	516		KINCUMBER	to existing at Hawke St corner	From HN10 Bilinga Road	1.5m wide path	Other Council Projects	110	\$27,500	<u> </u>	\$0	\$27,500	576	10+
•	946	Bilinga Road								t				
	947	Cary Street	WYOMING	Missing Link HN15 - HN25	Missing link HN5 - HN7		Other Council Projects	110	\$27,500		\$0	\$27,500	577	10+
	1005	Ena Street	TERRIGAL	HN17 to	HN1 at Terrigal Drive (infil) northern side		Other Council Projects	110	\$27,500		\$0	\$27,500	578	10+
	1082	Moro Close	KINCUMBER	and complete on western side	Remove and replace place existing	1.5m wide path	Other Council Projects	110	\$27,500		\$0	\$27,500	579	10+
	603	Fairport Avenue	THE ENTRANCE	Ocean Parade	Dening Street	1.5m wide path	Other Council Projects	94	\$23,457	2	\$4,000	\$27,457	580	10+
	237	St Lawrence Ave	BLUE HAVEN	Daintree Cr	Reef Way		Other Council Projects	94	\$23.393	2	\$4,000	\$27,393	581	10+
	196	Rosemount Ave	LAKE MUNMORAH	Terence Ave	Gardenia Close		Other Council Projects	93	\$23,342	2	\$4,000	\$27,342	582	10+
•		Hosemount Ave Hughes Ave								2				
•			KANWAL	Buna Road	Wahroonga Road		Other Council Projects	93	\$23,260	2	\$4,000	\$27,260	583	10+
•	300													
•	300 398	Lakedge Ave	BERKELEY VALE	Gregory Street	Loxley Close	1.5m wide path	Other Council Projects	93	\$23,259	2	\$4,000	\$27,259	584	10+
•	300		BERKELEY VALE LONG JETTY THE ENTRANCE	Gregory Street The Entrance Road Ocean Parade	Loxley Close Gallipol Road Marine Parade	1.5m wide path	Other Council Projects Other Council Projects Other Council Projects	93	\$23,259 \$23,248 \$23,208	2	\$4,000 \$4,000 \$4,000	\$27,259 \$27,248 \$27,208	585 586	10+

Schedule 3	3: Works	s Schedule and Cost	ts for Proposed New I	Infrastructure - Other Council Projects							TOTAL:		\$53,548,172	
Works Priority	ID	Road Name	Suburb Name	To	From	Description of Work	Priority	Length	Total Length Cost	No. of Kerb Ramps	Kerb Ramp Cost	Total Cost	Cost_Rank	Year
	358	Watkins Street	LONG JETTY	Stella St	Surf St	1.5m wide path		93	\$23,156	2	\$4,000	\$27,156	587	10+
	585	Dudley Street	GOROKAN LAKE HAVEN	Melrose Avenue	Coraldeen Ave	1.5m wide path	Other Council Projects	93	\$23,126	2	\$4,000 \$4.000	\$27,126	588	10+
<u> </u>	551	Gorokan Drive Dudley Street	GOROKAN	Durham Road Coraldeen Ave	Oxford Drive Danbury Avenue	1.5m wide path 1.5m wide path	Other Council Projects Other Council Projects	92	\$23,091 \$23.014	2	\$4,000	\$27,091 \$27,014	599	10+
	586	Campbell Avenue	THE ENTRANCE	Oakland Avenue	The Entrance Road	1.5m wide path	Other Council Projects	92	\$23,014	2	\$4,000	\$27,014	590	10+
	629 914	Terrigal Drive	TERRIGAL	To Willoughby Road (north side)	From Opposite HN216	1.5m wide path	Other Council Projects	100	\$25,004	2	\$4,000	\$27,004	592	10+
+		Racecourse Road	WEST GOSFORD	Gamett Adcock Park Shared Path		1.5m wide path	Other Council Projects	100	\$25,000	1	\$2,000	\$27,000	592	10+
	987	Kendal Cres	NORAH HEAD	Kiora Cl	Central Coast Highway (east side) south to Vimera Close	1.5m wide path	Other Council Projects	92	\$22,964	2	\$2,000	\$26,964	593	10+
	294	Gorokan Drive	LAKE HAVEN	Elise Close	Kim Place	1.5m wide path		92	\$22,904	2	\$4,000	\$26,896	595	10+
	549 218	Lukela Ave	BUDGEWO	Woolana Ave	Woodlawn Drive	1.5m wide path	Other Council Projects	92	\$22,894	2	\$4,000	\$26,894	595	10+
	<u>∠10</u> 588	Dudley Street	GOROKAN	Merrendale Avenue	Spring Valley Avenue	1.5m wide path	Other Council Projects	91	\$22,759	2	\$4,000	\$26,759	597	10+
	583	coursy creek	BATFALIBAY	Coleridge Road	Marinee Board	1.5m wide path	Other Council Projects	91	\$22.668	2	\$4,000	\$26,668	598	10+
	587	Dudley Street	GOROKAN	Danbury Avenue	Merrendale Ave	1.5m wide path	Other Council Projects	90	\$22,596	2	\$4,000	\$26,596	599	10+
	369	Watkins St	LONG JETTY	Thompson Street	Toowoon Bay Road	1.5m wide path	Other Council Projects	90	\$22,518	2	\$4,000	\$26,518	600	10+
	338	Bundeena Road	GLENNING VALLEY	Glade Ct	Hakea Place	1.5m wide path	Other Council Projects	90	\$22,518	2	\$4.000	\$26,518	601	10+
	684	Casey Drive	WATANOBBI	Hasluck Drive	Outlier Drive	1.5m wide path	Other Council Projects	90	\$22,505	2	\$4,000	\$26,505	602	10+
	916	Pretty Beach Road	PRETTY BEACH	To Amentities block/ car park area	From Bus stop Builing	1.5m wide path	Other Council Projects	90	\$22,500	2	\$4,000	\$26,500	603	10+
	925	Hilview Street	WOYWOY	To Florida Avenue	From Miami Avenue	1.5m wide path	Other Council Projects	90	\$22,500	2	\$4,000	\$26,500	604	10+
	171	Cams Blvd	SUMMERLAND POINT	Birrabang Ave	Cudgee Ave	1.5m wide path	Other Council Projects	89	\$22,364	2	\$4,000	\$26,364	605	10+
	421	Hume Blvd	KILLARNEY VALE	Farrar Rd	Macarthur St	1.5m wide path	Other Council Projects	89	\$22,324	2	\$4,000	\$26,324	606	10+
-	547	Gorokan Drive	LAKE HAVEN	Koby Close	Durham Road	1.5m wide path	Other Council Projects	89	\$22,303	2	\$4,000	\$26,303	607	10+
	368	Watkins St	LONG JETTY	Thompson Street	Pacific St	1.5m wide path	Other Council Projects	89	\$22,303	2	\$4,000	\$26,303	608	10+
-	652	Kerry Crescent	BERKELEY VALE	Emerald Place	Colleen Street	1.5m wide path	Other Council Projects	89	\$22,282	2	\$4,000	\$26,282	609	10+
-	1058	Hills Street	GOSFORD	Lindsay St	Fill in missing segments on eastern side from Dwyer St		Other Council Projects	105	\$26,250		\$0	\$26,250	610	10+
-	763		MANNERING PARK	Spencer Road	Campbell Parade	1.5m wide path	Other Council Projects	89	\$22,218	2	\$4,000	\$26,218	611	10+
-	246	Peel St	TOUKLEY	Rowland Tce	Eliza Lane	1.5m wide path	Other Council Projects	89	\$22,217	2	\$4,000	\$26,217	612	10+
-	636	Mulloway Road	CHAIN VALLEY BAY	Trevally Avenue	Tarwhine Avenue	1.5m wide path	Other Council Projects	89	\$22,180	2	\$4,000	\$26,180	613	10+
-	217	Lukela Ave	HALEKULANI	Manoa Road	Sunrise Ave	1.5m wide path	Other Council Projects	89	\$22,160	2	\$4,000	\$26,160	614	10+
-	581	Cresthaven Avenue	BATEAU BAY	Beiford Ave	Zora Place	1.5m wide path	Other Council Projects	89	\$22,147	2	\$4,000	\$26,147	615	10+
-	420	Hume Blvd	KILLARNEY VALE	Cunningham Road	Macarthur St	1.5m wide path	Other Council Projects	88	\$22,094	2	\$4,000	\$26,094	616	10+
-	783	Shely Beach Dr	SHELLY BEACH	Grandview Street	Bellevue Street	1.5m wide path	Other Council Projects	87	\$21,852	2	\$4,000	\$25,852	617	10+
-	773	Norman Street	TOUKLEY	Alice Parade	First Avenue	1.5m wide path	Other Council Projects	87	\$21,827	2	\$4,000	\$25,827	618	10+
-	226	Ulana Ave	HALEKULANI	Laelana Ave	Coonanga Ave	1.5m wide path	Other Council Projects	87	\$21,777	2	\$4,000	\$25,777	619	10+
	822	Henricks Road	KILLARNEY VALE	Strickland Road	Cuthbert Road	1.5m wide path	Other Council Projects	87	\$21,685	2	\$4,000	\$25,685	620	10+
	349	Mayfair Street	LONG JETTY	Boonieview Street	Bloomfield Street	1.5m wide path	Other Council Projects	87	\$21,659	2	\$4,000	\$25,659	621	10+
	541	Shakespeare Avenue	BATEAU BAY	Marlowe Road	Macauley Road	1.5m wide path	Other Council Projects	87	\$21,627	2	\$4,000	\$25,627	622	10+
	433	Yangoora Street	KILLARNEY VALE	Bass Ave	Flinders Ave	1.5m wide path	Other Council Projects	86	\$21,520	2	\$4,000	\$25,520	623	10+
	975	Beach Street	ETTALONG	Broken Bay Road	The Esplande	1.5m wide path		70	\$17,500	4	\$8,000	\$25,500	624	10+
	687	De Lisle Drive	WATANOBBI	Ninian Cl	Watanobbi Park	1.5m wide path	Other Council Projects	86	\$21,494	2	\$4,000	\$25,494	625	10+
-	765	Vales Road	MANNERING PARK	Nepean Avenue	Waverley Road	1.5m wide path	Other Council Projects	86	\$21,477	2	\$4,000	\$25,477	626	10+
-	669	Hutton Road	THE ENTRANCE NORTH	Florida St	Manly Parade	1.5m wide path	Other Council Projects	86	\$21,470	2	\$4,000	\$25,470	627	10+
	432	Yangoora Street	KILLARNEY VALE	Hume Blvd	Bass Ave	1.5m wide path	Other Council Projects	86	\$21,453	2	\$4,000	\$25,453	628	10+
-	670	Hutton Road	THE ENTRANCE NORTH	Manly Pde	Bondi Road		Other Council Projects	86	\$21,451	2	\$4,000	\$25,451	629	10+
	318	Albert Warner Drive	WARNERVALE	St Abans Rd	Albert Warner Drive	1.5m wide path	Other Council Projects	86	\$21,449	2	\$4,000	\$25,449	630	10+
	312	Kite Cr	HAMLYN TERRACE	Hamlyn Rd	Pardalote Way	1.5m wide path	Other Council Projects	86	\$21,425	2	\$4,000	\$25,425	631	10+
-	544	Waverley Road	MANNERING PARK	Vales Road	Kenilworth Street	1.5m wide path	Other Council Projects	85	\$21,367	2	\$4,000	\$25,367	632	10+
	419	Hume Blvd	KILLARNEY VALE	Cunningham Road	Shortland Ave	1.5m wide path	Other Council Projects	85	\$21,359	2	\$4,000	\$25,359	633	10+
	601		THE ENTRANCE	Battley Avenue	View Street	1.5m wide path	Other Council Projects	85	\$21,312	2	\$4,000	\$25,312	634	10+
	361	Pacific St	LONG JETTY	Bank Lane	Watkins Street	1.5m wide path	Other Council Projects	85	\$21,293	2	\$4,000	\$25,293	635	10+
-	230	Walu Ave	HALEKULANI	Alewa Ave	Kala Ave	1.5m wide path	Other Council Projects	85	\$21,262	2	\$4,000	\$25,262	636	10+
-	193	Anthony Street	LAKE MUNMORAH	Elizabeth Bay Road	Kellys Rd	1.5m wide path	Other Council Projects	85	\$21,258	2	\$4,000	\$25,258	637	10+
-	962	Barrenjoey Road	ETTALONG	To Karingi Street	From Uligandi Street	1.5m wide path		85	\$21,250	2	\$4,000	\$25,250	638	10+
-	622	Wilfred Barrett Dr	THE ENTRANCE	Coral Street	Bent Street	1.5m wide path	Other Council Projects	85	\$21,194	2	\$4,000	\$25,194	639	10+
	851	Rushby Street	BATEAU BAY	Lakin Street	Bosun Close	1.5m wide path	Other Council Projects	85	\$21,180	2	\$4,000	\$25,180	640	10+
	373	Nivana St	LONG JETTY	Thompson Street	Pacific St	1.5m wide path	Other Council Projects	85	\$21,169	2	\$4,000	\$25,169	641	10+
-	661	Lilo Avenue	HALEKULANI	Huene Ave	Manoa Road	1.5m wide path	Other Council Projects	85	\$21,150	2	\$4,000	\$25,150	642	10+
-	831	Wahroonga Rd	KANWAL	Wahroonga Rd	Lousiana Road	1.5m wide path	Other Council Projects	84	\$21,062	2	\$4,000	\$25,062	643	10+
	537	Shakespeare Avenue	BATEAU BAY	Coleridge Road	Marlowe Road	1.5m wide path	Other Council Projects	84	\$21,033	2	\$4,000	\$25,033	644	10+
-	532	Orden America	BUFF POINT	Moola Road	Buff Point Avenue	1.5m wide path	Other Council Projects	84	\$21,011	2	\$4,000	\$25,011	645	10+
-	1006	Sydney Avenue	UMINA BEACH	HN66 Existing path	HN54 Existing path	1.5m wide path	Other Council Projects	100	\$25,000		\$0	\$25,000	646	10+
	1012	Hawke Street	KINCUMBER EAST GOSFORD	Missing section from HN2c Hawke Street	to existing path at Cochrone Street footbridge	1.5m wide path 1.5m wide path	Other Council Projects	100	\$25,000 \$25,000		\$0 \$0	\$25,000 \$25,000	647 648	10+
-	1081	Albany Street Goonak Parade	EAST GOSFORD NARARA	Duke Street eastern side to cater for pedestrians & Railcorp vehicles 100m x 3m	Infill from York Street southwards Enhance existing vehicular access track		Other Council Projects Other Council Projects	100	\$25,000 \$25,000		\$0 \$0	\$25,000 \$25,000	648	10+
	1084	Goonax Parade Grevilea Cr	BERKELEY VALE	Ferndell Way	Ennance existing venicular access track Bluebell Avenue	1.5m wide path 1.5m wide path	Other Council Projects	84	\$20,994	2	\$0 \$4,000	\$25,000	650	10+
	810	Fravent St	TOUKLEY	Seventh Ave	Eighth Ave	1.5m wide path 1.5m wide path	Other Council Projects	84	\$20,994	2	\$4,000	\$24,994 \$24,978	650	10+
	252	Weemala Street	BUDGEWO	Bato Street	Eightth Ave Eastern End Of Weemala Street	1.5m wide path 1.5m wide path	Other Council Projects Other Council Projects	83	\$20,978	2	\$4,000	\$24,978	652	10+
	206	Rosemount Ave	LAKE MUNMORAH	Gardenia Close	Azalea Close	1.5m wide path 1.5m wide path	Other Council Projects	83	\$20,872	2	\$4,000	\$24,872	653	10+
	197 809	Grevilea Cr	BERKELEY VALE	Ferndell Way	Grevilea Cr	1.5m wide path	Other Council Projects	83	\$20,005	2	\$4,000	\$24,792	654	10+
+	418	Hume Blvd	KILLARNEY VALE	Dampier Blvd	Shortland Ave	1.5m wide path 1.5m wide path	Other Council Projects	83	\$20,792		\$4,000	\$24,75	655	10+
	418	Kaye Ave	KANWAL	Stanley St	Phylis Ave	1.5m wde path 1.5m wide path	Other Council Projects	83	\$20,005	2	\$4,000	\$24,665	656	10+
			SUMMERLAND POINT	Staniey St Muraban Road	Warrina Ave	1.5m wide path 1.5m wide path	Other Council Projects	83	\$20,665	2	\$4,000	\$24,665	656	10+
		Veramba Road			Clydebank Street	1.5m wide path	Other Council Projects	83	\$20,650	2	\$4,000	\$24,640	658	10+
	165	Yeramba Road							\$20,640	2	\$4,000		659	10+
	165 499	Gorokan Drive	LAKE HAVEN	Oxford Drive Geome Evans Bri	Robertson Road									
	165 499 423	Gorokan Drive Mort Street	LAKE HAVEN KILLARNEY VALE	George Evans Rd	Robertson Road	1.5m wide path 1.5m wide nath	Other Council Projects Other Council Projects	82		2		\$24,575		
	165 499 423 225	Gorokan Drive Mort Street Ulana Ave	LAKE HAVEN KILLARNEY VALE HALEKULANI	George Evans Rd Coonanga Ave	Woolana Ave	1.5m wide path	Other Council Projects	82	\$20,567	2	\$4,000	\$24,567	660	10+
- - - - - -	165 499 423 225 878	Gorokan Drive Mort Street Ulana Ave Yarramalong Road	LAKE HAVEN KILLARNEY VALE HALEKULANI ALISON	George Evans Rd Coonanga Ave Alison Road	Woolana Ave Frames Lane	1.5m wide path 1.5m wide path	Other Council Projects Other Council Projects	82 90	\$20,567 \$49,500	2	\$4,000 \$2,000	\$24,567 \$24,500	660 661	10+
	165 499 423 225 878 446	Gorokan Drive Mort Street Ulana Ave Yarramalong Road Newport Tce	LAKE HAVEN KILLARNEY VALE HALEKULANI AUSON MARDI	George Evans Rd Coonanga Ave Alison Road Fairight Cit	Woolana Ave Frames Lane Freshwater Road	1.5m wide path 1.5m wide path 1.5m wide path	Other Council Projects Other Council Projects Other Council Projects	82 90 82	\$20,567 \$49,500 \$20,443	2 1 2 2	\$4,000 \$2,000 \$4,000	\$24,567 \$24,500 \$24,443	660 661 662	10+ 10+ 10+
	165 499 423 225 878 446 348	Gorokan Drive Mort Street Ulana Ave Yarramalong Road Newport Tce Mayfair Street	LAKE HAVEN KILLARNEY VALE HALEKULANI AUSON MARDI LONG JETTY	George Evans Rd Coonanga Ave Allson Road Farlight Cirt Shelly Beach Drive	Woolana Ave Frames Lane Freshwater Road Bioomfield Street	1.5m wide path 1.5m wide path 1.5m wide path 1.5m wide path	Other Council Projects Other Council Projects Other Council Projects Other Council Projects	82 90 82 82	\$20,567 \$49,500 \$20,443 \$20,435	2 1 2 2 2	\$4,000 \$2,000 \$4,000 \$4,000	\$24,567 \$24,500 \$24,443 \$24,435	660 661 662 663	10+ 10+ 10+ 10+
	165 499 423 225 878 446 348 222	Gorokan Drive Mort Steet Ulana Ave Yarramalong Road Newport Tce Mayfar Street Ulana Ave	LAKE HAVEN KILLARNEY VALE HALEKULANI AUSON MARDI LONG JETTY HALEKULANI	George Evans Rd Comanga Ave Alson Road Parlight Cirt Shelly Beach Drive Dela Ave	Woolana Ave Frames Lane Freshwater Road Bioonfield Street Manoa Road	1.5m wide path 1.5m wide path 1.5m wide path 1.5m wide path 1.5m wide path	Other Council Projects Other Council Projects Other Council Projects Other Council Projects Other Council Projects	82 90 82 82 82 82	\$20,567 \$49,500 \$20,443 \$20,435 \$20,435 \$20,431	2 1 2 2 2 2	\$4,000 \$2,000 \$4,000 \$4,000 \$4,000	\$24,567 \$24,500 \$24,443 \$24,435 \$24,435 \$24,431	660 661 662 663 664	10+ 10+ 10+ 10+ 10+
	165 499 423 225 878 446 348 222 253	Gorokan Drive Mort Steet Ulana Ave Yarramalong Road Newport Tce Mayfar Street Ulana Ave Fravent St	LAKE HAVEN KILLARNEY VALE HALEKULANI AUSON MARDI LONG JETTY HALEKULANI TOUKLEY	George Evans Rd Coonangs Ave Alleon Road Farringt Crt Shelly Beach Drive Delia Ave Eighth Ave	Woolana Ave Frames Lane Freshwater Road Bioornfield Street Manoa Road Ninth Ave	1.5m wide path 1.5m wide path 1.5m wide path 1.5m wide path 1.5m wide path 1.5m wide path	Other Council Projects Other Council Projects Other Council Projects Other Council Projects Other Council Projects Other Council Projects	82 90 82 82 82 82 82 82	\$20,567 \$49,500 \$20,443 \$20,435 \$20,435 \$20,431 \$20,420	2 1 2 2 2 2 2 2 2 2 2 2 2 2	\$4,000 \$2,000 \$4,000 \$4,000 \$4,000 \$4,000	\$24,567 \$24,500 \$24,443 \$24,435 \$24,435 \$24,431 \$24,420	660 661 662 663 664 665	10+ 10+ 10+ 10+ 10+ 10+
	165 499 423 225 878 446 348 222 253 417	Gorokan Drive Mort Steet Ulana Ave Yarramalong Road Newport Tce Mayfar Street Ulana Ave Fravent St Hume Blvd	LAKE HAVEN KILLARNEY VALE HALEKULANI AUSON MARDI LONG JETTY HALEKULANI	George Evans Rd Cooranga Ave Atlasn Road Farright Crt Shely Beach Drive Della Ave Eighth Ave Brocke Ave	Woolana Ave Frantes Lane Freshwater Road Bioornfed Steet Manoa Foad Ninth Ave Dampier Bind	1.5m wide path 1.5m wide path 1.5m wide path 1.5m wide path 1.5m wide path 1.5m wide path 1.5m wide path	Other Council Projects Other Council Projects Other Council Projects Other Council Projects Other Council Projects Other Council Projects Other Council Projects	82 90 82 82 82 82	\$20,567 \$49,500 \$20,443 \$20,435 \$20,435 \$20,431 \$20,431 \$20,420 \$20,339	2 1 2 2 2 2 2 2 2 2 2 2 2 2 2 2 2 2 2 2	\$4,000 \$2,000 \$4,000 \$4,000 \$4,000 \$4,000 \$4,000	\$24,567 \$24,500 \$24,443 \$24,435 \$24,435 \$24,431 \$24,420 \$24,339	660 661 662 663 664	10+ 10+ 10+ 10+ 10+ 10+ 10+
	165 499 423 225 878 446 348 222 253 417 296	Gorokan Drive Mort Steet Ulana Ave Yarramalong Road Newport Tce Mayfar Street Ulana Ave Fravent St. Hume Bivd Stanley Street	LAKE HAVEN KILLARNEY VALE HALENLLANI ALISON MARDI LONG JETTY HALEKILANI TOUKLEY KILLARNEY VALE	George Evans Rd Conanga Are Alian Road Farright Crt Shelly Beach Drive Delia Are Eighth Are Bioche Are Buckland Are	Woolana Ave Frames Lane Prashwater Road Bioonfrieti Street Manoa Poad Neth Ave Damgier Bird Phylis Ave	1.5m wide path 1.5m wide path 1.5m wide path 1.5m wide path 1.5m wide path 1.5m wide path 1.5m wide path	Other Council Projects Other Council Projects Other Council Projects Other Council Projects Other Council Projects Other Council Projects Other Council Projects	82 90 82 82 82 82 82 82 82 81	\$20,567 \$49,500 \$20,443 \$20,435 \$20,435 \$20,431 \$20,420	2 1 2 2 2 2 2 2 2 2 2 2 2 2 2 2 2	\$4,000 \$2,000 \$4,000 \$4,000 \$4,000 \$4,000 \$4,000 \$4,000	\$24,567 \$24,500 \$24,443 \$24,435 \$24,435 \$24,431 \$24,420 \$24,339 \$24,314	660 661 662 663 664 665 666	10+ 10+ 10+ 10+ 10+ 10+ 10+ 10+ 10+
	165 499 423 225 878 446 348 222 253 417	Gorokan Drive Mort Steet Ulana Ave Yarramalong Road Newport Tce Mayfar Street Ulana Ave Fravent St Hume Blvd	LAKE HAVEN KILLARNEY VALE HALEKULANI AUSON MARDI LORO JETTY HALEKULANI TOUKLEY KILLARNEY VALE KANWAL	George Evans Rd Cooranga Ave Atlasn Road Farright Crt Shely Beach Drive Della Ave Eighth Ave Brocke Ave	Woolana Ave Frantes Lane Freshwater Road Bioornfed Steet Manoa Foad Ninth Ave Dampier Bind	1.5m wide path 1.5m wide path	Other Council Projects Other Council Projects Other Council Projects Other Council Projects Other Council Projects Other Council Projects Other Council Projects	82 90 82 82 82 82 82 81 81	\$20,567 \$49,500 \$20,443 \$20,435 \$20,435 \$20,431 \$20,420 \$20,339 \$20,339 \$20,314	2 1 2 2 2 2 2 2 2 2 2 2 2 2 2 2 2 2 2 2	\$4,000 \$2,000 \$4,000 \$4,000 \$4,000 \$4,000 \$4,000	\$24,567 \$24,500 \$24,443 \$24,435 \$24,435 \$24,431 \$24,420 \$24,339	660 661 662 663 664 665 666 666 667	10+ 10+ 10+ 10+ 10+ 10+ 10+

Schedule	3: Works	Schedule and Cost	ts for Proposed New I	nfrastructure - Other Council Projects							TOTAL:	\$	53,548,172	
Works Priority	ID	Road Name	Suburb Name		From	Description of Work	Priority	Length	Total Length Cost	No. of Kerb Ramps	Kerb Ramp Cost	Total Cost	Cost_Rank	Year
	180	Pacific Hwy	LAKE MUNMORAH	Tall Timbers Road	Colongra Bay Road	1.5m w/de path	Other Council Projects	81	\$20,264	2	\$4,000	\$24,264	671	10+
	152	Parraweena Road	GWANDALAN	Goorawin Street	Larapinta Street	1.5m wide path	Other Council Projects	81	\$20,263	2	\$4,000	\$24,263	672	10+
	434	Yangoora Street	KILLARNEY VALE	Tasman Ave	Flinders Ave	1.5m wide path	Other Council Projects	81	\$20,260	2	\$4,000	\$24,260	673	10+
	229	Walu Ave	HALEKULANI	Ahina Ave	Alewa Ave	1.5m wide path	Other Council Projects	81	\$20,259	2	\$4,000	\$24,259	674	10+
	618	Victoria Ave	THE ENTRANCE	Torrens Avenue	Farrel Lane	1.5m wide path	Other Council Projects	81	\$20,178	2	\$4,000	\$24,178	675	10+
	470	Mildon Road	TUGGERAH	Tindal Road	Pacific Highway	1.5m wide path	Other Council Projects	81	\$20,127	2	\$4,000	\$24,127	676	10+
	224	Ulana Ave	HALEKULANI	Doyle Ave	Woolana Ave	1.5m wide path	Other Council Projects	80	\$20,122	2	\$4,000	\$24,122	677	10+
	766	Bungary Road	NORAH HEAD	Mitchell St	View St	1.5m wide path	Other Council Projects	80	\$20,080	2	\$4,000	\$24,080	678	10+
	155	Aldinga Road	GWANDALAN	Rakumba Road	Ulcoloo Road	1.5m wide path	Other Council Projects	80	\$19,899	2	\$4,000	\$23,899	679	10+
	775	Chairman Crescent	WATANOBBI	The Trc	Chairman Crescent	1.5m wide path	Other Council Projects	79	\$19,818	2	\$4,000	\$23,818	680	10+
	678	Robert Bourke Street	KILLARNEY VALE	George Evans Rd	Thomas Mitchell Road	1.5m wide path	Other Council Projects	78	\$19,522	2	\$4,000	\$23,522	681	10+
	151	Parraweena Road	GWANDALAN	Larapinta Street	Mawarra Street	1.5m wide path	Other Council Projects	78	\$19,514	2	\$4,000	\$23,514	682	10+
	150	Parraweena Road	GWANDALAN	Mawarra Street	Moonah Place	1.5m wide path	Other Council Projects	78	\$19,487	2	\$4,000	\$23,487	683	10+
	682	Casey Drive	WATANOBBI	Wantanobbi Road	Northcott Ave	1.5m wide path	Other Council Projects	78	\$19,473	2	\$4,000	\$23,473	684	10+
	877	Eloora Road	LONG JETTY	Toowoon Bay Road	Thompson St	1.5m wide path	Other Council Projects	78	\$19,461	2	\$4,000	\$23,461	685	10+
	617	Victoria Ave	THE ENTRANCE	Farrell Lane	Torrens Avenue	1.5m wide path	Other Council Projects	78	\$19,434	2	\$4,000	\$23,434	686	10+
-	845	Motorway Link	BLUE HAVEN	Pacfic Highway	Motorway Link	1.5m wide path	Other Council Projects	78	\$19,396	2	\$4,000	\$23,396	687	10+
	166	Yeramba Road	SUMMERLAND POINT	Cams Blvd	Muraban Road	1.5m wide path	Other Council Projects	77	\$19,278	2	\$4,000	\$23,278	688	10+
	505	Seabrook Avenue	BATEAU BAY	Banks Close	Eastern Road	1.5m wide path	Other Council Projects	77	\$19,275	2	\$4,000	\$23,275	689	10+
	764	Vales Road	MANNERING PARK	Barclay Avenue	Nepean Avenue	1.5m wide path	Other Council Projects	77	\$19,258	2	\$4,000	\$23,258	690	10+
-	681	Northcott Ave	WATANOBBI	Tennyson Place	Casey Dr	1.5m wide path	Other Council Projects	77	\$19,236	2	\$4,000	\$23,236	691	10+
	169	Indra Ave	SUMMERLAND POINT	Kularoo Road	Cams Blvd	1.5m wide path	Other Council Projects	77	\$19,221	2	\$4,000	\$23,221	692	10+
	223	Ulana Ave	HALEKULANI	Doyle Ave	Delia Ave	1.5m wide path	Other Council Projects	77	\$19,177	2	\$4,000	\$23,177	693	10+
	602	FairportAvenue	THE ENTRANCE	Marine Parade	Ocean Parade	1.5m wide path	Other Council Projects	77	\$19,160	2	\$4,000	\$23,160	694	10+
	769	Bungary Road	NORAH HEAD	Paterson Street	Denison St	1.5m wide path	Other Council Projects	76	\$19,040	2	\$4,000	\$23,040	695	10+
-	722	Cutler Drive	WYONG	Owen Ave	Harvey Street	1.5m wide path	Other Council Projects	76	\$18,940	2	\$4,000	\$22,940	696	10+
	594		BATEAU BAY	Mossman Avenue	Berne Street	1.5m wide path	Other Council Projects	75	\$18,835	2	\$4,000	\$22,835	697	10+
-	183	Colongra Bay Road	LAKE MUNMORAH	Kamilaroo Ave	South End Of Colongra Bay Road	1.5m wide path	Other Council Projects	75	\$18,777	2	\$4,000	\$22,777	698	10+
	848	Biara St	BATEAU BAY	Werona Place	Elgata Street	1.5m wide path	Other Council Projects	75	\$18,658	2	\$4,000	\$22,658	699	10+
	189	Anita Ave	LAKE MUNMORAH	Lakeway Drive	Lauren Ave	1.5m wide path	Other Council Projects	75	\$18,650	2	\$4,000	\$22,650	700	10+
	137	Orana Road	GWANDALAN	Yearnin Street	Winbin Cres	1.5m wide path	Other Council Projects	75	\$18,645	2	\$4,000	\$22,645	701	10+
	250	Fravent Street	TOUKLEY	Fifth Ave	Sixth Ave	1.5m wide path	Other Council Projects	74	\$18,608	2	\$4,000	\$22,608	702	10+
-	136	Orana Road	GWANDALAN	Noamunga Cres	Winbin Cres	1.5m wide path	Other Council Projects	74	\$18,505	2	\$4,000	\$22,505	703	10+
	1054	Davistown Road	DAVISTOWN	western side from HN6	South to carpark in reserve Central Wharf	1.5m wide path	Other Council Projects	90	\$22,500		\$0	\$22,500	704	10+
	903	Showground Road	GOSFORD	HN40 Showground Rd	Between HN38 Showground Rd	1.5m wide path	Other Council Projects	90	\$22,500		\$0	\$22,500	705	10+
-	990	Hobart Avenue	UMINA BEACH	Existing path end of Cul-de-sac	Ocean Beach Road	1.5m wide path	Other Council Projects	90	\$22,500		\$0	\$22,500	706	10+

Project List - by ID order

Warks Pitarity	D	Road Name	Suburb Name	PAMP Area	To	From	Description of Works	Priority	Length	Total Length Cost	No. of Kerb Ramo	Kerb Ramp Cost	Total Cost	Year
65	0	Wilfred Barrett Dr	THE ENTRANCE	The Entrance	Bent Street	Lake Tuggerah/Start Of The Entrance Bridge	1.5m wide path	Secondary Route	64	\$15,912	2	\$4,000	\$19,912	4-6
23	1	Boondilla Road	BLUE BAY	The Entrance	Gosford Avenue	Ocean Parade	1.5m wide path	Secondary Route	902	\$225.603	9	\$18,000	\$243,603	1-3
25	2	View St	THE ENTRANCE	The Entrance	Tuggerah Parade	Oakland Avenue	1.5m wide path	Secondary Route	215	\$53.649	2	\$4,000	\$57.649	1-3
19	3	Fairview Ave	THE ENTRANCE	The Entrance	Tuggerah Parde	Copnor Avenue	1.5m wide path	Secondary Route	380	\$95.026	7	\$14,000	\$109.026	1.3
30	4	Pacific Hwy	WYOMING	Gostord	Laycock Street	Glernie Street	1.5m wide path	Secondary Route	448	\$111.952	3	\$6.000	\$117,952	1-3
46	5	Glennie Street/Jarret Street	NORTH GOSFORD	Gostord	Pacific Hwy	Carv Street	2.4m wide path	Primary Route	836	\$334,255	26	\$52,000	\$386,255	1-3
48	6	Pacific Hwy	NORTH GOSFORD	Gostord	Giennie Street	Dwyer Street	2.4m wide path	Primary Route	235	\$94,131	4	\$8,000	\$102,131	4-6
18	1	Showground Road	GOSFORD	Gostord	Racecourse Road	Beane Street West	1.5m wide path	Secondary Route	141	\$35,150	1	\$2,000	\$37,150	1-3
70	8	Riou Street	GOSFORD	Gostord	From Bus Stop	Existing Footpath	1.5m wide path	Tertiary Route	9	\$2,367	0	\$0	\$2,367	4-6
31	9	Batley St N/ Faunce Street West	WEST GOSFORD	Gostord	Racecourse Road	Showground Road	1.5m wide path	Secondary Route	803	\$200,719	10	\$20,000	\$220,719	1-3
4	10	Erina St E/ Albany St N	GOSFORD	Gostord	Henry Parry Drive	Henry Wheeler Place	1.5m wide path	Secondary Route	161	\$40.214	2	\$4,000	\$44,214	1-3
		Georgiana Terrance/ John Whiteway												
2	11	Drive	GOSFORD	Gostord	Henry Party Drive	Dannison Street	1.5m wide path	Secondary Route	537	\$134,153	10	\$20,000	\$154,153	1-3
1	12	Henry Parry Dr	GOSFORD	Gostord	Georgiana Terrace	Joseph Lloyd Close	1.5m wide path	Secondary Route	371	\$92.761	0	\$0	\$92,761	1-3
7	13	Henry Parry Dt/ Terama Place	GOSFORD	Gostord	Comer Of Henry Parry Drive / Terama Place	Corner Of Henry Parry Drive / Terama Place	2.4m wide path	Primary Route	90	\$35,971	2	\$4,000	\$39,971	1.3
		Maitland Bay Drive/Memorial						r innery roome						
51	14	Ave/Fassitern Street/ Picnic Parade	ETTALONG BEACH	Woy Woy	Memorial Ave	Maitland Bay Drive	1.5m wide path	Secondary Route	865	\$216,304	7	\$14,000	\$230,304	4-6
56	15	Trafaigar Ave	WOY WOY	Woy Woy	Aima Ave	Winfred Ave	1.5m wide path	Secondary Route	430	\$107,442	12	\$24,000	\$131,442	4-6
14	16	Pacific Hwy	TUGGERAH			Johnson Road	2.4m wide path	Primary Route	880	\$352,118	4	\$24,000	\$360,118	1-3
14	17	Rose St/ Ithorne Street	WYONG	Wyong	Railway Sg Levitt Street	Wamer Ave	1.5m wide path	Secondary Route	317	\$79,294		\$2,000	\$81,294	1-3
- °	- 1/		WTUND	Wyong	Frankt Otsear	vitalitiet Ave	1.om wide pain	Secondary Route	317	\$18,234	'	92,000	301,23%	1-2
91	18	Moana St/ Durban Road/ Hilview	WOY WOY	Woy Woy	Miami Ave	Ocean Beach Road	1.5m wide path	Secondary Route	1220	\$304,898	13	\$26,000	\$330,898	4-6
47	40	Street Welcome Street	WÓY WÓY		Memasters Road	Alpha Road			388	\$97.049	0	\$4,000	\$101.049	
	19			Woy Woy			1.5m wide path	Secondary Route			2			4-6
28	20	Brick Wharf Road	WOY WOY	Woy Woy	Sonter Ave	North Burge Road	1.5m wide path	Secondary Route	63	\$15,671	0	\$0	\$15,671	1-3
71	21	Memorial Ave/Maitland Bay Dr	BLACKWALL	Woy Woy	Maitland Bay Drive	Memorial Ave	1.5m wide path	Tertiary Route	55	\$13,869	2	\$4,000	\$17,869	4-6
		Rounabout						· · · · · · · · · · · · · · · · · · ·						
32	22	Lone Pine Ave/ Carpenter Street	UMINA BEACH	Woy Woy	Ocean Beach Road	Ryans Road	1.5m wide path	Secondary Route	1145	\$286,250	6	\$12,000	\$298,250	1-3
99	23	Railway Street	WOY WOY	Woy Woy	Hilview Street	Shoaihaven Drive	1.5m wide path	Secondary Route	324	\$80,971	0	\$0	\$80,971	4-6
5	24	Pemell St	WYOMING	Gosford	Jarrett Street	Pacific Hwy	2.4m wide path	Primary Route	223	\$89,384	1	\$2,000	\$91,384	1-3
10	25	Rose Street	WYONG	Wyong	Howarth Street	Levit Street	1.5m wide path	Secondary Route	133	\$33,302	0	\$0	\$33,302	1-3
34	26	Howarth St	WYONG	Wyong	Warner Ave	Rose Street	2.4m wide path	Primary Route	221	\$88,269	0	\$0	\$88,269	1-3
36	27	The Esplanade	ETTALONG BEACH	Woy Woy	Beach Street	Kourung Street	1.5m wide path	Secondary Route	688	\$172,072	3	\$6,000	\$178,072	1-3
45	28	The Esplanade	UMINA BEACH	Woy Woy	Norman Street	Kourung Street	1.5m wide path	Secondary Route	1157	\$289,318	9	\$18,000	\$307,318	1-3
63	29	The Esplanade	UMINA BEACH	Woy Woy	Ocean Beach Road	Norman Street	1.5m wide path	Secondary Route	630	\$157,523	2	\$4,000	\$161,523	4-6
21	30	Pacific Hwy	WYOMING	Gostord	Henry Parry Drive	Laycock Street	2.4m wide path	Primary Route	87	\$34,626	0	\$0	\$34,626	1-3
20	31	Pacific Hwy	WYOMING	Gostord	Glennie Street	Cary Street	2.4m wide path	Primary Route	179	\$71,595	1	\$2,000	\$73,595	1-3
22	32	Pacific Hwy	WYOMING	Gostord	Akora Road	Cary Street	2.4m wide path	Primary Route	79	\$31,570	2	\$4,000	\$35,570	1-3
6	33	Pemell St	WYOMING	Gosford	Jarrett Street	Pacific Hwy	2.4m wide path	Primary Route	118	\$47,374	1	\$2,000	\$49.374	1-3
1	34	Etna Street	NORTH GOSFORD	Gostord	Gertrude Street	Henry Parry Drive	2.4m wide path	Primary Route	178	\$71,266	1	\$2,000	\$73,266	1-3
26	35	View St	THE ENTRANCE	The Entrance	Tuggerah Parade	Oakland Avenue	1.5m wide path	Secondary Route	212	\$53.063	4	\$8,000	\$61,063	1-3
24	36	Boondilla Road	BLUE BAY	The Entrance	Gosford Avenue	Ocean Parade	1.5m wide path	Secondary Route	878	\$219,579	10	\$20,000	\$239,579	1-3
107	37	Werrina Pde	BLUE BAY	The Entrance	Blue Street	Narrawa Ave	1.5m wide path	Tertiary Route	118	\$29,516	2	\$4,000	\$33,516	4-6
108	38	Narrawa Ave	BLUE BAY	The Entrance	Bay Road	Currawong Street	1.5m wide path	Tertiary Route	107	\$26,664	2	\$4,000	\$30,664	46
59	39	Thompson St	LONGJETTY	The Entrance	Wakins Street	The Entrance Road/ Central Coast Hwy	1.5m wide path	Tertiary Route	212	\$52.950	4	\$8,000	\$60,950	4-6
103	40	Thompson St	LONGJETTY	The Entrance	Eloora Road	Watkins Street	1.5m wide path	Tertiary Route	539	\$134,659	-	\$16,000	\$150,659	4-6
64	41	Jarrett St	WYOMING	Gostord	Cary Street	Maidens Brush Road	1.5m wide path		126	\$31,432	4	\$8,000	\$39,432	4-6
100	42	Janett St	NORTH GOSFORD	Gostord	Etra Street	Burrabil Ave	1.5m wide path 1.5m wide path	Secondary Route Tertiary Route	120	\$31,432	4	\$8,000	\$34,373	4-0
35	43	Henry Parry Dr/ Etha Street	GOSFORD	Gostord	Janetts Street	Terama Place	2.4m wide path	Primary Route	784	\$313,474	2	\$4,000	\$317,474	1-3
35	43	Racecourse Road	WEST GOSFORD	Gostord	Pacific Hwy/ Central Coast Hwy	Batley Street N	2.4m wide path 1.5m wide path	Tertiary Route	1358	\$339,380	é A	\$4,000	\$351,380	4-6
66	45	River Road	WYONG	Wyong	Rankers Cit	Pacific Hwy	1.5m wide path	Tertiary Route	250	\$62,411	0	\$12,000	\$62,411	4-0
00	45	Hargrave Street	WYONG	Wyong	Hope Street	Margaret Street	1.5m wide path	Secondary Route	123	\$02,411 \$30,630	0	\$4,000	\$34,630	1-3
92	47		WYONG		North Road	Alison Road	1.5m wide path	Tertiary Route	428	\$30,630	6	\$12,000	\$118.926	4-6
33	4/	Margaret Street Pacific Hwy	WYONG	Wyong	North Road	Robleys Lane	2.4m wide path	Primary Route	334	\$100,920	2	\$12,000	\$137,556	1-3
33	48		TUGGERAH	Wyong					115	\$133,000	2		\$48.065	4-6
74	52	Bryant Dr	TUGGERAH	Wyong	Eastern End Of Bryant Drive	Western End Of Bryant Drive	2.4m wide path	Primary Route	380	\$46,065 \$151,839		\$2,000 \$2,000	\$48,065 \$153,839	4-6
		Bryant Dr		Wyong	Pacific Hwy	Lake Road	2.4m wide path	Primary Route			1			
62	56 57	Brisbane Water Drive	WOY WOY	Woy Woy	George Street	Blackwall Road	2.4m wide path	Primary Route	162	\$64,950	2	\$4,000	\$68,950	4-6
58		George Street	WOY WOY	Woy Woy	Brisbane Water Drive	Victoria Road	2.4m wide path	Primary Route	185	\$74,131	1	\$2,000	\$76,131	4-6
90	58	Momasters Road	WOY WOY	Woy Woy	Squirrel Street	Blackwall Road	1.5m wide path	Secondary Route	453	\$113,179	9	\$18,000	\$131,179	4-6
53	59	Carpenter St	UMINA BEACH	Woy Woy	Veron Road	Ryans Road	1.5m wide path	Secondary Route	347	\$86,792	4	\$8,000	\$94,792	4-6
72	60	Bapaume Ave	UMINA BEACH	Woy Woy	Lone Pine Ave	Nowack Ave	1.5m wide path	Secondary Route	665	\$166,317	42	\$84,000	\$250,317	4-6
52	61	Maitland Bay Dr	BLACKWALL	Woy Woy	Lurline Street	Picnic Parade	1.5m wide path	Secondary Route	452	\$112,953	0	\$0	\$112,953	4-6
55	62	Maitland Bay Dr	BLACKWALL	Woy Woy	Booker Bay Road	Ocean Grove Road	1.5m wide path	Secondary Route	174	\$43,532	0	\$0	\$43,532	4-6
37	63	Ocean Beach Road	UMINA BEACH	Way Way	West Street/ Sydney Ave Roundabout	The Esplanade	1.5m wide path	Secondary Route	497	\$124,321	4	\$8,000	\$132,321	1-3
102	64	Mount Ettaiong Rd	UMINA BEACH	Way Way	Sylvania Road	Edgeciff Road	1.5m wide path	Tertiary Route	189	\$47,168	1	\$2,000	\$49,168	4-6
109	66	Werrina Parade	BLUE BAY	The Entrance	Blue Street	Beenbah Ave	1.5m wide path	Tertiary Route	62	\$15,381	5	\$10,000	\$25,381	4-6
106	67	Werrina Pde	BLUE BAY	The Entrance	Blue Street	Beenbah Ave	1.5m wide path	Tertiary Route	153	\$38,161	10	\$20,000	\$58,161	4-6
105	68	Werrina Pde	BLUE BAY	The Entrance	Beenbah Ave	Toowoon Bay Road	1.5m wide path	Tertiary Route	157	\$39,211	8	\$16,000	\$55,211	4-6
86	69	Bay Road	BLUE BAY	The Entrance	Boondilla Road	Ocean Parade	1.5m wide path	Tertiary Route	148	\$36,991	2	\$4,000	\$40,991	4-6
85	70	Bay Road	BLUE BAY	The Entrance	Ocean Parade	Narrawa Ave	1.5m wide path	Tertiary Route	148	\$37,014	4	\$8,000	\$45,014	4-6
83	71	Bay Road	BLUE BAY	The Entrance	Narrawa Ave	Orana Ave	1.5m wide path	Tertiary Route	217	\$54,265	16	\$32,000	\$86,265	4-6

Works P	Priority	D	Road Name	Suburb Name	PAMP Area	То	From	Description of Works	Phonty	Length	Total Length Cost	No. of Kerb Ramp	E Kerb Ramp Cost	Total Cost	Year
89	9	72	Bay Road	BLUE BAY	The Entrance	Orana Ave	Koonah Ave	1.5m wide path	Tertiary Route	32	\$7,955	10	\$20,000	\$27,955	4-6
87		73	Bay Road	BLUE BAY	The Entrance	Moorah Ave	Beerbah Ave	1.5m wide path	Tertiary Route	129	\$32,276	14	\$28,000	\$60,276	4-6
88		74	Bay Road	BLUE BAY	The Entrance	Beenbah Ave	Toowoon Bay Road	1.5m wide path	Tertiary Route	100	\$24,921	22	\$44,000	\$68,921	4-6
84		75	Toowoon Bay Road	BLUE BAY	The Entrance	Bay Road	Werrina Parade	1.5m wide path	Tertiary Route	185	\$46,166	4	\$8,000	\$54,166	4-6
29		76	Boondilla Road	THE ENTRANCE	The Entrance	Gosford Avenue	The Entrance Road	1.5m wide path	Secondary Route	18	\$4,450	6	\$12,000	\$16,450	1-3
27		77 78	Boondilla Road	THE ENTRANCE	The Entrance	The Entrance Road	Gostord Ave	1.5m wide path	Secondary Route	79	\$19,745	2	\$4,000	\$23,746	1-3
104		79	Nirvana Street	LONGJETTY	The Entrance	Toowoon Bay Road	Thompson Street	1.5m wide path	Tertiary Route	92	\$22,922 \$18.093	12	\$24,000 \$2,000	\$46,922 \$20.093	4-6
49		80	Archbold Road Oakland Ave	LONG JETTY THE ENTRANCE	The Entrance The Entrance	Gallipoli Street Norberta Street	The Entrance Road The Entrance Road/Central Coast Hwy	1.5m wide path 1.5m wide path	Tertiary Route Tertiary Route	72	\$18,093	2	\$2,000	\$25,812	4-0
49		81	Copnor Ave	THE ENTRANCE	The Entrance	Amidale St	Ashton Ave	1.5m wide path	Tertiary Route	47	\$19,012	5	\$10,000	\$21,853	4-0
77		82	Coprior Ave	THE ENTRANCE	The Entrance	Fairview Ave	Amidale Street	1.5m wide path	Tertiary Route	95	\$23,769	6	\$12,000	\$35,769	4-6
75		83	Ashton Ave	THE ENTRANCE	The Entrance	Oakinad Ave	The Entrance Road/ Central Coast Hwy	1.5m wide path	Tertiary Route	143	\$35,689	6	\$12,000	\$47,689	4.6
42		84	Oakland Ave	THE ENTRANCE	The Entrance	Fairview Ave	Armidale Street	1.5m wide path	Tertiary Route	96	\$24.084	Ĩ	\$2,000	\$26.084	1.3
40)	85	Oakland Ave	THE ENTRANCE	The Entrance	Armidale St	Ashton Ave	1.5m wide path	Tertiary Route	141	\$35,249	2	\$4,000	\$39,249	1-3
43		86	Oakland Ave	THE ENTRANCE	The Entrance	Ashton Ave	Campbell Ave	1.5m wide path	Tertiary Route	96	\$24,049	2	\$4,000	\$28,049	1-3
76	5	87	Tomens Ave	THE ENTRANCE	The Entrance	Victoria Ave	Fairview Ave	1.5m wide path	Secondary Route	126	\$31,533	1	\$2,000	\$33,533	4-6
81		88	Tomens Ave	THE ENTRANCE	The Entrance	Victoria Ave	Fairview Ave	1.5m wide path	Secondary Route	31	\$7,811	0	\$0	\$7,811	4-6
82		89	Tomens Ave	THE ENTRANCE	The Entrance	Coral Street	Victoria Ave	1.5m wide path	Secondary Route	24	\$6,035	0	\$0	\$6,035	4-6
98		90	Oakland Ave	THE ENTRANCE	The Entrance	Coral Street	Fairview Ave	1.5m wide path	Tertiary Route	107	\$26,632	1	\$2,000	\$28,632	4-6
96		91	Oakland Ave	THE ENTRANCE	The Entrance	Coral Street	Fairview Ave	1.5m wide path	Tertiary Route	175	\$43,630	0	\$0	\$43,630	4-6
97		92	Coral Street	THE ENTRANCE	The Entrance	Oakland Ave	Central Coast Hwy	1.5m wide path	Tertiary Route	108	\$27,121	2	\$4,000	\$31,121	4-6
95		93 94	North Road	WYONG	Wyong	Pauline Land	Hely Street	1.5m wide path	Tertiary Route	58 73	\$14,474	2	\$4,000	\$18,474	4-6
94		94	Hope Street Hope Street	WYONG WYONG	Wyong Wyong	Anzac Ave Anzac Ave	Alsion Road Alsion Road	1.5m wide path 1.5m wide path	Tertiary Route Tertiary Route	92	\$18,260 \$22,918	0	\$2,000 \$0	\$20,260 \$22,918	4-6
17		96	Hope Street	WYONG	Wyong	Alizac Ave Alision Road	Jennings Road	1.5m wide path	Secondary Route	45	\$11,324	1	\$2,000	\$13,324	1-3
67		97	River Rd/Hope Street	WYONG	Wyong	Jennings Road	Margaret Street	1.5m wide path	Tertiary Route	133	\$33,361		\$2,000	\$35,361	4-6
		98	Wamer Ave	WYONG	Wyong	Leppington Street	Marathon Street	1.5m wide path	Secondary Route	148	\$37.081	1	\$2,000	\$39.081	1-3
11		99	Warner Ave	WYONG	Wyong	Leppington Street	Byron Street	1.5m wide path	Secondary Route	44	\$10,977	1	\$2,000	\$12,977	1.3
13		100	Warner Ave	WYONG	Wyong	Levits Street	Byron Street	1.5m wide path	Secondary Route	31	\$7,733	1	\$2,000	\$9,733	1-3
12	2	101	Warner Ave	WYONG	Wyong	Byron Street	Howarth Street	1.5m wide path	Secondary Route	41	\$10.242	1	\$2,000	\$12,242	1.3
15	5	102	Church Street	WYONG	Wyong	Rankens Ct	Margaret Street	1.5m wide path	Secondary Route	128	\$32,040	2	\$4,000	\$36,040	1-3
54	1	103	Panonia Rd	WYONG	Wyong	Howarth Street	Marathon Street	1.5m wide path	Tertiary Route	344	\$86,095	0	\$0	\$86,095	4-6
57	7	104	Wyong Road	TUGGERAH	Wyong	Gaveniocak Road	Padfic Hwy	1.5m wide path	Tertiary Route	303	\$75,626	2	\$4,000	\$79,626	4-6
61		105	Pacific Hwy	TUGGERAH	Wyong	Wyong Road	Tambelin Street	1.5m wide path	Tertiary Route	134	\$33,460	0	\$0	\$33,460	4-6
60		106	Pacific Hwy	TUGGERAH	Wyong	Tambelin Street	Gavenlock Road	1.5m wide path	Tertiary Route	300	\$75,025	0	\$0	\$75,025	4-6
39		107	Gavenlock Road	TUGGERAH	Wyong	Wyong Road	Pacific Hwy	1.5m wide path	Secondary Route	156	\$39,073	0	\$0	\$39,073	1-3
38		108	Pacific Hwy	TUGGERAH	Wyong	Gavenlock Road	Tonkiss St	1.5m wide path	Secondary Route	274	\$68,388	2	\$4,000	\$72,388	1-3
41		109	Pacific Hwy	TUGGERAH	Wyong	Gavenlock Road	Tonkiss St	1.5m wide path	Secondary Route	103	\$25,843	0	\$0	\$25,843	1-3
44		110	Gavenlock Road	TUGGERAH	Wyong	Wyong Road	Pacific Hwy	1.5m wide path	Secondary Route	58	\$14,544	0	\$0	\$14,544	1-3
78		111	Bryant Drive	TUGGERAH TUGGERAH	Wyong	Lake Road Lake Road	Wyong Road	1.5m wide path	Tertiary Route Tertiary Route	72 51	\$18,096 \$12,640	0	\$0 \$0	\$18,096 \$12,640	4-6
69		112	Bryant Drive Reliance Dr	TUGGERAH	Wyong	Pioneer Ave	Wyong Road Wyong Road	1.5m wide path 1.5m wide path	Tertary Route	93	\$12,640 \$23.320	0	\$0	\$12,640 \$23,320	4-0
68		114	Reliance Dr	TUGGERAH	Wyong Wyong	Colony Close	Teamster Close	1.5m wide path	Tertiary Route	9-3 104	\$26,124	0	\$0	\$26,124	4-6
00		115	Galipoli Road	LONG JETTY	The Entrance	Norberta Street	Anzac Road	1.5m wide path	Other Council Projects	278	\$69,560	2	\$4,000	\$73,560	10+
		116	Anzac Road	LONG JETTY	The Entrance	Eloora Road	The Entrance/Central Coast Hwy	1.5m wide path	Other Council Projects	501	\$125,217	2	\$4,000	\$129,217	10+
-		117	Kitchener Road	LONG JETTY	The Entrance	Anzac Road	Sutton Ave	1.5m wide path	Other Council Projects	127	\$31,843	2	\$4,000	\$35,843	10+
		118	Kitchener Road	LONG JETTY	The Entrance	Archbold Rd	Toowoon Bay Road	1.5m wide path	Other Council Projects	71	\$17,784	2	\$4,000	\$21,784	10+
-		119	Moorah Ave/Orana Ave	LONG JETTY	The Entrance	Eloora Road	Currawong Street	1.5m wide path	Other Council Projects	338	\$84,483	2	\$4,000	\$88,483	10+
-		120	Wells Street	EAST GOSFORD	Gosford	Susan Street	Wattle Street	1.5m wide path	Other Council Projects	407	\$101,796	2	\$4,000	\$105,796	10+
-		121	Gertrude Street	NORTH GOSFORD	Gosford	Glennie Street	Etna Street	1.5m wide path	Other Council Projects	737	\$184,236	2	\$4,000	\$188,236	10+
-		122	Dwyer Street	NORTH GOSFORD	Gosford	Mann Street	Henry Parry Drive	1.5m wide path	Other Council Projects	425	\$106,182	2	\$4,000	\$110,182	10+
-		123	Australia Ave	UMINA BEACH	Woy Woy	Bapaume Ave	Ocean Beach Road	1.5m wide path	Other Council Projects	548	\$136,901	5	\$10,000	\$146,901	10+
		124	Nelson Street	UMINA BEACH	Woy Woy	Ocean Beach Road	Springwood Street	1.5m wide path	Other Council Projects	756	\$188,995	2	\$4,000	\$192,995	10+
		125	Springwood Street	UMINA BEACH	Woy Woy	Abion Street	West Street	1.5m wide path	Other Council Projects	591 469	\$147,748 \$117,363	2	\$4,000 \$6.000	\$151,748 \$123,363	10+
· · ·		126	Lagoon St	ETTALONG BEACH ETTALONG BEACH	Way Way	Springwood Street	Broken Bay Road	1.5m wide path	Other Council Projects Other Council Projects	469	\$117,363 \$85,503	3	\$6,000	\$123,363 \$89.503	10+
		127	Uligandi St Britannia Street	UMINA BEACH	Way Way Way Way	Springwood Street Ocean Beach Road	Barrenjoey Road Springwood Street	1.5m wide path 1.5m wide path	Other Council Projects	342	\$85,503 \$186,491	2	\$4,000	\$89,503 \$190,491	10+
		129	Haynes Ave/Lovell Road	UMINA BEACH	Woy Woy Woy Woy	Veron Road	Lone Pine Ave	1.5m wide path	Other Council Projects	740	\$195,807	2	\$4,000	\$190,491 \$199,807	10+
		130	Ryans Road	UMINA BEACH	Woy Woy Woy Woy	Carpenter Street	Ocean Beach Road	1.5m wide path	Other Council Projects	70.5	\$193,546	16	\$32,000	\$225,546	10+
		131	Moana St	WOY WOY	Way Way	Rawson Road	Dunbah Road	1.5m wide path	Other Council Projects	616	\$153,975	2	\$4.000	\$157,975	10+
		133	Booker Bay Road	BOOKER BAY	Woy Way	Maitland Bay Drive	Bogan Road	1.5m wide path	Other Council Projects	1164	\$291,004	2	\$4,000	\$295,004	7-10
-		134	Orana Road	GWANDALAN		Murraba Cres	Quinal Up Street	1.5m wide path	Other Council Projects	47	\$11,759	2	\$4,000	\$15,759	10+
		135	Orana Road	GWANDALAN		Winbin Cres	Murraba Cres	1.5m wide path	Other Council Projects	105	\$26,169	2	\$4,000	\$30,169	10+
		136	Orana Road	GW ANDALAN	-	Noamunga Cres	Winbin Cres	1.5m wide path	Other Council Projects	74	\$18,505	2	\$4,000	\$22,505	10+
-		137	Orana Road	GW ANDALAN	-	Yeamin Street	Winbin Cres	1.5m wide path	Other Council Projects	75	\$18,645	2	\$4,000	\$22,645	10+
-		138	Orana Road	GWANDALAN	-	Quinal Street	Yearnin Street	1.5m wide path	Other Council Projects	67	\$16,728	2	\$4,000	\$20,728	10+
		139	Orana Road	GW ANDALAN	-	Imga Street	Quinalup Street	1.5m wide path	Other Council Projects	34	\$8,535	2	\$4,000	\$12,535	10+
-		140	Orana Road	GWANDALAN	-	Kanangra Road	Imga Street	1.5m wide path	Other Council Projects	178	\$44,534	2	\$4,000	\$48,534	10+
		141	Kanangra Drive	GW ANDALAN		Orana Road	Bonny Boy Way	1.5m wide path	Other Council Projects	36	\$8,969	2	\$4.000	\$12,969	10+

Warks Pitarity	D	Road Name	Suburb Name	PAMP Area	То	From	Description of Works	Phonty	Length		No. of Kerb Ramps		Total Cost	Year
· ·	142	Winbin Cres	GWANDALAN		Orana Road	Koowong Road	1.5m wide path	Other Council Projects	220	\$55,073	2	\$4,000	\$59,073	10+
· ·	143	Koowong Road	GWANDALAN	-	Winbin Cres	Noamunga Cres	1.5m wide path	Other Council Projects	195	\$48,751	2	\$4,000	\$52,751	10+
	144	Koowong Road	GWANDALAN		Winbin Cres	Quinalup Street	1.5m wide path	Other Council Projects	169	\$42,310	2	\$4,000	\$46,310	10+
	145	Koowong Road	GW ANDALAN	-	Quinalup Street	Imga Street	1.5m wide path	Other Council Projects	65	\$16,266		\$4,000	\$20,266	10+
	146	Kanangra Drive	GW ANDALAN	-	Bonny Boy Way	Parraweena Road	1.5m wide path	Other Council Projects	742	\$185,394	2	\$4,000	\$189,394	10+
		Kanangra Drive	GWANDALAN	-	Heritage Walk	Summerland Road	1.5m wide path	Other Council Projects	807	\$201,651	2	\$4,000	\$205,651	10+
	148	Parraweena Road	GWANDALAN		Pinaroo Road	Aldinga Road	1.5m wide path	Other Council Projects	200	\$50,034	2	\$4,000	\$54,034	10+
	149	Parraweena Road	GWANDALAN GWANDALAN	-	Moonah Place	Gamban Road	1.5m wide path	Other Council Projects	197 78	\$49,267 \$19,487	2	\$4,000 \$4.000	\$53,267 \$23,487	10+
· ·	150	Parraweena Road		-	Mawarra Street	Moonah Place	1.5m wide path	Other Council Projects			2			
	151	Parraweena Road	GW ANDALAN		Larapinta Street	Mawarra Street	1.5m wide path	Other Council Projects	78	\$19,514	2	\$4,000	\$23,514	10+
	152	Parraweena Road	GW ANDALAN	-	Goorawin Street	Larapinta Street	1.5m wide path	Other Council Projects	81	\$20,263	2	\$4,000	\$24,263	10+
	153	Parraweena Road	GWANDALAN		Kanangra Drive Rakumba Road	Goorawin Street	1.5m wide path	Other Council Projects	311 206	\$77,844	2	\$4,000	\$81,844	10+
· ·	154	Aldinga Road	GWANDALAN GWANDALAN		Rakumba Road Rakumba Road	Ulooloo Road	1.5m wide path 1.5m wide path	Other Council Projects Other Council Projects	206	\$51,550 \$19,899	2	\$4,000 \$4,000	\$55,550 \$23,899	10+
· ·	155	Aldinga Road		-							0			
· ·	156	Aldinga Road	GW ANDALAN GW ANDALAN		Ulooloo Road Collendina Road	Collendina Road	1.5m wide path	Other Council Projects	86 103	\$21,557 \$25,639	2	\$0 \$4.000	\$21,557 \$29.639	10+
		Aldinga Road				Winbin Cres	1.5m wide path	Other Council Projects			2			10+
· ·	158	Aldinga Road Government Road	GW ANDALAN SUMMERLAND POINT		Winbin Cres Summerland Point Recreation Reserve	Bowers Lane Gordon Ave	1.5m wide path	Other Council Projects	33	\$8,126 \$36.627		\$4,000 \$4,000	\$12,126 \$40.627	10+
	160			-			1.5m wide path	Other Council Projects			2	4 - 1		
		Government Road	SUMMERLAND POINT SUMMERLAND POINT	-	Gordon Ave	Omega Ave	1.5m wide path	Other Council Projects	118 574	\$29,482	2	\$4,000	\$33,482 \$147,406	10+
	161	Summerland Road		-	Omega Ave	Heritage Walk	1.5m wide path	Other Council Projects	574 965	\$143,406	2	\$4,000		10+
	162	Summerland Road Summerland Road	SUMMERLAND POINT GWANDALAN		Heritage Walk Tiembula Road	Kanangra Drive	1.5m wide path 1.5m wide path	Other Council Projects Other Council Projects	965	\$241,352 \$38,640	2	\$4,000 \$4,000	\$245,352 \$42,640	10+
· · ·	163		GWANDALAN SUMMERLAND POINT		Government Road	Cams Blvd			155	\$38,640 \$96,194	2	\$4,000 \$4,000	\$42,640	10+
· ·	164	Ginganup Road					1.5m wide path	Other Council Projects	385		2			
· · ·	165	Yeramba Road Yeramba Road	SUMMERLAND POINT SUMMERLAND POINT		Muraban Road Cams Blvd	Warrina Ave Muraban Road	1.5m wide path 1.5m wide path	Other Council Projects Other Council Projects	83	\$20,650 \$19,278	2	\$4,000 \$4,000	\$24,650 \$23,278	10+
	166	Teramba Road	SUMMERLAND POINT		Cams Bivd Muraban Road	Yeramba Road	1.5m wide path 1.5m wide path	Other Council Projects Other Council Projects	285	\$19,278	2	\$4,000	\$23,278	10+
	167		SUMMERLAND POINT		Indra Ave	South End Of Kularoo Road			205	\$16,765		\$4,000	\$20,765	10+
	169	Kularoo Road Indra Ave	SUMMERLAND POINT	-	Indra Ave Kulamo Roari	Cams Blvd	1.5m wide path	Other Council Projects Other Council Projects	67	\$16,765	2	\$4,000	\$20,765	10+
· ·			SUMMERLAND POINT				1.5m wide path				2		\$82,311	10+
	170	Cams Blvd Cams Blvd	SUMMERLAND POINT	-	Birrabang Ave Birrabang Ave	Indra Ave Cudgee Ave	1.5m wide path 1.5m wide path	Other Council Projects Other Council Projects	313 89	\$78,311 \$22,364	2	\$4,000 \$4,000	\$82,311 \$26,364	10+
	172	Cams Blvd	SUMMERLAND POINT			Kullaroo Road	1.5m wide path	Other Council Projects	319	\$79,803	2	\$4,000	\$83,803	10+
· ·	173	Cams Bivd	SUMMERLAND POINT		Cudgee Ave Kullaroo Road	Gurai Place	1.5m wide path		142	\$35.545	2	\$4,000	\$39,545	10+
	17.4	Cams Blvd	SUMMERLAND POINT		Gurral Place	Illawong Road	1.5m wide path 1.5m wide path	Other Council Projects Other Council Projects	142	\$35,545	2	\$4,000	\$41,342	10+
	175	lvy Ave	CHAIN VALLEY BAY	-	Lloyd Ave	Scaysbrook Ave	1.5m wide path	Other Council Projects	504	\$125,879	2	\$4,000	\$129,879	10+
	176	Lloyd Ave	CHAIN VALLEY BAY		loya Ave		1.5m wide path	Other Council Projects	327	\$125,679	2	\$4,000	\$85,684	10+
· ·	177	Lloyd Ave	CHAIN VALLEY BAY		Bridge Ave	Bridge Ave Elabana Ave	1.5m wide path 1.5m wide path	Other Council Projects	127	\$31,657	2	\$4,000	\$35,657	10+
· ·	178	Flahana Ave	CHAIN VALLET BAT	-		Scavsbrook Ave	1.5m wide path 1.5m wide path	Other Council Projects	432	\$31,057	2	\$4,000	\$35,657	10+
	178	Pacific Hwy	LAKE MUNMORAH		Lloyd Ave Tall Timbers Road	Colongra Bay Road		Other Council Projects	432	\$30,533	2	\$4,000	\$34,533	10+
	180	Pacific Hwy Pacific Hwy	LAKE MUNMORAH		Tall Timbers Road	Colongra Bay Road	1.5m wide path 1.5m wide path	Other Council Projects	81	\$20,264	2	\$4,000	\$24,264	10+
	181	Pacific Hwy Pacific Hwy	LAKE MUNMORAH			Tall Timbers Road	1.5m wide path	Other Council Projects	813	\$203,209	2	\$4,000	\$207,209	10+
	182	Pacific Hwy Pacific Hwy	LAKE MUNMORAH		Kangaroo Ave Kangaroo Ave	Carters Road	1.5m wide path	Other Council Projects	749	\$187,309	2	\$4,000	\$191,309	10+
	183	Colongra Bay Road	LAKE MUNMORAH		Kamilaroo Ave	South End Of Colongra Bay Road	1.5m wide path	Other Council Projects	75	\$18,777	2	\$4,000	\$22,777	10+
	184	Boronia Rd	LAKE MUNMORAH	-	Pacific Hwy	Acacia Ave	1.5m wide path	Other Council Projects	108	\$27,114	2	\$4,000	\$31,114	10+
	185	Boronia Rd Boronia Rd	LAKE MUNMORAH	-	Pacific Hwy	Acacia Ave	1.5m wide path	Other Council Projects	106	\$26,407	2	\$4,000	\$30,407	10+
<u> </u>	186	Acacia Ave	LAKE MUNMORAH		Boronia Rd	Queens Road	1.5m wide path	Other Council Projects	559	\$139,824	2	\$4,000	\$143,824	10+
	187	Anita Ave	LAKE MUNMORAH		Agatha Ave	Dianne Ave	1.5m wide path	Other Council Projects	101	\$25,266	2	\$4,000	\$29,266	10+
	188	Anita Ave	LAKE MUNMORAH		Dianne Ave	Lakeway Drive	1.5m wide path	Other Council Projects	60	\$15,006	2	\$4,000	\$19,006	10+
· · ·	189	Anita Ave	LAKE MUNMORAH		Lakeway Drive	Lauren Ave	1.5m wide path	Other Council Projects	75	\$18,650	2	\$4,000	\$22,650	10+
	190	Anita Ave	LAKE MUNMORAH		Lauren Ave	Hartog Ave	1.5m wide path	Other Council Projects	106	\$26,424	2	\$4,000	\$30,424	10+
	191	Anita Ave	LAKE MUNMORAH		Hartog Ave	Terence Ave	1.5m wide path	Other Council Projects	421	\$105,329	2	\$4,000	\$109,329	10+
	192	Anthony St	LAKE MUNMORAH		Terence Ave	Kellys Road	1.5m wide path	Other Council Projects	185	\$46.347	2	\$4,000	\$50.347	10+
	193	Anthony Street	LAKE MUNMORAH		Elizabeth Bay Road	Kellys Rdau	1.5m wide path	Other Council Projects	85	\$21,258	2	\$4,000	\$25,258	10+
	194	Terence Ave	LAKE MUNMORAH		Anthony Street	Clarence Street	1.5m wide path	Other Council Projects	197	\$49,284	2	\$4,000	\$53,284	10+
	195	Terence Ave	LAKE MUNMORAH	-	Clarence Street	Rosemount Ave	1.5m wide path	Other Council Projects	221	\$55.222	2	\$4,000	\$59,222	10+
	196	Rosemount Ave	LAKE MUNMORAH		Terence Ave	Gardenia Close	1.5m wide path	Other Council Projects	93	\$23.342	2	\$4,000	\$27,342	10+
	197	Rosemount Ave	LAKE MUNMORAH		Gardenia Close	Azalea Close	1.5m wide path	Other Council Projects	83	\$20,805	2	\$4,000	\$24,805	10+
	198	Rosemount Ave	LAKE MUNMORAH		Azalea Close	Elizabeth Bay Road	1.5m wide path	Other Council Projects	127	\$31,781	2	\$4,000	\$35,781	10+
	199	Rosemount Ave	LAKE MUNMORAH		Elizabeth Bay Road	Azalea Close	1.5m wide path	Other Council Projects	48	\$12,001	2	\$4,000	\$16,001	10+
-	200	Dianne Ave	LAKE MUNMORAH		Anita Ave	South Of Dianne Ave	1.5m wide path	Other Council Projects	45	\$11,317	2	\$4,000	\$15,317	10+
	201	Dianne Ave	LAKE MUNMORAH		Acacia Ave	Anita Ave	1.5m wide path	Other Council Projects	361	\$90.374	2	\$4,000	\$94,374	10+
	202	Boronia Road	LAKE MUNMORAH		Acacia Ave	Anta Ave	1.5m wide path	Other Council Projects	261	\$65,298	2	\$4,000	\$69,298	10+
	203	Weemala Street	BUDGEWOI	-	Lake Street	Weemala Street	1.5m wide path	Other Council Projects	37	\$9,217	2	\$4,000	\$13,217	10+
	204	Weemala Street	BUDGEWOI		Lake Street	Nannigal Drive	1.5m wide path	Other Council Projects	319	\$79.650	2	\$4,000	\$83,650	10+
	205	Weemala Street	BUDGEWOI		Mimosa Road	Bato Street	1.5m wide path	Other Council Projects	194	\$48,498	2	\$4,000	\$52,498	10+
	206	Weemala Street	BUDGEWOI		Bato Street	Eastern End Of Weemala Street	1.5m wide path	Other Council Projects	83	\$20,872	2	\$4,000	\$24,872	10+
	200	Ocean Street	BUDGEWOI		Ourringo Street	Erudgeree Street	1.5m wide path	Other Council Projects	47	\$11,669	2	\$4,000	\$15,669	10+
	208	Ocean Street	BUDGEWOI	-	Ourringo Street	Cudgegong Street	1.5m wide path	Other Council Projects	102	\$25,559	2	\$4,000	\$29,559	10+
	209	Ocean Street	BUDGEWOI		Cudgegong Street	Lake Street	1.5m wide path	Other Council Projects	102	\$25,683	2	\$4,000	\$29,683	10+
	210	Uwa Street	BUDGEWOI	-	Erudgeree Street	Eastern End Of Uwa Street	1.5m wide path	Other Council Projects	34	\$8.455	2	\$4,000	\$12,455	10+
· ·	210	UNA STEEL	1 DODGETTO/		Lingleice preel	Lastern Ling Of Owa Select	1 1.5m wroe path	Louis, conici hidecia		30,400		34,000	812,400	1 10+

Warks Priority	D	Road Name	Suburb Name	PAMP Area	Ťo	Fmm	Description of Works	Phonty	Length	Total Length Cost	No. of Kerb Ramo	Keth Ramn Cost	Total Cost	Year
-	211	Erudgeree Street	BUDGEWOI	-	Ocean Street	Uwa Street	1.5m wide path	Other Council Projects	158	\$39,393	2	\$4,000	\$43,393	10+
	212	Marina Street	BUDGEWOI		Tenth Ave	Natuna Ave	1.5m wide path	Other Council Projects	99	\$24,736	2	\$4,000	\$28,736	10+
	213	Natuna Ave	BUDGEWOI		Alexandra Street	Noela Place	1.5m wide path	Other Council Projects	218	\$54,460	2	\$4,000	\$58,460	10+
	214	Natuna Ave	BUDGEWOI	-	Tenth Ave	Alexandra Street	1.5m wide path	Other Council Projects	536	\$133,890	2	\$4,000	\$137,890	10+
	215	Sunrise Ave	HALEKULANI		Macleav Drive	Lukela Ave	1.5m wide path	Other Council Projects	1066	\$266.534	2	\$4,000	\$270,534	7-10
	216	Lukela Ave	HALEKULANI		Delia Ave	Manoa Road	1.5m wide path	Other Council Projects	45	\$11,136	2	\$4,000	\$15,136	10+
	217	Lukela Ave	HALEKULANI		Manoa Road	Sunrise Ave	1.5m wide path	Other Council Projects	89	\$22,160	2	\$4,000	\$26,160	10+
	218	Lukela Ave	BUDGEWOI		Woolana Ave	Woodlawn Drive	1.5m wide path	Other Council Projects	92	\$22,894	2	\$4,000	\$26,894	10+
	219	Woolana Ave	BUDGEWOI	-	Lukela Ave	Woodlawn Drive	1.5m wide path	Other Council Projects	506	\$126,510	2	\$4,000	\$130,510	10+
	220	Woolana Ave	BUDGEWOI		Woodlawn Drive	Delia Ave	1.5m wide path	Other Council Projects	106	\$26,379	2	\$4,000	\$30,379	10+
	221	Ulana Ave	HALEKULANI	-	Manoa Road	Sunrise Ave	1.5m wide path	Other Council Projects	140	\$34,947	2	\$4,000	\$38,947	10+
	222	Ulana Ave	HALEKULANI		Della Ave	Manoa Road	1.5m wide path	Other Council Projects	82	\$20,431	2	\$4,000	\$24,431	10+
	223	Ulana Ave	HALEKULANI		Ooyle Ave	Delia Ave	1.5m wide path	Other Council Projects	77	\$19,177	2	\$4,000	\$23,177	10+
	224	Ulana Ave	HALEKULANI		Doyle Ave	Woolana Ave	1.5m wide path	Other Council Projects	80	\$20,122	2	\$4,000	\$24,122	10+
	225	Ulana Ave	HALEKULANI	-	Coonanga Ave	Woolana Ave	1.5m wide path	Other Council Projects	82	\$20,567	2	\$4,000	\$24,567	10+
	226	Ulana Ave	HALEKULANI		Laelana Ave	Coonanga Ave	1.5m wide path	Other Council Projects	87	\$21,777	2	\$4,000	\$25,777	10+
100 A	227	Ulana Ave	HALEKULANI		Laelana Ave	Walu Ave	1.5m wide path	Other Council Projects	221	\$55,346	2	\$4,000	\$59,346	10+
-	228	Walu Ave	HALEKULANI	-	Ahina Ave	Ulana Ave	1.5m wide path	Other Council Projects	95	\$23,739	2	\$4,000	\$27,739	10+
	229	Walu Ave	HALEKULANI		Ahina Ave	Alewa Ave	1.5m wide path	Other Council Projects	81	\$20,259	2	\$4,000	\$24,259	10+
-	230	Walu Ave	HALEKULANI	-	Alewa Ave	Kala Ave	1.5m wide path	Other Council Projects	85	\$21,262	2	\$4,000	\$25,262	10+
	231	Walu Ave	HALEKULANI		Kala Ave	Lukela Ave	1.5m wide path	Other Council Projects	72	\$17,947	2	\$4,000	\$21,947	10+
	232	Woolana Ave	HALEKULANI	-	Ulana Ave	Doyle Ave	1.5m wide path	Other Council Projects	142	\$35,489	2	\$4,000	\$39,489	10+
· ·	233	Mccrea Blvd	SAN REMO		Goorama Ave	Liamena Ave	1.5m wide path	Other Council Projects	214	\$53,380	2	\$4,000	\$57,380	10+
	234	Brava Ave	SAN REMO	-	Costa Ave	Northern End Of Brava Ave	1.5m wide path	Other Council Projects	171	\$42,787	2	\$4,000	\$46,787	10+
-	235	Costa Ave	SAN REMO	-	Brava Ave	Pacific Hwy	1.5m wide path	Other Council Projects	32	\$8,046	2	\$4,000	\$12,046	10+
	236	St Lawrence Ave	BLUE HAVEN		Reef Way	Roper Road	1.5m wide path	Other Council Projects	190	\$47,552	2	\$4,000	\$51,552	10+
	237	St Lawrence Ave	BLUE HAVEN	-	Daintree Cr	Reef Way	1.5m wide path	Other Council Projects	94	\$23,393	2	\$4,000	\$27,393	10+
· ·	238	St Lawrence Ave	BLUE HAVEN		Daintree Cr	Daintree Cr	1.5m wide path	Other Council Projects	133	\$33,354	2	\$4,000	\$37,354	10+
· · ·	239	St Lawrence Ave	BLUE HAVEN		Murchison CI	Daintree Cr	1.5m wide path	Other Council Projects	73	\$18,201	2	\$4,000	\$22,201	10+
	240	St Lawrence Ave	BLUE HAVEN	-	Murchison CI	Roper Road	1.5m wide path	Other Council Projects	208	\$52,005	2	\$4,000	\$56,005	10+
· ·	241	Bulueridge Drive	BLUE HAVEN	-	Roper Rd	Wongala Ave	1.5m wide path	Other Council Projects		\$24,366	2	\$4,000	\$28,366	10+
	242	Lady Laurel Drive Lady Laurel Drive	BLUE HAVEN BLUE HAVEN		White Swan Ave White Swan Ave	White Swan Ave White Swan Ave	1.5m wide path	Other Council Projects Other Council Projects	207 58	\$51,836 \$14,472	2	\$4,000 \$4,000	\$55,836 \$18,472	10+
	243	Lady Laurei Drive	BLUE HAVEN		White Swan Ave	Colorado Drive	1.5m wide path 1.5m wide path	Other Council Projects	102	\$19,972 \$25,428	2	\$4,000	\$10,472 \$29,428	10+
· ·	245	Pinehurst Way	BLUE HAVEN	-	The Link			Other Council Projects	192	\$48,095		\$4,000	\$52,095	10+
	246	Prinenurst way Peel St	TOUKLEY	-	Rowland Toe	Lady Laurel Drive Eliza Lane	1.5m wide path 1.5m wide path	Other Council Projects	89	\$40,095	2	\$4,000	\$26,217	10+
-	247	Peel St	TOUKLEY		Rowland Toe	Lakeview St	1.5m wide path	Other Council Projects	199	\$49,637	2	\$4,000	\$53.637	10+
	248	First Ave/Peel Street	TOUKLEY		Leonard Ave	James Road	1.5m wide path	Other Council Projects	281	\$70,275	2	\$4,000	\$74,275	10+
	249	First Ave	TOUKLEY	-	Leonard Ave	Fravent Street	1.5m wide path	Other Council Projects	295	\$73,827	2	\$4,000	\$77,827	10+
	250	Fravent Street	TOUKLEY		Fifth Ave	Sixth Ave	1.5m wide path	Other Council Projects	74	\$18,608	2	\$4,000	\$22,608	10+
	251	Fravent Street	TOUKLEY		Sixth Ave	Seventh Ave	1.5m wide path	Other Council Projects	73	\$18,201	2	\$4,000	\$22,201	10+
	252	Fravent St	TOUKLEY		Seventh Ave	Eightth Ave	1.5m wide path	Other Council Projects	84	\$20,978	2	\$4,000	\$24,978	10+
	253	Fravent St	TOUKLEY	-	Eightth Ave	Ninth Ave	1.5m wide path	Other Council Projects	82	\$20,420	2	\$4,000	\$24,420	10+
	254	Ninth Ave	TOUKLEY		Fravent St	Key Street	1.5m wide path	Other Council Projects	271	\$67,857	2	\$4,000	\$71,857	10+
	255	Key Street	TOUKLEY	-	Ninth Ave	Northern End Of Key Street	1.5m wide path	Other Council Projects	52	\$12,917	2	\$4,000	\$16,917	10+
-	256	Tall Timbers Road	KINGFISHER SHORES	-	Karoola Ave	Scraysbrooke Ave	1.5m wide path	Other Council Projects	508	\$126,878	2	\$4,000	\$130,878	10+
	257	Tall Timbers Road	KINGFISHER SHORES	-	Karoola Ave	Scraysbrooke Ave	1.5m wide path	Other Council Projects	286	\$71,504	2	\$4,000	\$75,504	10+
	258	James Road	TOUKLEY	-	Thomas Road	Norman Street	1.5m wide path	Other Council Projects	129	\$32,206	2	\$4,000	\$36,206	10+
	259	Thomas Road	TOUKLEY		James Road	Lakeview Street	1.5m wide path	Other Council Projects	100	\$25,090	2	\$4,000	\$29,090	10+
	260	Lakeview Street	TOUKLEY		Sonter Lane	Thomas Road	1.5m wide path	Other Council Projects	26	\$6,609	2	\$4,000	\$10,609	10+
	261	Ray Street	TOUKLEY		Crossingham Street	Choys Lane	1.5m wide path	Other Council Projects	40	\$9,961	2	\$4,000	\$13,961	10+
	262	Heador Street	TOUKLEY	-	Crossingham Street	Hargraves Street	1.5m wide path	Other Council Projects	45	\$11,157	2	\$4,000	\$15,157	10+
	263	Athol Street	TOUKLEY	-	Hargraves Street	Main Road	1.5m wide path	Other Council Projects	115	\$28,842	2	\$4,000	\$32,842	10+
	264	Victoria Ave	CANTON BEACH		Hargraves Street	Crossingham Street	1.5m wide path	Other Council Projects	263	\$65,735	2	\$4,000	\$69,735	10+
	265	Victoria Ave	TOUKLEY	-	Hargraves Street	Crossingham Street	1.5m wide path	Other Council Projects	308	\$77,055	2	\$4,000	\$81,055	10+
· ·	266	Yaralla Street	TOUKLEY	-	Hargraves Street	MossAve	1.5m wide path	Other Council Projects	167	\$41,680	2	\$4,000	\$45,680	10+
· · ·	267	Pearce Ave	TOUKLEY	-	North Of Pearce Ave	Moss Ave	1.5m wide path	Other Council Projects	153	\$38,253	2	\$4,000	\$42,253	10+
· ·	268	Beachcomber Parade	TOUKLEY	-	Dunleigh Street	Crown Street	1.5m wide path	Other Council Projects	301	\$75,255	2	\$4,000	\$79,255	10+
· · ·	269	Yaralla Street Belebowrie Street	TOUKLEY	-	Beachcomber Parade	Main Road	1.5m wide path	Other Council Projects	66	\$16,596	2	\$4,000	\$20,596	10+
	270		CANTON BEACH		Jasmine CI	Hibbard Street	1.5m wide path	Other Council Projects	69	\$17,193	2		\$21,193	10+
	271 272	Belebowrie Street	CANTON BEACH		Hibbard Street	Cochrane Ave	1.5m wide path	Other Council Projects	103	\$25,802	2	\$4,000	\$29,802	10+
		Cochrane Ave	CANTON BEACH		Belebowrie Street	Northern Cochrane Ave Read Street	1.5m wide path	Other Council Projects	113	\$28,244	2	\$4,000	\$32,244	10+
	273	Belebowrie Street Read St	CANTON BEACH CANTON BEACH		Cochrane Ave Belebowrie Street	Northern End Of Read Street	1.5m wide path 1.5m wide path	Other Council Projects Other Council Projects	58 120	\$14,491 \$29,972	2	\$4,000 \$4,000	\$18,491 \$33,972	10+
	275	Read St Belbowrie St	CANTON BEACH CANTON BEACH		Read Street	Evans Road	1.5m wide path 1.5m wide path	Other Council Projects	120	\$29,972 \$25.353	2	\$4,000	\$33,972 \$29,353	10+
			NORAH HEAD		Read Street Rosivn Place				101	\$25,353 \$37,364	2	\$4,000	\$29,353 \$41,364	
	276	Hargraves Street Park Street	NORAH HEAD	-		Budgewoi Road	1.5m wide path 1.5m wide path	Other Council Projects	218	\$37,304 \$54.376	2	\$4,000	\$41,364 \$58,376	10+
	278	Bungary Road	NORAH HEAD		Hargraves Street Park Street	Bungary Road Wilfred Barrett Drive	1.5m wide path 1.5m wide path	Other Council Projects Other Council Projects	218	\$54,376	2	\$4,000	\$39,084	10+
	279	Bungary Road Bungary Rd	NORAH HEAD	-	Park Street	Henderson Street	1.5m wide path	Other Council Projects	222	\$55.553	2	\$4,000	\$59,553	10+
· · ·	11.2	Durigary Hu	1 HORMATTICAD		Park order	I menuersun sueer	1 1.5m wroe path	Location control higherts	***	333,333		34,000	409,000	1 104

Works Priority	D	Road Name	Suburb Name	PAMP Area	То	From	Description of Works	Priority	Length	Total Length Cost	No. of Kerb Ramp	E Kerb Ramp Cost	Total Cost	Year
	280	Bungary Rd	NORAH HEAD		Henderson Street	Cliff Street	1.5m wide path	Other Council Projects	220	\$55,115	2	\$4,000	\$59,115	10+
	281	Bungary Rd	NORAH HEAD	-	Denison Street	Henderson Street	1.5m wide path	Other Council Projects	61	\$15,170	2	\$4,000	\$19,170	10+
	282	Bungary Rd	NORAH HEAD	-	Macquarie St	Cliff Street	1.5m wide path	Other Council Projects	215	\$53,860	2	\$4,000	\$57,860	10+
-	283	Bungary Rd	NORAH HEAD	-	Macquarie St	Mitchell Street	1.5m wide path	Other Council Projects	208	\$51,973	2	\$4,000	\$55,973	10+
	286	Victoria St	NORAH HEAD		Swan Ave	Western End Of Victoria Street	1.5m wide path	Other Council Projects	332	\$82,927	2	\$4,000	\$86,927	10+
	287	Soldiers Point Drive	NORAH HEAD	-	Mathews St	Victoria Street	1.5m wide path	Other Council Projects	106	\$26,539	2	\$4,000	\$30,539	10+
-	288	Soldiers Point Drive	NORAH HEAD	-	Mathews St	Maitland Street	1.5m wide path	Other Council Projects	99	\$24,741	2	\$4,000	\$28,741	10+
	289	Soldiers Point Drive	NORAH HEAD	-	Lawson Street	Maitland Street	1.5m wide path	Other Council Projects	109	\$27,245	2	\$4,000	\$31,245	10+
	290	Soldiers Point Drive	NORAH HEAD	-	Lawson St	Mitchell Street	1.5m wide path	Other Council Projects	99	\$24,711	2	\$4,000	\$28,711	10+
	291	Kendall Cres	NORAH HEAD	-	Koala Close	Denison Street	1.5m wide path	Other Council Projects	49	\$12,318	2	\$4,000	\$16,318	10+
	292	Kendall Cres	NORAH HEAD	-	Geraldton CI	Koala Close	1.5m wide path	Other Council Projects	264	\$66,065	2	\$4,000	\$70,065	10+
	293	Kendall Cres	NORAH HEAD		Geraldton CI	Kiora Close	1.5m wide path	Other Council Projects	68	\$17,102	2	\$4,000	\$21,102	10+
	294	Kendall Cres	NORAH HEAD		Kiora Cl	Vimera Close	1.5m wide path	Other Council Projects	92	\$22,964	2	\$4,000	\$26,964	10+
	295	Stanley Street	KANWAL	-	Stelling Ave	Buckland Ave	1.5m wide path	Other Council Projects	52	\$12,878	2	\$4,000	\$16,878	10+
-	296	Stanley Street	KANWAL	-	Buckland Ave	Phylis Ave	1.5m wide path	Other Council Projects	81	\$20,314	2	\$4,000	\$24,314	10+
	297	Stanley Street	KANWAL		Kaye Ave	Phylis Ave	1.5m wide path	Other Council Projects	376	\$93,918	2	\$4,000	\$97,918	10+
	298	Kaye Ave	KANWAL		Stanley St	Phylis Ave	1.5m wide path	Other Council Projects	83	\$20,665	2	\$4,000	\$24,665	10+
-	299	Wahroonga Road	KANWAL	-	Hughes Ave	Pearce Road	1.5m wide path	Other Council Projects	230	\$57,491	2	\$4,000	\$61,491	10+
	300	Hughes Ave	KANWAL		Buna Road	Wahroonga Road	1.5m wide path	Other Council Projects	93	\$23,260	2	\$4,000	\$27,260	10+
-	301	Hughes Ave	KANWAL	-	Buna Road	Monash Road	1.5m wide path	Other Council Projects	98	\$24,479	2	\$4,000	\$28,479	10+
	302	Wahroonga Road	KANWAL	-	Hughes Ave	Discombe Ave	1.5m wide path	Other Council Projects	122	\$30,479	2	\$4,000	\$34,479	10+
-	303	Wahroonga Road	WYONGAH	-	Discombe Ave	Swan Street	1.5m wide path	Other Council Projects	111	\$27,872	2	\$4,000	\$31,872	10+
	304	Kilpa Road	WYONGAH		Cottam Rd	Wahroonga Road	1.5m wide path	Other Council Projects	236	\$58,878	2	\$4,000	\$62,878	10+
-	305	Kilpa Road	WYONGAH	-	Cottam Rd	Murrawal Road	1.5m wide path	Other Council Projects	241	\$60,320	2	\$4,000	\$64,320	10+
	306	Murrawal Road	WYONGAH	-	Cooranga Road	Kilpa Road	1.5m wide path	Other Council Projects	104	\$25,904	2	\$4,000	\$29,904	10+
	307	Murrawal Road	WYONGAH		Coolabah Rd	Coolabah Road	1.5m wide path	Other Council Projects	110	\$27.382	2	\$4,000	\$31,382	10+
	308	Sun Orchid Road	WOONGARRAH		Western End Of Sun Orchid Road	Eastern End Of Sun Orchid Road	1.5m wide path	Other Council Projects	113	\$28,316	2	\$4,000	\$32,316	10+
	309	Hamlyn Rd	HAMLYN TERRACE		Kite Cres	Mcdougall Street	1.5m wide path	Other Council Projects	29	\$7,198	2	\$4,000	\$11,198	10+
	310	Lomandra Toe	HAMLYN TERRACE	-	Hamlyn Rd	Lakewood Drive	1.5m wide path	Other Council Projects	289	\$72,326	2	\$4,000	\$76,326	10+
	311	Pardalote Way/ Kite Cres	HAMLYN TERRACE		Pardalote Way/Kite Cres	Cedarwood Road	1.5m wide path	Other Council Projects	114	\$28.445	2	\$4,000	\$32,445	10+
	312	Kite Cr	HAMLYN TERRACE		Hamlyn Rd	Pardajote Way	1.5m wide path	Other Council Projects	86	\$21,425	2	\$4,000	\$25,425	10+
	313	Hamlyn Rd	HAMLYN TERRACE		Warnervale Rd	Kite Cres	1.5m wide path	Other Council Projects	171	\$42,760	2	\$4,000	\$46,760	10+
	314	Warnervale Rd	HAMLYN TERRACE		Hamlyn Rd	Stan Johnson Drive	1.5m wide path	Other Council Projects	134	\$33,514	2	\$4,000	\$37,514	10+
	315	Warnervale Rd	HAMLYN TERRACE		Virginia Rd	Minnesota Road	1.5m wide path	Other Council Projects	832	\$207,908	2	\$4,000	\$211,908	10+
	318	Albert Warner Drive	WARNERVALE		St Albans Rd	Albert Warner Drive	1.5m wide path	Other Council Projects	86	\$21,449		\$4,000	\$25,449	10+
	319	Albert Warner Drive	WARNERVALE		Aldenham Rd	St Abans Rd	1.5m wide path	Other Council Projects	148	\$36.929	2	\$4,000	\$40,929	10+
	320	Albert Warner Drive	WARNERVALE		Railway Road	Aldenham Rd	1.5m wide path	Other Council Projects	144	\$35,983	2	\$4,000	\$39.983	10+
	321	Silverbirch Ave	MARDI	Wyong	Riveroak Drive	Riverpak Drive	1.5m wide path	Other Council Projects	137	\$34,190	2	\$4,000	\$38,190	10+
	322	Riveroak Dr	MARDI	Wyong	Silverbirch Ave	Honeygum Way	1.5m wide path	Other Council Projects	203	\$50,639	2	\$4,000	\$54,639	10+
· ·	323	Riveroak Dr	MARDI		Silverbirch Ave	Riveroak Drive		Other Council Projects	178	\$44,385	2	\$4,000	\$48,385	10+
	323		MARDI	Wyong	Riveroak Drive	Riveroak Drive	1.5m wide path 1.5m wide path	Other Council Projects Other Council Projects	1/8	\$44,385	2	\$4,000	\$45,110	10+
	325	Honeygum W ay Riveroak Drive	MARDI	Wyong		Freshwater Road			41	\$10,240	2	\$4,000	\$14,240	10+
	326	Chittaway Road	CHITTAWAY BAY	Wyong	Honeygum Way	Aston Wilde Ave	1.5m wide path 1.5m wide path	Other Council Projects Other Council Projects	291	\$72,657	2	\$4,000	\$76,657	10+
	327	Chittaway Road Chittaway Road	CHITTAWAY BAY CHITTAWAY BAY		Lakedge Ave Oberon Road	Aston Wilde Ave	1.5m wide path 1.5m wide path	Other Council Projects	291	\$73,183	2	\$4,000	\$77,183	10+
											2			
	328	Chittaway Road Chittaway Road	CHITTAWAY BAY CHITTAWAY BAY	-	Aston Wilde Ave Kauai Ave	Moloki Ave Moloki Ave	1.5m wide path 1.5m wide path	Other Council Projects Other Council Projects	66 64	\$16,392 \$15,999	2	\$4,000 \$4,000	\$20,392 \$19,999	10+
				-										
· ·	330	Chittaway Road	CHITTAWAY BAY	-	Kauai Ave	Jania Close	1.5m wide path	Other Council Projects	24	\$5,942	2	\$4,000	\$9,942	10+
	331	Thomas Walker Drive	CHITTAWAY BAY	-	Lakedge Ave	Trigg Road	1.5m wide path	Other Council Projects	64	\$16,069	2	\$4,000	\$20,069	10+
· · ·	332	Bottlebrush Drive	GLENNING VALLEY		Jacaranda Ave	Bundeena Road	1.5m wide path	Other Council Projects	391	\$97,813	2	\$4,000	\$101,813	10+
· · ·	333	Bottlebrush Drive	GLENNING VALLEY	-	Torrellia Way	Jacaranda Ave	1.5m wide path	Other Council Projects		\$41,044	2		\$45,044	10+
· ·	334	Bottlebrush Drive	GLENNING VALLEY	-	Hone ysuckle Place	Torellia Way	1.5m wide path	Other Council Projects	193	\$48,318	2	\$4,000	\$52,318	10+
· ·	335	Bottlebrush Drive	GLENNING VALLEY	-	Hone ysuckle Place	Palm Close	1.5m wide path	Other Council Projects	122	\$30,419	2	\$4,000	\$34,419	10+
	336	Bottlebrush Drive	GLENNING VALLEY		Appletree Close	Honeysuckle Place	1.5m wide path	Other Council Projects	157	\$39,191	2	\$4,000	\$43,191	10+
· · ·	337	Bottlebrush Drive	GLENNING VALLEY	-	Appletree Cl	Bundeena Road	1.5m wide path	Other Council Projects	187	\$46,652	2	\$4,000	\$50,652	10+
	338	Bundeena Road	GLENNING VALLEY	-	Glade Ct	Hakea Place	1.5m wide path	Other Council Projects	90	\$22,518	2	\$4,000	\$26,518	10+
	339	Bundeena Road	GLENNING VALLEY	-	Hakea PI	Bomaderry Cres	1.5m wide path	Other Council Projects	219	\$54,629	2	\$4,000	\$58,629	10+
-	340	Bundeen a Road	GLENNING VALLEY	-	Bemboka Cres	Bomaderry Cres	1.5m wide path	Other Council Projects	52	\$13,048	2	\$4,000	\$17,048	10+
	341	Bundeen a Road	GLENNING VALLEY		Bornaderry Cres	Bomaderry Cres	1.5m wide path	Other Council Projects	184	\$46,014	2	\$4,000	\$50,014	10+
	342	Bomaderry Cres	GLENNING VALLEY	-	Bungan Pl	Bundeena Road	1.5m wide path	Other Council Projects	69	\$17,238	2	\$4,000	\$21,238	10+
	343	Bornaderry Cres	GLENNING VALLEY	-	Bilgola PI	Bilgola Place	1.5m wide path	Other Council Projects	67	\$16,857	2	\$4,000	\$20,857	10+
-	344	Bomaderry Cres	GLENNING VALLEY	-	Bernagui PI	Bilgola Place	1.5m wide path	Other Council Projects	149	\$37,305	2	\$4,000	\$41,305	10+
	345	Bomaderry Cres	GLENNING VALLEY		Bernagui PI	Bundeena Road	1.5m wide path	Other Council Projects	155	\$38,706	2	\$4,000	\$42,706	10+
	346	Heather Ave	GLENNING VALLEY	-	Berkeley Road	Eastern End Of Heather Ave	1.5m wide path	Other Council Projects	99	\$24,641	2	\$4,000	\$28,641	10+
-	347	Redmyre Street	LONG JETTY	-	Shelly Beach Drive	Northern End Of Redmyre Street	1.5m wide path	Other Council Projects	188	\$46,914	2	\$4,000	\$50,914	10+
	348	Mayfair Street	LONG JETTY	-	Shelly Beach Drive	Bloomfield Street	1.5m wide path	Other Council Projects	82	\$20,435	2	\$4,000	\$24,435	10+
-	349	Mayfair Street	LONG JETTY	-	Boonieview Street	Bloomfield Street	1.5m wide path	Other Council Projects	87	\$21,659	2	\$4,000	\$25,659	10+
	350	Boonleview Street	LONG JETTY		Mayfair Street	Captain Cook Cres	1.5m wide path	Other Council Projects	166	\$41,469	2	\$4,000	\$45,469	10+
-	351	Boonieview Street	LONG JETTY	-	Captain Cook Cres	Northern End Of Boonieview Street	1.5m wide path	Other Council Projects	155	\$38,828	2	\$4,000	\$42,828	10+
	352	Minto Ave	LONG JETTY		Tuggerah Parade	The Entrance Road	1.5m wide path	Other Council Projects	61	\$15,130	2	\$4,000	\$19,130	10+

Warks Priority	D	Road Name	Suburb Name	PAMP Area	Ťo	Fmm	Description of Works	Phonty	Length	Total Length Cost	No. of Kerb Ramo	Kerb Ramp Cost	Total Cost	Year
TO IS FILCTLY	353	Swadling Street	LONG JETTY	PAGE A CO	The Entrance Road	Lindsay Street	1.5m wide path	Other Council Projects	231	\$57,806	0	so	\$57,806	10+
	354	Swadling Street	LONG JETTY	-	Watkins Street	Lindsay Street	1.5m wide path	Other Council Projects	346	\$86.395	2	\$4,000	\$90,395	10+
	355	Swadling Street	LONG JETTY		Watkins Street	Gleesons Lane	1.5m wide path	Other Council Projects	64	\$15,970	2	\$4,000	\$19,970	10+
	356	Swadling Street	LONG JETTY	-	Watkins Street	Gleesons Lane	1.5m wide path	Other Council Projects	258	\$64,475	2	\$4,000	\$68,475	10+
	357	Watkins Street	LONG JETTY		Swaling Street	Surf St	1.5m wide path	Other Council Projects	124	\$30,908	2	\$4,000	\$34,908	10+
	358	Watkins Street	LONG JETTY	-	Stella St	Surf St	1.5m wide path	Other Council Projects	93	\$23,156	2	\$4,000	\$27,156	10+
	359	Elsiemer Street	LONG JETTY	The Entrance	The Entrance Road	Tuggerah Parade	1.5m wide path	Other Council Projects	66	\$16,504	2	\$4,000	\$20,504	10+
	360	Elsiemer Street	LONG JETTY	The Entrance	Tuggerah Parade	The Entrance Road	1.5m wide path	Other Council Projects	35	\$8,720	2	\$4,000	\$12,720	10+
-	361	Pacific St	LONG JETTY	The Entrance	Bank Lane	Watkins Street	1.5m wide path	Other Council Projects	85	\$21,293	2	\$4,000	\$25,293	10+
	362	Pacific St	LONG JETTY	The Entrance	Bank Lane	Watkins Street	1.5m wide path	Other Council Projects	21	\$5,203	2	\$4,000	\$9,203	10+
-	363	Pacific St	LONG JETTY	The Entrance	Bank Lane	Watkins Street	1.5m wide path	Other Council Projects	207	\$51,788	2	\$4,000	\$55,788	10+
	364	Pacific St	LONG JETTY	The Entrance	Nirvana Street	Watkins Street	1.5m wide path	Other Council Projects	142	\$35,451	2	\$4,000	\$39,451	10+
	365	Pacific St	LONG JETTY	The Entrance	Nirvana Street	Watkins Street	1.5m wide path	Other Council Projects	111	\$27,815	2	\$4,000	\$31,815	10+
	366	Pacific St	LONG JETTY	The Entrance	Nirvana Street	Eloora Road	1.5m wide path	Other Council Projects	224	\$56,119	2	\$4,000	\$60,119	10+
· ·	367	Pacific St	TOOWOON BAY	-	Eloora Road	Bay Road	1.5m wide path	Other Council Projects	69	\$17,187	2	\$4,000	\$21,187	10+
· ·		Watkins St	LONG JETTY	-	Thompson Street	Pacific St	1.5m wide path	Other Council Projects	89	\$22,303	2	\$4,000	\$26,303	10+
· · ·	369	Watkins St Nivana St	LONG JETTY	-	Thompson Street	Toowoon Bay Road	1.5m wide path	Other Council Projects	90	\$22,518	2	\$4,000	\$26,518	10+
· ·	370	Nivana St	LONG JETTY LONG JETTY		Stella St Stella St	Alfred St Alfred St	1.5m wide path	Other Council Projects	53 96	\$13,196 \$24,090	2	\$4,000 \$4,000	\$17,196 \$28,090	10+
	372	Nivana St	LONG JETTY	The Entrance	Stella St Elsiemer St	Alfred St Pacific St	1.5m wide path 1.5m wide path	Other Council Projects Other Council Projects	96	\$24,090	2	\$4,000	\$28,090 \$27,965	10+
	373	Nivana St	LONG JETTY	The Entrance	Thompson Street	Pacific St	1.5m wide path	Other Council Projects	85	\$21,169	2	\$4,000	\$25,169	10+
	375	Toowoon Bay Road	LONG JETTY	The Entrance	Watkins St	Nivana St	1.5m wide path	Other Council Projects	307	\$76,690	2	\$4,000	\$80,690	10+
	386	Gallipoli Street	LONG JETTY	The Entrance	Archbold Road	Anzac Road	1.5m wide path	Other Council Projects	215	\$53.691	2	\$4,000	\$57.691	10+
	388	Anzac Road	LONG JETTY	The Entrance	The Entrance Road	Gallipoli Road	1.5m wide path	Other Council Projects	93	\$23,248	2	\$4,000	\$27,248	10+
	389	Anzac Road	LONG JETTY	The Entrance	Gordon Rd	Galipoi Street	1.5m wide path	Other Council Projects	64	\$16.002	2	\$4,000	\$20,002	10+
	390	Anzac Road	LONG JETTY	The Entrance	Gordon Rd	Western End Of Anzac Road	1.5m wide path	Other Council Projects	33	\$8,179	2	\$4,000	\$12,179	10+
	391	Albatross Road	BERKELEY VALE	-	Platypus Road	Cygnet Drive	1.5m wide path	Other Council Projects	101	\$25,174	2	\$4,000	\$29,174	10+
	392	Albatross Road	BERKELEY VALE		Lakedge Ave	Platypus Road	1.5m wide path	Other Council Projects	766	\$191,575	2	\$4,000	\$195,575	10+
	393	Bundilla Parade	BERKELEY VALE		Panorama Parade	Lakedge Ave	1.5m wide path	Other Council Projects	361	\$90,360	2	\$4,000	\$94,360	10+
	394	Jeannie Cr	BERKELEY VALE	-	Bundilla Parade	Kilkenny Parade	1.5m wide path	Other Council Projects	626	\$156,461	0	\$0	\$156,461	10+
-	395	Kerry Cres	BERKELEY VALE	-	Jubilee Parade	Jean Ave	1.5m wide path	Other Council Projects	383	\$95,747	2	\$4,000	\$99,747	10+
	396	Kilkenny Parade	BERKELEY VALE		Greenwood Ave	Wyong Road	1.5m wide path	Other Council Projects	37	\$9,341	2	\$4,000	\$13,341	10+
	397	Kilkenny Parade	BERKELEY VALE		Greenwood Ave	Jeannie Cres	1.5m wide path	Other Council Projects	314	\$78,469	2	\$4,000	\$82,469	10+
	398	Lakedge Ave	BERKELEY VALE		Gregory Street	Loxley Close	1.5m wide path	Other Council Projects	93	\$23,259	2	\$4,000	\$27,259	10+
	399	Lakedge Ave	BERKELEY VALE		Elaine Ave	Jean Ave	1.5m wide path	Other Council Projects	46	\$11,495	2	\$4,000	\$15,495	10+
	400	Lakedge Ave	BERKELEY VALE	-	Dublin Lane	Elanie Ave	1.5m wide path	Other Council Projects	101	\$25,197	2	\$4,000	\$29,197	10+
	401	Panorama Parade	BERKELEY VALE	-	Bundilla Parade	Lakedge Ave	1.5m wide path	Other Council Projects	124	\$31,076	2	\$4,000	\$35,076	10+
	402	Tumbi Creek Road	BERKELEY VALE	-	Bon Mace Close	Clare Mace Cres	1.5m wide path	Other Council Projects	133	\$33,243	2	\$4,000	\$37,243	10+
	403	Lake Street	BUDGEWOI		Weemala Street	Ocean Street	1.5m wide path	Other Council Projects	164	\$40,974	2	\$4,000	\$44,974	10+
· ·	404	Ocean Street	BUDGEWOI		Cudgegong St	Lake Street	1.5m wide path	Other Council Projects	111	\$27,874	2	\$4,000	\$31,874	10+
· ·	405	Ocean Street	BUDGEWOI	-	Cudgegong St	Ourringo Street	1.5m wide path	Other Council Projects	105	\$26,183	2	\$4,000	\$30,183	10+
	406	Ourringo Street Weemala Street	BUDGEWOI BUDGEWOI		Ocean Street	Weemala Street	1.5m wide path	Other Council Projects Other Council Projects	95	\$45,348 \$23,846	2	\$4,000 \$4,000	\$49,348 \$27,846	10+
	408	Weemala Street	BUDGEWOI	-	Cudgegong St Lake Street	Ourringo Street	1.5m wide path 1.5m wide path	Other Council Projects	230	\$23,040	2	\$4,000	\$61.575	10+
	409	Geoffrey Road	CHITTAWAY POINT		Wyong Road	Cudgegong St Church Road	1.5m wide path	Other Council Projects	166	\$41,520	2	\$4,000	\$45,520	10+
	410	Kauai Ave	CHITTAWAY BAY	-	Chittaway Road	Moui Ave	1.5m wide path	Other Council Projects	133	\$33,302	2	\$4,000	\$37,302	10+
	411	Off Road	HAMLYN TERRACE		Kintyre Road	Dundonald Road	1.5m wide path	Other Council Projects	31	\$7,649	2	\$4,000	\$11,649	10+
	412	Off Road	TUMBI UMBI		Eastern Side Of Bligh Close	To Park	1.5m wide path	Other Council Projects	37	\$9,294	2	\$4,000	\$13,294	10+
	413	Boorana Ci	KILLARNEY VALE		Wyong Road	Daniel Close	1.5m wide path	Other Council Projects	49	\$12,307	2	\$4,000	\$16,307	10+
	414	Brooke Ave	KILLARNEY VALE	-	Hume Blvd	Wyong Road	1.5m wide path	Other Council Projects	29	\$7,225	2	\$4,000	\$11,225	10+
	415	Brooke Ave	KILLARNEY VALE		Yangoora St	Hume Blvd	1.5m wide path	Other Council Projects	468	\$117,028	2	\$4,000	\$121,028	10+
-	416	Hume Blvd	KILLARNEY VALE	-	Brooke Ave	Shortland Ave	1.5m wide path	Other Council Projects	135	\$33,796	2	\$4,000	\$37,796	10+
	417	Hume Blvd	KILLARNEY VALE	-	Brooke Ave	Dampier Blvd	1.5m wide path	Other Council Projects	81	\$20,339	2	\$4,000	\$24,339	10+
-	418	Hume Blvd	KILLARNEY VALE	-	Dampier Blvd	Shortland Ave	1.5m wide path	Other Council Projects	83	\$20,775	2	\$4,000	\$24,775	10+
	419	Hume Blvd	KILLARNEY VALE		Cunningham Road	Shortland Ave	1.5m wide path	Other Council Projects	85	\$21,359	2	\$4,000	\$25,359	10+
	420	Hume Blvd	KILLARNEY VALE		Cunningham Road	Macarthur St	1.5m wide path	Other Council Projects	88	\$22,094	2	\$4,000	\$26,094	10+
	421	Hume Blvd	KILLARNEY VALE	-	Farrar Rd	Macarthur St	1.5m wide path	Other Council Projects	89	\$22,324	2	\$4,000	\$26,324	10+
	422	Macarthur St	KILLARNEY VALE		Roberston Road	Hume Blvd	1.5m wide path	Other Council Projects	563	\$140,671	2	\$4,000	\$144,671	10+
-	423	Mort Street	KILLARNEY VALE	-	George Evans Rd	Robertson Road	1.5m wide path	Other Council Projects	82	\$20,575	2	\$4,000	\$24,575	10+
	424	Ruskin Row	KILLARNEY VALE		Ruskin Row	Connects To 539 Towards Playford Road	1.5m wide path	Other Council Projects	37	\$9,214	2	\$4,000	\$13,214	10+
	425	Shaw Road	KILLARNEY VALE	-	Lucinda Ave	Frendale Street	1.5m wide path	Other Council Projects	47	\$11,819	2	\$4,000	\$15,819	10+
100 A	426	Shaw Road	KILLARNEY VALE		Femdale St	Lucinda Ave	1.5m wide path	Other Council Projects	29	\$7,284	2	\$4,000	\$11,284	10+
	427	Shaw Road	KILLARNEY VALE		Wyong Road	Ferndale St	1.5m wide path	Other Council Projects	144	\$36,032	2	\$4,000	\$40,032	10+
	428	Sturt Street	KILLARNEY VALE		Brooke Ave	Flinders Ave	1.5m wide path	Other Council Projects	320	\$80,071	2	\$4,000	\$84,071	10+
	429	Tasman Ave	KILLARNEY VALE		Yangoora Street	Southern End Of Tasman Ave	1.5m wide path	Other Council Projects	181	\$45,139	2	\$4,000	\$49,139	10+
	430	Thomas Mitchell Road	KILLARNEY VALE	-	Robert Bourke Street	Eastern Road	1.5m wide path	Other Council Projects	425	\$106,375	2	\$4,000	\$110,375	10+
	431	Yangoora Street	KILLARNEY VALE		Hume Bivd	Brooke Ave	1.5m wide path	Other Council Projects	105	\$26,280	2	\$4,000	\$30,280	10+
	432	Yangoora Street	KILLARNEY VALE	-	Hume Bivd	Bass Ave	1.5m wide path	Other Council Projects	86	\$21,453	2	\$4,000	\$25,453	10+
-	433	Yangoora Street	KILLARNEY VALE	-	Bass Ave	Finders Ave	1.5m wide path	Other Council Projects	86	\$21,520	2	\$4,000	\$25,520	10+

Warks Pitarity	D	Road Name	Suburb Name	PAMP Area	То	From	Description of Works	Phority	Length			Kerb Ramp Cost	Total Cost	Year
	434	Yangoora Street Brickendon Ave	KILLARNEY VALE MARDI	The Entrance	Tasman Ave Hawthorn Place	Flinders Ave Keefers Gin	1.5m wide path	Other Council Projects	81 68	\$20,260 \$17,083	2	\$4,000 \$4,000	\$24,260 \$21,083	10+
	435	Brickendon Ave	MARDI	The Entrance	Woodbury Park Drive	Hawthorn Place	1.5m wide path	Other Council Projects Other Council Projects	116	\$17,083	2	\$4,000	\$32,919	10+
	437	Deloraine Glen	MARDI	The Entrance	Woodbury Park Drive Wagners Place	Keefers Gin	1.5m wide path 1.5m wide path	Other Council Projects	66	\$28,919 \$16,503	2	\$4,000	\$32,919 \$20,503	10+
	438	Bronte Way	MARDI	The Entrance	Freshwater Road	Fairlight Cirt	1.5m wide path	Other Council Projects	59	\$14,683	2	\$4,000	\$18,683	10+
	439	Bronte Way	MARDI	The Entrance	Fairlight Cct	Fairight Cirt	1.5m wide path	Other Council Projects	69	\$17,212	2	\$4,000	\$21,212	10+
	440	Riveroak Drive	MARDI	The Entrance	Tea Tree Place	Newport Ter	1.5m wide path	Other Council Projects	60	\$15.031	2	\$4,000	\$19.031	10+
	441	Green Close	MARDI	The Entrance	Western End Of Green Close	Eastern End Of Green Close	1.5m wide path	Other Council Projects	112	\$27,896	2	\$4.000	\$31,896	10+
	442	Green Close	MARDI	The Entrance	Betty Anne Pl	Woodbury Park Drive	1.5m wide path	Other Council Projects	63	\$15,704	2	\$4,000	\$19,704	10+
	443	Green Cl	MARDI	The Entrance	Betty Anne PI	Green Close	1.5m wide path	Other Council Projects	43	\$10,664	2	\$4,000	\$14,664	10+
	444	Keefers Glen	MARDI	The Entrance	Deloraine Gin	Brickendon Ave	1.5m wide path	Other Council Projects	268	\$67,008	2	\$4,000	\$71,008	10+
	445	Fairlight Cirt	MARDI	The Entrance	Southern End Of Fairlight Cirt	Southern End Of Fairlight Cirt	1.5m wide path	Other Council Projects	64	\$16,020	2	\$4,000	\$20,020	10+
	446	Newport Tce	MARDI	The Entrance	Fairlight Cirt	Freshwater Road	1.5m wide path	Other Council Projects	82	\$20,443	2	\$4,000	\$24,443	10+
	447	Wagners PI	MARDI	The Entrance	Deloraine Gin	Woodbury Park Drive	1.5m wide path	Other Council Projects	47	\$11,696	2	\$4,000	\$15,696	10+
	448	Woodbury Park Drive	MARDI	The Entrance	Woolmers Cres	Brickendon Ave	1.5m wide path	Other Council Projects	64	\$16,034	2	\$4,000	\$20,034	10+
	449	Woolmers Cr	MARDI	The Entrance	Woodbury Park Drive	Longford Place	1.5m wide path	Other Council Projects	46	\$11,616	2	\$4,000	\$15,616	10+
	450	Dog Trap Rd	OURIMBAH		Leeder Road	Dog Trap Roundabount	1.5m wide path	Other Council Projects	142	\$35,560	2	\$4,000	\$39,560	10+
	451	Shelly Beach Rd	SHELLY BEACH	-	Bateau Bay Road	North Of Shelly Beach Road	1.5m wide path	Other Council Projects	279	\$69,672	2	\$4,000	\$73,672	10+
	452	Dunleigh Street	TOUKLEY		Tamar Ave	Moss Ave	1.5m wide path	Other Council Projects	40	\$9,991	2	\$4,000	\$13,991	10+
	453	Dunleigh Street	TOUKLEY	-	Tamar Ave	Main Road	1.5m wide path	Other Council Projects	95	\$23,681	2	\$4,000	\$27,681	10+
· ·	454	Fravent St	TOUKLEY	-	Hammond Road	Main Road	1.5m wide path	Other Council Projects	124	\$30,901	2	\$4,000	\$34,901	10+
	455	Hammond Road	TOUKLEY	-	Jones Ave	Fravent St	1.5m wide path	Other Council Projects	139	\$34,839	2	\$4,000	\$38,839	10+
· · ·	456	Hammond Road	TOUKLEY	-	Evans Road	Fravent St	1.5m wide path	Other Council Projects	99	\$24,774	2	\$4,000	\$28,774	10+
	457	Hammond Road Athol Street	TOUKLEY CANTON BEACH		Fravent St Crossingham Street	Evans Road Hargraves Street	1.5m wide path 1.5m wide path	Other Council Projects Other Council Projects	173 294	\$43,216 \$73,615	2	\$4,000 \$4,000	\$47,216 \$77,615	10+
	450	Jones Avenue	TOUKLEY		Hammond Road	Barnard Cres	1.5m wide path	Other Council Projects	146	\$73,615	2	\$4,000	\$40.604	10+
· ·	460	Jones Avenue	TOUKLEY		Nicholson Cr	Fravent St	1.5m wide path	Other Council Projects	98	\$36,604	2	\$4,000	\$40,604	10+
	461	Jones Avenue	TOUKLEY	-	Nicholson Crescent	Barnard Crescent	1.5m wide path	Other Council Projects	54	\$13,532	0	\$4,000	\$13,532	10+
	462	Jones Avenue	TOUKLEY	-	Bamard Crescent	Barnard Crescent	1.5m wide path	Other Council Projects	206	\$51,548	2	\$4.000	\$55,548	10+
	463	Jones Avenue	TOUKLEY	-	Hammond Road	Fravent Street	1.5m wide path	Other Council Projects	518	\$129,589	2	\$4,000	\$133,589	10+
	464	Moss Avenue	CANTON BEACH	-	Crossingham Street	Yaralia Street	1.5m wide path	Other Council Projects	257	\$64,257	2	\$4,000	\$68,257	10+
	465	Moss Avenue	TOUKLEY		Yaralia Street	Moss Avenue	1.5m wide path	Other Council Projects	370	\$92,416	2	\$4.000	\$96.416	10+
	466	Moss Avenue	TOUKLEY	-	Moss Avenue	Moss Avenue	1.5m wide path	Other Council Projects	49	\$12,275	2	\$4,000	\$16,275	10+
-	468	Mildon Rd	TUGGERAH	Wyong	Pacific Highway	Gavenlock Road	1.5m wide path	Other Council Projects	353	\$88,256	2	\$4,000	\$92,256	10+
	469	Mildon Road	TUGGERAH	Wyong	Gavenlock Road	Tindal Road	1.5m wide path	Other Council Projects	241	\$60,170	2	\$4,000	\$64,170	10+
	470	Mildon Road	TUGGERAH	Wyong	Tindal Road	Pacific Highway	1.5m wide path	Other Council Projects	81	\$20,127	2	\$4,000	\$24,127	10+
	474	Anzac Avenue	WYONG	Wyong	Anzac Avenue	Hope Street	1.5m wide path	Other Council Projects	44	\$11,086	2	\$4,000	\$15,086	10+
	475	Anzac Avenue	WYONG	Wyong	Hope Street	Anzac Avenue	1.5m wide path	Other Council Projects	9	\$2,186	2	\$4,000	\$6,186	10+
	477	Cutler Drive	WYONG	Wyong	Harvey Street	Cutler Drive	1.5m wide path	Other Council Projects	96	\$23,921	2	\$4,000	\$27,921	10+
-	478	Cutler Drive	WYONG	Wyong	Cutier Drive	Cutler Park	1.5m wide path	Other Council Projects	166	\$41,546	2	\$4,000	\$45,546	10+
	481	Howarth Street	WYONG	Wyong	Warner Avenue	Howarth Street	1.5m wide path	Other Council Projects	276	\$68,907	2	\$4,000	\$72,907	10+
	482	Howarth Street	WYONG	Wyong	Howarth Street	Panonia Road	1.5m wide path	Other Council Projects	70	\$17,620	2	\$4,000	\$21,620	10+
· ·	483	Ingram Street	WYONG	Wyong	Owen Avenue	Ingram Street	1.5m wide path	Other Council Projects	32	\$8,084	2	\$4,000	\$12,084	10+
	484	Ingram Street	WYONG	Wyong	Ingram Street	Ingram Street	1.5m wide path	Other Council Projects	49	\$12,138	2	\$4,000	\$16,138	10+
· ·	485	Jennings Road	WYONG WYONG	Wyong	Jennings Road Access	Hope Street Owen Ave	1.5m wide path	Other Council Projects	200	\$50,060 \$18,246	2	\$4,000 \$4.000	\$54,060 \$22,246	10+
	486	North Road	WYONG	Wyong	Harvey Street Porter Street	Owen Ave Timberline Close	1.5m wide path 1.5m wide path	Other Council Projects Other Council Projects	28	\$18,246		\$4,000	\$22,246	10+
	488	North Road	WYONG	Wyong	Timbedine Close	William Street		Other Council Projects	64	\$15,953	2	\$4,000	\$19,953	10+
-	488	North Road	WYONG	Wyong Wyong	William Street	Chapman Avenue	1.5m wide path 1.5m wide path	Other Council Projects Other Council Projects	177	\$15,953	2	\$4,000	\$48,290	10+
	490	North Road	WYONG	Wyong	Chapman Avenue	Margaret Street	1.5m wide path	Other Council Projects	53	\$13,179	2	\$4,000	\$17,179	10+
	492	Pollock Avenue	TACOMA		Warner Avenue	Polick Avenue	1.5m wide path	Other Council Projects	1959	\$489.648	2	\$4,000	\$493,648	7-10
-	497	Woodward Avenue	WYONG	Wyong	Woodward Avenue	Cohen Street	1.5m wide path	Other Council Projects	49	\$12,293	2	\$4,000	\$16,293	10+
	498	Woodward Ave	WYONG	Wyong	Cohen Street	Cutler Drive	1.5m wide path	Other Council Projects	213	\$53,321	2	\$4,000	\$57,321	10+
	499	Gorokan Drive	LAKE HAVEN	-	Oxford Drive	Clydebank Street	1.5m wide path	Other Council Projects	83	\$20,640	2	\$4,000	\$24,640	10+
	500	Gorokan Drive	LAKE HAVEN	-	Clydebank Street	Lake Haven Drive	1.5m wide path	Other Council Projects	221	\$55,175	2	\$4,000	\$59,175	10+
	501	Gavin Way	LAKE HAVEN	-	Gavin Way	Crowe Street	1.5m wide path	Other Council Projects	50	\$12,505	0	\$0	\$12,505	10+
100 A	502	Dudley Street	GOROKAN		Wallarah Road	Ocean View Road	1.5m wide path	Other Council Projects	360	\$90,032	2	\$4,000	\$94,032	10+
	503	Lyle Street	LAKE HAVEN		Lake Haven Drive	Crowe Street	1.5m wide path	Other Council Projects	107	\$26,711	2	\$4,000	\$30,711	10+
	504		GOROKAN		Georgina Avenue	Wallarah Road	1.5m wide path	Other Council Projects	50	\$12,540	0	\$0	\$12,540	10+
	505	Seabrook Avenue	BATEAU BAY	-	Banks Close	Eastern Road	1.5m wide path	Other Council Projects	77	\$19,275	2	\$4,000	\$23,275	10+
-	506	Fairport Avenue	THE ENTRANCE	The Entrance	Dening Street	Fairport Avenue	1.5m wide path	Other Council Projects	59	\$14,852	2	\$4,000	\$18,852	10+
100 A	507	Fairport Avenue	THE ENTRANCE	The Entrance	Fairport Avenue	Ocean Parade	1.5m wide path	Other Council Projects	35	\$8,762	2	\$4,000	\$12,762	10+
	508	Fairport Avenue	THE ENTRANCE	The Entrance	Ocean Parade	Marine Parade	1.5m wide path	Other Council Projects	93	\$23,208	2	\$4,000	\$27,208	10+
	509	Kula Close	BUFF POINT	-	Girraween Street	Buff Point Park	1.5m wide path	Other Council Projects	184	\$46,122	2	\$4,000	\$50,122	10+
	510	Girraween Street	BUFF POINT	-	Scenic Drive	Millington Way	1.5m wide path	Other Council Projects	69	\$17,357	2	\$4,000	\$21,357	10+
-	511	Girraween Street	BUFF POINT	-	Millington Way	Kula Close	1.5m wide path	Other Council Projects	294	\$73,550	2	\$4,000	\$77,550	10+
	512	Girraween Street	BUFF POINT		Kula Close	Buff Point Park	1.5m wide path	Other Council Projects	70	\$17,570	2	\$4,000	\$21,570	10+
· ·	513	Buff Point Avenue	BUFF POINT	-	Girraween Street	Mundara Close	1.5m wide path	Other Council Projects	191	\$47,837	2	\$4,000	\$51,837	10+
	514	Narambi Road	BUFF POINT	-	Bruce Road	Cox Close	1.5m wide path	Other Council Projects	123	\$30,786	2	\$4,000	\$34,786	10+

No. No. <th>Works Phonity</th> <th>D</th> <th>Road Name</th> <th>Suburb Name</th> <th>PAMP Area</th> <th>То</th> <th>From</th> <th>Description of Works</th> <th>Phonty</th> <th>Length</th> <th>Total Length Cost</th> <th>No. of Kerb Ramp</th> <th>Kerb Ramp Cost</th> <th>Total Cost</th> <th>Year</th>	Works Phonity	D	Road Name	Suburb Name	PAMP Area	То	From	Description of Works	Phonty	Length	Total Length Cost	No. of Kerb Ramp	Kerb Ramp Cost	Total Cost	Year
Image Image <th< th=""><th></th><th></th><th>Narambi Road</th><th>BUFF POINT</th><th></th><th>Cox Close</th><th>Kroft Road</th><th>1.5m wide path</th><th>Other Council Projects</th><th>182</th><th>\$45,564</th><th>2</th><th>\$4,000</th><th>\$49,564</th><th>10+</th></th<>			Narambi Road	BUFF POINT		Cox Close	Kroft Road	1.5m wide path	Other Council Projects	182	\$45,564	2	\$4,000	\$49,564	10+
10 Nerror international Finder Parta Line Space (200) Dist Dist <thdist< th=""> <thdist< th=""> Dist</thdist<></thdist<>	100 A		Narambi Road	BUFF POINT		Narambi Road	Lome Street	1.5m wide path	Other Council Projects	94	\$23,564	2	\$4,000	\$27,564	10+
No. No. <th></th> <th></th> <th>Narambi Road</th> <th>BUFF POINT</th> <th></th> <th>Lorne Street</th> <th>Buff Point Avenue</th> <th>1.5m wide path</th> <th>Other Council Projects</th> <th>212</th> <th>\$52,878</th> <th>2</th> <th>\$4,000</th> <th>\$56,878</th> <th>10+</th>			Narambi Road	BUFF POINT		Lorne Street	Buff Point Avenue	1.5m wide path	Other Council Projects	212	\$52,878	2	\$4,000	\$56,878	10+
Image Bare Board Model Day Model Day A Image Day A	-	518	Narrunga Ave	BUFF POINT		Narambi Avenue	Woodland Parkway	1.5m wide path	Other Council Projects	524	\$130,996	2	\$4,000	\$134,996	10+
Image Openant State Description Descripti					The Entrance							2			10+
D Operation Anter BADD J Process best best of the second of the s								1.5m wide path				2			10+
D Unit Answer Observation Description Observation Observation Description Observation Description Descripion <thdescription< th=""> <thdescri< th=""><th></th><th></th><th></th><th>Det i Det i Det</th><th></th><th></th><th></th><th></th><th></th><th></th><th></th><th>2</th><th>84,888</th><th></th><th>10+</th></thdescri<></thdescription<>				Det i Det i Det								2	84,888		10+
Image: Constraint of the state of					-										10+
Image of the start of	-				-							2			10+
Bit Torus Construction Long torus Description Use and torus Description Use and torus Description Use and torus Description Description <thdescripion< th=""> <thdescription< th=""> <thd< th=""><th></th><th></th><th></th><th></th><th>-</th><th></th><th></th><th></th><th></th><th></th><th></th><th>2</th><th></th><th></th><th>10+</th></thd<></thdescription<></thdescripion<>					-							2			10+
Image: Constraint of the state of					-										10+
Image: Bit Point Po			The Corso									2			
Image is a serie in a part out of the second region in a second re												2			
1. 15 Theory Barton Autor 15 <th></th> <th></th> <th></th> <th></th> <th>-</th> <th></th> <th></th> <th></th> <th></th> <th></th> <th></th> <th>2</th> <th></th> <th></th> <th></th>					-							2			
10. 150: UM 1. Carpo Anna Bearges Anna BTEDU (MV 1. Carpo Anna Bearges Anna BTEDU (MV 2. 1.000 10000 <th>· ·</th> <th></th> <th></th> <th></th> <th>-</th> <th></th> <th></th> <th></th> <th></th> <th></th> <th></th> <th>2</th> <th></th> <th></th> <th></th>	· ·				-							2			
Diff Diff <thdif< th=""> Diff Diff D</thdif<>															
Bit Betterger Anten MTRU LAY . Machine Instruction Table Instruction The Count Price 1/2					-										
BR Fac Fac Fac Fac Fac Fac How Part (Fac) Constrained Constrained Fac How Part (Fac) How Pa												-		44-1-1-1	
Her Payor Rugar Figure Rugar Is may any Account register 100 Bit 220 2 4,000 43,220 10 - Mile Stancing and Mile												2			
Hot Banagan Asam Mittigs Dav I. Materia Bad Banagan Data Tite drag and Data Diff Data <thdiff data<="" th=""> <thdiff data<="" th=""> <thdiff data<="" t<="" th=""><th>· · ·</th><th></th><th></th><th></th><th>-</th><th></th><th></th><th></th><th></th><th></th><th></th><th>2</th><th></th><th></th><th></th></thdiff></thdiff></thdiff>	· · ·				-							2			
Ho Verse hand Maxazirski AMA . Use hand State of the					~										
Hol Wareny Rod Manual Elition PARK Instruction Park Hone staget Ore Count Propert 21 97.607 2 14.00 99.102 15 - Mat Wareny Rod Material Strate Terminal Strate Terminal Strate 1500 strate <th></th> <th></th> <th></th> <th></th> <th>-</th> <th></th>					-										
Hd Wareney Road Managerino Para Yaren Road Kenicord Stear 15. mate para 11. Strate para 1												2			
Hot Wyrene Arena OMABRAUTY De Law Harra Arena Linn wing alth Other Court Progin 31 91.14 2 94.00 91.714 95. - Md Ordera Dira LAS MUNTY - Monto State Dirac Arena Linn wing Alth Dirac Arena												2			
Her Wysersa Aerea Obtain Road Descara Program 15. 19.207 2 14.00 19.307 2 14.00 19.307 12. 19.307 13.337 13.337 13.337 13.337 13.337 13.337 13.337												2			
HO Constant Dira LAX HWDH - Non- Elst Class Duran Raid 15 mit dy all (min line) 010 Constant Dira 14.00 122.00 2 14.00 122.00 2 14.00 122.00 <th></th> <th></th> <th></th> <th></th> <th>-</th> <th></th>					-										
Het Gurdan Dive LAX HW10H . Elite Cost Rathow 13 multipath One Council registh 170 H4.44 2 H5.00 H9.64 16 - 40 Gorsan Dive LAX HW11 - Data Data <th></th>															
HB Gentam Drive LAXE MAYIN - Else Case Non Place 15 mains park Dire Consol Progets 92 12.286 92 14.000 120.818 15 - 00 Goalan Drag LAXE MAYIN - Dotam Riage Dotar Drag 15 main park 00 mer Consol Progets 11 11.15												-			10+
M8 Gen Way LAR MURP I. Ban Way Gam Way Stan Way The Stan Way<												2			10+
. Met Garakan Drime LARE MAYN . Durban Read Octor Drive 15.m side pain Ore Cound Prints 12 12.00 2 14.000 12.00		550	Gavin Way		-	Gavin Way	Gavin Way			71	\$17,814	2	\$4,000	\$21,814	10+
No Owners Ra UKE MUNROMMA · Antis Amenae Lacata Amenae 15m wing path Other Courd Projett N1 M2 94.000 921.000 </th <th></th> <th></th> <th>Gorokan Drive</th> <th></th> <th></th> <th>Durham Road</th> <th>Oxford Drive</th> <th></th> <th></th> <th>92</th> <th></th> <th>2</th> <th></th> <th></th> <th>10+</th>			Gorokan Drive			Durham Road	Oxford Drive			92		2			10+
No. Lorate Ae Lorate Ae <thlorate ae<="" th=""> <thlorate< th=""><th></th><th>552</th><th></th><th></th><th></th><th></th><th></th><th></th><th></th><th></th><th></th><th>2</th><th></th><th></th><th>10+</th></thlorate<></thlorate>		552										2			10+
Me Bat Annue Disagt Annue Three parts Other Couct Progets 108 \$27,113 2 14.00 531,113 10 MA Dere Risst BUTF POINT - Mod Otte Names Risst Discopt Annue Route Progets 158 discopt Annue Route Progets 173 431.87 2 34.000 357.01 437.75 167 - MA Certificate Annue BATAU INFY - Land Coste 2 340.07 343.87 2 340.00 357.00			Lorraine Ave		-							2		\$22,298	10+
M8 Creitisum Annue BATEAU BAY - Land Code Br Jough Bank Drive 1.5m wide pain Other Counce Projects 17 94.1/57 2 94.000 947/67 19- - M8 Creitisum Annue BATEAU BAY - Mode y Annue 1.5m wide pain Other Counce Projects 10 94.1/57 2 14.000 355.000 465.000 100 <		556	Bias Avenue	BATEAU BAY		Bias Avenue	Pheasant Avenue		Other Council Projects	108	\$27,113	2	\$4,000	\$31,113	10+
M9 Creithware Annue BATEAU BAY Str Joseph Bans Dhree More y Annue 15m wing path Other Councit Projects 197 191.197 2 14,000 396.600 - 64 Creithware Annue BATEAU BAY - Lacaster Parade Dumming Annue 15m wing path Other Councit Projects 156 44.000 552.300 167 - 643 Creithware Annue BATEAU BAY - Dumming Annue Orresharen Annue 15m wing path 0ther Councit Projects 55 313.066 2 44.000 387.200 387.200 187.200 387.200<	-	557	Bruce Road	BUFF POINT	-	Mootay Close	Narambi Road	1.5m wide path	Other Council Projects	142	\$35,406	2	\$4,000	\$39,406	10+
Het Crembusen Annue DATEAU BAY Motry Annue Luncater Prade 15m wide pin Other Cource Prepts 350 199,580 2 94,000 986,580 100 - 642 Crembusen Annue BATEAU BAY - Dunning Annue Crembusen Annue 15m wide pah Other Courcel Prepts 55 913,084 2 94,000 982,580 10 - 643 Crembusen Annue BATEAU BAY - Dunning Annue Crembusen Annue 15m wide pah Other Courcel Prepts 55 913,084 2 94,000 982,370 10 - 646 The Cul MANRERINO DARK - Warning Mission Prepts 15m wide pah Other Courcel Prepts 115 932,980 2 94,000 982,930 10 - 646 Relson Annue GORDOXAN - Warning Mission 15m wide pah Other Courcel Prepts 97 913,969 2 94,000 982,949 10 - 647 Relson Annue GORDOXAN		558	Cresthaven Avenue	BATEAU BAY		Lamb Close	Sir Joseph Banks Drive	1.5m wide path	Other Council Projects	175	\$43,675	2	\$4,000	\$47,675	10+
H4 Chefthoren Annue BATAULBAY - Lacader Parte Durning Annue 15m using part Other Council Prigets 196 944,803 2 94,000 952,309 10- 65 Chefthoren Annue BATAULBAY - Durning Annue The Cut 15m using part 55 913.66 2 94,000 972,821 10- 64 ManuelERING PARK - Mentavorth Street The Cut 15m using part 168 920,922 94,000 923,000 924,422 10- 64 Warrigst Street The Entravol Bornet Data Data 15m using part Other Council Prigets 24 94,000 924,920 94,000 924,920 94,000 924,920 94,000 924,920 94,000 924,920 94,000 <		559	Cresthaven Avenue	BATEAU BAY		Sir Joseph Banks Drive	Morley Avenue	1.5m wide path	Other Council Projects	167	\$41,697	2	\$4,000	\$45,697	10+
How Crestharen Arenue BATEAU BAY During Januar During Januar Crestharen Arenue 1.5m wide path Other Counct Projects 55 913,866 2 94,000 917,666 92 94,000 917,666 92 94,000 917,666 96 94,000 931,866 2 94,000 981,327 10 - 956 Manual Enviso DARK Manual Enviso DARK Enviso Dark Bondial Road 1.5m wide path Other Counct Projects 116 952,849 2 14,000 952,849 2 14,000 952,849 2 14,000 952,849 10 962,849 10 962,849 10 962,849 10 962,849 10 962,849 10 962,849 10 962,849 10 962,849 10 962,849 10 962,849 10 962,849 10 10,840,849 10 10,840,849 10 10,840,849 10 10,840,849 10 10,840,849 10 10,840,849 10 10,840,849 10 10,840,849	100 A	560	Cresthaven Avenue	BATEAU BAY		Morley Avenue	Lancaster Parade	1.5m wide path	Other Council Projects	250	\$62,540	2	\$4,000	\$66,540	10+
950 Kenivers Byset MANEERING PARK · Wave plant The Out 15m wide path Other Councel Projects 161 962,025 2 94,000 394,427 0.00 - 954 ManuteERING PARK The Entrance Show Bendland 15m wide path Other Councel Projects 154 954,000 355,000 356,000 456,000 356,000 456,000 356,000 456,000 357,000 357,000 357,000 357,000 357,000 357,000 357,000 357,000 357,000 357,000 357,000 357,000 357,000 357,000 357,000 357,000 357,000 357,000 357,000 357,000												2			10+
Het The Cut MANNERNIG PARK - Kenneth Peeral Street 15 mwide park Other Council Prigets 116 129,058 2 54,000 333,058 10- - 565 Warryal Street The Entrance The Entrance Stree Perk Boendia Rado 15m wide park Other Council Prigets 655 541,600 2 54,000 542,699 10- - 567 Robson Avenue OOROKAN - Usand Rado Wyuna Close 15m wide park Other Council Prigets 132 323,273 2 54,000 333,687 10- - 569 Paraween Rado GWANLAN - Trelwanlin Park Kraannyz Dire 15m wide park Other Council Prigets 132 323,251 10- 137,316 0- 570 Gordan Drive LAZE HAVEN - Ortholper Cresent Gordan Drive 15m wide park Other Council Prigets 133 133,156 2 54,000 317,346 10- - 571 Gordan Drive LAZE HAVEN					-							-			10+
• 666 Waringi Steet THE ENTRANCE The Entrance Doore Park Boondia Read 15m wide path Other Courcl Projects 214 558.499 2 14.000 542.499 10 - 666 Robon Avenue GOROKAH - Uland Road Wyna Close 15m wide path Other Courcl Projects 67 518.499 2 14.000 120.328,97 2 14.000 120.328,97 2 14.000 120.328,97 2 14.000 120.328,97 10 100.000 120.328,97 2 14.000 120.328,97 10 100.000 120.328,97 2 14.000 120.328,97 10 100.000 120.328,97 2 14.000 120.328,97 10 100.000 120.328,97 2 14.000 120.328,97 10 100.000 120.328,97 120.328,97 120.328,97 10 100.000 100.000 100.000 100.000 100.000 100.000 100.000 100.000 100.000 100.000 100.000 100.0000 100.000					-										10+
He Roben Avenue GOROKAN - Charrela Close Uland Road 15m wide path Other Council Prigets 165 911.289 2 94.000 159.299 100 - 640 Robon Avenue GOROKAN - Wuna Close Growan Drive 1.5m wide path Other Council Prigets 120 93.2947 2 94.000 539.847 100 - 640 Robon Avenue GOROKAN - Trainwaille Park Kananga Drive 1.5m wide path Other Council Prigets 132 93.247 2 94.000 539.847 100 - 670 Gorokan Drive LAKE HAVEN - Cristopher Cresortt Lake Have Drive 15m wide path Other Council Prigets 131 135.268 2 94.000 539.367 101 155 131 135.376 2 94.000 539.387 101 - 573 Gorokan Drive LAKE HAVEN - Rene Close Gorokan Drive 15m wide path Other Council Prigets 26 97.49					-							-			10+
					The Entrance							2			
· 961 Robio Ave OCRORAN · Wyuna Close Gorokan Drive 1.5m wide path Other Councl Projects 192 932.947 2 94,000 936.947 100 - 670 Gorokan Drive LAXE HAVENI - Cristopher Creacent Lake Haven Drive 1.5m wide path Other Councl Projects 53 \$15,376 2 \$4,000 \$37,316 10 - 610 Gorokan Drive LAXE HAVENI - Cristopher Creacent Gorokan Drive 1.5m wide path Other Councl Projects 141 833,285 2 \$4,000 \$39,285 10 - 612 Gorokan Drive LAXE HAVENI - Gorokan Drive The wide path Other Councl Projects 141 833,285 2 \$4,000 \$39,285 10 - 613 Gorokan Drive LAXE HAVENI - Gorokan Drive There Close 15m wide path Other Councl Projects 30 \$7,424 2 \$4,000 \$11,424 10 - \$67 Gorokan D					-							2			
- 669 Paraseena Raad OW ANDALAN - Turkwalli Park Kanarga Drive 1.5m wide park Other Council Prigets 109 \$27,251 2 \$4,000 \$11,351 60 - 670 Gordaan Drive LAXE HAVEN - Cristopher Crescent Gordaan Drive 1.5m wide park Other Council Prigets 141 \$35,285 2 \$4,000 \$37,281 0 \$37,281 2 \$4,000 \$37,281 0 \$37,281 2 \$4,000 \$37,281 0 \$37,281 2 \$4,000 \$37,281 2 \$4,000 \$37,281 2 \$4,000 \$37,281 2 \$4,000 \$37,281 2 \$4,000 \$37,281 2 \$4,000 \$37,281 2 \$4,000 \$37,281 2 \$4,000 \$37,281 2 \$4,000 \$37,281 2 \$4,000 \$37,281 2 \$4,000 \$37,281 2 \$4,000 \$37,281 2 \$4,000 \$31,281 1 \$37,281 \$37,281 \$38,285					-										
570 Gordan Drive LAXE HAVEN - Cristopher Crescent Lake Haven Drive 1.5m wide pah Other Council Projects 513.3% 2 94,000 917,385 10- - 572 Gordan Drive LAXE HAVEN - Gordan Drive 15m wide pah Other Council Projects 192 94,043 2 94,000 952,043 10- - 571 Gordan Drive LAXE HAVEN - Gordan Drive 15m wide pah Other Council Projects 120 94,003 2 94,000 957,043 10- - 574 Gordan Drive LAXE HAVEN - Durham Road Natura Price 15m wide pah Other Council Projects 286 \$71,409 2 \$4,000 \$15,401 10- - 574 Gordan Drive LAXE HAVEN - Gordan Drive 15m wide pah Other Council Projects 48 \$12,411 2 \$4,000 \$15,301 10- - 577 Lake Haven Drive Gordan Drive Lake Haven Drive 15m	· · ·			001101011											
• 971 Gorskan Drive LAXE HW/EH - Cristopher Crescent Gorskan Drive 15m wide path Other Counct Projects 141 935.285 2 34,000 392.285 10- - 572 Gorskan Drive LAXE HW/EH - Renee Ciose Gorskan Drive 15m wide path Other Counct Projects 192 94.80.03 2 34.000 \$17.449 2 34.000 \$17.449 0 \$74.40 2 34.000 \$17.449 0 \$74.40 2 34.000 \$17.449 2 34.000 \$17.449 0 \$17.449 2 34.000 \$17.449 2 34.000 \$15.801 10. - 575 Gorskan Drive Koty C 15m wide path Other Council Projects 49 \$12.341 2 34.000 \$15.801 10. - 576 Gorskan Drive Lake Hwin Drive 15m wide path Other Council Projects 69 \$15.801 10. \$15.801 10. \$15.801 10. \$15.801					-										
· 972 Gorokan Drive LAXE HAVEN · Gorokan Drive Renee Cioe 1.5m wide path Other Council Projects 192 94.8.03 2 94.000 952.1424 10- • 574 Gorokan Drive LAXE HAVEN - Durham Road Nature 15m wide path Other Council Projects 286 \$71.469 2 \$4,000 \$15,469 10- • 574 Gorokan Drive LAXE HAVEN - Oprotan Drive Kdy CI 1.5m wide path Other Council Projects 286 \$71,469 2 \$4,000 \$15,801 10- - 576 Gorokan Drive LAXE HAVENI - Gorokan Drive Terre Close 1.5m wide path Other Council Projects 48 \$12,341 2 \$4,000 \$15,301 10- - 577 Lake Haven Drive Gorokan Drive Terre Close Lake Maven Drive 1.5m wide path Other Council Projects 37 \$9,333 2 \$4,000 \$15,378 10- - 578	· · ·				-							2			
• 570 Rense C LAXE HAVEN - Rense Close Gorokan Drive 1.5m wide pain Other Council Projects 30 97.44 2 34.000 \$11.448 10- 574 Gorokan Drive LAXE HAVEN - Durham Road Nahan Place 15m wide pain Other Council Projects 328 571.469 2 34.000 \$15.81 10- 576 Gorokan Drive LAXE HAVEN - Gorokan Drive Koby Cl 15m wide pain Other Council Projects 49 \$12.341 2 \$4.000 \$15.81 10- 576 Gorokan Drive LAXE HAVEN - Gorokan Drive Iffer Council Projects 37 \$32.33 2 \$4.000 \$15.733 10- - 578 Corol Close LAXE HAVEN - Gorokan Drive Lake Haven Drive 15m wide pain 0ther Council Projects 37 \$32.33 2 \$4.000 \$35.733 10- - 578 Corol Close LAXE HAVEN - Corol Close 15m wide pain </th <th>· · ·</th> <th></th> <th></th> <th></th> <th></th> <th>and the second second</th> <th></th> <th></th> <th></th> <th></th> <th></th> <th>2</th> <th></th> <th></th> <th></th>	· · ·					and the second						2			
S74 Gorokan Drive LAXE HAVIPI - Durham Road Natham Place 15m wide path Other Council Projects 288 977.489 2 \$4,000 975.491 10 - 576 Gorokan Drive LAXE HAVIPI - Gorokan Drive Koby C 1.5m wide path Other Council Projects 98 \$12,341 2 \$4,000 \$16,301 10 - 576 Gorokan Drive Text Close LAXE HAVIPI - Gorokan Drive Text Close 1.5m wide path Other Council Projects 98 \$12,341 2 \$4,000 \$18,301 10 - 577 Lake Haven Drive GOROKAN - Morcome Close Lake Haven Drive 1.5m wide path Other Council Projects 37 \$9,333 2 \$4,000 \$15,373 10 - 579 Valee Road MANUERING PARK - Greenway Avenue Valee Road 1.5m wide path Other Council Projects 25 \$8,000 \$21,020 \$15,030 \$10 \$10 \$10 <												2			
- 876 Gorstan Drive LAXE HAVEN - Gorstan Drive Kdy Cl 1.5m wide pah Other Counct Projects 49 912.341 2 3.600 916.941 10- - 576 Catacity Arc Resend LAXE HAVEN - Gorstan Drive Tred Close 1.5m wide pah Other Council Projects 68 919.901 1 32000 916.941 10- - 577 Lake Haven Drive GORSKAN - Morroome Close Lake Haven Drive 1.5m wide pah Other Council Projects 97 93.33 2 94.000 \$15.3731 10- - 578 Card Close LAKE HAVEN - Gerein Ruise Path 1.5m wide pah Other Council Projects 35 55.70 2 94.000 \$12,270 10- - 540 Valee Road MAINERING PARK - Valee Road 1.5m wide pah Other Council Projects 35 56,570 2 94.000 \$12,270 10- - 540 Valee Road MAINE					-							2			
• S74 Chistopher Cressent LAXE HAVEN - Gordsam Drive Trest Close 15m wide path Other Council Projects 68 918.901 1 92.000 918.901 10- - 577 Lake Haven Drive GORDKAN - Morcome Close Lake Haven Drive 15m wide path Other Council Projects 37 93.333 2 94.000 \$153.931 10- - 579 Carol Close LAXE MUNANGRAH - Carol Close Elizabeth Bay Drive 1.5m wide path Other Council Projects 37 \$9.333 2 \$4.000 \$153.73 10- - 579 Valee Road MANIETERING PARK - Other Avenue 1.5m wide path Other Council Projects 35 \$8,70 2 \$4,000 \$12,720 10- - 580 Valee Road MANIETERING PARK - Uster Social Tom wide path Other Council Projects 35 \$8,70 2 \$4,000 \$22,170 10- - 581 Crestitivam												2			
• ST7 Lake Haven Drive GORDKAN - Morcone Close Lake Haven Drive 1.5 m wde pah Other Councl Projects 37 99,333 2 34,000 913,338 10- - ST8 Card Close LAKE HUNMORAH - Card Close Elizabeth Big Drive 1.5 m wde pah Other Councl Projects 327 39,333 2 34,000 913,338 10- - ST8 Vales Road MANNERRIG DARK - Greenway, Avenue Vales Road 1.5 m wde pah Other Council Projects 35 58,570 2 34,000 \$10,270 10- - S48 Cresthaven Avenue BATEAU BAY - Beford Avenue Zara Pace 1.5 m wde pah Other Council Projects 25 56,296 2 34,000 358,147 10- - S48 Cresthaven Avenue BATEAU BAY - Beford Avenue 2.028 Pace 1.5 m wde pah Other Council Projects 29 34,000 358,167 10- - S48 Cres												1			10+
S78 Card Cose LAKE MUMDRAH Card Cose Elizabeth Bay Drive 1.5m wide path Other Council Projects 127 \$33,794 2 \$4,000 \$35,794 10 - 579 Valee Road MANNERING PARK - Greemay Avenue Valee Road 1.5m wide path Other Council Projects 55 \$5,8,70 2 \$4,000 \$12,70 100 - 589 Valee Road MANNERING PARK - Valee Road Barclay Avenue 1.5m wide path Other Council Projects 55 \$6,700 2 \$4,000 \$12,700 100 - 584 Cresthaven Avenue BATEAU BAY - Befford Avenue Zora Place 1.5m wide path Other Council Projects 51 \$2,21,47 2 \$4,000 \$25,477 10 - 584 Cresthaven Avenue BATEAU BAY - Carcin Avenue Presk Street 1.5m wide path Other Council Projects 51 \$20,287 2 \$4,000 \$25,428 10 - 584												2			10+
• 979 Vales Road MANUERING PARK - Orenemay Avenue Vales Road 1.5m wide path Other Council Projects 35 58,870 2 54,000 \$12,270 10- - 548 Vales Road MANUERING PARK - Vales Road Batrisy Ammute 1.5m wide path Other Council Projects 55 58,270 2 54,000 \$12,270 10- - 541 Cresthaven Avenue BATEAU BAY - Beford Avenue Zora Pise 1.5m wide path Other Council Projects 61 \$20,287 2 \$4,000 \$28,427 10- - 543 Cresthaven Avenue BATEAU BAY - Council Arright 7 2 \$4,000 \$28,427 10- - 543 Dudiey Street GOROKAN - Coendigle Road Markowe Road 1.5m wide path Other Council Projects 81 \$22,668 2 34,000 \$28,127 10- - 544 Dudiey Street GOROKAN - Gobolarabin		578	Carol Close	LAKE MUNMORAH		Carol Close				127	\$31,794	2	\$4,000	\$35,794	10+
- 580 Vales Road Mather Envisor 1.5m wide path Other Concurt Projects 2.5 96,296 2 34,000 \$10,296 10- - 581 Cresthaven Avenue BATEAU BAY - Beltord Ave Zora Piace 1.5m wide path Other Concurt Projects 89 92,2147 2 54,000 524,457 10- - 582 Cresthaven Avenue BATEAU BAY - Cuzon Avenue Pask Street 1.5m wide path Other Concurt Projects 81 52,2147 2 54,000 524,457 10- - 583 BATEAU BAY - Clob of path Marrow Road 1.5m wide path Other Concurt Projects 91 52,4587 2 54,000 528,4587 10- - 584 Dudley Street GOROKAN - GOROKAN Metoas Avenue 1.5m wide path Other Counct Projects 91 524,357 2 54,000 528,458 10- - 584 Dudley Street GOROKAN - Metoas			Vales Road	MANNERING PARK		Greenway Avenue					\$8.870	2	\$4.000		10+
- S81 Cresthaven Avenue BATEAU BAY - Befrod Avenue Zora Place 1.5m wide path Other Council Projects 89 922,147 2 3.4000 \$28,147 10- - 542 Cresthaven Avenue BATEAU BAY - Curron Avenue Pask Street 1.5m wide path Other Council Projects 81 920,287 2 34,000 \$28,147 10- - 543 Dudley Street GONOKAN - Coleridge Road Mariove Rvenue 1.5m wide path Other Council Projects 91 322,868 2 34,000 \$28,668 10- - 544 Dudley Street GONOKAN - Goobardan Avenue Mariove Avenue 1.5m wide path Other Council Projects 91 322,468 2 34,000 328,767 10- - 546 Dudley Street GONOKAN - Merice Avenue Coraideen Ave 1.5m wide path Other Council Projects 93 323,128 2 34,000 323,726 10- <t< th=""><th></th><th></th><th>Vales Road</th><th>MANNERING PARK</th><th></th><th></th><th></th><th></th><th></th><th></th><th></th><th>2</th><th></th><th></th><th>10+</th></t<>			Vales Road	MANNERING PARK								2			10+
- 582 Creshaven Avenue BATEAU BAY - Curzon Avenue Peak Street 1.5m wide path Other Council Projects 81 \$20,287 2 \$4,000 \$24,287 10 - 583 BATEAU BAY - Coledinge Road Marcove Road 1.5m wide path Other Council Projects 91 \$22,688 2 \$4,000 \$28,587 10 - 584 Dudley Street GOROKAN - Goodarabah Avenue 1.5m wide path Other Council Projects 97 \$24,357 2 \$4,000 \$28,557 10 - 585 Dudley Street GOROKAN - Metrose Avenue Coraideen Ave 1.5m wide path Other Council Projects 92 \$24,357 2 \$4,000 \$27,126 10 - 586 Dudley Street GOROKAN - Coraideen Ave Danbury Avenue 1.5m wide path Other Council Projects 92 \$23,014 2 \$4,000 \$22,596 2 \$4,000 \$22,596 2 \$4,000			Cresthaven Avenue			Belford Ave						2	\$4,000		10+
· 93 · BATEAU BAY · Coleridge Road Marlowe Road 1.5m wide path Other Council Projects 91 \$22,688 2 \$4,000 \$28,685 10- - 584 Dudley Street GOROKAN - Gorobratabh Avenue 1.5m wide path Other Council Projects 93 \$23,126 2 \$4,000 \$27,126 10- - 584 Dudley Street GOROKAN - Metrose Avenue Coraldeen Ave 1.5m wide path Other Council Projects 93 \$23,126 2 \$4,000 \$27,126 10- - 584 Dudley Street GOROKAN - Coraldeen Ave Dambury Avenue 1.5m wide path Other Council Projects 93 \$23,126 2 \$4,000 \$27,126 10- - 584 Dudley Street GOROKAN - Coraldeen Ave Dambury Avenue 1.5m wide path Other Council Projects 92 \$23,014 2 \$4,000 \$27,556 2 \$4,000 \$22,596 2 <td< th=""><th></th><th></th><th></th><th></th><th></th><th></th><th></th><th></th><th></th><th></th><th>\$20,287</th><th>2</th><th></th><th></th><th>10+</th></td<>											\$20,287	2			10+
- 584 Dudley Street GOROKAN - Goobarabah Avenue Meirose Avenue 1.5m wide path Other Councl Projects 97 \$24,357 2 \$4,000 \$28,357 10 - 686 Dudley Street GOROKAN - Metrose Avenue Coraideen Ave 1.5m wide path Other Councl Projects 93 \$23,164 2 \$4,000 \$27,716 10 - 586 Dudley Street GOROKAN - Coraideen Ave Danbury Avenue 1.5m wide path Other Councl Projects 92 \$23,104 2 \$4,000 \$27,716 10 - 586 Dudley Street GOROKAN - Coraideen Avenue 1.5m wide path Other Councl Projects 92 \$23,014 2 \$4,000 \$27,714 10 - 587 Dudley Street GOROKAN - Danbury Avenue 1.5m wide path Other Councl Projects 90 \$22,596 2 \$4,000 \$26,596 10 - 588 Dudley Street GOR		583				Coleridge Road				91		2	\$4,000		10+
- 686 Dudley Street GOROKAN - Mehoa Avenue Consideen Ave 1.5m wide path Other Council Projects 9.3 \$23,156 2 \$4,000 \$27,126 10- - 586 Dudley Street GOROKAN - Consideen Ave Danbury Avenue 1.5m wide path Other Council Projects 9.2 \$23,014 2 \$4,000 \$27,126 10- - 586 Dudley Street GOROKAN - Danbury Avenue Merrodale Ave 1.5m wide path Other Council Projects 9.2 \$22,596 2 \$4,000 \$22,596 2 \$4,000 \$26,596 10- - 588 Dudley Street GOROKAN - Merrodale Avenue Spring Valey Avenue 1.5m wide path Other Council Projects 9.2 \$4,000 \$26,596 10- - 588 Dudley Street GOROKAN - Merrodale Avenue Spring Valey Avenue 1.5m wide path Other Council Projects 9.2 \$4,000 \$25,059 10- -		584	Dudley Street									2			10+
586 Dudley Street GOROKAN - Coraldeen Ave Danbury Avenue 1.5m wide path Other Council Projects 92 \$23,014 2 \$4,000 \$22,7014 10- - 587 Dudley Street GOROKAN - Danbury Avenue Mermedale Ave 1.5m wide path Other Council Projects 90 \$22,506 2 \$4,000 \$26,956 10- - 588 Dudley Street GOROKAN - Mermedale Avenue 1.5m wide path Other Council Projects 90 \$22,759 2 \$4,000 \$26,959 10- - 589 Dudley Street GOROKAN - Mermedale Avenue 1.5m wide path Other Council Projects 91 \$22,759 2 \$4,000 \$26,979 10- - 589 Dervent Dive LAXE HAVEN - Lyet Street Kewick Drive 1.5m wide path Other Council Projects 91 \$22,794 20 \$4,000 \$20,879 10-	-	585			-							2			10+
588 Dudley Street GOROKAN - Merrendale Avenue Spring Valley Avenue 1.5m wide path Other Council Projects 91 \$22,759 2 \$4,000 \$26,759 10 - 589 Derwent Drive LAKE HAV/EN - Lyle Street Keswick Drive 1.5m wide path Other Council Projects 67 \$16,839 2 \$4,000 \$20,839 10		586		GOROKAN		Coraldeen Ave	Danbury Avenue			92	\$23,014	2	\$4,000	\$27,014	10+
589 Derivent Drive LAKE HAV/EN - Lyle Street Keswick Drive 1.5m wide path Other Council Projects 67 \$16,839 2 \$4,000 \$20,839 10-			Dudley Street	GOROKAN	-	Danbury Avenue	Merrendale Ave	1.5m wide path	Other Council Projects	90	\$22,596	2	\$4,000	\$26,596	10+
- 589 Derwent Drive LAKE HAV/EN - Lyle Street Keswick Drive 1.5m wide path Other Council Projects 67 \$16,839 2 \$4,000 \$20,839 10-		588	Dudley Street	GOROKAN		Merrendale Avenue	Spring Valley Avenue	1.5m wide path		91	\$22,759	2	\$4,000	\$26,759	10+
- 590 Bruce Rd BUFF POINT - Narambi Road Buff Point Avenue 1.5m wide path Other Council Projects 411 \$102,716 2 \$4,000 \$106,716 10-			Derwent Drive		-	Lyle Street			Other Council Projects	67		2	\$4,000		10+
		590	Bruce Rd	BUFF POINT		Narambi Road	Buff Point Avenue	1.5m wide path	Other Council Projects	411	\$102,716	2	\$4,000	\$106,716	10+

- S91 Gavin Way LARE HAVEN - Gavin Way Glading CI 1.5m wide path - 592 Lakin Street BATEAU BAY - Altona Avenue Parkside Avenue 15m wide path - 593 Lakin Street BATEAU BAY - Parkside Avenue Bias Avenue Bias Avenue 15m wide path - 594 BATEAU BAY - Mosman Avenue Benne Street 1,5m wide path - 596 Bateau Bay Road BATEAU BAY - Parkside Avenue Bateau Bay Road 1,5m wide path - 596 Parkside Avenue BATEAU BAY - Mosman Avenue Bateau Bay Road 1,5m wide path - 597 Shakespeare Avenue BATEAU BAY - Mosman Avenue 1,5m wide path - 598 Shakespeare Avenue BATEAU BAY - Mosman Avenue Clearing Road 1,5m wide path - 598 Shakespeare Avenue BATEAU BAY - Wordsworth Avenue Clearing Road 1,5m wide pat	Other Council Projects Other Council Projects	112 103 75 31 178 141 95 149 53 85 77	\$25,204 \$28,002 \$25,828 \$16,835 \$7,698 \$44,502 \$35,168 \$23,845 \$37,190 \$13,169 \$21,312	2 2 2 2 2 2 2 2 2 2 2 2 2 2 2 2 2 2 2	\$4,000 \$4,000 \$4,000 \$4,000 \$4,000 \$4,000 \$4,000 \$4,000 \$4,000	\$29,204 \$32,002 \$29,828 \$22,835 \$11,698 \$48,502	10+ 10+ 10+
93 Lakin Street BATEAU BAY Parkisk Avenue Bits Avenue 15m wide path - 594 BATEAU BAY - Mosman Avenue Bene Street 1.5m wide path - 595 Bateau Bay Road BATEAU BAY - Mosman Avenue Bene Street 1.5m wide path - 596 Parkide Avenue BATEAU BAY - Parkide Avenue Bateau Bay Road Reenve Drive 1.5m wide path - 596 Parkide Avenue BATEAU BAY - Bateau Bay Road Reenve Drive 1.5m wide path - 597 Shakespaare Avenue BATEAU BAY - Mosman Avenue Clerkinge Road 1.5m wide path - 598 Shakespaare Avenue BATEAU BAY - Wordsworth Avenue Clerkinge Road 1.5m wide path - 699 Battey Avenue THE ENTRANCE The Entrance Battey Avenue View Street 1.5m wide path - 690 Battey Avenue THE ENTRANCE The Entrance Coana Parade Ocean Parade	Other Council Projects Other Council Projects	103 75 31 178 141 95 149 53 85 77	\$25,828 \$18,835 \$7,698 \$44,502 \$35,168 \$23,845 \$37,190 \$13,169	2 2 2 2 2 2 2 2 2 2 2	\$4,000 \$4,000 \$4,000 \$4,000 \$4,000 \$4,000	\$29,828 \$22,835 \$11,698	10+
94 BATEAU BAY - Mostman Avenue Berne Steet 1.5m wide path - 956 Bateau Bay Road BATEAU BAY - Parkside Avenue Bateau Bay Road 1.5m wide path - 956 Parkside Avenue BATEAU BAY - Bateau Bay Road Reserve Drive 1.5m wide path - 957 Shakespeare Avenue BATEAU BAY - Bateau Bay Road Reserve Drive 1.5m wide path - 958 Shakespeare Avenue BATEAU BAY - Masefield Avenue 1.5m wide path - 959 Shakespeare Avenue BATEAU BAY - Masefield Avenue Wordsworth Avenue 1.5m wide path - 600 Battey Avenue THE ENTRANCE The Entrance Battey Avenue Oaland Avenue 1.5m wide path - 601 Battey Avenue THE Entrance Battey Avenue View Steet 1.5m wide path - 602 Paipot Avenue THE Entrance Battey Avenue Oaland Avenue 1.5m wide path -	Other Council Projects Other Council Projects	75 31 178 141 95 149 53 85 77	\$18,835 \$7,698 \$44,502 \$35,168 \$23,845 \$37,190 \$13,169	2 2 2	\$4,000 \$4,000 \$4,000 \$4,000	\$22,835 \$11,698	
995 Batesu Bay Road BATEAU BAY - Parkside Avenue Batesu Bay Road 1.5m wide path - 996 Parkside Avenue BATEAU BAY - Batesu Bay Road Reserve Drive 1.5m wide path - 597 Shakespeare Avenue BATEAU BAY - Batesu Bay Road Reserve Drive 1.5m wide path - 598 Shakespeare Avenue BATEAU BAY - Masefield Avenue Wordsworth Avenue Coloring Road 1.5m wide path - 598 Shakespeare Avenue BATEAU BAY - Mademide Avenue Coloring Road 1.5m wide path - 699 Shakespeare Avenue THE ENTRAVCE The Entrance Battey Avenue Coloring Road 1.5m wide path - 600 Battey Avenue THE ENTRAVCE The Entrance Battey Avenue View Steet 1.5m wide path - 602 Paipoid Avenue THE ENTRAVCE The Entrance Ocean Parade Dening Steet 1.5m wide path - 603 Noterta Street THE ENTRAVCE <th>Other Council Projects Other Council Projects</th> <th>31 178 141 95 149 53 85 77</th> <th>\$7,698 \$44,502 \$35,168 \$23,845 \$37,190 \$13,169</th> <th>2 2 2</th> <th>\$4,000 \$4,000 \$4,000</th> <th>\$11,698</th> <th></th>	Other Council Projects Other Council Projects	31 178 141 95 149 53 85 77	\$7,698 \$44,502 \$35,168 \$23,845 \$37,190 \$13,169	2 2 2	\$4,000 \$4,000 \$4,000	\$11,698	
- 996 Partaile Ävenue BATEAU BAY - Bateau Bay Road Reserve Drive 1.5m wide path - 697 Shakespeare Avenue BATEAU BAY - Mageling Drive Maseling Avenue 1.5m wide path - 698 Shakespeare Avenue BATEAU BAY - Mageling Avenue 1.5m wide path - 698 Shakespeare Avenue BATEAU BAY - Wordworth Avenue 1.5m wide path - 699 Shakespeare Avenue BATEAU BAY - Wordworth Avenue 1.5m wide path - 690 Battey Avenue THE ENTRANCE The Entrance Battey Avenue Oaland Avenue 1.5m wide path - 601 THE ENTRANCE The Entrance Battey Avenue Oaland Avenue 1.5m wide path - 602 Pairpol Avenue THE ENTRANCE The Entrance Oalantee Parade Ocean Parade 1.5m wide path - 602 Pairpol Avenue THE Entrance The Entrance Notein Steet 1.5m wide path -	Other Council Projects Other Council Projects	178 141 95 149 53 85 77	\$44,502 \$35,168 \$23,845 \$37,190 \$13,169	2 2 2	\$4,000 \$4,000		10+
97 Shakepeare Are BATEAU BAY Applied Drive Magneted Avenue 1.5m wide path - 598 Shakepeare Areue BATEAU BAY Magneted Avenue 1.5m wide path - 599 Shakepeare Areue BATEAU BAY Magneted Avenue Wordsworth Avenue Coleridge Road 1.5m wide path - 690 Bate peare Areue BATEAU BAY Wordsworth Avenue Coleridge Road 1.5m wide path - 600 Battey Areue THE ENTRAVCE The Entrance Battey Avenue Users Street 1.5m wide path - 602 Faizpot Avenue THE ENTRAVCE The Entrance Battey Avenue Users Street 1.5m wide path - 602 Faizpot Avenue THE ENTRAVCE The Entrance Cocen Parade Deing Street 1.5m wide path - 603 Restert Street THE ENTRAVCE The Entrance Ocean Parade Deing Street 1.5m wide path - 604 Notherta Street THE ENTRAVCE The Entrance Ocean Parade 1.5m wide path	Other Council Projects Other Council Projects Other Council Projects Other Council Projects Other Council Projects Other Council Projects	141 95 149 53 85 77	\$35,168 \$23,845 \$37,190 \$13,169	2	\$4,000	649 600	10+
Shakespear Avenue BATEAU BAY - Mametiki Are Wordworth Arenue 15m wide path Shakespear Avenue BATEAU BAY - Wordworth Avenue Coleridge Road 15m wide path BATEAU BAY - Wordworth Avenue Coleridge Road 15m wide path - 600 Battey Avenue THE ENTRANCE The Entrance Battey Avenue Oklaind Avenue 15m wide path - 601 THE ENTRANCE The Entrance Maine Parade Ocean Parade 15m wide path - 602 Parport Avenue THE ENTRANCE The Entrance Ocean Parade Ocean Parade 15m wide path - 603 Rapport Avenue THE ENTRANCE The Entrance Maine Parade Ocean Parade 15m wide path - 603 Noteet a Street THE ENTRANCE The Entrance Ocean Parade Ocean Parade 15m wide path - 604 Noteet a Street THE ENTRANCE The Entrance Ocean Parade 0cean Parade 15m wide path - 605 Noteet a Street THE ENTRANCE The Entrance Ocean Parade 0cean Parade 15m wide path - 606 Battey Avenue THE ENTRANCE The Entrance Ocean Parade 0cean Parade 0.5m wide path - 606 Noteet a Street THE ENTRANCE The Entrance Ocean Parade 0cean Parade 15m wide path - 606 Noteet a Street THE ENTRANCE The Entrance Ocean Parade 0cean Parade 15m wide path - 607 Ocean Parade THE ENTRANCE The Entrance Ocean Farade 0cean Parade 0.5m wide path - 607 Ocean Parade THE ENTRANCE The Entrance Ocean Farade 0cean Parade 0.5m wide path - 607 Ocean Parade THE ENTRANCE The Entrance Ocean Farade 0cean Parade 0.5m wide path - 607 Ocean Parade THE ENTRANCE The Entrance Ocean Farade 0cean Parade 0.5m wide path - 607 Ocean Parade THE ENTRANCE The Entrance 0cean Farade 0cean Parade 0.5m wide path - 607 Ocean Parade THE ENTRANCE The Entrance 0cean Farade 0cean Parade 0.5m wide path - 607 Ocean Parade THE ENTRANCE The Entrance 0cean Farade 0cean Parade 0.5m wide path - 608 Baytew Avenue THE ENTRANCE The Entrance 0cean Farade 0cean Parade 0.5m wide path - 608 Ocean Parade 0teen 0cean Parade 0teen 0cean Parade 0.5m wide path - 609 Beact Street THE ENTRANCE The Entrance 0cean Parade 0cean Parade 0.5m wide path - 609 Ocean Parade 0teen 0cean Parade 0teen 0	Other Council Projects Other Council Projects Other Council Projects Other Council Projects Other Council Projects Other Council Projects	95 149 53 85 77	\$23,845 \$37,190 \$13,169	2		340,302	10+
- 99 Shakepaare Avenue BATEAU BAY - Wordsworth Avenue Coleridge Road 1.5m wide pain - 660 Battery Avenue THE ENTRANCE The Entrance Battery Avenue Oakland Avenue 1.5m wide pain - 661 THE ENTRANCE The Entrance Battery Avenue View Steet 1.5m wide pain - 662 Fairport Avenue THE ENTRANCE The Entrance Coan Parade Ooean Parade 1.5m wide pain - 662 Fairport Avenue THE ENTRANCE The Entrance Coan Parade Dering Street 1.5m wide pain - 663 Noterfa Street THE ENTRANCE The Entrance Coan Parade Dering Street 1.5m wide pain - 664 Noterfa Street THE ENTRANCE The Entrance Oakland Avenue The Entrance Oakland Avenue 1.5m wide pain - 666 Bert Street THE ENTRANCE The Entrance Oakland Avenue 1.5m wide pain - 666 Bert Street THE ENTRANCE The Entr	Other Council Projects Other Council Projects Other Council Projects Other Council Projects Other Council Projects	149 53 85 77	\$37,190 \$13,169		\$4,000	\$39,168	10+
- 600 Batting Avenue THE ENTRANCE The Entrance Batting Avenue Odaland Avenue 1.5m wide path - 601 THE ENTRANCE The Entrance Batting Avenue View Street 1.5m wide path - 602 Fairpol Avenue THE ENTRANCE The Entrance Marine Parade Ocean Parade 1.5m wide path - 603 Fairpol Avenue THE ENTRANCE The Entrance Ocean Parade Ocean Parade 1.5m wide path - 604 Norberta Street THE ENTRANCE The Entrance Norberta Street 1.5m wide path - 605 Norberta Street THE ENTRANCE The Entrance Withed Avenue The Entrance 1.5m wide path - 606 Morberta Street THE ENTRANCE The Entrance Withed Avenue The Entrance 1.5m wide path - 606 Bend Street THE ENTRANCE The Entrance Ocean Parade 1.5m wide path - 607 Ocean Parade THE Entrance Central Coast Highway Bayriew Avenue	Other Council Projects Other Council Projects Other Council Projects Other Council Projects	53 85 77	\$13,169	2		\$27,845	10+
601 THE ENTRANCE The Entrance Battley Avenue View Steet 1.5m wide path - 602 Pairport Avenue THE ENTRANCE The Entrance Marrine Parade Ocean Parade 1.5m wide path - 603 Fairport Avenue THE ENTRANCE The Entrance Ocean Parade Deing Street 1.5m wide path - 604 Noterfa Street THE ENTRANCE The Entrance Ocean Parade Deing Street 1.5m wide path - 604 Noterfa Street THE ENTRANCE The Entrance Ocean Parade Noterfa Street 1.5m wide path - 606 Bent Street THE ENTRANCE The Entrance Qakiand Avenue The Entrance Qakiand Avenue 1.5m wide path - 606 Bent Street THE ENTRANCE The Entrance Certail Coast Highway Bayriew Avenue 1.5m wide path - 608 Bayriew Avenue THE ENTRANCE The Entrance Ocean Parade Bayriew Avenue 1.5m wide path - 609 Beach Street THE ENTRANCE<	Other Council Projects Other Council Projects Other Council Projects	85 77		2	\$4,000	\$41,190	10+
- 692 Pairpot Avenue THE ENTRAVCE The Entrance Marine Parade Ocean Parade 1.5m wide path - 693 Fairpot Avenue THE ENTRAVCE The Entrance Ocean Parade Deing Street 1.5m wide path - 694 Noberta Street THE ENTRAVCE The Entrance Noberta Street Noberta Street 1.5m wide path - 695 Noberta Street THE ENTRAVCE The Entrance Ocean Parade Noberta Street 1.5m wide path - 696 Berd Street THE ENTRAVCE The Entrance Wilfed Barred Drive Oakland Avenue 1.5m wide path - 696 Berd Street THE ENTRAVCE The Entrance Wilfed Barred Drive Oakland Avenue 1.5m wide path - 697 Ocean Parade THE ENTRAVCE The Entrance Central Coast Highway Bayview Avenue 1.5m wide path - 698 Bayview Avenue THE ENTRAVCE The Entrance Ocean Parade Bayview Avenue 1.5m wide path - 699 Beach Str	Other Council Projects Other Council Projects	77	\$21,312		\$4,000	\$17,169	10+
Ocean Parade THE ENTRANCE The Entrance Ocean Parade Ocean Parade THE ENTRANCE The Entrance Ocean Parade Ocean Parade THE ENTRANCE The Entrance Ocean Parade Street THE ENTRANCE The Entrance Street Street	Other Council Projects			2	\$4,000	\$25,312	10+
Objects Street THE ENTRANCE The Entrance Nonberts Street Nonberts Street 15m wide path Objects Street THE ENTRANCE The Entrance Qualiand Avenue The Entrance Road 1.5m wide path Objects Street THE ENTRANCE The Entrance Wilfed Barret Drive Qualiand Avenue 1.5m wide path Objects Street THE ENTRANCE The Entrance Central Coast Highway Baytere Avenue 1.5m wide path Objects Street THE ENTRANCE The Entrance Central Coast Highway Baytere Avenue 1.5m wide path Objects Street THE ENTRANCE The Entrance Central Coast Highway Baytere Avenue 1.5m wide path Objects Street THE ENTRANCE The Entrance Central Coast Highway Baytere Avenue 1.5m wide path Objects Street THE ENTRANCE The Entrance Central Coast Highway Baytere Avenue 1.5m wide path Objects Street THE ENTRANCE The Entrance Beach Street Ocean Parade 1.5m wide path Ocean Parade THE ENTRANCE The Entrance Beach Street Fairport Avenue 1.5m wide path Sto			\$19,160	2	\$4,000	\$23,160	10+
605 Norberta Street THE ENTRANCE The Entrance Oakland Avenue The Entrance 1.5m wide path - 606 Bent Street THE ENTRANCE The Entrance Wifted Barret Drive Oakland Avenue 1.5m wide path - 607 Ocean Parade THE ENTRANCE The Entrance Central Coast Highway Barytere Avenue 1.5m wide path - 608 Bayview Avenue THE ENTRANCE The Entrance Central Coast Highway Barytere Avenue 1.5m wide path - 608 Bayview Avenue THE ENTRANCE The Entrance Ocean Parade Barytere Avenue 1.5m wide path - 609 Beach Street Ocean Parade THE ENTRANCE The Entrance Beach Street Ocean Parade 1.5m wide path - 609 Beach Street Ocean Parade 1.5m wide path 1.5m wide path 1.5m wide path - 610 Ocean Parade THE ENTRANCE The Entrance Beach Street Parade 1.5m wide path	Other Council Projects	94	\$23,457	2	\$4,000	\$27,457	10+
- 666 Bert Street THE ENTRANCE The Entrance Wited Barred Drive Optimized Optimized 1.5m wide path - 607 Ocean Parade THE ENTRANCE The Entrance Central Coast Highway Bayriew Avenue 1.5m wide path - 608 Bayriew Avenue THE ENTRANCE The Entrance Cean Parade Bayriew Avenue 1.5m wide path - 609 Beach Street THE ENTRANCE The Entrance Beach Street Ocean Parade 1.5m wide path - 609 Beach Street THE ENTRANCE The Entrance Beach Street Ocean Parade 1.5m wide path - 609 Decan Parade THE ENTRANCE The Entrance Beach Street Ocean Parade 1.5m wide path - 650 Ocean Parade THE ENTRANCE The Entrance Beach Street Fairport Avenue 1.5m wide path		16	\$3,907	2	\$4,000	\$7,907	10+
- 607 Ocean Parade THE ENTRANCE The Entrance Central Coast Highway Bayview Avenue 1.5m wide path - 608 Bayview Avenue THE ENTRANCE The Entrance Ocean Parade Bayview Avenue 1.5m wide path - 609 Beach Street THE ENTRANCE The Entrance Beach Street Ocean Parade 1.5m wide path - 610 Ocean Parade THE ENTRANCE The Entrance Beach Street Ocean Parade 1.5m wide path	Other Council Projects	129	\$32,158	2	\$4,000	\$36,158	10+
- 668 Bayview Avenue THE ENTRANCE The Entrance Ocean Parade Bayview Avenue 1.5m vide path - 669 Beach Street THE ENTRANCE The Entrance Beach Street Ocean Parade 1.5m vide path - 650 Ocean Parade THE ENTRANCE The Entrance Beach Street Ocean Parade 1.5m vide path	Other Council Projects	120	\$30,006	2	\$4,000	\$34,006	10+
- 609 Beach Street THE ENTRANCE The Entrance Beach Street Ocean Parade 1.5m wide path - 610 Ocean Parade THE ENTRANCE The Entrance Beach Street Fairport Avenue 1.5m wide path	Other Council Projects	197	\$49,280	2	\$4,000	\$53,280	10+
- 610 Ocean Parade THE ENTRANCE The Entrance Beach Street Fairport Avenue 1.5m wide path	Other Council Projects	111	\$27,765	2	\$4,000	\$31,765	10+
	Other Council Projects	32	\$7,998	2	\$4,000	\$11,998	10+
	Other Council Projects	173	\$43,250	2	\$4,000	\$47,250	10+
- 611 Ocean Parade THE ENTRANCE The Entrance Fairport Avenue Ocean Parade 1.5m wide path	Other Council Projects	50	\$12,581	2	\$4,000	\$16,581	10+
- 612 Frances Street THE ENTRANCE The Entrance Ocean Parade Marine Parade 1.5m wide path	Other Council Projects	81	\$20,310	2	\$4,000	\$24,310	10+
- 613 Ocean Parade BLUE BAY - Boondilla Road Ocean Parade 1.5m wide path	Other Council Projects		\$79,334	2	\$4,000	\$83,334	10+
- 614 Ocean Parade BLUE BAY - Ocean Parade Bay Road 1.5m wide path	Other Council Projects	159	\$39,752	2	\$4,000	\$43,752	10+
- 615 Park Road THE ENTRANCE The Entrance Shore Park Dening Street 1.5m wide path	Other Council Projects	186	\$46,408	2	\$4,000	\$50,408	10+
- 617 Victoria Ave THE ENTRANCE The Entrance Fairell Lane Torrens Avenue 1.5m wide path	Other Council Projects	78	\$19,434	2	\$4,000	\$23,434	10+
- 618 Victoria Ave THE ENTRANCE The Entrance Torrens Avenue Farrell Lane 1.5m wide path	Other Council Projects	81	\$20,178	2	\$4,000	\$24,178	10+
- 622 Wilfred Barrett Dr THE ENTRANCE The Entrance Coral Street Bent Street 1.5m wide path	Other Council Projects	85	\$21,194	2	\$4,000	\$25,194	10+
- 626 Armidale Street THE ENTRANCE The Entrance Copnor Avenue Oakland Avenue 1.5m wide path	Other Council Projects	125	\$31,204	2	\$4,000	\$35,204	10+
- 627 Armidale Street THE ENTRANCE The Entrance Oakland Avenue Copnor Avenue 1.5m wide path	Other Council Projects	131	\$32,649	2	\$4,000	\$36,649	10+
- 629 Campbell Avenue THE ENTRANCE The Entrance Oakland Avenue The Entrance Road 1.5m wide path	Other Council Projects	92	\$23,004	2	\$4,000	\$27,004	10+
- 630 Mckellar Blvd BLUE HAVEN - Roper Road Kawana Avenue 1.5m wide path	Other Council Projects	219	\$54,626	2	\$4,000	\$58,626	10+
- 631 Mckellar Blvd BLUE HAVEN - Kawana Avenue Tumer Close 1.5m w/de path	Other Council Projects	224	\$55,923	2	\$4,000	\$59,923	10+
- 632 Warnervale Road HAMLYN TERRACE - Warnervale Road Warnervale Road 1.5m wide path	Other Council Projects	68	\$16,975	2	\$4,000	\$20,975	10+
- 633 Warnervale Road HAMLYN TERRACE - Louisiana Road Warnervale Road 1.5m wide path	Other Council Projects	65	\$16,239	2	\$4,000	\$20,239	10+
- 634 Vales Road MANNERING PARK - Harwood Close Vales Road 1.5m wide path	Other Council Projects	113	\$28,340	2	\$4,000	\$32,340	10+
- 635 Harwood Close MANNERING PARK - Rayment Park Vales Road 1.5m wide path	Other Council Projects	154	\$38,429	2	\$4,000	\$42,429	10+
- 636 Mulloway Road CHAIN VALLEY BAY - Trevally Avenue Tarwhine Avenue 1.5m wide path	Other Council Projects	89	\$22,180	2	\$4,000	\$26,180	10+
- 637 Mulloway Road CHAIN VALLEY BAY - Tarwhine Avenue Teraglin Drive 1.5m wide path	Other Council Projects	96	\$24,100	2	\$4,000	\$28,100	10+
- 638 Teraglin Drive CHAIN VALLEY BAY - Teraglin Drive Mulloway Road 1.5m wide path	Other Council Projects	357	\$89,207	2	\$4,000	\$93,207	10+
- 639 The Ridge WADALBA - Orchid Way Gilder Road 1.5m wide path	Other Council Projects	48	\$12,078	2	\$4,000	\$16,078	10+
- 640 The Ridge WADALBA - Glider Road Mascord Avenue 1.5m wide path	Other Council Projects	108	\$26,985	2	\$4,000	\$30,985	10+
- 641 The Ridge WADALBA - Mascord Avenue Kyliebar Street 1.5m wide path	Other Council Projects		\$17,176	2	\$4,000	\$21,176	10+
- 642 The Ridge WADALBA - Kylebar Street The Ridge 1.5m wide path	Other Council Projects	73	\$18,218	2	\$4,000	\$22,218	10+
- 643 Park WADALBA - The Ridge Park 1.5m wide path	Other Council Projects		\$17,043	2	\$4,000	\$21,043	10+
- Gilder Road WADALBA - The Ridge Gilder Road 1.5m wide path	Other Council Projects		\$24,518	2	\$4,000	\$28,518	10+
- 645 Manchurian Way WADALBA - Mascord Avenue Manchurian Way 1.5m wide path	Other Council Projects	209	\$52,360	2	\$4,000	\$56,360	10+
- 646 Gilder Rd WADALBA - Raintree Terrace Gilder Road 1.5m wide path	Other Council Projects	58	\$14,378	2	\$4,000	\$18,378	10+
G47 Kerry Crescent BERKELEY VALE - Kerry Crescent Jean Ave 1.5m wide path	Other Council Projects	113	\$28,225	2	\$4,000	\$32,225	10+
Gregory Street SERKELEY VALE Emerald Place Gregory Street 1.5m wide path	Other Council Projects	396	\$98,912	2	\$4,000	\$102,912	10+
- 649 Tumbi Creek Road BERKELEY VALE - Bon-Mace Cl Culwulia Street 1.5m wide path	Other Council Projects	99	\$24,685	2	\$4,000	\$28,685	10+
Gregory Street 0.5m wide path	Other Council Projects	179	\$44,866	2	\$4,000	\$48,866	10+
Gregory Street Emerald Place 1.5m wide path	Other Council Projects	405	\$101,281	2	\$4,000	\$105,281	10+
- 652 Kerry Crescent BERKELEY VALE - Emerald Place Colleen Street 1.5m wide path	Other Council Projects	89	\$22,282	2	\$4,000	\$26,282	10+
- 653 Keny Crescent BERKELEY VALE - Colleen St Erin Avenue 1.5m wide path	Other Council Projects	111	\$27,777	2	\$4,000	\$31,777	10+
- 654 Kerry Crescent BERKELEY VALE - Erin Ave Kurraba Parade 1.5m wide path	Other Council Projects	119	\$29,730	2	\$4,000	\$33,730	10+
- Kerry Crescent BERKELEY VALE - Kurraba Parade Jean Ave 1.5m wide path	Other Council Projects	132	\$32,941	2	\$4,000	\$36,941	10+
GS6 Kerry Creacent BERKELEY VALE - Jean Ave Kurraba Parade 1.5m wide path	Other Council Projects	401	\$100,267	0	\$0	\$100,267	10+
- 657 Kurraba Parade BERKELEY VALE - Kerry Crescent Kurraba Parade 1.5m wide path	Other Council Projects	134	\$33,584	2	\$4,000	\$37,584	10+
- 660 Lilo Avenue HALEKULANI - Sunrise Avenue Huene Avenue 1.5m wide path	Other Council Projects	100	\$24,999	2	\$4,000	\$28,999	10+
- 661 Lilo Avenue HALEKULANI - Huene Ave Manoa Road 1.5m wide path	Other Council Projects	85	\$21,150	2	\$4,000	\$25,150	10+
- K62 Lilo Avenue HALEKULANI - Manoa Road Della Avenue 1.5m wide path	Other Council Projects	102	\$25,484	2	\$4,000	\$29,484	10+
- 663 LIIo Avenue HALEKULANI - Della Avenue Woolana Avenue 1.5m wide path	Other Council Projects	151	\$37,668	2	\$4,000	\$41,668	10+
- 664 Woolana Ave HALEKULANI - Lilo Avenue Ullana Avenue 1.5m wide path	Other Council Projects		\$96,185	2	\$4,000	\$100,185	10+
- 665 Wyong Road KILLARNEY VALE - Wyong Road Cornish Avenue 1.5m wide path	Other Council Projects	347	\$86,665	2	\$4,000	\$90,665	10+
- 666 Mingara Road TUMBI - Hansens Road Wyong Road 1.5m wide path	Other Council Projects	211	\$52,822	2	\$4,000	\$56,822	10+
- 667 Hicks Lane TUMBI - Hicks Lane Hansens Road 1.5m wide path	Other Council Projects	97	\$24,353	2	\$4,000	\$28,353	10+
- 668 Hutton Road THE ENTRANCE NORTH - Stewart Street Florida Street 1.5m wide path	Other Council Projects	64	\$16,121	2	\$4,000	\$20,121	10+
- 669 Hutton Road THE ENTRANCE NORTH - Florida St Manly Parade 1.5m wide path	Other Council Projects	86	\$21,470	2	\$4,000	\$25,470	10+

Warks Pitianity	D	Road Name	Suburb Name	PAMP Area	То	From	Description of Works	Pnorty	Length	Total Length Cost	No. of Kerb Ramps	Kerb Ramp Cost	Total Cost	Year
	670	Hutton Road	THE ENTRANCE NORTH		Manly Pde	Bondi Road	1.5m wide path	Other Council Projects	86	\$21,451	2	\$4,000	\$25,451	10+
100 A	671	Hutton Road	THE ENTRANCE NORTH	-	Bondi Rd	Coogee Avenue	1.5m wide path	Other Council Projects	124	\$30,939	2	\$4,000	\$34,939	10+
-	672	Roberts Street	THE ENTRANCE NORTH		Roberts Street	Hutton Road	1.5m wide path	Other Council Projects	65	\$16,344	2	\$4,000	\$20,344	10+
-	673	Hutton Road	THE ENTRANCE NORTH	-	Roberts Street	Hutton Road	1.5m wide path	Other Council Projects	110	\$27,532	2	\$4,000	\$31,532	10+
	674	Hutton Road	THE ENTRANCE NORTH	-	Hutton Road	Hargraves Street	1.5m wide path	Other Council Projects	35	\$8,873	2	\$4,000	\$12,873	10+
· ·	675	Hutton Road	THE ENTRANCE NORTH	-	Hutton Road	Roberts Street	1.5m wide path	Other Council Projects	123	\$30,627	2	\$4,000	\$34,627	10+
	676	Kauai Avenue	CHITTAWAY BAY		Kauai Avenue	Chittaway Road	1.5m wide path	Other Council Projects	162	\$40,532	2	\$4,000	\$44,532	10+
· ·	677	Robert Bourke Street	KILLARNEY VALE	-	Robertson Road	George Evans Rd	1.5m wide path	Other Council Projects	81	\$20,287	2	\$4,000	\$24,287	10+
	678	Robert Bourke Street	KILLARNEY VALE	-	George Evans Rd	Thomas Mitchell Road	1.5m wide path	Other Council Projects	78	\$19,522	2	\$4,000	\$23,522	10+
· ·	679 680	Northcott Ave	WATANOBBI WATANOBBI	-	Northcott Ave	Cedar Close	1.5m wide path	Other Council Projects	49	\$12,246 \$36.667	2	\$4,000	\$16,246	10+
· ·	681	Northcott Ave Northcott Ave	WATANOBBI	-	Cedar Close	Tennyson Place	1.5m wide path	Other Council Projects	77	\$36,667	2	\$4,000	\$40,667 \$23,236	10+
	682	Casey Drive	WATANOBBI		Tennyson Place Wantanobbi Road	Casey Dr Northcott Ave	1.5m wide path 1.5m wide path	Other Council Projects Other Council Projects	78	\$19,236	2	\$4,000	\$23,473	10+
	683	Casey Drive	WATANOBBI	-	Northcott Avenue	Hasluck Drive	1.5m wide path	Other Council Projects	291	\$72,766	2	\$4,000	\$76,766	10+
	68.4	Casey Drive	WATANOBBI	-	Hasluck Drive	Cutler Drive	1.5m wide path	Other Council Projects	90	\$22,505	2	\$4,000	\$26,505	10+
	685	Hasluck Drive	WATANOBBI	-	Mckell Avenue	Casey Drive	1.5m wide path	Other Council Projects	70	\$17,520	2	\$4,000	\$21,520	10+
	686	Casey Drive	WATANOBBI		Somera Drive	De Lisle Drive	1.5m wide path	Other Council Projects	483	\$120,719	2	\$4,000	\$124,719	10+
	687	De Lisle Drive	WATANOBBI	-	Ninian Cl	Watanobbi Park	1.5m wide path	Other Council Projects	86	\$21,494	2	\$4,000	\$25,494	10+
	688	De Lisle Drive	WATANOBBI	-	Gowrie Cl	Ninian Cl	1.5m wide path	Other Council Projects	130	\$32,571	2	\$4,000	\$36,571	10+
	689	De Lisle Drive	WATANOBBI	-	Cowan Street	Gowrie Cl	1.5m wide path	Other Council Projects	51	\$12,825	2	\$4,000	\$16.825	10+
	690	De Lisle Drive	WATANOBBI	-	Casey Drive	Cowan Street	1.5m wide path	Other Council Projects	183	\$45,726	2	\$4,000	\$49,726	10+
	691	Brittania Dr	WATANOBBI	-	Pacific Highway	Watanobbi Park	1.5m wide path	Other Council Projects	125	\$31,193	2	\$4,000	\$35,193	10+
	692	Brittania Dr	WATANOBBI	-	Guardian Drive	Chairman Crescent	1.5m wide path	Other Council Projects	120	\$29,940	2	\$4,000	\$33,940	10+
-	693	Brittania Dr	WATANOBBI	-	Charmian Cr	Famol Place	1.5m wide path	Other Council Projects	189	\$47,244	2	\$4,000	\$51,244	10+
-	694	Brittania Dr	WATANOBBI	-	Farnol Place	Argyle Street	1.5m wide path	Other Council Projects	237	\$59,311	2	\$4,000	\$63,311	10+
	695	Brittania Dr	WATANOBBI		Argyle Street	Camden Way	1.5m wide path	Other Council Projects	124	\$30,940	2	\$4,000	\$34,940	10+
	696	Brittania Dr	WATANOBBI	-	Camden Way	Meadow Way	1.5m wide path	Other Council Projects	65	\$16,174	2	\$4,000	\$20,174	10+
-	697	Brittania Dr	WATANOBBI	-	Meadow Rd	Meadow Rd	1.5m wide path	Other Council Projects	147	\$36,683	2	\$4,000	\$40,683	10+
-	698	Brittania Dr	WATANOBBI	-	Meadow Rd	Brittania Dr	1.5m wide path	Other Council Projects	32	\$8,031	2	\$4,000	\$12,031	10+
	699	Brittania Dr	WATANOBBI		Guardian Road	Zeiman Ci	1.5m wide path	Other Council Projects	74	\$18,381	2	\$4,000	\$22,381	10+
	700	Zelman Cl	WATANOBBI	-	Zelman Cl	Zelman Cl	1.5m wide path	Other Council Projects	10	\$2,529	0	\$0	\$2,529	10+
	701	Guardian Road	WATANOBBI		Brittania Drive	WeaverCr	1.5m wide path	Other Council Projects	51	\$12,807	2	\$4,000	\$16,807	10+
100 A	702	Guardian Road	WATANOBBI		Weaver Cr	WeaverCr	1.5m wide path	Other Council Projects	64	\$16,003	2	\$4,000	\$20,003	10+
-	703	Guardian Road	WATANOBBI	-	Weaver Cr	Coronet Park	1.5m wide path	Other Council Projects	127	\$31,645	2	\$4,000	\$35,645	10+
100 A	704	Guardian Road	WATANOBBI		Guardian Road	Brittania Drive	1.5m wide path	Other Council Projects	41	\$10,368	2	\$4,000	\$14,368	10+
-	705	Guardian Road	WATANOBBI	-	Nicole CI	Forster Avenue	1.5m wide path	Other Council Projects	172	\$42,980	2	\$4,000	\$46,980	10+
	706	Gregory Street	BERKELEY VALE		Kerry Crescent	Lakedge Avenue	1.5m wide path	Other Council Projects	64	\$16,004	2	\$4,000	\$20,004	10+
	707	Lakedge Ave	BERKELEY VALE	-	Gregory Street	Emerald Place	1.5m wide path	Other Council Projects	483	\$120,690	2	\$4,000	\$124,690	10+
	708	Park	BERKELEY VALE	-	Lakedge Avenue	Park	1.5m wide path	Other Council Projects	51	\$12,716	2	\$4,000	\$16,716	10+
· ·	709	Lakedge Ave	BERKELEY VALE	-	Lakedge Ave	Lakedge Ave	1.5m wide path	Other Council Projects	13	\$3,181	2	\$4,000	\$7,181	10+
	710	Lakedge Ave	BERKELEY VALE	-	Lakedge Ave	Jean Avenue	1.5m wide path	Other Council Projects	39	\$9,764	2	\$4,000	\$13,764	10+
	712	Lakedge Ave	BERKELEY VALE BERKELEY VALE		Jean Ave Dublin Lane	Elaine Avenue Shannon Parade	1.5m wide path 1.5m wide path	Other Council Projects Other Council Projects	113 69	\$28,323 \$17,165	2	\$4,000 \$4,000	\$32,323 \$21,165	10+
· ·	713	Lakedge Ave Lakedge Ave	BERKELEY VALE	-	Shannon Parade	Lakedge Ave	1.5m wide path	Other Council Projects	311	\$17,165	2	\$4,000	\$81,771	10+
	714	Pacific Hwy	CHARMHAVEN		Wallarah Creek	Lowana Avenue	1.5m wide path	Other Council Projects	570	\$142.520	2	\$4,000	\$146,520	10+
	715	Mclachlan Avenue	SHELLY BEACH		Grandview Street	Bellevue Street	1.5m wide path	Other Council Projects	226	\$56,377	2	\$4,000	\$60.377	10+
	716	Mclachlan Avenue	LONG JETTY	-	Bellevue Street	Lindsay Street	1.5m wide path	Other Council Projects	226	\$56,401	2	\$4.000	\$60,401	10+
	717	Budgewoi Rd	BUDGEWOI		Slade Park	Budgewoi Rd	1.5m wide path	Other Council Projects	118	\$29,492	2	\$4,000	\$33,492	10+
	718	Bungary Road	NORAH HEAD		Mitchell St	Maitland Street	1.5m wide path	Other Council Projects	182	\$45,427	2	\$4,000	\$49,427	10+
	719	Goorama Avenue	SAN REMO	-	Richardson Road	Perouse Avenue	1.5m wide path	Other Council Projects	99	\$24,696	2	\$4,000	\$28,696	10+
	720	Goorama Avenue	SAN REMO		Perouse Avenue	Barker Ave	1.5m wide path	Other Council Projects	69	\$17,266	2	\$4,000	\$21,266	10+
-	721	Goorama Avenue	SAN REMO	-	Barker Ave	Goorama Avenue	1.5m wide path	Other Council Projects	34	\$8,487	2	\$4,000	\$12,487	10+
	722	Cutler Drive	WYONG	Wyong	Owen Ave	Harvey Street	1.5m wide path	Other Council Projects	76	\$18,940	2	\$4,000	\$22,940	10+
-	723	O'Leander Street	NORAVILLE	-	Wilfred Barrett Dr	Brisbane Street	1.5m wide path	Other Council Projects	95	\$23,661	2	\$4,000	\$27,661	10+
	724	O'Leander Street	NORAVILLE	-	Brisbane Road	Evans Rd	1.5m wide path	Other Council Projects	694	\$173,586	2	\$4,000	\$177,586	10+
	725	Pacific Highway	CHARMHAVEN		Jetty Avenue	Charmhaven Avenue	1.5m wide path	Other Council Projects	306	\$76,555	2	\$4,000	\$80,555	10+
	726	Dog Trap Rd	OURIMBAH	-	Dog Trap Rd	Leeder Road	1.5m wide path	Other Council Projects	60	\$15,028	2	\$4,000	\$19,028	10+
	727	Park	TUMBI UMBI	-	Tumbi Road	Park	1.5m wide path	Other Council Projects	49	\$12,373	2	\$4,000	\$16,373	10+
-	728	Mountain View Dr	WOONGARRAH	-	Nangar Street	Mountain View Dr	1.5m wide path	Other Council Projects	23	\$5,699	2	\$4,000	\$9,699	10+
	729	Mountain View Dr	WOONGARRAH	-	Barrington Drive	Mountain View Dr	1.5m wide path	Other Council Projects	29	\$7,170	2	\$4,000	\$11,170	10+
	730	The Entrance Road	THE ENTRANCE	The Entrance	Wilfred Barrett Drive	The Entrance Road	1.5m wide path	Other Council Projects	62	\$15,454	0	\$0	\$15,454	10+
	731	Eloora Road	LONG JETTY	The Entrance	Toowoon Bay Road	Anzac Road	1.5m wide path	Other Council Projects	365	\$91,167	2	\$4,000	\$95,167	10+
· ·	732	Eloora Road	LONG JETTY	The Entrance	Anzac Road	Eloora Road	1.5m wide path	Other Council Projects	232	\$58,008	2	\$4,000	\$62,008	10+
· · ·	733	Eloora Road	LONG JETTY	The Entrance	Eloora Road	Boomerang Road	1.5m wide path	Other Council Projects	149	\$37,349	2	\$4,000	\$41,349	10+
· · ·	734	Boomerang Road	THE ENTRANCE		Eloora Road	Warrigal Street	1.5m wide path	Other Council Projects	47	\$11,686	2	\$4,000	\$15,686	10+
	735	Warrigal Street	THE ENTRANCE	-	Boomerang Road	Warrigal Street	1.5m wide path	Other Council Projects	38	\$9,393	0	\$0	\$9,393	10+
· · ·	736	Warrigal Street	THE ENTRANCE	-	Warrigal Street	Boondilla Road	1.5m wide path	Other Council Projects	54	\$13,476	2	\$4,000	\$17,476	10+
	737	Lake Haven Park	LAKE HAVEN KILLARNEY VALE	-	Lake Haven Park	Lake Haven Park Park	1.5m wide path	Other Council Projects	59 53	\$14,635 \$13,289	2	\$4,000 \$4.000	\$18,635 \$17,289	10+
	738	Yangoora St	NILLARNET VALE	-	Yangoora Street	I Park	1.5m wide path	Other Council Projects	53	\$13,289	2	\$4,000	\$17,209	10+

Works Phoney	D	Road Name	Suburb Name	PAMP Area	То	From	Description of Works	Phonty	Length	Total Length Cost	No. of Kerb Ramps	Kerb Ramp Cost	Total Cost	Year
	739	Park	BATEAU BAY		Yangoora Street	Park	1.5m wide path	Other Council Projects	256	\$63,904	2	\$4,000	\$67,904	10+
	740	Reserve Dr	BATEAU BAY		Harbour Street	Point Street	1.5m wide path	Other Council Projects	95	\$23,629	2	\$4,000	\$27,629	10+
	741	Reserve Dr	BATEAU BAY		Point Street	Bateau Bay Road	1.5m wide path	Other Council Projects	235	\$58,741	2	\$4,000	\$62,741	10+
-	742	Ann Findlay Place	BATEAU BAY		Ann Findlay Place	Bias Avenue	1.5m wide path	Other Council Projects	155	\$38,831	2	\$4,000	\$42,831	10+
100 A	743	Ann Findlay Place	BATEAU BAY		Bias Avenue	Ann Findlay Place	1.5m wide path	Other Council Projects	50	\$12,452	2	\$4,000	\$16,452	10+
	744	Anne Findlay Pl	BATEAU BAY		Anne Findlay Pl	Anne Findlay PI	1.5m wide path	Other Council Projects	158	\$39,501	2	\$4,000	\$43,501	10+
	745	The Entrance Road	BATEAU BAY		Coleridge Road	Whalans Road	1.5m wide path	Other Council Projects	385	\$96,257	2	\$4,000	\$100,257	10+
	746	Pacific Highway	DOYALSON		Wentworth Avenue	Pacific Highway	1.5m wide path	Other Council Projects	156	\$38,885	2	\$4,000	\$42,885	10+
	747		KANWAL	-	Pacific Highway	Gavin Way	1.5m wide path	Other Council Projects	131	\$32,644	2	\$4,000	\$36,644	10+
	748	Yeramba Road	SUMMERLAND POINT		Summerland Road	Illawong Road	1.5m wide path	Other Council Projects	767	\$191,788	2	\$4,000	\$195,788	10+
	749	Yeramba Road	SUMMERLAND POINT		Illawong Road	Warrina Avenue	1.5m wide path	Other Council Projects	608	\$151,941	2	\$4,000	\$155,941	10+
100 A	750	Pollock Avenue	WYONG		Johns Road	Pollock Avenue	1.5m wide path	Other Council Projects	309	\$77,241	2	\$4,000	\$81,241	10+
-	751	Pollock Avenue	WADALBA		Pollock Avenue	Jensen Road	1.5m wide path	Other Council Projects	275	\$68,794	2	\$4,000	\$72,794	10+
100 A	752	Pollock Avenue	TACOMA		Jensen Road	Pollock Avenue	1.5m wide path	Other Council Projects	300	\$75,015	2	\$4,000	\$79,015	10+
	753	Pollock Avenue	TACOMA	-	Pollock Avenue	Pollock Avenue	1.5m wide path	Other Council Projects	222	\$55,586	2	\$4,000	\$59,586	10+
	754	Cresthaven Avenue	BATEAU BAY		Sherwood Close	Parkview Pl	1.5m wide path	Other Council Projects	279	\$69,627	2	\$4,000	\$73,627	10+
	755	Cresthaven Avenue	BATEAU BAY		Dunning Avenue	Aurora Place	1.5m wide path	Other Council Projects	158	\$39,580	2	\$4,000	\$43,580	10+
-	756	Cresthaven Avenue	BATEAU BAY	-	Aurora Place	Lancaster Pde	1.5m wide path	Other Council Projects	71	\$17,867	2	\$4,000	\$21,867	10+
	757	Trigg Road	CHITTAWAY 8AY	-	Kinsey Cr	Thomas Walker Drive	1.5m wide path	Other Council Projects	57	\$14,354	2	\$4,000	\$18,354	10+
	758	Geoffrey Road	CHITTAWAY POINT		Geoffrey Road	Geoffrey Road	1.5m wide path	Other Council Projects	309	\$77,167	2	\$4,000	\$81,167	10+
	759	Geoffrey Road	CHITTAWAY POINT		Geoffrey Road	Church Road	1.5m wide path	Other Council Projects	378	\$94,562	2	\$4,000	\$98,562	10+
	760	Shaw Road	KILLARNEY VALE	-	Wyong Road	Ferndale Street	1.5m wide path	Other Council Projects	113	\$28,342	2	\$4,000	\$32,342	10+
	761	Crowe Street	LAKE HAVEN		Lyle Street	Crowe Street	1.5m wide path	Other Council Projects	70	\$17,534	2	\$4,000	\$21,534	10+
-	762	Glading Close	LAKE HAVEN	-	Glading Close	Gavin Way	1.5m wide path	Other Council Projects	112	\$27,935	2	\$4,000	\$31,935	10+
-	763		MANNERING PARK	-	Spencer Road	Campbell Parade	1.5m wide path	Other Council Projects	89	\$22,218	2	\$4,000	\$26,218	10+
	764	Vales Road	MANNERING PARK	-	Barclay Avenue	Nepean Avenue	1.5m wide path	Other Council Projects	77	\$19,258	2	\$4,000	\$23,258	10+
	765	Vales Road	MANNERING PARK		Nepean Avenue	Waverley Road	1.5m wide path	Other Council Projects	86	\$21,477	2	\$4,000	\$25,477	10+
	766	Bungary Road	NORAH HEAD		Mitchell St	View St	1.5m wide path	Other Council Projects	80	\$20,080	2	\$4,000	\$24,080	10+
	767	Bungary Road	NORAH HEAD		View Street	Soldiers Point Drive	1.5m wide path	Other Council Projects	223	\$55,770	2	\$4,000	\$59,770	10+
	768	Bungary Road	NORAH HEAD		Soldiers Point Drive	Paterson Street	1.5m wide path	Other Council Projects	10:2	\$25,442	2	\$4,000	\$29,442	10+
-	769	Bungary Road	NORAH HEAD	-	Paterson Street	Denison St	1.5m wide path	Other Council Projects	76	\$19,040	2	\$4,000	\$23,040	10+
	770	Coachwood Drive	OURIMBAH		Rosewood Cl	Cutrock Road	1.5m wide path	Other Council Projects	59	\$14,764	2	\$4,000	\$18,764	10+
	771	Emu Drive	SAN REMO	-	Goorama Avenue	Emu Drive	1.5m wide path	Other Council Projects	152	\$38,066	2	\$4,000	\$42,066	10+
-	772	Norman Street	TOUKLEY		James Road	Alice Parade	1.5m wide path	Other Council Projects	178	\$44,440	2	\$4,000	\$48,440	10+
	773	Norman Street	TOUKLEY	-	Alice Parade	First Avenue	1.5m wide path	Other Council Projects	87	\$21,827	2	\$4,000	\$25,827	10+
	774	Nikko Road	WARNERVALE	-	Wyreema Road	Warnervale Road	1.5m wide path	Other Council Projects	194	\$48,409	2	\$4,000	\$52,409	10+
	775	Chairman Crescent	WATANOBBI		The Trc	Chairman Crescent	1.5m wide path	Other Council Projects	79	\$19,818	2	\$4,000	\$23,818	10+
	776	Chairman Crescent	WATANOBBI	-	Chaiman Crescent	Everitt Place	1.5m wide path	Other Council Projects	116	\$29,077	2	\$4,000	\$33,077	10+
	m	Chairman Crescent	WATANOBBI	-	Everitt Place	Brittania Drive	1.5m wide path	Other Council Projects	62	\$15,612	2	\$4,000	\$19,612	10+
	778	Farnol Place	WATANOBBI		Brittania Drive	Famol Place	1.5m wide path	Other Council Projects	199	\$49,798	2	\$4,000	\$53,798	10+
	779	Bateau Bay Road	BATEAU BAY	-	Harbour Street	Parkside Avenue	1.5m wide path	Other Council Projects	72	\$17,906	2	\$4,000	\$21,906	10+
	780	Harbour Street	BATEAU BAY	-	Reserve Dr	Bateau Bay Road	1.5m wide path	Other Council Projects	151	\$37,755	2	\$4,000	\$41,755	10+
· ·	781	Lindsay St	WARNERVALE	-	Link To Sparks Road	Aldenham Road	1.5m wide path	Other Council Projects	300	\$74,919	2	\$4,000	\$78,919	10+
	782	Griffith Street	MANNERING PARK	-	Griffith Street	Vales Road	1.5m wide path	Other Council Projects	822	\$205,399	2	\$4,000	\$209,399	10+
· ·	783	Shelly Beach Dr	SHELLY BEACH	-	Grandview Street	Bellevue Street	1.5m wide path	Other Council Projects	87	\$21,852	2	\$4,000	\$25,852	10+
	784	Shelly Beach Dr	SHELLY BEACH	-	Bellevue Street	Kirrang Street	1.5m wide path	Other Council Projects	304	\$75,959	2	\$4,000	\$79,959	10+
· · ·	785	Shelly Beach Dr	SHELLY BEACH	-	Kirrang Street	Mayfair Street	1.5m wide path	Other Council Projects	166	\$41,466	2	\$4,000	\$45,466	10+
	786	Coleridge Rd	BATEAU BAY	-	Coleridge Rd	Shakespeare Avenue	1.5m wide path	Other Council Projects	229	\$57,195	2	\$4,000	\$61,195	10+
	787	Park	BATEAU BAY	-	Coleridge Road	The Entrance Road	1.5m wide path	Other Council Projects	49	\$12,186	2	\$4,000	\$16,186	10+
· · ·	788	Coleridge Rd	BATEAU BAY	-	Park	Coleridge Road	1.5m wide path	Other Council Projects		\$2,127	~	\$4,000	\$6,127	10+
· · ·		Colonial Street	WADALBA	-	Colonial Street	Colonial Street	1.5m wide path	Other Council Projects	19	\$4,790	0	\$0	\$4,790	10+
	793	Gladiol Avenue	HAMLYN TERRACE	-	Gladioli Avenue	Dahlia Road	1.5m wide path	Other Council Projects	35	\$8,707	2	\$4,000	\$12,707	10+
	794	Park Park	BUDGEWOI KILLARNEY VALE		Budgewoi Road	Park	1.5m wide path	Other Council Projects	21	\$5,326 \$57,730	2	\$4,000 \$4.000	\$9,326 \$61,730	10+
· · ·	800	Elizabeth Drive	KILLARNEY VALE NORAVILLE	-	Tasman Avenue Elizabeth Drive	Yangoora Street Elizabeth Drive	1.5m wide path 1.5m wide path	Other Council Projects Other Council Projects	231 65	\$57,730 \$16,312	2	\$4,000 \$4.000	\$61,730 \$20,312	10+
				-										
	801	Park Park	BATEAU BAY CANTON BEACH	-	Park Yaralla Street	Bay Village Road Moss Avenue	1.5m wide path	Other Council Projects	56 266	\$14,080 \$66,453	2	\$4,000 \$4.000	\$18,080 \$70,453	10+
· ·							1.5m wide path	Other Council Projects						
	803 804	Westbrook Parade Westbrook Parade	GOROKAN	-	Dudley Street Westbrook Parade	Westbrook Parade Coraldeen Ave	1.5m wide path 1.5m wide path	Other Council Projects Other Council Projects	301	\$75,374	2	\$4,000 \$4,000	\$79,374 \$88,851	10+
	805	Westbrook Parade	GOROKAN	-	Coraldeen Ave	Goobarabah Avenue	1.5m wide path	Other Council Projects	230	\$57,479	2	\$4,000	\$61,479	10+
· · ·	805	Lorraine Ave	BERKELEY VALE		Lorraine Ave	Lorraine Ave			230	\$4,761	2	\$4,000	361,479 \$8.761	10+
· · ·	806						1.5m wide path	Other Council Projects			2			
	808	Lorraine Ave	BERKELEY VALE	-	Lorraine Ave	Lorraine Ave	1.5m wide path	Other Council Projects	24	\$5,878	2	\$4,000	\$9,878	10+
		Lorraine Ave	BERKELEY VALE		Lorraine Ave	Grevillea Cr	1.5m wide path	Other Council Projects		\$45,118	2	\$4,000	\$49,118	
	809	Grevillea Cr	BERKELEY VALE		Ferndell Way	Grevillea Cr	1.5m wide path	Other Council Projects	83	\$20,792	2	\$4,000	\$24,792	10+
	810	Grevillea Cr Summerland Point Recreation	BERKELEY VALE		Ferndell Way	Bluebell Avenue	1.5m wide path	Other Council Projects	84	\$20,994	2	\$4,000	\$24,994	10+
	811	-	SUMMERLAND POINT	-	Summerland Point Recreation Reserve	Summerland Point Recreation Reserve	1.5m wide path	Other Council Projects	27	\$6,786	2	\$4,000	\$10,786	10+
		Summerland Point Recreation	SUMMERLAND POINT		Summerland Point Recreation Reserve	Government Road	1.5m wide path	Other Council Projects	281	\$70,249	2	\$4,000	\$74,249	10+
	812	Reserve Summerland Point Recreation		-				+ +						<u> </u>
· · ·	813	Reserve	SUMMERLAND POINT	-	Summerland Point Recreation Reserve	Cams Blvd	1.5m wide path	Other Council Projects	109	\$27,164	2	\$4,000	\$31,164	10+
		PLEBELVE			4									

Works Priority	D	Road Name	Suburb Name	PAMP Area	То	From	Description of Works	Phonty	Length	Total Length Cost	No. of Kerb Ramps		Total Cost	Year
	814	Mocrea Blvd	SAN REMO	-	Mccrea Blvd	Liamena Avenue	1.5m wide path	Other Council Projects	59	\$14,714	2	\$4,000	\$18,714	10+
· ·	815 816	Suncrest Pde	GOROKAN	-	The Corso	Gilbert Avenue	1.5m wide path	Other Council Projects	113	\$28,353	2	\$4,000	\$32,353	10+
		Noamunga Crescent	GW ANDALAN		Koowong Road	Rocco Lane	1.5m wide path	Other Council Projects	125	\$31,168	2	\$4,000	\$35,168	10+
· ·	817 818	Noamunga Crescent	GW ANDALAN CHARMHAVEN	-	Rocco Lane	Noamunga Crescent	1.5m wide path	Other Council Projects	303	\$3,624 \$75.838	2	\$4,000	\$7,624	10+
	819	Charmhaven Ave Charmhaven Ave	CHARMHAVEN		Panorama Avenue Charmhaven Ave	Charmhaven Ave Charmhaven Ave	1.5m wide path	Other Council Projects	303	\$75,555	2	\$2,000	\$79,838 \$77,555	10+
· ·	820						1.5m wide path	Other Council Projects			2			
	820	Charmhaven Ave	CHARMHAVEN CHARMHAVEN		Charmhaven Ave	Charmhaven Ave Park	1.5m wide path	Other Council Projects	121	\$30,264	2	\$4,000	\$34,264 \$14.068	10+
· ·	822	Charmhaven Ave Henricks Road	KILLARNEY VALE		Charmhaven Ave Strickland Road	Cuthbert Road	1.5m wide path 1.5m wide path	Other Council Projects Other Council Projects	40	\$10,068 \$21,685	2	\$4,000	\$14,068 \$25,685	10+
· ·	823	Farrar Rd	KILLARNEY VALE		Hume Blvd	Farrar Rd		Other Council Projects	70	\$17,576	2	\$2,000	\$19,576	10+
	824	Chittaway Road	OURIMBAH		Ourimbah Park	The Boulevarde	1.5m wide path	Other Council Projects	372	\$17,576	2	\$2,000	\$19,576	10+
· ·	825		OURIMBAH	-	Chittaway Road	Ourimbah Park	1.5m wide path 1.5m wide path	Other Council Projects	105	\$26,237	2	\$4,000	\$30,237	10+
	828	Chittaway Road Wahroonga Rd	KANWAL		Pearce Road	Wahroonga Rd	1.5m wide path	Other Council Projects	300	\$75,008	2	\$4,000	\$79,008	10+
	829	Wahroonga Rd	KANWAL	-	Wahroonga Rd	Wahroonga Rd	1.5m wide path	Other Council Projects	300	\$75,012	2	\$4,000	\$79,000	10+
	830	Wahroonga Rd	KANWAL		Wahroonga Rd	Wahroonga Rd	1.5m wide path	Other Council Projects	121	\$30,167	2	\$4,000	\$34,167	10+
	831	Wahroonga Rd	KANWAL			Lousiana Road	1.5m wide path	Other Council Projects	84	\$21.062	2	\$4,000	\$25,062	10+
	832	Park	HAMLYN TERRACE		Wahroonga Rd Lakewood Drive	Park	1.5m wide path	Other Council Projects	136	\$34.042	2	\$4,000	\$38.042	10+
	833	Sparks Road	WOONGARRAH		Sparks Road	Hiawatha Road	1.5m wide path	Other Council Projects	201	\$50,202	2	\$4,000	\$54,202	10+
	834	Sparka Road	WOONGARRAH		Hawatha Road	Sparks Road	1.5m wide path	Other Council Projects	302	\$75,530	0	\$0	\$75,530	10+
	835	Sparks Road	WOONGARRAH		Sparks Road	Sparks Road	1.5m wide path	Other Council Projects	69	\$17,313	2	\$4.000	\$21,313	10+
	836	Pardalote Way/ Kite Cres	HAMLYN TERRACE		Pardalote Way/ Kite Cres	Hamiyn Road	1.5m wide path	Other Council Projects	229	\$57,366	2	\$4,000	\$61,366	10+
	837	Budgewoi Rd	NORAVILLE		Main Road	Ada Avenue	1.5m wide path	Other Council Projects	137	\$34,348	2	\$4,000	\$38.348	10+
	839	Cresthaven Ave	BATEAU BAY		Sherwood Close	Parkview Place	1.5m wide path	Other Council Projects	212	\$53,120	2	\$4,000	\$57,120	10+
	840	Lakedge Ave	BERKELEY VALE	-	Lakedge Ave	Bundilla Parade	1.5m wide path	Other Council Projects	295	\$73,656	2	\$4,000	\$77,656	10+
	842	Orchid Way	WADALBA	-	Hulda Road	Figtree Blvd	1.5m wide path	Other Council Projects	731	\$182,816	2	\$4,000	\$186,816	10+
	843	Van Stappen Road	WADALBA		Van Stappen Road	Orchid Way	1.5m wide path	Other Council Projects	360	\$90,076	2	\$4,000	\$94,076	10+
	844	Van Stappen Road	WADALBA		Orchid Way	Figtree Blvd	1.5m wide path	Other Council Projects	74	\$18,405	2	\$4,000	\$22,405	10+
	845	Motorway Link	BLUE HAVEN		Pacfic Highway	Motorway Link	1.5m wide path	Other Council Projects	78	\$19,396	2	\$4.000	\$23,396	10+
	847	Biara St	BATEAU BAY		Biara St	Werona Place	1.5m wide path	Other Council Projects	33	\$8,331	2	\$4,000	\$12,331	10+
	848	Biara St	BATEAU BAY		Werona Place	Elgata Street	1.5m wide path	Other Council Projects	75	\$18,658	2	\$4,000	\$22,658	10+
	849	Elgata Street	BATEAU BAY	-	Biara St	Wandella Avenue	1.5m wide path	Other Council Projects	10.3	\$25,836	2	\$4,000	\$29,836	10+
	850	Rushby Street	BATEAU BAY		Bateau Bay Road	Lakin Street	1.5m wide path	Other Council Projects	111	\$27,791	2	\$4.000	\$31,791	10+
	851	Rushby Street	BATEAU BAY	-	Lakin Street	Bosun Close	1.5m wide path	Other Council Projects	85	\$21,180	2	\$4,000	\$25,180	10+
-	852	Rushby Street	BATEAU BAY	-	Bosun Close	Barramundi Place	1.5m wide path	Other Council Projects	142	\$35,526	2	\$4,000	\$39,526	10+
	853	Rushby Street	BATEAU BAY		Barramundi Place	Sierra Ave	1.5m wide path	Other Council Projects	144	\$36,103	2	\$4,000	\$40,103	10+
-	854	Chittaway Road	OURIMBAH	-	Chittaway Road	Browniee Street	1.5m wide path	Other Council Projects	109	\$27,334	2	\$4,000	\$31,334	10+
-	855	Browniee Street	OURIMBAH		Chittaway Road	Brownlee Street	1.5m wide path	Other Council Projects	252	\$63,028	2	\$4,000	\$67,028	10+
-	856	Browniee Street	OURIMBAH		Brownlee Street	Mill Street	1.5m wide path	Other Council Projects	61	\$15,147	2	\$4,000	\$19,147	10+
	857	Lindsay St	LONG JETTY	-	Koorinda Avenue	Waterview Street	1.5m wide path	Other Council Projects	106	\$26,538	2	\$4,000	\$30,538	10+
-	858	Pacific Highway	HAMLYN TERRACE	-	Louisiana Road	Pacific Highway	1.5m wide path	Other Council Projects	300	\$75,040	2	\$4,000	\$79,040	10+
-	859	Pacific Highway	HAMLYN TERRACE	-	Craigle Avenue	Lousiana Road	1.5m wide path	Other Council Projects	300	\$75,003	2	\$4,000	\$79,003	10+
	860	Pacific Highway	HAMLYN TERRACE		Pacific Highway	Craigle Avenue	1.5m wide path	Other Council Projects	182	\$45,618	2	\$4,000	\$49,618	10+
-	861	Eastern Road	TUMBI UMBI	-	Northumberland Way	Mawson Drive	1.5m wide path	Other Council Projects	265	\$66,232	2	\$4,000	\$70,232	10+
	862	Eastern Road	KILLARNEY VALE		Mawson Dr	Grandis Place	1.5m wide path	Other Council Projects	146	\$36,623	2	\$4,000	\$40,623	10+
-	863	The Entrance Road	BATEAU BAY		Bellevue Rd	Whalans Road	1.5m wide path	Other Council Projects	164	\$41,033	2	\$4,000	\$45,033	10+
-	864	The Entrance Road	BATEAU BAY		Whalans Road	Passage Road	1.5m wide path	Other Council Projects	385	\$96,136	2	\$4,000	\$100,136	10+
	865	The Entrance Road	BATEAU BAY		Passage Road	Coleridge Road	1.5m wide path	Other Council Projects	351	\$87,703	2	\$4,000	\$91,703	10+
-	866	The Entrance Road	BATEAU BAY	-	Cresthaven Avenue	Lumby Drive	1.5m wide path	Other Council Projects	148	\$37,015	2	\$4,000	\$41,015	10+
	867	Cresthaven Ave	BATEAU BAY		Lumby Drive	The Entrance Road	1.5m wide path	Other Council Projects	112	\$27,909	2	\$4,000	\$31,909	10+
	868	Minnesota Road	WOONGARRAH	-	Minnesota Road	Hiawatha Road	1.5m wide path	Other Council Projects	124	\$30,892	2	\$4,000	\$34,892	10+
	869	Wallarah Road	KANWAL		Walker Avenue	Wallarah Road	1.5m wide path	Other Council Projects	116	\$29,049	2	\$4,000	\$33,049	10+
-	870	Craigle Avenue	KANWAL	-	Wiowera Road	Walker Avenue	1.5m wide path	Other Council Projects	191	\$47,842	2	\$4,000	\$51,842	10+
	871	Craigle Avenue	KANWAL	-	Craigie Avenue	Wiowera Road	1.5m wide path	Other Council Projects	110	\$27,485	2	\$4,000	\$31,485	10+
	872	Byron Street	WYONG	Wyong	Ethel Lane	Wamer Avenue	1.5m wide path	Other Council Projects	72	\$18,001	2	\$4,000	\$22,001	10+
	874	Anzac Avenue	WYONG	Wyong	Porter Street	Anzac Avenue	1.5m wide path	Other Council Projects	98	\$24,474	2	\$4,000	\$28,474	10+
· ·	875	Barrenjoey Road	BLACKWALL	Woy Woy	West Street	Maitland Bay Drive	1.5m wide path	Other Council Projects	1475	\$368,776	2	\$4,000	\$372,776	7-10
· ·	876	Leppington St	WYONG	Wyong	Warner Avenue	Panonia Road	1.5m wide path	Other Council Projects	402	\$100,515	2	\$4,000	\$104,515	10+
· · ·	877	Eloora Road	LONG JETTY	The Entrance	Toowoon Bay Road	Thompson St	1.5m wide path	Other Council Projects	78	\$19,461	2	\$4,000	\$23,461	10+
· · ·	878	Yarramalong Road	ALISON	-	Alison Road	Frames Lane	1.5m wide path	Other Council Projects	90	\$49,500	1	\$2,000	\$24,500	10+
	879	Donnison Street West	WEST GOSFORD	Gosford	Hely St	4 sections southern side from Batley St	1.5m wide path	Other Council Projects	195	\$48,750		\$0 \$0	\$48,750	10+
· · ·	880	Angus Avenue	WYOMING	-	to Dead end	Full length southern side from Wyoming Rd	1.5m wide path	Other Council Projects	300	\$75,000		\$0	\$75,000	10+
· ·	881	Cutrock Road	LISAROW		Cutrock Road / north side east from Coachwood Drive Dead End at HN92 south eastern side inc Ped Refuge in	To Corner HN38	1.5m wide path	Other Council Projects	170	\$42,500		\$0	\$42,500	10+
· ·	882	Hillcrest Street	TERRIGAL	-	Hillcrest	From existing opposite HN15	1.5m wide path	Other Council Projects	750	\$187,500	2	\$4,000	\$191,500	10+
	883	Coolawin Circle	NARARA		HN26 Coolawin Circle inc 3 x kerb ramps	Penico Close (Infili)	1.5m wide path	Other Council Projects	110	\$27,500	3	\$6,000	\$33,500	10+
	884	Scenic Highway	TERRIGAL	-	opposite Tiarri Crescent	Extension of existing from HN 10 Scenic Hwy	1.5m wide path	Other Council Projects	50	\$12,500		\$0	\$12,500	10+
	885	Bounty Hill Road	MACMASTERS BEACH		Tudibaring Park, and access to MacMasters Beach	The Scenic Road to Tudibaring Park, and access to	1.5m wide path	Other Council Projects	365	\$91,250		\$0	\$91,250	10+
	886	Dalton Street	WYOMING	-	betwixt Roselands Ave, Veronica Cres, Dalton St	Through the drainage reserves	1.5m wide path	Other Council Projects	600	\$150,000		\$0	\$150,000	10+
-	887	Coogee Road	POINT CLARE	-	to the end.	Full length from Alukea Avenue	1.5m wide path	Other Council Projects	280	\$70,000		\$0	\$70,000	10+
-	888	Kincumber Crescent	DAVISTOWN		HN100 Koorabel Ave	Pine Avenue, one side	1.5m wide path	Other Council Projects	900	\$225,000		\$0	\$225,000	10+

Image: Number of an analysis of a frage methy at a frage methy at introf any analysis of a frage methy at a frage methy	Warks Phanty	Ð	Road Name	Suburb Name	PAMP Area	To	From	Description of Works	Phonty	Length	Total Length Cost	No. of Kerb Ramps		Total Cost	Year
Image Bit Description Control state in the state		889	Koorabel Avenue	COPACABANA		Full length, south side	Full length, south side	1.5m wide path	Other Council Projects	350	\$87,500		\$0	\$87,500	10+
Image Amount number and boots Concording Status Congram The angle Amount and boots Big and boots					-										10+
Image Under logan Bit logan Image and the logan<	· ·				-							1			10+
Image: Image:<	· · ·				-										10+
In Institut With All Nome Besides Faturg strains (name) Discussion					-										10+
Image: Problem Open basis Ope	· ·				woy woy										10+
int Spectra frage Open Same Face open Table Open Same Table Spectra Open Same Table Spectra </td <td>· ·</td> <td></td> <td>10+</td>	· ·														10+
Image Processor One Source Processor Description Processor De															10+
10 Stategerine Operation 1 Data with and out of the state and the								,							+
Image: Note: Note: Note: Note: Note					-										
B Owner for the constraint Fitter of the constraint Discreption 210 B1000 Constraint B1000 Constraint B1000 Constraint B1000 Constraint B1000 B10000 B1000 B10000 B10000 B10000 B10000					-										10+
Image: bit in the second second part of the sec					-										10+
· ·< ·< ·< ·< ·< ·< ·< ·< ·< ·< ·< ·< ·< ·< ·< ·< ·< ·< ·< ·<															10+
· ·	· · ·				0.000.000										10+
B Opena Chan LikeBOV Street around part of LikeBOV opena Chan The Chan Use and part opena Chan Proper B B B1000 B B10000 B B10000 B B100000 B1000000000000000000000000000000000000					Gosford										10+
B Mess Set International (Sec) Mess Set (Sec)															10+
Bit Henners had THERDA . Josta field Provide Page Bit Diff 2 14.00 Diff Diff <thdif< <="" td=""><td></td><td></td><td></td><td></td><td>-</td><td></td><td></td><td></td><td></td><td></td><td></td><td></td><td></td><td></td><td>10+</td></thdif<>					-										10+
Hor How State Proof Prescription Income and prescriprescription Incom												2			10+
HI Guillow for all control part of controlses The maje The Control Press Hold															7-10
Image: Not Varia Based Open Council Page 20 Open Council Page 20 PSC 20 PSC 20 PSC 20															10+
H3 State: S															10+
Image: No. Stetes field GLACE[BAAL To Go Grastiver Real (Clears IN) Prov. Access Boot Champel (M) Liss weight (M) Gene Count Propins (H) 117.00 S H, 200 H, 200 <th< td=""><td></td><td></td><td></td><td></td><td>Way Way</td><td>Existing at Railway Street</td><td></td><td></td><td></td><td></td><td></td><td></td><td>\$0</td><td></td><td>10+</td></th<>					Way Way	Existing at Railway Street							\$0		10+
H Transplome Testingubine		913			-							3			10+
Image: Note of the participant of the stand of		914	Terrigal Drive	TERRIGAL			From Opposite HN216	1.5m wide path	Other Council Projects	100	\$25,000	1	\$2,000	\$27,000	10+
· · Terring Drive Timular we bright strage scales also that we bright strage scales also the tradeway? 15m side part Other Council regists 300 910.00 100.00 <td>-</td> <td>915</td> <td></td> <td>POINT CLARE</td> <td>-</td> <td></td> <td>From Koolinda (south side)</td> <td>1.5m wide path</td> <td></td> <td>250</td> <td>\$62,500</td> <td>2</td> <td>\$4,000</td> <td>\$66,500</td> <td>10+</td>	-	915		POINT CLARE	-		From Koolinda (south side)	1.5m wide path		250	\$62,500	2	\$4,000	\$66,500	10+
Image: Processing sub Read FORESTIDES BEACH Image: Processing sub Read FORE State		916	Pretty Beach Road	PRETTY BEACH		To Amentities block/ car park area	From Bus stop Builing	1.5m wide path	Other Council Projects	90	\$22,500	2	\$4,000	\$26,500	10+
Image: Provide State 2007000 Control Contrel Control Control Control Control Control Contrel C		917	Terrigal Drive	TERRIGAL		Install new footpath along southern side to HN410/439	Install new footpath along southern side from HN394/397	1.5m wide path	Other Council Projects	380	\$95,000	7	\$14,000	\$109,000	10+
· ·			Forresters Beach Road	FOR RESTERS BEACH		To HN46	From HN48	1.5m wide path	Other Council Projects	50	\$12,500		\$0	\$12,500	10+
Image: Note State Derivan Street Operation Street Mark Data (State Data (S					Gosford	Install Handrall south side of Donnison Street to Albany							50		10+
81 Supplication Drive KRICLAMER . Displication Drive Body Board Drive Board Supplication Board Drive	· · ·							,				-			
N2 Charles Kay Dive TERBIOAL Develoration games Charles Kay Dive - Folgable 300m marged 15m side path Other Council Progits 300 917.00 10 917.00 100 917.00 100 917.00 100 917.00 100 917.00 100 917.00 100 917.00 100 917.00 100 917.00 100 917.00 100 917.00 100 917.00 100 <td>· · ·</td> <td></td> <td>2</td> <td></td> <td></td> <td>10+</td>	· · ·											2			10+
No. Althong Sheet EAST GOOPCRD . Studem safe from Value Sheet 1.5 make part 1.6 make part 0.400 Councel Projects 1.600 Councel															
144 Avoca Drive NKINCLAMERE - Install 2 sections forms land View Drive 1.5m wite pub Other Council Projecta 10 177.500 1 12.000 179.700 10 - 108 Willoughy Rade TERROUL - To Willoughy Redge real (will will) From State Park 1.5m wite pub Other Council Projecta 10 11.5m Willoughy Redge real (will will) 11.5m Willoughy Redge real (will will) 11.5m Willoughy Redge real (will will will will will will will wi												7			10+
106 Hildner Steet WO To Throad Annual From Main Annual 15m wide path Other Council Propeta 100 122,500 2 14.000 180,000 100 97 Del Morte Filzer CORADAMUA - Del Morte Filzer - to Canasis Steet Unit Morte Filzer - to Sayas Steet 15m wide path Other Council Propeta 150 137.500 180 337.500 17 - Mile AncoLa Dave Milotal Dave To Milotal Dave To Milotal Dave From Langingto Diver Hours add) 15m wide path Other Council Propeta 100 137.500 180 337.500 17 - Mile Cannel Cressont Milotal Dave To Milotal Dave To Milotal Dave To Milotal Dave 15m wide path Dave Council Propeta 120 17.500 17 15m wide path Dave Council Propeta 20 157.500 10 137.500 10 137.500 10 137.500 10 137.500 10 137.500 10 137.500 10 137.500 10 137.500 10					-							,			10+
198 Witsoughy Read TB Witsoughy Read To Witsoughy Read The Witsoughy Read <ththe read<="" th="" witsoughy=""></ththe>					Way Way							2			10+
97 Det More Piece COPACABANA . Det More Piece - tron Segura Strett 15m wide piel 15m More Courd Prepts 15m 15m <th< td=""><td></td><td></td><td></td><td></td><td></td><td></td><td></td><td></td><td></td><td></td><td></td><td>2</td><td></td><td></td><td>10+</td></th<>												2			10+
928 Avoca Drive AVOCA BEACH · To To Mitchel Drive Prior Lagder Drive 15m eader and optics 15m					-										7-10
989 Camel Creamed: KARD/NG · To To Muther Drive Thom Langbord Drive (horb acte) 1.5m wide path Other Counce Projects 400 910,200 51 910,200 910,					-										10+
932 Togeta Steet LIBAROW · To existing oppose McGrain Close (reset mstel) from existing optim 4 Scorer dube etty 15m wide path Other Cource Prejets 950 921 (2500) 3. 95,000 \$11,800 \$15,800 15 - 934 Avoca Dive AVOCA Div AVOCA Dive AVOCAD		929	Carnel Crescent	KARIONG		To Mitchell Drive		1.5m wide path	Other Council Projects	430	\$107,500	5	\$10,000	\$117,500	10+
133 Jims Marrial PONT CLARE 1 Istall 20m d accessible folgah access to Shawd Pab Istall 20m d accessible folgah access to Shawd Pab Istall 20m d accessible folgah access to Shawd Pab 15m wide pab Other Councl Prigets 20 95.000 1 92.000 97.000 90 - 834 Ance Righer W Ance Righer W - To Entry to To Entry to To Charles Ratinetent Village From Colopidat Barneman Road (existing) (floch side) 15m wide pab Other Councl Prigets 550 918.750 450 918.750 10 948 948.000 42 440.00 948 948.000 10 940.000 42 440.00 948 948.000 10 940.000 42 440.00 948 940.000 42 440.00 111.000 10 940.000 940.000 94 940.000 42 440.000 111.000 10 940.000 940.000 940.000 940.000 940.000 940.000 940.000 940.000 940.000 940.000 940.000 940.000 940.000 940.0000.000.000 940.0000.000.0000		930	Railway Crescent	LISAROW		To the Stairs from Barkala Street	From Railway Crescent existing path	1.5m wide path	Other Council Projects	50	\$12,500		\$0	\$12,500	10+
Hot AVICA BEACH - To Shared Path From Bans Street 115m wide path Other Counce Projects 75 518,750 16 518,750 16 - 188 The Rogeway LISACOV - To Enty to The Ochusta Retement Vilage From Opposite Sameman Road (science) (1000 H1220) 15m wide path Other Councel Projects 58 518,750 2 54,000 36 545,000 15 940,000 940,000 940,000<		932	Tuggerah Street	LISAROW		To existing opposite McGrath Close	(western side) from existing north of Soccer club entry	1.5m wide path	Other Council Projects	850	\$212,500	3	\$6,000	\$218,500	10+
194 Anoo Dive AVOCA BEACH · To Share Path From burns Street 15 mide path Other Councel Project 75 \$18,70 50 \$18,70 10 0.95 The Rojeway USADOY · To Entry to To Ociate Bareement Mode (siting) (Minkink) 15 mide path Other Councel Project 50 \$45,000 \$141,500 15 0.91 The Scenic Road MACMATERS BEACH · To Oreita Baneement Mode (siting) (Minkink) 15 mide path Other Councel Project 500 \$131,500 2 \$4,000 \$141,500 15 0.93 John Witheway Drive OpSFORD Optimity Complete Internet exiting Misring sections 15 mide path Other Councel Project 400 \$150,00 \$12,500 \$1 \$1,500 \$2 \$4,000 \$14,000 \$15,000		911	Jirrah Avenue	POINT CLARE		Install 20m of accessible footpath access to Shared Path	Install 20m of accessible footpath access from Car park	1.5m wide path	Other Council Projects	20	\$5,000	1	\$2,000	\$7,000	10+
• 935 The Ridgeway LISADOW · To Try Dr The Orchards Retirement Vilage From Opposite Banneman Road (satisfing) North state) 1.5m wide path Other Council Proping 590 5137,500 2 540,000 15m wide path Other Council Proping 590 5137,500 2 540,000 15m wide path Other Council Proping 500 5137,500 2 540,000 4 580,000 5117,500 5 510,000 4 580,000 4 580,000 5117,500 5 510,000 5112,500 5 510,000 5112,500 5 510,000 5112,500 5 510,			Avoca Drive	AVOCA BEACH		To Shared Path	From Burns Street	1.5m wide path	Other Council Projects	75	\$18,750		\$0	\$18,750	10+
98 Empty Bay Drive EMPIRE BaY To Poole Close From existing path south alls of 35000 (500 H1220) 1.5 m wide path Other Councl Prejets 550 \$137,500 2 \$4,000 \$131,500 10 937 The Scein Road MAXATERS BEACH To Gende Road (on think) The matrix Drive 005F CORD 60 and Counce 15m wide path Other Councl Prejets 440 \$160,000 4 \$80,000 \$118,000 10 938 John Withmay Drive 005F CORD Godrod Complete new toop with infill between existing Maxing sectors 15m wide path Other Councl Prejets 440 \$118,000 13 \$118,000 10 \$118,000 10 \$118,000 10 \$118,000 10 \$118,000 10 \$118,000 10 \$118,000 10 \$118,000 10 \$118,000 10 \$118,000 10 \$118,000 10 \$118,000 10 \$118,000 10 \$118,000 10 \$118,000 10 \$118,000 10 \$118,000 10 \$118,000 \$118,000 <t< td=""><td></td><td></td><td></td><td></td><td></td><td></td><td></td><td></td><td></td><td></td><td></td><td></td><td></td><td></td><td>10+</td></t<>															10+
· 937 The Senie Road MACMASTERS BEACH · To Gerda Road joint side) Prion Namaljia Dire (souch end) 1.5m wide padh Other Courcel Projekts 200 44 98,000 4 98,000 9718,000 10 - 938 John Winkeway Drive 005F0BD Gorda Complete Invices owith in Itel between existing Massing sections 1.5m wide padh Other Courcel Projekts 440 518,000 4 98,000 912,500 10 - 946 Pacific Highway YOM MIG - To HNRI 158 13 Pacific Highway From Hot30137 Angua Avenue 1.5m wide padh Other Councel Projekts 50 512,500 1 52,000 141,500 514,500 54 510,000 2 84,600 510,000 15,000 15,000 15,000 15,000 15,000 15,000 15,000 16,000 512,500 1 52,000 16,000 512,500 1 52,000 15,000 15,000 15,000 15,000 15,000 15,000 15,000 15,000 15,000 15,000 15,00												2			10+
988 John Wittensy Drive OOS FORD Goard Complete inter log with in III between existing Missing sections 15m wide path Other Councel Projects 440 518 (200) 4 98 (200) 918 (200) 4 98 (200) 918 (200) 4 98 (200) 918 (200) 15m wide path Other Councel Projects 440 518 (200) 5 \$100,000 918 (200)												4			10+
· 939 Vero Road UMIAN BEACH Way Way To Th N227 From existing path Narco Road 1.5m wide path Other Courcl Projects 450 \$11,250 5 \$10,000 \$12,500 10 - 940 Practite Highway VYYONING - To Althory Street From Hold/37 Ange Avenue 1.5m wide path Other Courcl Projects 50 \$12,500 1 \$2,000 \$131,500 2 \$4,000 \$10,000 \$12,500 1 \$2,000 \$10,000 <td></td> <td></td> <td>John Whiteway Drive</td> <td>GOSFORD</td> <td>Gosford</td> <td>Complete inner loop with in fill between existing</td> <td></td> <td>1.5m wide path</td> <td>Other Council Projects</td> <td></td> <td></td> <td>4</td> <td>\$8,000</td> <td>\$168,000</td> <td>10+</td>			John Whiteway Drive	GOSFORD	Gosford	Complete inner loop with in fill between existing		1.5m wide path	Other Council Projects			4	\$8,000	\$168,000	10+
941 Waratah Street EAST GOSFORD - To Althory Street From Existing at H025 1.5m wide path Other Councel Projects 60 915,000 2 94,000 190 10 - 942 Ward Street COSFORD Good O Te stating at H08 Prom Hold Bited 1.5m wide path Other Councel Projects 150 357,500 5 510,000 5 510,000 5 510,000 5 510,000 5 510,000 5 510,000 5 510,000 5 510,000 5 510,000 527,000 10 - 946 Bitinga Road KINCUMBER - to existing at Havke St corner From HV10 Bitinga Road 1.5m wide path Other Councel Projects 100 527,500 10 527,500 10 527,500 10 527,500 10 527,500 10 50 517,500 50 517,500 50 517,500 50 517,500 50 517,500 50 517,500 50 517,500 50 517,50		939		UMINA BEACH	Way Way					450	\$112,500	5	\$10,000	\$122,500	10+
942 Ward Street GOS/FORD Goard of To existing at H48 From Holden Street 1.5m vide path Other Council Projects 150 \$37,500 50 \$37,500 10 - 944 Ternigal Drive TERRIGAL - To Belbird Avenue Replace existing todpath from HV160 1.5m vide path Other Council Projects 600 \$200,000 5 \$10,000 \$210,000 10 - 944 Bringa Road KNCUMBER - to existing at Hawke Scorner From HV10 Binga Road 1.5m vide path Other Council Projects 610 \$27,500 \$0 \$27,500 10 - 944 Ferry Road ETTALLONG Woy Wy Existing path Prom N104 Binga Road 1.5m vide path Other Council Projects 10 \$27,500 \$0 \$27,500 \$0 \$27,500 \$0 \$27,500 \$0 \$27,500 \$0 \$27,500 \$0 \$27,500 \$0 \$27,500 \$0 \$27,500 \$0 \$27,500 \$0 \$27,500 \$0 \$27,500 \$0			Pacific Highway		-	To HN611/613 Pacific Highway	From HN30/37 Angus Avenue	1.5m wide path	Other Council Projects			1			10+
944 Tengial Drive TERRICAL - To Beltor Avenue Replace existing to bash from NH160 1.5 m vide path Other Councel Projects 800 \$200,000 5 \$10,000 \$270,000 10 - 546 Bilings Road KINCLUMBER - to be sitting at Naxies Scorer From NH10 Bilings Nade 1.5 m vide path Other Councel Projects 110 \$27,500 \$0 \$27,50					-							2			10+
946 Bilings Road KINCUMBER - to existing al Hawker St conner From HN10 Bilings Road 1.5m wide path Other Councel Projects 110 \$27,500 50 \$22,500 10 - 947 Cary Street WYOUMING - Masing Link HN15 - HN25 Massing Link HN5 - HN1 1.5m wide path Other Councel Projects 110 \$27,500 \$0 \$27,500 10 - 948 Ferry Road ETTAL.ONG Woy Way Existing path Prom Bioker Bay Road (East side) 1.5m wide path Other Councel Projects 10 \$27,500 \$0 \$27,500 10 - 949 The Scenic Road MAGMASTERS BEACH - To Ward Creacent Eastern side From Lakeride Dirve 1.5m wide path Other Councel Projects 725 \$151,550 2 \$4,000 \$100,000 1 \$2,000 \$155,250 10 - 950 Faunce Street West OOSPORD Godrod To Batley Street North Steet North side 1.5m wide path Other Councel Projects 450 \$110,000 \$1 \$2,000 <td></td> <td></td> <td></td> <td></td> <td>Gosford</td> <td></td> <td></td> <td></td> <td></td> <td></td> <td></td> <td></td> <td></td> <td></td> <td>10+</td>					Gosford										10+
- 947 Cary Street WYONING - Maining Link Hills - HN25 Maining Link HH35 - HN7 1.5m wide path Other Councl Projects 101 927, 500 10 927, 500 10 - 948 Ferry Road ETTAL-DN0 Woy Wy Exelsing path Prom Booker Bay Read (East side) 1.5m wide path Other Councel Projects 725 \$181,250 2 \$4,000 \$185,250 10 - 950 Faunce Street West GOS/FORD Godord To Batley Street North (2 sections 150m & 250m) Infli missing sectionsNorth side from Raaccourse Road 1.5m wide path Other Councel Projects 725 \$181,250 2 \$4,000 \$100,000 1 \$2,000 \$105,000 10 - 950 Faunce Street West GOS/FORD Godord To Endigat Drive North Town Tob Street (north side) 1.5m wide path Other Councel Projects 450 \$112,500 1 \$2,000 \$12,500 1 \$2,000 \$12,500 \$12,500 \$3,500,00 \$41,250 3 \$6,000 \$12,500 \$12,500 <td< td=""><td></td><td></td><td></td><td></td><td></td><td></td><td></td><td></td><td></td><td>000</td><td></td><td>5</td><td></td><td></td><td>10+</td></td<>										000		5			10+
948 Ferry Road ETTALORIG Wey Wey Existing path Ferry Boal Eastern side fay Road (East side) 1.5m wide path Other Council Projects 72 \$17,500 \$0 \$17,500 10 • 949 The Scenic Road MACMASTERS BEACH - To Warri Creacent Eastern side From Lakeside Dire 1.5m wide path Other Council Projects 72 \$17,500 2 \$4,000 \$155,000 10 • 950 Faunce Street West GOSFORD Godr On To Baley Street North (2 sections 150m & 250m) Infill missing sections - North side form Raccourse Road 1.5m wide path Other Council Projects 450 \$112,500 4 \$8,000 \$120,000 10 2,000 \$150,000 10 \$2,000 \$150,000 10 \$2,000 \$150,000 4 \$8,000 \$120,000 10 \$2,000 \$120,000 \$120,000 \$10,000 \$150,000 4 \$8,000 \$120,000 \$100,000 \$100,000 \$120,000 \$120,000 \$120,000 \$120,000 \$120,000 \$120,000 \$120,000 \$120,000 \$120															10+
949 The Scenic Road MACMASTERS BEACH To Warri Crescent Eastern side From Lakeside Drive 1.5m wide path Other Council Projects 725 \$181,250 2 \$4,000 \$185,250 10 - 950 Faunes Street West GOSFORD Goldrod To Batey Street North (2 sections 150m 4.20m) Infil missing sections. North side from Raceourse Road 1.5m wide path Other Council Projects 400 \$100,000 1 \$2,000 \$102,000 10 - 954 Anoco Drive KINCUMBER - To Joolah Road From Tita Street (north side) 1.5m wide path Other Council Projects 400 \$112,500 1 \$2,000 \$122,500 1 \$2,000 \$122,500 1 \$2,000 \$122,500 1 \$2,000 \$12,500 35 \$41,250 3 \$6,000 \$47,250 10 - 054 Parcin Erightany TO Tortigal Drive From Waith Create Road 1.5m wide path Other Council Projects 80 \$20,000 1 \$2,000 \$20 \$20 \$20					-										10+
959 Faune Street West GOSFORD Godord To Batley Street North (2 sections 150m & 250m) Infill missing sections - North side from Raceouse Road 1.5m wide path Other Council Projects 400 \$100,000 1 \$2,000 \$100,000 1 0 951 Anoca Drive KNCUMBER - To Jooiah Road From Tiba Street (north side) 1.5m wide path Other Council Projects 450 \$112,500 4 \$8,000 \$120,200 10 0 952 Belbird Avenue TERRIGAL - To Terrigal Drive From Tiba Street (north side) 1.5m wide path Other Council Projects 450 \$112,500 4 \$8,000 \$127,500 10 953 Parico Road HOLGATE - To HR23 access From Walle Tree Road 1.5m wide path Other Council Projects 160 \$20,000 11 \$2,000 \$20 \$25,000 30 \$55,000 \$20 \$26,000 \$20 \$20,000 10 \$22,000 10 \$22,000 10 \$22,000 10 \$22,000 10 <td< td=""><td>· ·</td><td></td><td></td><td></td><td>Way Way</td><td></td><td></td><td></td><td></td><td></td><td></td><td>-</td><td></td><td></td><td>10+</td></td<>	· ·				Way Way							-			10+
Prior KINCUMBER - To Joolah Road From Tilba Street (north side) 1.5m wide path Other Council Projects 450 \$11,2,50 4 \$8,000 \$120,500 10 - 952 Betlind Avenue TERRIGAL - To Terrigal Drive From Gasslands Avenue 1.5m wide path Other Council Projects 155 \$41,250 3 \$6,000 \$47,250 10 - 953 Paros Road HOLGATE - To HN23 access From Waith Terre Road 1.5m wide path Other Council Projects 280 \$55,000 \$30 \$50 \$32 \$30 \$50 \$30 \$50 \$30 \$50 \$30 \$50 \$30 \$50 \$30 \$50 \$312,500 \$4 \$40 \$47,250 100 \$35 \$35 \$30 <t< td=""><td></td><td></td><td></td><td></td><td></td><td></td><td></td><td></td><td></td><td></td><td></td><td></td><td></td><td></td><td>10+</td></t<>															10+
· 952 Beltind Avenue TERRIGAL - To Tengal Drive From Gasslands Avenue 1.5m wide path Other Council Projects 155 54.1.250 3 96.000 547.250 10 - 953 Parco Road HOLGATE - To Tengal Drive From Wath Tree Road 1.5m wide path Other Council Projects 280 54.1.250 3 96.000 547.250 10 - 954 Parcific Highway WYOMING - Parcific Highway Dougal Close by 1911 1.5m wide path Other Council Projects 80 \$20,000 1 \$2,000 \$22,000 10 - 955 Rabau Avenue UMINA BEACH Woy Way Confinued to Hotbaal Avenue Prime Name to Peth Street 1.5m wide path Other Council Projects 1400 \$350,000 24 \$48,000 \$327,000 24 \$48,000 \$279,000 7.1 - 956 Bronzewing Drive ERNA - Looping around to Hot12 From Kanta Road on were numbers were n		950	Faunce Street West	GOSFORD	Gosford	To Batley Street North (2 sections 150m & 250m)	Infill missing sections - North side from Racecourse Road	1.5m wide path	Other Council Projects	400	\$100,000	1	\$2,000	\$102,000	10+
953 Paroo Road HOLGATE - To HN23 access From Wattle Tree Road 1.5m wide path Other Council Projects 280 565,000 10 560 565,000 10 - 954 Pacific Highway WYONING - Pacific Highway Dougl Close by HV11 1.5m wide path Other Council Projects 80 \$20,000 1 \$2,000 \$22,000 10 - 955 Rabaul Avenue UNINA BEA/CH - Looping around to HM112 From Karalla Road on even number side 1.5m wide path Other Council Projects 100 \$275,000 2 \$4,000 \$279,000 7. - 956 Bronzewing Drive ERNA - Looping around to HM112 From Wangly Drive 1.5m wide path Other Council Projects 100 \$275,000 2 \$4,000 \$279,000 7. - 956 Bronzewing Drive ERNA - Looping around to HM112 From Wengly Drive 1.5m wide path Other Council Projects 100 \$275,000 2 \$4,000 \$279,000 <td>-</td> <td></td> <td>Avoca Drive</td> <td>KINCUMBER</td> <td>-</td> <td>To Joolah Road</td> <td>From Tilba Street (north side)</td> <td>1.5m wide path</td> <td>Other Council Projects</td> <td>450</td> <td>\$112,500</td> <td>4</td> <td>\$8,000</td> <td>\$120,500</td> <td>10+</td>	-		Avoca Drive	KINCUMBER	-	To Joolah Road	From Tilba Street (north side)	1.5m wide path	Other Council Projects	450	\$112,500	4	\$8,000	\$120,500	10+
954 Pacific Highway WYONING - Pacific Highway Dougal Close by 19(11) 1.5m wide path Other Council Projects 80 \$20,000 1 \$20,000 10 - 555 Rabaul Avenue UMINA BEACH Woy Woy Continued to Hobart Avenue From Lone Pine Avenue's brefts brefts brefts 1.5m wide path Other Council Projects 1400 \$320,000 24 \$48,000 \$327,000 7.7 - 566 Bronzening Drive ERINA - Looping around to HM112 From Karafa Road on even numberside 1.5m wide path Other Council Projects 1100 \$275,000 24 \$44,000 \$279,000 7.7 - 567 Privetsky Parade POINT CLARE - To Sumylie Avenue Privet Mit Vigot 1.5m wide path Other Council Projects 1100 \$275,000 24 \$44,000 \$275,000 7.4 - 567 Privetsky Parade POINT CLARE - To Sumylie Avenue Privet Mit Vigot 1.5m wide path Other Council Projects 130 \$107,500 6					-							3			10+
955 Rabus Avenue UMINA BEACH Wey Way Continued to Hobart Avenue From Lone Prine Avenue to Perh Street 1.5m vide puth Other Council Projects 1400 \$355,000 24 \$48,000 \$398,000 7. 956 Bronzewing Drive ERNA - Looping around to HN112 From Karalta Road on even number side 1.5m vide puth Other Council Projects 1100 \$275,000 2 \$4,000 \$279,000 7. - 957 Privastey Parade POINT CLARE - Looping around to HN112 From Windy Drive 1.5m vide puth Other Council Projects 1400 \$275,000 2 \$4,000 \$279,000 7. - 958 Privastey Parade POINT CLARE - To Sumyside Avenue From Windy Drive 1.5m vide puth Other Council Projects 1400 \$12,000 \$12,000 \$112 \$12,000 \$140,000 \$150,000 \$150,000 \$140,000 \$150,000 \$150,000 \$150,000 \$140,000 \$150,000 \$150,000 \$150,000 \$143,750 \$43,750 </td <td></td> <td></td> <td>Paroo Road</td> <td></td> <td>-</td> <td>To HN23 access</td> <td></td> <td>1.5m wide path</td> <td></td> <td></td> <td></td> <td></td> <td></td> <td></td> <td>10+</td>			Paroo Road		-	To HN23 access		1.5m wide path							10+
955 Rabus Avenue UMINA BEACH Wey Way Continued to Hobart Avenue From Lone Prine Avenue to Perh Street 1.5m vide puth Other Council Projects 1400 \$355,000 24 \$48,000 \$398,000 7. 956 Bronzewing Drive ERNA - Looping around to HN112 From Karalta Road on even number side 1.5m vide puth Other Council Projects 1100 \$275,000 2 \$4,000 \$279,000 7. - 957 Privastey Parade POINT CLARE - Looping around to HN112 From Windy Drive 1.5m vide puth Other Council Projects 1400 \$275,000 2 \$4,000 \$279,000 7. - 958 Privastey Parade POINT CLARE - To Sumyside Avenue From Windy Drive 1.5m vide puth Other Council Projects 1400 \$12,000 \$12,000 \$112 \$12,000 \$140,000 \$150,000 \$150,000 \$140,000 \$150,000 \$150,000 \$150,000 \$140,000 \$150,000 \$150,000 \$150,000 \$143,750 \$43,750 </td <td></td> <td></td> <td></td> <td></td> <td>-</td> <td>Pacific Highway</td> <td>Dougal Close by HN11</td> <td></td> <td>Other Council Projects</td> <td></td> <td></td> <td>1</td> <td></td> <td></td> <td>10+</td>					-	Pacific Highway	Dougal Close by HN11		Other Council Projects			1			10+
957 Priestley Parade POINT CLARE - To Surryside Avenue From Wendy Drive 1.5m wide path Other Council Projects 430 \$107,500 6 \$12,000 \$119,500 10 - 958 Kitkness Avenue NORTH GOSFORD - To Jarrett Street From #10 (west side) 1.5m wide path Other Council Projects 175 \$43,750 \$0 \$43,750 10					Woy Woy	Continued to Hobart Avenue						24			7-10
- 958 Kitkness Avenue NORTH GOSFORD - To Jarrett Street From #10 (west side) 1.5m vide path Other Council Projects 175 \$43,750 \$0 \$40 \$43,750 10				E. C. D. C.											7-10
												6			10+
- 959 Beane Street West GOSFORD Gosford From Racecourse Road To existing path at car park entry opp HN15 1.5m vide path Other Council Projects 125 \$31,250 1 \$2,000 \$33,250 10	-				-										10+
		959	Beane Street West	GOSFORD	Gosford	From Racecourse Road	To existing path at car park entry opp HN15	1.5m wide path	Other Council Projects	125	\$31,250	1	\$2,000	\$33,250	10+

Works Priority	D	Road Name	Suburb Name	PAMP Area	To	From	Description of Works	Pnorty	Length		No. of Kerb Ramps		Total Cost	Year
	960	Ilya Avenue	ERINA		Ilya Ave Car Park: Reconstruct F/P (Pavers) along	Ilya Ave Car Park: Reconstruct F/P (Pavers) along	1.5m wide path	Other Council Projects	60	\$15,000		\$0	\$15,000	10+
	961	Glenrock Parade	KOOLEWONG	-	To Melaleuca Crescent	From HN402	1.5m wide path	Other Council Projects	50	\$12,500	1	\$2,000	\$14,500	10+
-	962	Barrenjoey Road	ETTALONG	Woy Woy	To Karingi Street	From Uligandi Street	1.5m wide path	Other Council Projects	85	\$21,250	2	\$4,000	\$25,250	10+
	963	Broken Bay Road	ETTALONG	Way Way	To Barrenjoey Road	From HN 144	1.5m wide path	Other Council Projects	15	\$3,750		\$0	\$3,750	10+
	964 965	Broadview Avenue Emora Avenue	GOSFORD DAVISTOWN	Gosford	To HN4 Davistown Road	From Mann Street (north side)	1.5m wide path	Other Council Projects	50 580	\$12,500 \$145,000		\$0 \$0	\$12,500 \$145,000	10+
	965	Emora Avenue Kings Avenue	TERRIGAL	-	Davistown Road HN97	From Malinya Road (north side) HN59 (north side)	1.5m wide path 1.5m wide path	Other Council Projects Other Council Projects	225	\$145,000 \$56,250		\$0 \$0	\$145,000 \$56,250	10+
	967	McMasters Road	WOY WOY	Way Way	Blackwall Road	Lake Road southern side	1.5m wide path	Other Council Projects	360	\$90,000	5	\$10,000	\$100,000	10+
	968	Booker Bay Road	BOOKER BAY	Way Way	Biba Avenue	Opposite Flathead Road HN62	1.5m wide path	Other Council Projects	350	\$87,500	4	\$8,000	\$95,500	10+
	969	Del Rio Drive	COPACABANA		Del Monte	Pueblo Street	1.5m wide path	Other Council Projects	675	\$168,750	2	\$4,000	\$172,750	10+
	970	Empire Bay Drive	DALEYS POINT		Greenfield Road	Peridon Avenue	1.5m wide path	Other Council Projects	910	\$227,500	8	\$16.000	\$243,500	10+
	971	Turpentine Street	WYOMING		HN8 (south side)	Warrawilla Road	1.5m wide path	Other Council Projects	900	\$225,000	8	\$16,000	\$241,000	10+
	972	Kimbarra Close	KINCUMBER	-	Joalan Road	Existing near School	1.5m wide path	Other Council Projects	65	\$16,250		\$0	\$16,250	10+
	973	Alan Street	NIAGARA PARK	-	Railway Crescent	Sylvan Valley Close	1.5m wide path	Other Council Projects	1200	\$300,000	6	\$12,000	\$312,000	7-10
	974	Avoca Drive	KINCUMBER	-	Ballarok Road	Empire Bay Dr - (Replace AC path)	1.5m wide path	Other Council Projects	440	\$110,000		\$0	\$110,000	10+
	975	Beach Street	ETTALONG	Way Way	Broken Bay Road	The Esplande	1.5m wide path	Other Council Projects	70	\$17,500	4	\$8,000	\$25,500	10+
	976	Racecourse Road	GOSFORD	Gosford	Tennis Courts Car park	Pedestrian crossing west bailey Street	1.5m wide path	Other Council Projects	210	\$52,500	1	\$2,000	\$54,500	10+
-	977	Avoca Drive	KINCUMBER	-	Tilba Street	HN95	1.5m wide path	Other Council Projects	70	\$17,500		\$0	\$17,500	10+
	978	Allfield Road	WOY WOY	Woy Woy	Infill footpath to complete pedestrian link along	Infill footpath to complete pedestrian link along	1.5m wide path	Other Council Projects	60	\$15,000		\$0	\$15,000	10+
	979	Bogan Road	BOOKER BAY	Way Way	Davis Street	Booker Bay Road (west side) missing gaps	1.5m wide path	Other Council Projects	340	\$85,000	5	\$10,000	\$95,000	10+
	980	Willoughby Road	TERRIGAL		Aspen Avenue	Fairway Drive	1.5m wide path	Other Council Projects	620	\$155,000	2	\$4,000	\$159,000	10+
	981 982	Scenic Highway	TERRIGAL FORRESTERS BEACH	-	Charles Kay Drive	Avoca Drive (west side) Shared Path	1.5m wide path	Other Council Projects	2800	\$700,000 \$55,000		\$0 \$0	\$700,000 \$55,000	7-10
	982	Kalakau Avenue	FORRESTERS BEACH	Gosford	Opposite HN79 Manns Road	HN4 South Scenic Road	1.5m wide path 1.5m wide path	Other Council Projects	220	\$55,000 \$165,000		\$0	\$165,000	10+
	983	Showground Road The Round Drive	AVOCA BEACH	Gostord	Manns Road Northern end School Boundary	Existing path at Skate Park (east side) Widen footpath in kiss-and-drop zone	1.5m wide path 1.5m wide path	Other Council Projects Other Council Projects	40	\$165,000		\$0 \$0	\$165,000 \$10,000	10+
	985	Hanian Street	NARARA	-	HN11	HN1 missing path	1.5m wide path	Other Council Projects	20	\$5,000		\$0	\$5,000	10+
	986	Terrigal Drive	TERRIGAL		HN256/442	East Mobbs Road (south side)	1.5m wide path	Other Council Projects	250	\$62,500	1	\$2,000	\$64,500	10+
	987	Racecourse Road	WEST GOSFORD	Gosford	Garnett Adcock Park Shared Path	Central Coast Highway (east side) south to	1.5m wide path	Other Council Projects	100	\$25.000	1	\$2,000	\$27,000	10+
	98.8	Aldinga Drive	WAMBERAL	-	Existing path at HN29	HN67	1.5m wide path	Other Council Projects	300	\$75,000		\$0	\$75,000	10+
	989	Althorp Street	EAST GOSFORD		Coburg Street	Brougham Street (infill)	1.5m wide path	Other Council Projects	320	\$80,000		\$0	\$80,000	10+
	990	Hobart Avenue	UMINA BEACH	Way Way	Existing path end of Cul-de-sac	Ocean Beach Road	1.5m wide path	Other Council Projects	90	\$22,500		\$0	\$22,500	10+
	991	Barrenjoey Road	ETTALONG	Way Way	West Street	Uligandi infil to	1.5m wide path	Other Council Projects	950	\$237,500		\$0	\$237,500	10+
	992	Scenic Highway	TERRIGAL	-	Ash Street	Tiarri Crescent	1.5m wide path	Other Council Projects	380	\$95,000	2	\$4,000	\$99,000	10+
-	993	Narara Valley Drive	NARARA	-	Deane Street	Manns Road	1.5m wide path	Other Council Projects	500	\$125,000		\$0	\$125,000	10+
	994	Havenview Road	TERRIGAL		Extend existing footpath on south side and install	Extend existing footpath on south side and install	1.5m wide path	Other Council Projects	15	\$3,750		\$0	\$3,750	10+
	996	Glenrock Parade	TASCOTT	-	Opposite Murrumbooele Place	Opposite HN256	1.5m wide path	Other Council Projects	930	\$232,500		\$0	\$232,500	10+
	997	Cape Street North	GOSFORD	Gosford	Existing path Adj HN23	Sinclair Street	1.5m wide path	Other Council Projects	55	\$13,750	1	\$2,000	\$15,750	10+
-	998	Kurrawyba Avenue	TERRIGAL	-	South Missing 2 sections 15m & 60m	North Missing 2 sections 50m & 75m	1.5m wide path	Other Council Projects	200	\$50,000		\$0	\$50,000	10+
	999	Ocean View Drive	WAMBERAL	-	Prince Street	Lumeah Avenue	1.5m wide path	Other Council Projects	60	\$15,000	1	\$2,000	\$17,000	10+
	1000	Augusta Street	UMINA BEACH WYOMING	Way Way	West Street	The Esplanade	1.5m wide path	Other Council Projects	150	\$37,500	2	\$4,000	\$41,500	10+
	1001	Maidens Brush Road		-	Remove and replace	Maidens Brush Road - Fronting HN180 (Henry	1.5m wide path	Other Council Projects		\$100,000		\$0	\$100,000	10+
	1002	Barrenjoey Road Glenrock Parade	ETTALONG KOOLEWONG	Woy Woy	Karingi Street HN219	Bourke Road	1.5m wide path	Other Council Projects	85	\$21,250 \$165.000		\$0 \$2,000	\$21,250 \$167,000	10+
	1003	Narara Valley Drive	NARARA	-	HN219 HN63	Opposite HN252 Yurunga Avenue	1.5m wide path 1.5m wide path	Other Council Projects Other Council Projects	210	\$165,000	1	\$2,000	\$167,000	10+
	1004	Ena Street	TERRIGAL		HN17 to	HN1 at Terrigal Drive (infil) northern side	1.5m wide path	Other Council Projects	110	\$27,500	,	\$2,000	\$27,500	10+
	1005	Sydney Avenue	UMINA BEACH	Woy Woy	HN66 Existing path	HNS4 Existing path	1.5m wide path	Other Council Projects	100	\$25,000		\$0	\$25,000	10+
	1007	The Scenic Road	MACMASTERS BEACH		Ocean Drive	Namatira Drive (south end)	1.5m wide path	Other Council Projects	150	\$37,500	3	\$6,000	\$43,500	10+
	1008	Hanlan Street South	NARARA		Fountains Road	HN13 Existing	1.5m wide path	Other Council Projects	165	\$41,250	1	\$2,000	\$43,250	10+
	1009	Araluen Drive	HARDYS BAY		HN186	HN40	1.5m wide path	Other Council Projects	1000	\$250,000	4	\$8,000	\$258,000	7-10
-	1010	Hillcrest Street	TERRIGAL	-	HN45 Ena Street. northern side. Around the bend	From existing opposite HN15 Hillcrest Street	1.5m wide path	Other Council Projects	130	\$32,500		\$0	\$32,500	10+
-	1011	Paton Street	WOY WOY	Woy Woy	Chariton Street	Rawson Road	1.5m wide path	Other Council Projects	775	\$193,750	4	\$8,000	\$201,750	10+
-	1012	Hawke Street	KINCUMBER	-	Missing section from HN2c Hawke Street	to existing path at Cochrone Street footbridge	1.5m wide path	Other Council Projects	100	\$25,000		\$0	\$25,000	10+
	1013	Day Street	WYOMING	~	Renwick Street	Kinarra Avenue	1.5m wide path	Other Council Projects	220	\$55,000	2	\$4,000	\$59,000	10+
-	1014	Bundara Avenue	WAMBERAL	-	Lake View Road	Existing path Adj HN2 Arila Avenue	1.5m wide path	Other Council Projects	130	\$32,500	4	\$8,000	\$40,500	10+
	1015	Mittara Road	TERRIGAL	-	HN34	HN23 connect road	1.5m wide path	Other Council Projects	300	\$75,000		\$0	\$75,000	10+
	1016	White Street	EAST GOSFORD	-	Henry Parry Drive	Central Coast Highway (west side)	1.5m wide path	Other Council Projects	190	\$47,500		\$0	\$47,500	10+
· ·	1017	Manns Road Stone Place	WEST GOSFORD MACMASTERS BEACH	-	Full length, From Existing at Stockyard Place	Wananda Road Stone Place	1.5m wide path 1.5m wide path	Other Council Projects Other Council Projects	2850 80	\$712,500 \$20,000		\$0 \$0	\$712,500 \$20,000	7-10
	1018	Stone Place Veron Road	UMINA BEACH	Wax Wax	Tungama Parade HN187/185	Stone Place Between to rear			50	\$20,000 \$12,500		\$0	\$20,000 \$12,500	10+
	1019	Pacific Highway	UMINA BEACH WYOMING	Way Way	Pacific Highway	Between to rear HN20/21 kimpton Place	1.5m wide path 1.5m wide path	Other Council Projects Other Council Projects	40	\$12,500 \$10,000		\$0 \$0	\$12,500 \$10.000	10+
	1020	Pacific Highway Pacific Highway	WYOMING		HNS97/595	HN8/7 Hamish Crescent	1.5m wide path	Other Council Projects	65	\$16,250		\$0	\$16,250	10+
	1021	Ocean View Drive	WAMBERAL	-	HN182 existing path	Lucinda Avenue	1.5m wide path	Other Council Projects	55	\$13,750	1	\$2,000	\$15,750	10+
	1023	Robin Crescent	WOY WOY	Woy Woy	Victoria Road	North Burge Road (south side)	1.5m wide path	Other Council Projects	640	\$160.000	1	\$2,000	\$162,000	10+
	102.5	Scott Street	POINT CLARE		HN36 End of road	Brisbane Water Drive	1.5m wide path	Other Council Projects	320	\$80,000		\$2,000	\$80.000	10+
	1025	Deane Street	NARARA		HN46a/48	Leech Close	1.5m wide path	Other Council Projects	80	\$20,000		\$0	\$20,000	10+
	1026	Amold Crescent	TERRIGAL	-	HN13/ 18	HN16/ 18 Cheryl Close	1.5m wide path	Other Council Projects	80	\$20,000		\$0	\$20,000	10+
	1027	Telopea Street	BOOKER BAY	Woy Woy	Booker Bay Road	HN6	1.5m wide path	Other Council Projects	300	\$75,000		\$0	\$75,000	10+
-	1028	Lilli Pilli Street	DAVISTOWN	-	HN47 Pine Avenue	Dilgara Avenue	1.5m wide path	Other Council Projects	280	\$70,000		\$0	\$70,000	10+
-	1029	Lake Shore Drive	NORTH AVOCA	-	Gulgong Road	Bradleys Road	1.5m wide path	Other Council Projects	960	\$240,000		\$0	\$240,000	10+

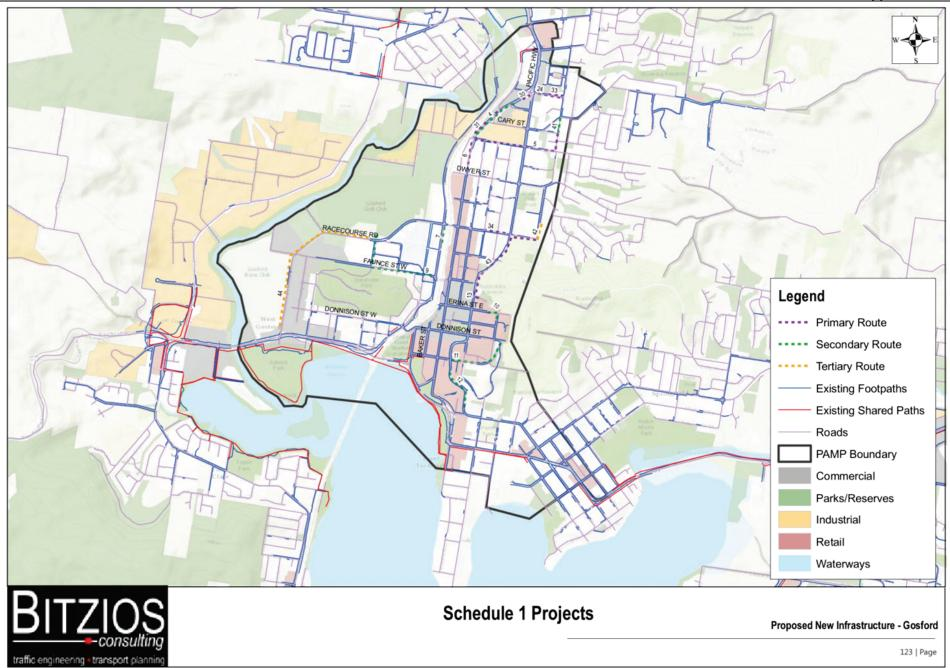
Works Phoney	1030	Road Name Renwick Street	Suburb Name WYOMING	PAMP Area	To Pacific Highway	Film Parkhil Road	Description of Works 1.5m wide path	Pitority Other Council Projects	Length 185	Total Length Cost \$46,250	No. of Kerb Ramps	s Kerb Ramp Cost so	Total Cost \$46,250	Year 10+
· · ·	1031	Carrington Street	NARARA		Existing path at School	HN80 existing path (missing section)	1.5m wide path	Other Council Projects	325	\$81,250		\$0	\$81,250	10+
	1032	Coburg Street	EAST GOSFORD		Lushington Street (west side)	Wells Street	1.5m wide path	Other Council Projects	155	\$38,750		\$0	\$38,750	10+
	1033	Dunmore Street	BLACKWALL	Woy Woy	From McMasters Rd - Full length, east side	Wyalong Road	1.5m wide path	Other Council Projects	260	\$65.000		\$0	\$65,000	10+
	1034	Wyoming Street	BLACKWALL	Woy Woy	Blackwall Road - Full length northern side	Dunmore Street	1.5m wide path	Other Council Projects	200	\$50,000		50	\$50,000	10+
	1035	Glenrock Parade	KOOLEWONG	-	From Koolewong Railway Station	to Mowarra Close - eastern side	1.5m wide path	Other Council Projects	300	\$75.000		\$0	\$75,000	10+
	1036	Russell Street	EAST GOSFORD		From Althorp	HN27- northern side	1.5m wide path	Other Council Projects	250	\$62.500		\$0	\$62,500	10+
	1037	Davistown Road	DAVISTOWN		Missing Link HN81 to	existing outside Aloura Waters Retirement Village	1.5m wide path	Other Council Projects	30	\$7,500		\$0	\$7,500	10+
	1038	Mangrove Road	NARARA	-	Narara Valley Drive	towards Driftwood Ave	1.5m wide path	Other Council Projects	600	\$150,000		\$0	\$150,000	10+
	1039	Farnell Road	WOY WOY	Woy Woy	Blackwall Road acrioss Burge Road	Waterfront inc Kerb Ramps	1.5m wide path	Other Council Projects	280	\$70,000	2	\$4,000	\$74,000	10+
	1040	Fassifern Street	ETTALONG	Way Way	Intersection with Memorial Ave east inc Kerb Ramp	for 30m	1.5m wide path	Other Council Projects	30	\$7,500		\$0	\$7,500	10+
	1041	Steyne Road	SARATOGA		HN43 Steyne Rd fro access to waterfront	In front of HN41 from HN39 Steyne Rd	1.5m wide path	Other Council Projects	90	\$22,500		\$0	\$22,500	10+
	1042	Blue Bell Drive	WAMBERAL		Pitt Road	Wairakei Rd inc Matawai Avenue prob East side	1.5m wide path	Other Council Projects	400	\$100,000		\$0	\$100,000	10+
-	1043	Mara Close	MOONEY MOONEY	-	From Point Road, full length.	From Point Road, full length.	1.5m wide path	Other Council Projects	135	\$33,750		\$0	\$33,750	10+
	1044	Baralga Close	NIAGARA PARK	-	Full length, one side only, approx 165m	Full length, one side only, approx 165m	1.5m wide path	Other Council Projects	165	\$41,250		\$0	\$41,250	10+
	1045	Woy Woy Road	HORSFIELD BAY		Access between Culgoa Rd	Horsfield Rd inc K&G, retaining walls, drainage, Ramps,	1.5m wide path	Other Council Projects	120	\$30,000	2	\$4,000	\$34,000	10+
		The Scenic Road	KILLCARE		From Putty Beach Dr	to Beach Dr, southern side only inc K&G (ref	1.5m wide path	Other Council Projects	50	\$12,500		\$0	\$12,500	10+
	1046	North Crescent	NORTH GOSFORD	-	From Glennie Street to	RC.KI.0046.01)	1.5m wide path	1	150	\$37.500			\$37,500	
· · ·	1047	Paim Street	ETTALONG	Marchine -	From Glennie Street to Infill on northern side between Springwood St	Oakglen Rd		Other Council Projects	350	\$37,500		\$0	\$37,500	10+
· ·				Woy Woy	Infill on northern side between Springwood St Infill - Connect existing in two sections inc Kerb Ramps,	Barrenjoey Rd exc K&G	1.5m wide path	Other Council Projects				\$0	40.7000	
-	1049	Terrigal Drive	ERINA	-	HN373	to HN359 & Adjacent to HN341	1.5m wide path	Other Council Projects	275	\$68,750	2	\$4,000	\$72,750	10+
	1050	South Street	UMINA BEACH	Woy Woy	In fill eastern side four sections.	In fill eastern side four sections.	1.5m wide path	Other Council Projects	165	\$41,250		\$0	\$41,250	10+
-	1051	Cheero Point Road	CHEERO POINT	-	From intersection with Pac Hwy to end	Full length - Shared Path	1.5m wide path	Other Council Projects	930	\$232,500		\$0	\$232,500	10+
-	1052	Greenfield Road	EMPIRE BAY	-	Completion eastern side from Empire Bay Drive to Rosella Rd & HN52 to	Rickard Road	1.5m wide path	Other Council Projects	440	\$110,000		\$0	\$110,000	10+
	1053	Point Road	MOONEY MOONEY		From intersection with Pac Hwy	Full length, both sides	1.5m wide path	Other Council Projects	600	\$150.000	<u> </u>	\$0	\$150.000	10+
	1054	Davistown Road	DAVISTOWN		western side from HN6	South to carpark in reserve Central Wharf	1.5m wide path	Other Council Projects	90	\$22,500		\$0	\$22,500	10+
	1055	Masons Parade	POINT FREDERICK		infill outside HN49	Infill outside HN49	1.5m wide path	Other Council Projects	10	\$2,500		\$0	\$2,500	10+
-	1056	Algona Avenue	KINCUMBER		Seabreeze Avenue	Full length, either side, from Avoca Drive to	1.5m wide path	Other Council Projects	325	\$81,250		\$0	\$81,250	10+
	1057	Tall Timbers Road	WAMBERAL	-	to CC Hwy inc stairs	Tall Timbers Rd between HN26 & HN28	1.5m wide path	Other Council Projects	40	\$10,000		\$0	\$10,000	10+
	1058	Hills Street	GOSFORD	Gosford	Lindsay St	Fill in missing segments on eastern side from Dwyer St	1.5m wide path	Other Council Projects	105	\$26,250		\$0	\$26,250	10+
	1059	Eulalia Avenue	POINT FREDERICK		Eulalia Avenue	Missing link from north to south sections	1.5m wide path	Other Council Projects	30	\$7,500		\$0	\$7,500	10+
	1060	Clarence Road	SPRINGFIELD		to Digny Rd inc K&G and drainage - Full length	from end of existing at bottom of the hill eastern side	1.5m wide path	Other Council Projects	450	\$112,500		\$0	\$112,500	10+
-	1061	Henry Parry Drive	GOSFORD	Gosford	and HN68 to meet current standards	Replace/reconstruct existing on eastern side from	1.5m wide path	Other Council Projects	410	\$102,500		\$0	\$102,500	10+
	1062	Karina Drive	NARARA		Full length, one side only	Georgiana Terrace Full length, one side only	1.5m wide path	Other Council Projects	840	\$210,000		\$0	\$210,000	10+
		Patonga Drive	PATONGA		HN15 (beachfront reserve) Along Patonga Dr entirely	From HN51	1.5m wide path	Other Council Projects	565	\$141,250		\$0	\$141,250	10+
	1063				(565m)or to HN20 then stairs and through Oval (485m)									
	1064	Hills Street	GOSFORD	Gosford	HN107	HN81 Eastern side	1.5m wide path	Other Council Projects	190	\$47,500		\$0	\$47,500	10+
	1065	Adelaide Avenue Stevne Road	UMINA BEACH SARATOGA	Way Way	Sydney Avenue - Complete each side to opp Willaroo Rd, may inc retaining wall for majority	Full length, either side, Fitzroy Street South side from HN82	1.5m wide path 1.5m wide path	Other Council Projects Other Council Projects	650 460	\$162,500 \$115,000	4	\$0 \$8,000	\$162,500 \$123,000	10+
	1066	Bourbon Street	WYOMING	-	to opp viriaroo Rd, may inc retaining wall for majority to Day St (next to 58a Bourbon)	Through access from Bourbon St	1.5m wide path	Other Council Projects	460	\$15,000		\$8,000	\$123,000	10+
					adjacent to HN1a Ballorok Rd inc Avoca Drive and some			· · · · · ·						<u> </u>
-	1068	Brennan Avenue (North)	KINCUMBER	-	drainage	HN17 Brennan Ave (western side) to	1.5m wide path	Other Council Projects	270	\$67,500		\$0	\$67,500	10+
	1069	Brisbane Water Drive	WEST GOSFORD	-	HN274	Coorumbine Creek north to	1.5m wide path	Other Council Projects	135	\$33,750		\$0	\$33,750	10+
-	1070	Avoca Drive	AVOCA BEACH	-	to The Round Drive, southern side.	Hillside Drive	1.5m wide path	Other Council Projects	920	\$230,000		\$0	\$230,000	10+
	1071	Railway Street	WOY WOY	Woy Woy	HN110 on north western side	Infill between existing from HN152	1.5m wide path	Other Council Projects	350	\$87,500		\$0	\$87,500	10+
	1072	Kildare Street	BENSVILLE	-	Kallaroo Road	Eastern side HN32	1.5m wide path	Other Council Projects	275	\$68,750		\$0	\$68,750	10+
	1073	School Street Beachcomber Parade	KINCUMBER NORTH AVOCA	-	School St.	Pave unpaved area from Avoca Dr	1.5m wide path	Other Council Projects	55 420	\$13,750 \$105,000		\$0	\$13,750 \$105.000	10+
	1074	Beachcomber Parade Maliwa Road	NORTH AVOCA NARARA	-	Lake Shore Dr to Jirrang Road inc kerb ramps at school crossing	Full length - Bradleys Rd Manns Road northem side.	1.5m wide path 1.5m wide path	Other Council Projects Other Council Projects	420	\$105,000	2	\$0	\$105,000 \$59,000	10+
	1075	The Esplanade	ETTALONG	- Woy Woy	to arrang Hoad inc kerb ramps at school crossing Bangalow Street	Beach Street Western side	1.5m wide path 1.5m wide path	Other Council Projects	220	\$55,000	<u> </u>	\$4,000	\$59,000	10+
	1076	Watership Downs Close	TERRIGAL	noynoy	via Watership Downs Close & Duffys Road	Link Charles Kay Drive to Terrigal BMX track via	1.5m wide path	Other Council Projects	650	\$162,500		\$0	\$162,500	10+
					intersection with The Ridgeway, one side only inc K&G,									+
	1078	MacDonalds Road	LISAROW	-	drainage, property aguisition	From existing at school	1.5m wide path	Other Council Projects	1000	\$250,000		\$0	\$250,000	10+
	1079	Flathead Road	ETTALONG	Way Way	North and South	Infill Footpath - Various sections	1.5m wide path	Other Council Projects	420	\$105,000		\$0	\$105,000	10+
· · ·	1080	Pratiey Street	WOY WOY	Woy Woy	HN26,	Missing Link - HN 24	1.5m wide path	Other Council Projects	30	\$7,500		\$0	\$7,500	10+
	1081	Albany Street Moro Close	EAST GOSFORD KINCUMBER	Gosford	Duke Street eastern side and complete on western side	Infil from York Street southwards Remove and replace place existing	1.5m wide path 1.5m wide path	Other Council Projects	100	\$25,000 \$27,500		\$0 \$0	\$25,000 \$27,500	10+
	1082	Moro Close Milyerra Road	KINCUMBER		Cnr of Woy Woy Rd		1.5m wide path 1.5m wide path	Other Council Projects Other Council Projects	30	\$27,500		\$0 \$0	\$27,500	10+
	1083	Milyerra Road Goonak Parade	NARARA		Cnr of Woy Woy Rd to cater for pedestrians & Railcorp vehicles 100m x 3m	Realignment of footpath outside Kindergarten Enhance existing vehicular access track	1.5m wide path 1.5m wide path	Other Council Projects Other Council Projects	100	\$7,500	<u> </u>	50	\$7,500 \$25,000	10+
	1085	Onslow Avenue	WOY WOY	Way Way	Erina Avenue either side	Veron Road	1.5m wide path	Other Council Projects	620	\$155.000		\$0	\$155,000	10+
	1085	Pacific Avenue	ETTALONG	Woy Woy	near H31 & H32 both sides 80m each	Extension from back of shops to end of kerb	1.5m wide path	Other Council Projects	160	\$40,000	-	\$0	\$40,000	10+
	1087	The Esplanade	UMINA BEACH	Woy Woy	Plus 3 Kerb Ramps	Augusta Street east for 150m North side for 80m	1.5m wide path	Other Council Projects	230	\$57,500	3	\$6,000	\$63,500	10+
	1088	Kingsview Drive	UMINA BEACH	Way Way	The Palisade max grade 20%	Carpenter St	1.5m wide path	Other Council Projects	700	\$175,000		\$0	\$175,000	10+
	1089	Glenrock Parade	KOOLEWONG	-	Koolewong Railway Station level crossing	Berala Avenue	1.5m wide path	Other Council Projects	390	\$97,500		\$0	\$97,500	10+
-	1090	Berrys Head Road	NARARA	-	to Cul de Sac on both sides	Full length from Pacific Hwy	1.5m wide path	Other Council Projects	2400	\$600,000		\$0	\$600,000	7-10
-	1091	Gerda Road	MACMASTERS BEACH	-	Marine Parade	From Road through Benavie Res	1.5m wide path	Other Council Projects	130	\$32,500		\$0	\$32,500	10+
-	1092	Picnic Parade	ETTALONG	Way Way	Maitland Bay Drive	Northern end infill, eastern side from Flathead Road	1.5m wide path	Other Council Projects	140	\$35,000		\$0	\$35,000	10+

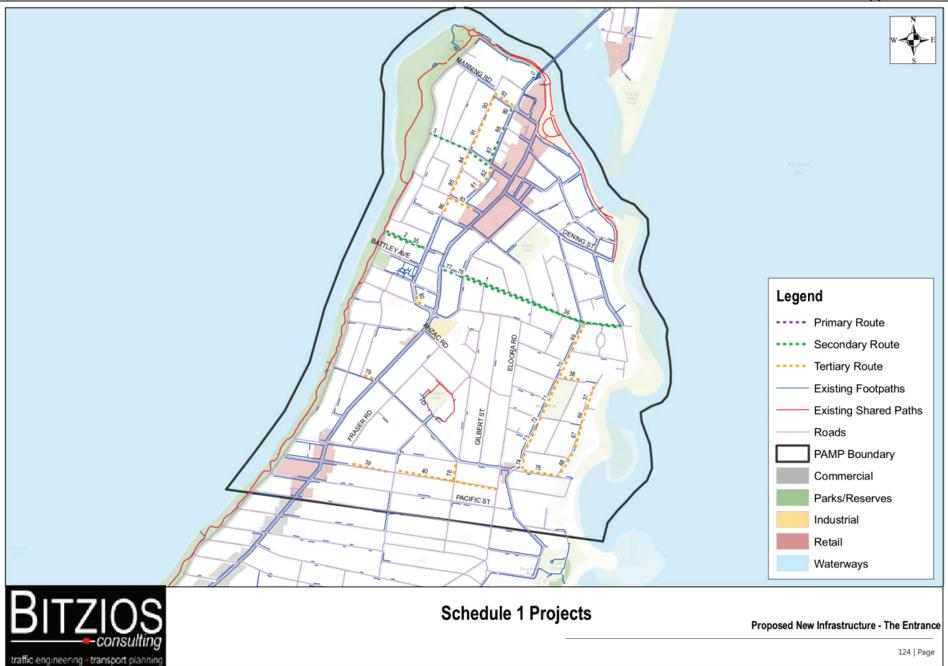
Works Phonity	D	Road Name	Suburb Name	PAMP Area	То	From	Description of Works	Phority	Length	Total Length Cost	No. of Kerb Ramps	Kerb Ramp Cost	Total Cost	Year
	1093	Hiltop Road	WAMBERAL		McGee Avenue	Plymouth Drive	1.5m wide path	Other Council Projects	650	\$162,500		\$0	\$162,500	10+
	1094	North Burge Road	WOY WOY	Way Way	North Burge Road Footpath Construction.	North Burge Road Footpath Construction - Full length	1.5m wide path	Other Council Projects	600	\$150,000		\$0	\$150,000	10+
-	1095	Veron Road	WOY WOY	Way Way	Hillview Street, north side.	Ocean Beach Road	1.5m wide path	Other Council Projects	1160	\$290,000		\$0	\$290,000	7-10
-	1096	Young Street	WEST GOSFORD	Gosford	Donnison Street West - eastern side	Faunce Street West	1.5m wide path	Other Council Projects	440	\$110,000		\$0	\$110,000	10+
	1097	Heath Road	PRETTY BEACH		HN110. Including approx 100m2 of retaining wall	HN148	1.5m wide path	Other Council Projects	180	\$45,000		\$0	\$45,000	10+
	1098	Showground Road	NARARA	Gosford	30m south of Maliwa Rd centreline /overflow car park	Model Train Club driveway entrance opp HN176 southwards	1.5m wide path	Other Council Projects	90	\$22,500		\$0	\$22,500	10+
-	1099	Manns Road	NARARA		Dell Road - retaining regd in locations up to 800sgm	Narara Creek Road western side.	1.5m wide path	Other Council Projects	750	\$187,500		\$0	\$187,500	10+
-	1100	Ourimbah Street	LISAROW		Lisarow Street	Pacific Highway Southern side, to	1.5m wide path	Other Council Projects	75	\$18,750		\$0	\$18,750	10+
	1101	Glennie Street	NORTH GOSFORD	Gosford	Henry Parry Dr, southern side	In fill from Pacific Highway	1.5m wide path	Other Council Projects	230	\$57,500		\$0	\$57,500	10+
-	1102	Bullion Street	UMINA BEACH	Way Way	Wellington St& around to Trafalgar Ave	InFill from H6	1.5m wide path	Other Council Projects	170	\$42,500		\$0	\$42,500	10+
	1103	Kurrawa Avenue	POINT CLARE		Western side to existing underpass inc 4 x kerb ramps & crossing/refuge	From Alukea Avenue, eastern side crossing to	1.5m wide path	Other Council Projects	160	\$40,000	6	\$12,000	\$52,000	10+
	1104	Avoca Drive	KINCUMBER		to entrance of Uniting Church.	Remove & realign existing path to school boundary from Avoca Drive entrance	1.5m wide path	Other Council Projects	150	\$37,500		\$0	\$37,500	10+
	1105	Wellington Street	UMINA BEACH	Woy Woy	In fill missing links on northern side	In fill missing links on northern side	1.5m wide path	Other Council Projects	280	\$70,000		\$0	\$70,000	10+
-	1106	Caroline Street	EAST GOSFORD		Webb Street	Victoria Street	1.5m wide path	Other Council Projects	230	\$57,500		\$0	\$57,500	10+
-	1107	Washington Avenue	NIAGARA PARK	-	HN9, north side	Delaware Road	1.5m wide path	Other Council Projects	255	\$63,750		\$0	\$63,750	10+
	1108	Nagari Road	WOY WOY	Woy Woy	to existing at HN286 Railway Street	Full length from Dillons Track (Woy Woy Landfill)	1.5m wide path	Other Council Projects	1500	\$375,000		\$0	\$375,000	7-10
-	1109	Davis Street	BOOKER BAY	Way Way	Booker Bay Rd to Booker Bay Rd	Full length	1.5m wide path	Other Council Projects	450	\$112,500		\$0	\$112,500	10+
	1110	Narrawa Avenue	ERINA		to existing on CC Hwy outside HN277 The Entrance Rd	Southern Side from HN39a	1.5m wide path	Other Council Projects	256	\$64,000		\$0	\$64,000	10+
-	1111	Blue Wren Close	GREEN POINT	-	Dead end. Full length	Sandpiper Place	1.5m wide path	Other Council Projects	90	\$22,500		\$0	\$22,500	10+
-	1112	Excelsior Street	LISAROW	-	Railway Crescent	Cambourn Dr	1.5m wide path	Other Council Projects	450	\$112,500		\$0	\$112,500	10+
	1113	Tom Close	LISAROW		to cul de sac - either side	Full length from Pemberton Boulevarde	1.5m wide path	Other Council Projects	135	\$33,750		\$0	\$33,750	10+
-	1114	Ocean View Drive	WAMBERAL	-	to HN97	Infill from HN27	1.5m wide path	Other Council Projects	600	\$150,000		\$0	\$150,000	10+

Central Coast Pedestrian Access and Mobility Plan

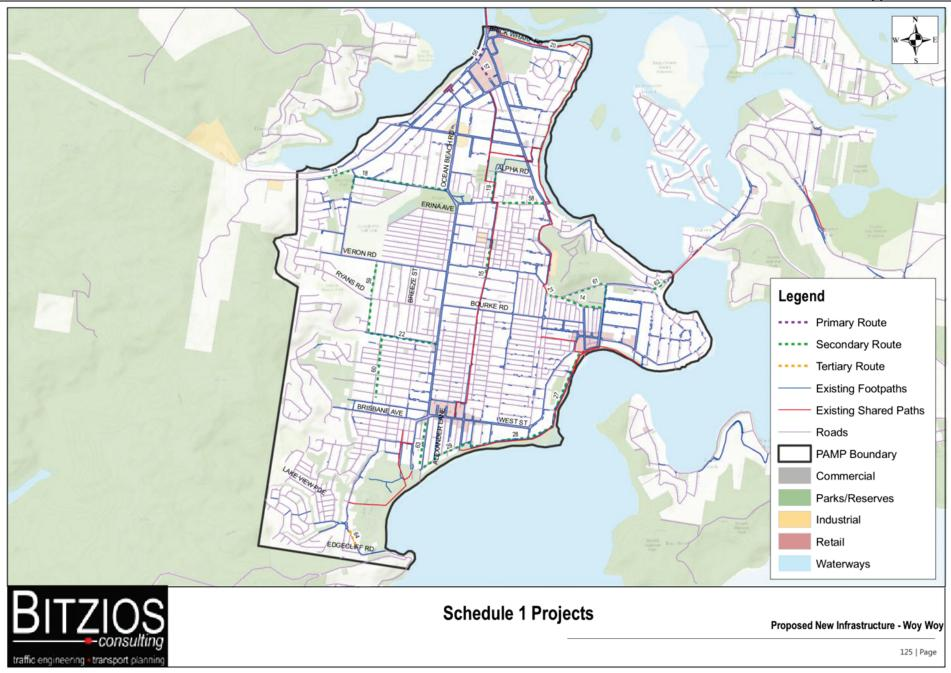
Appendix B: Proposed new infrastructure location Maps

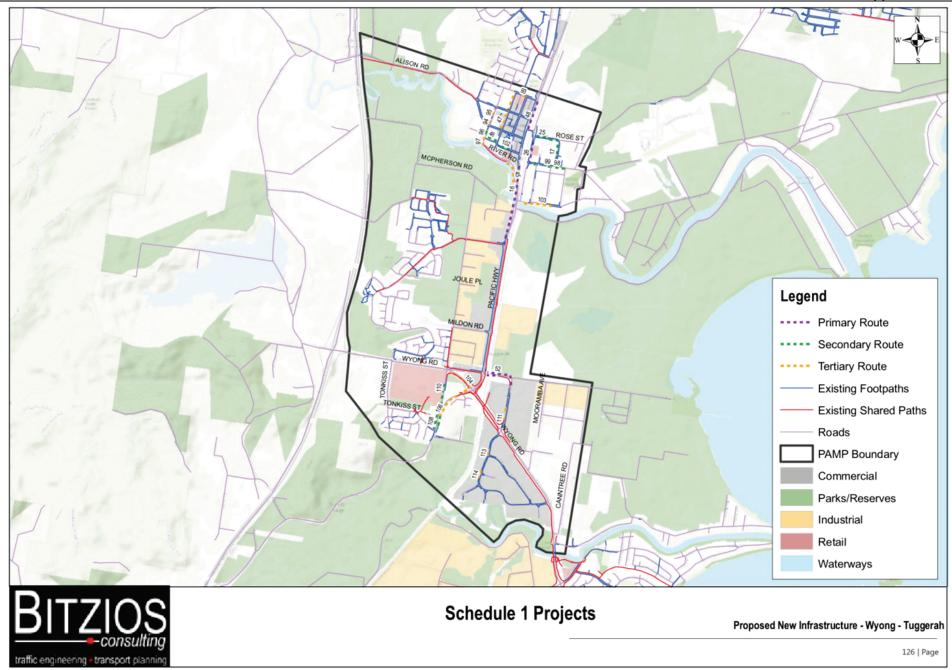
122 | Page

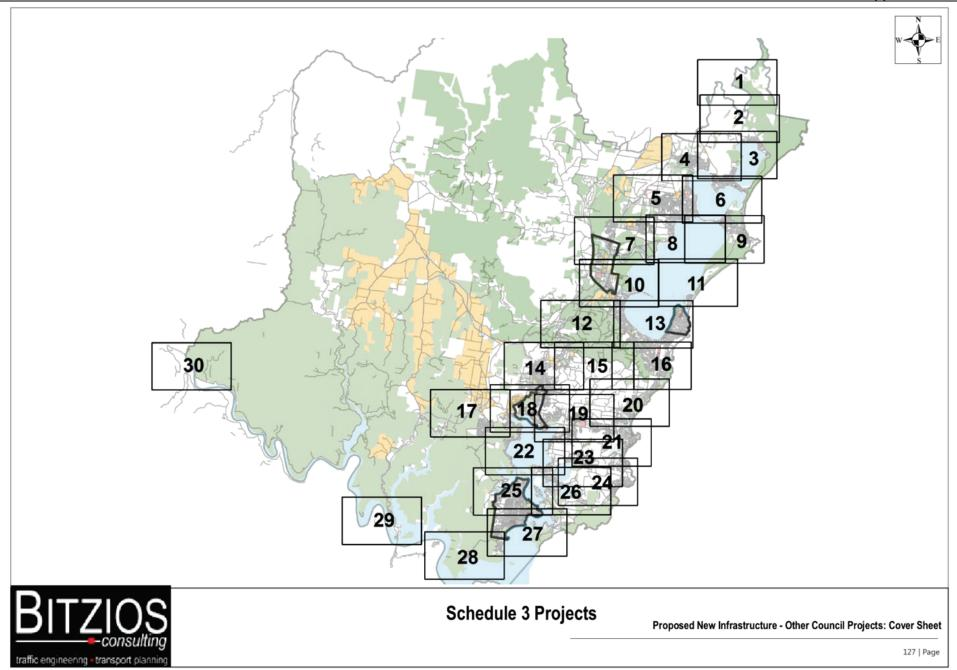


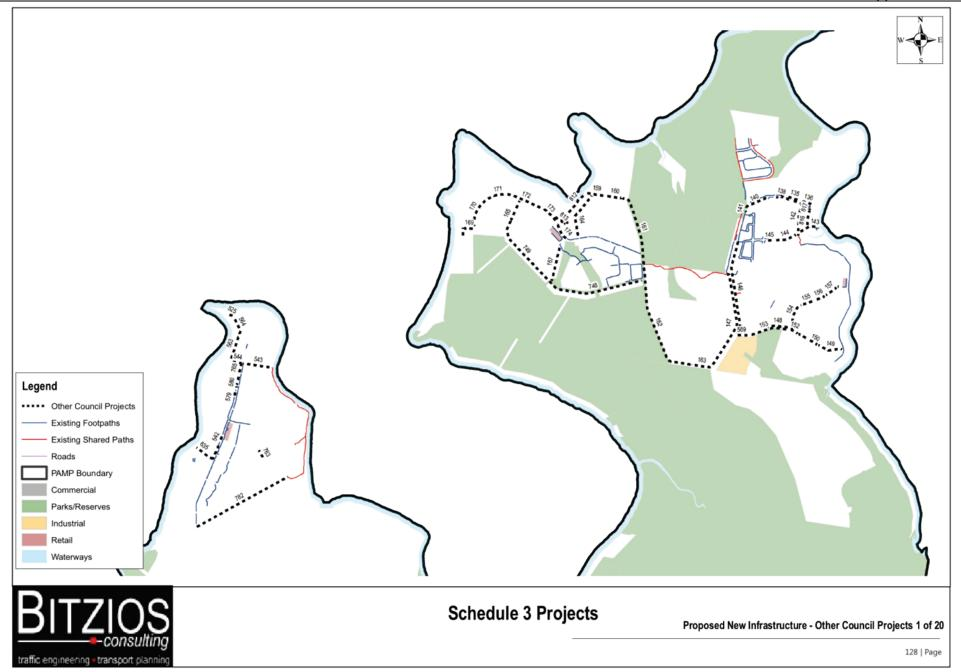


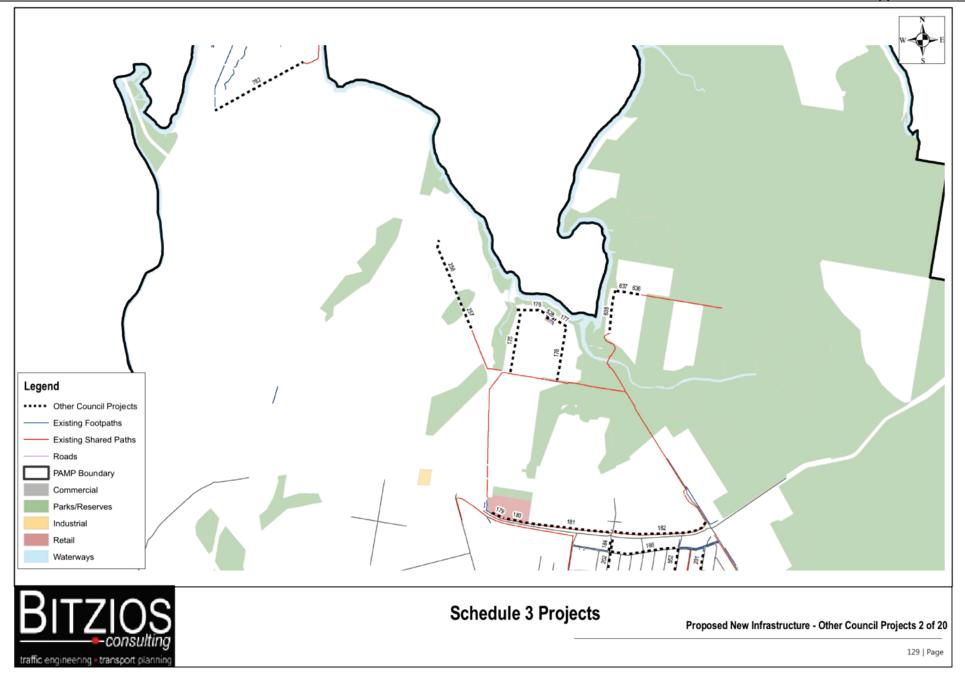
Attachment 4

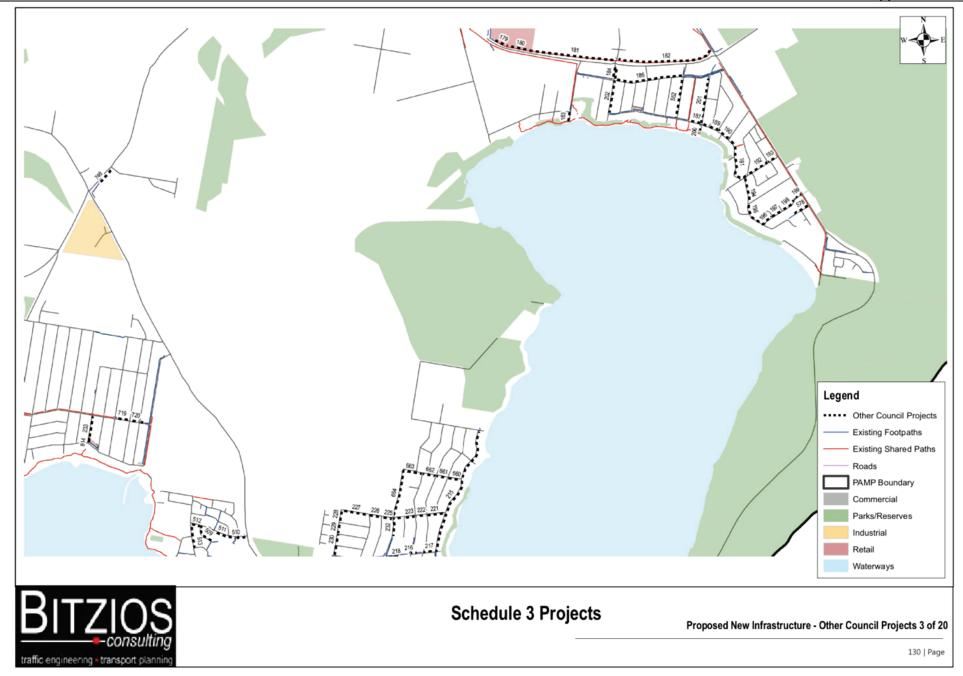


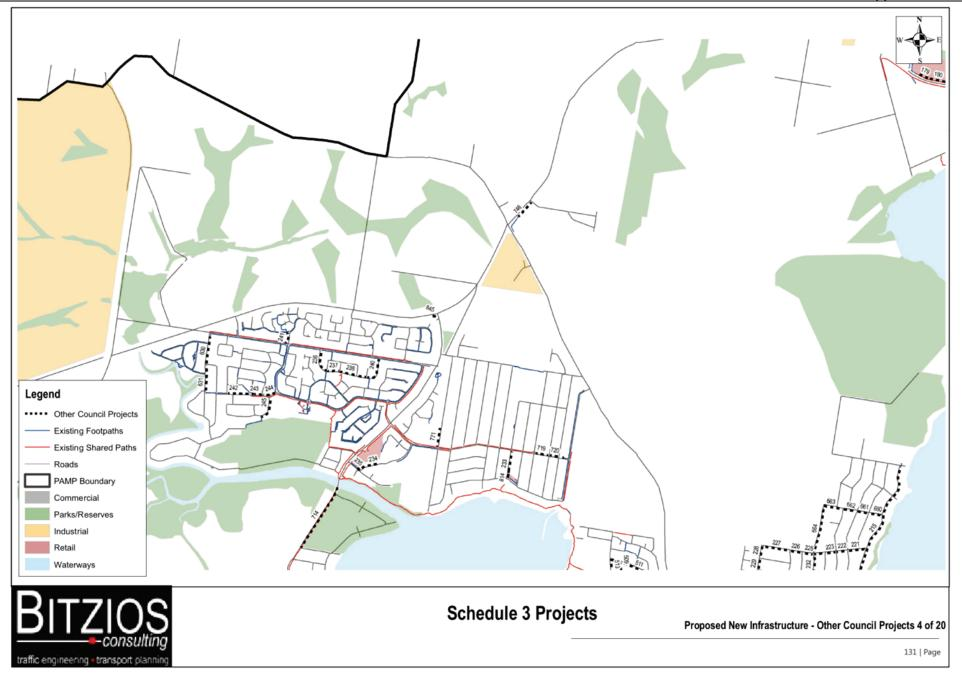


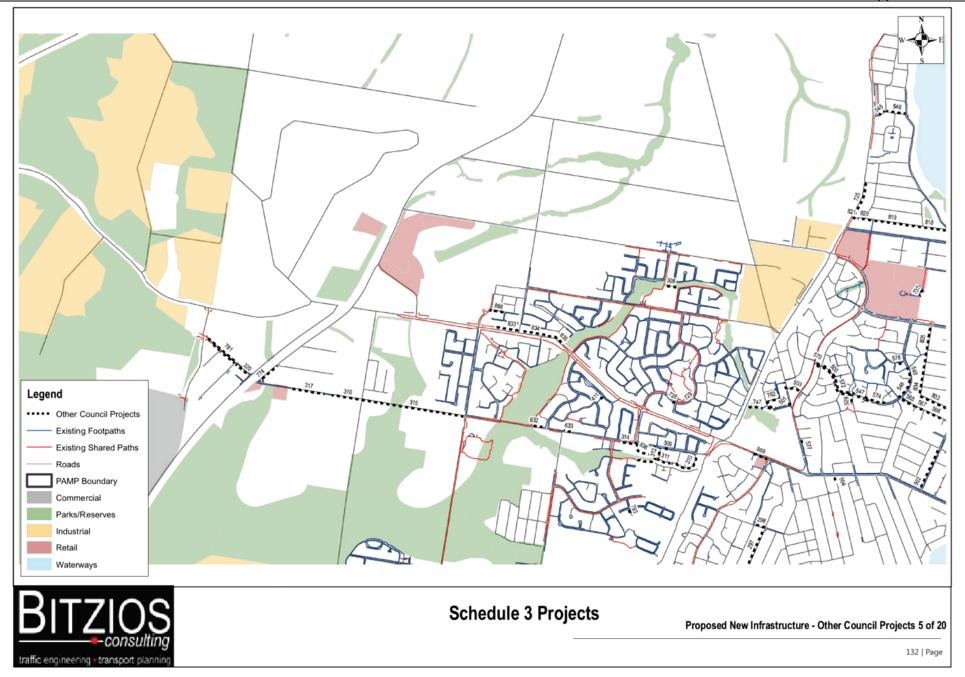


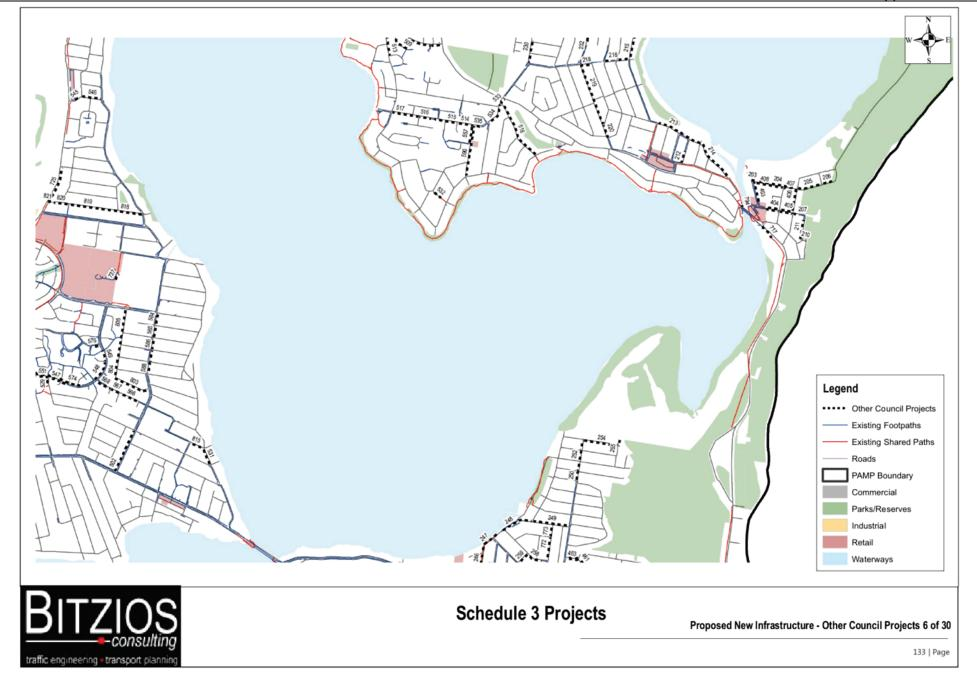


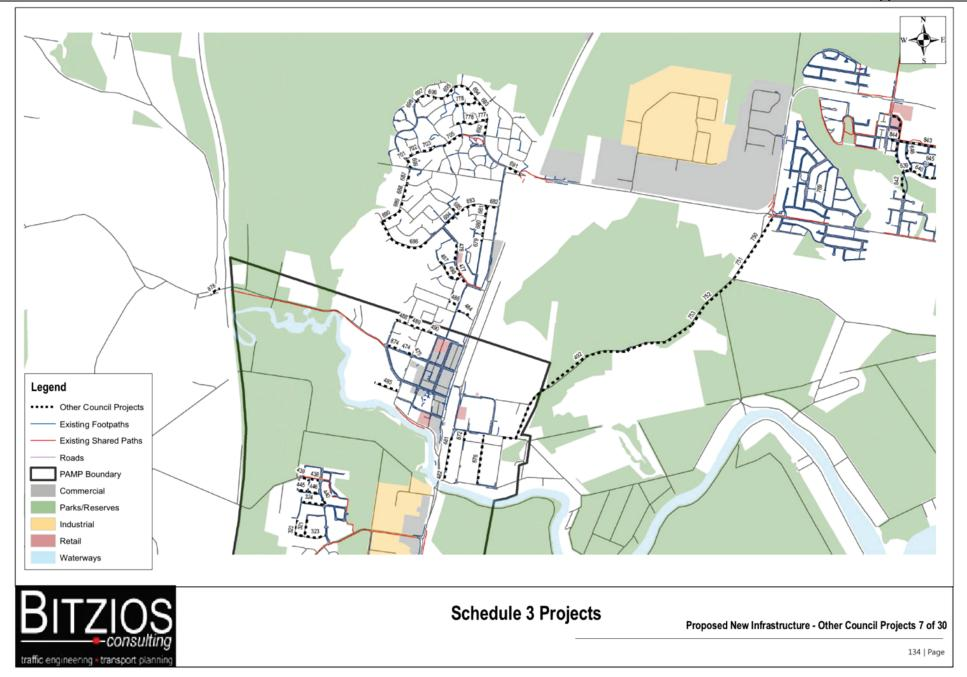


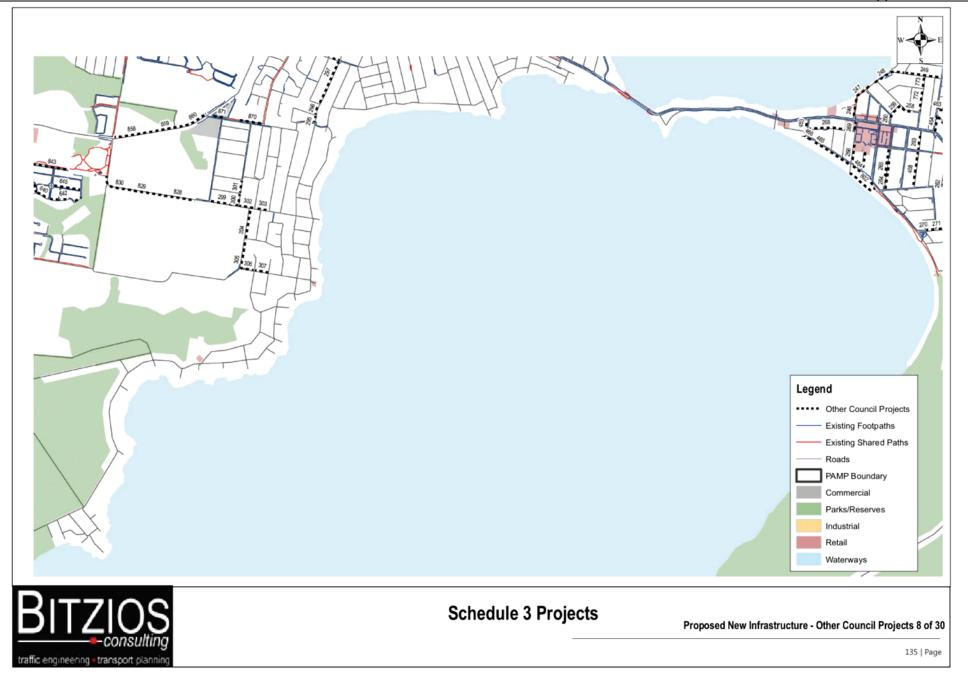


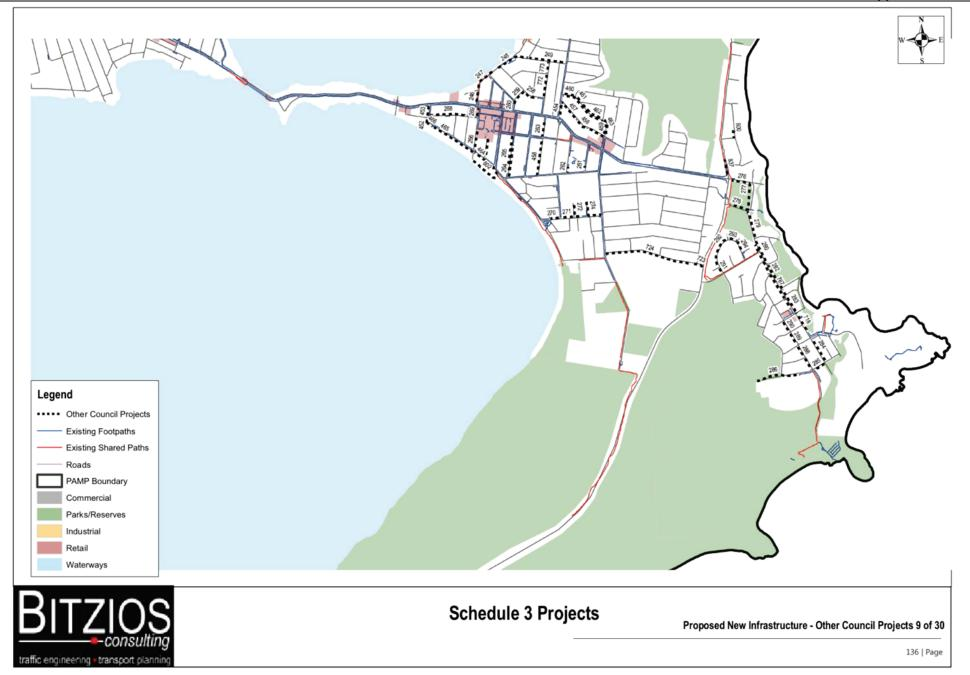


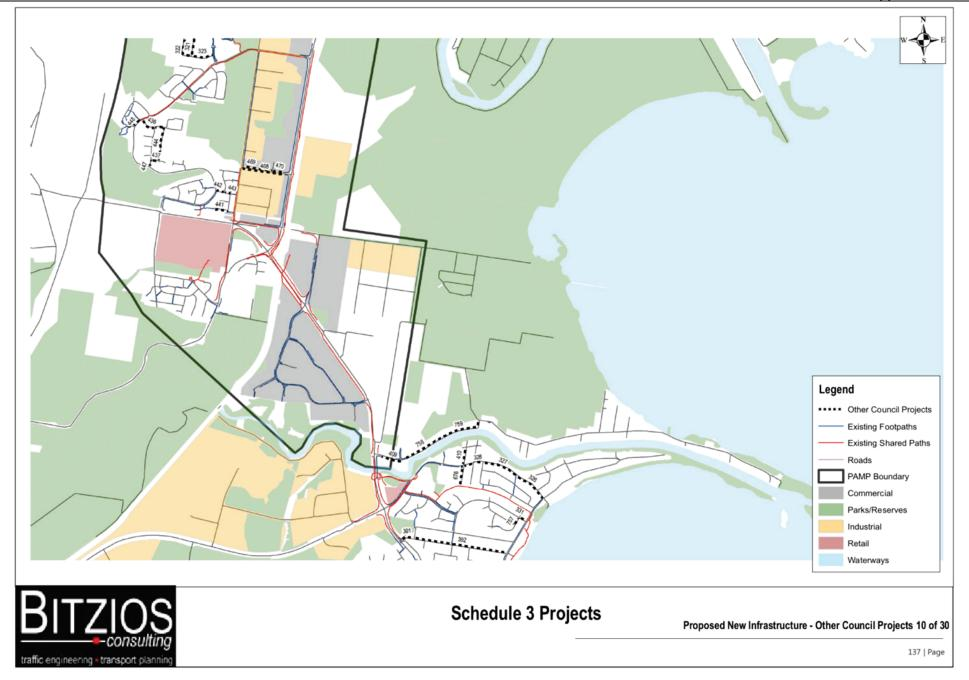


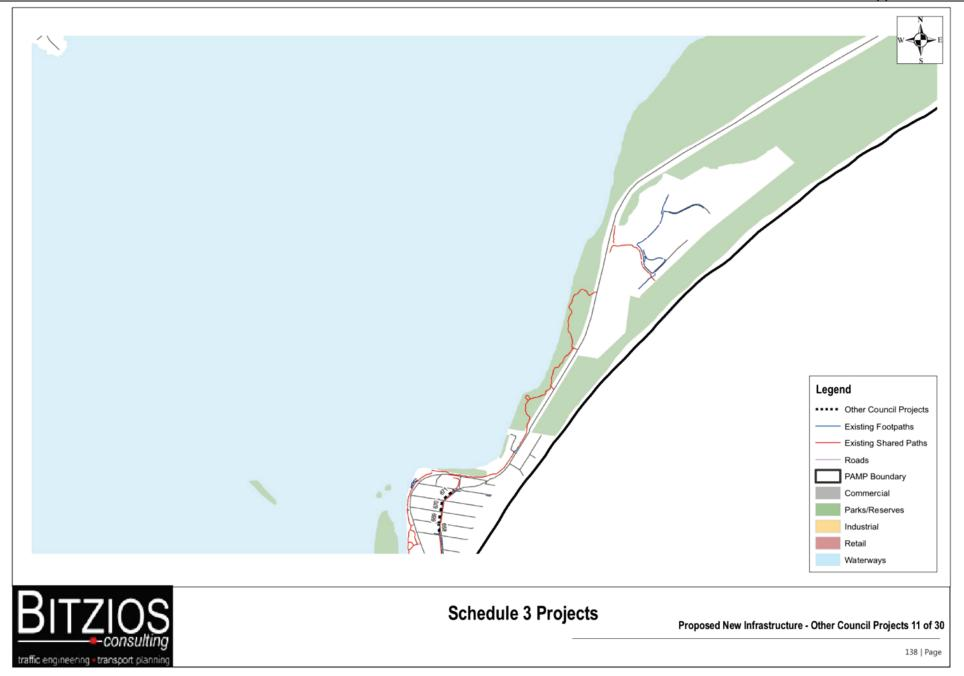


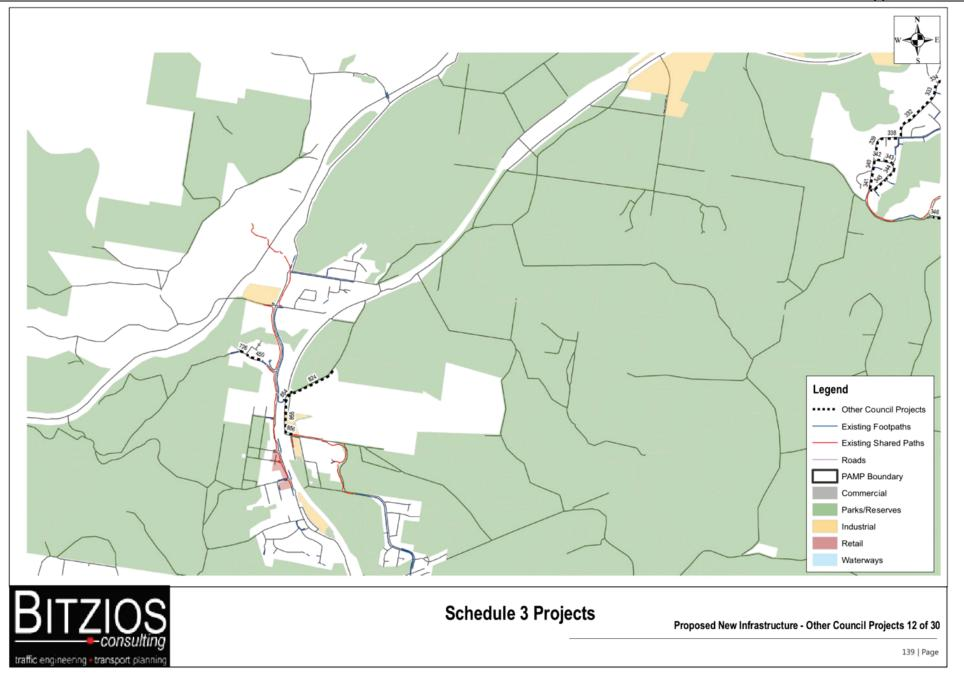


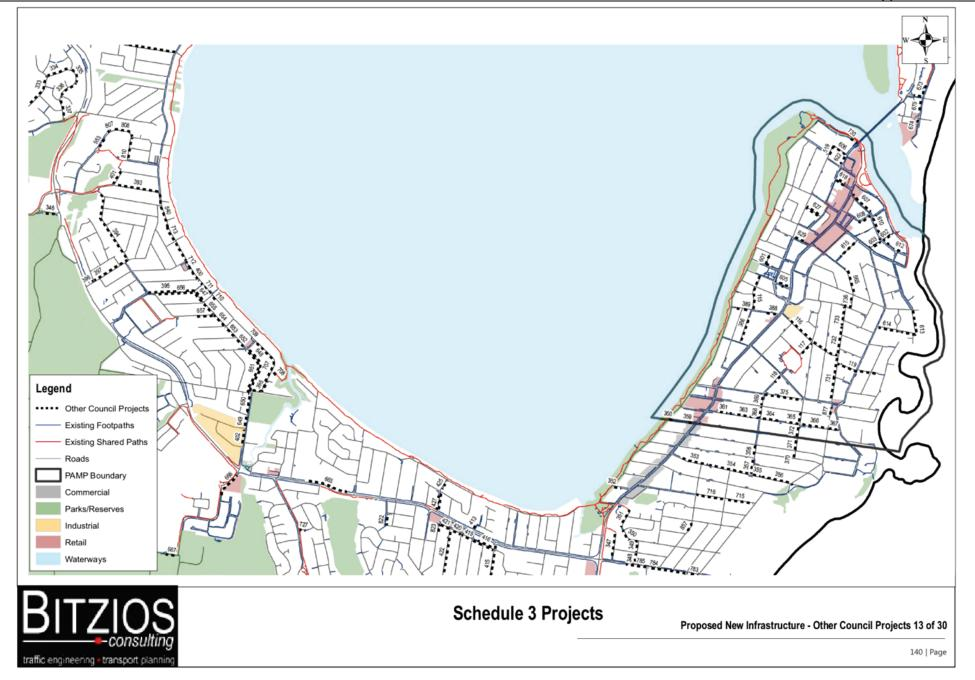


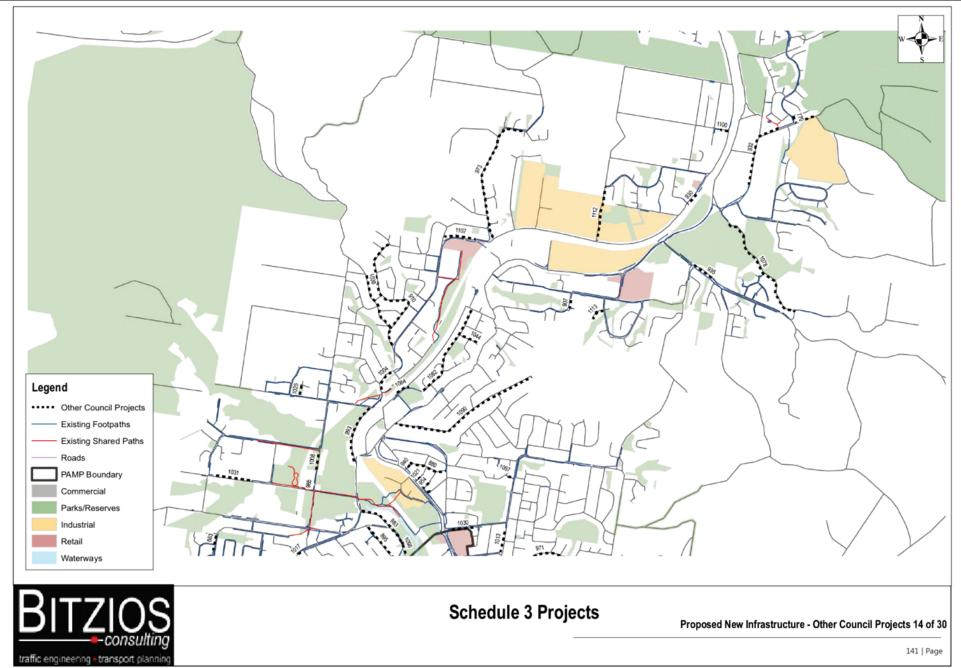


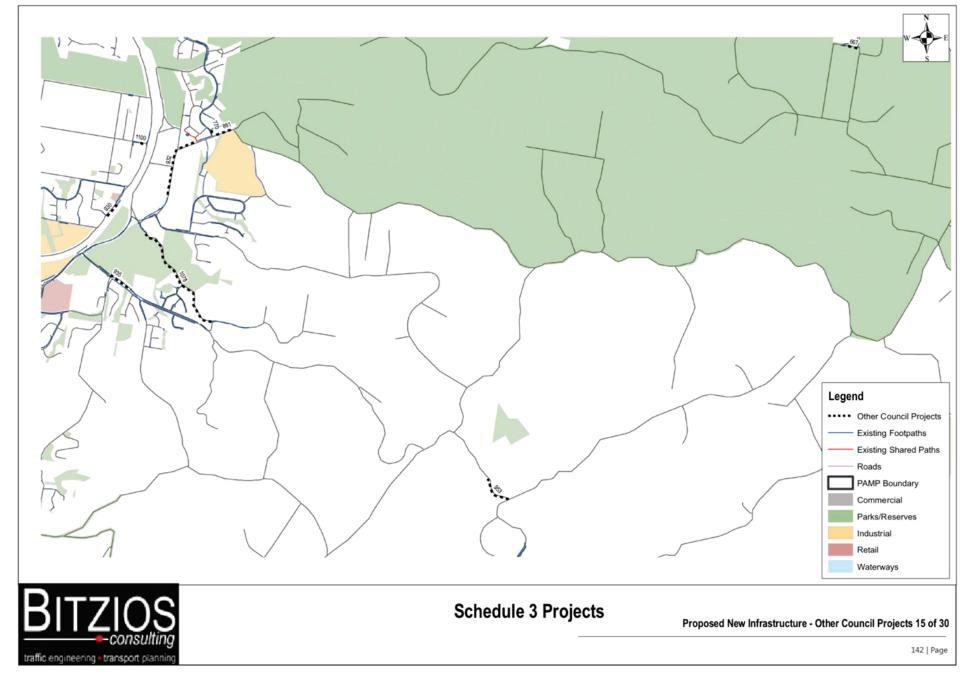


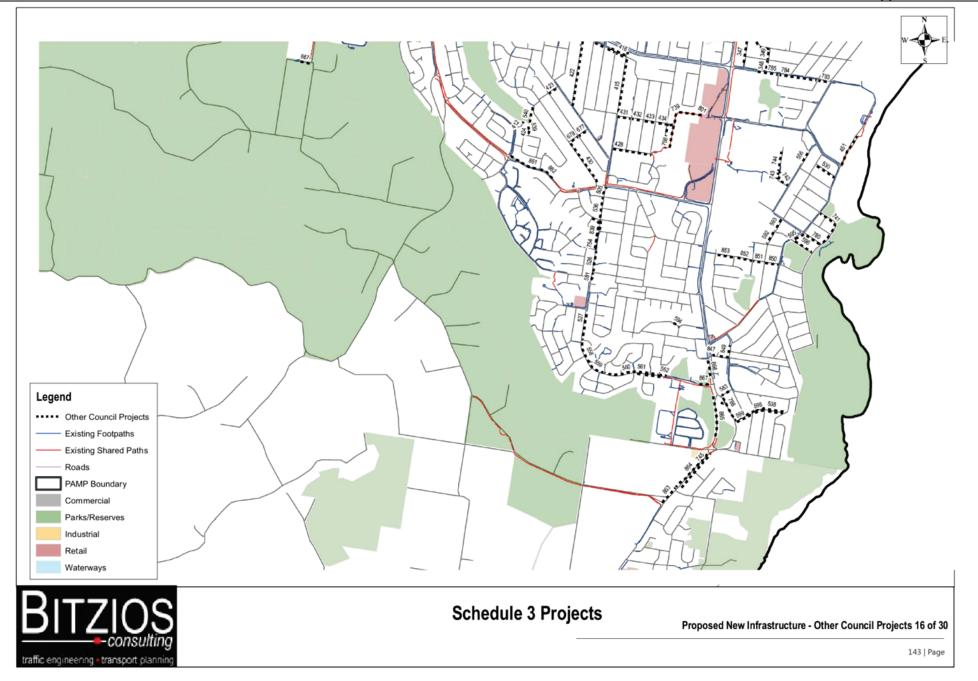


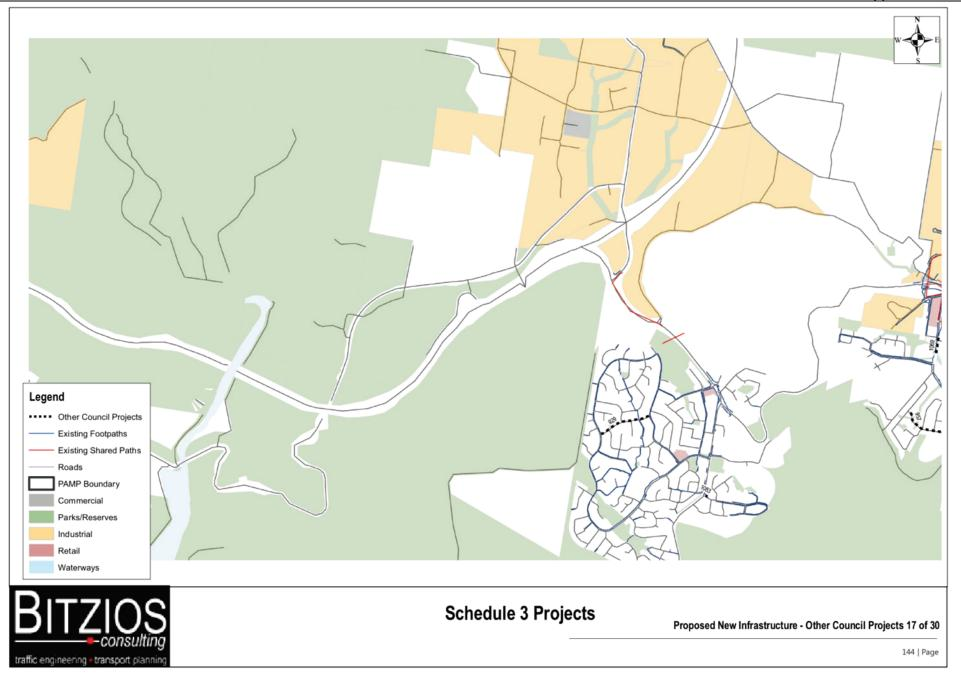


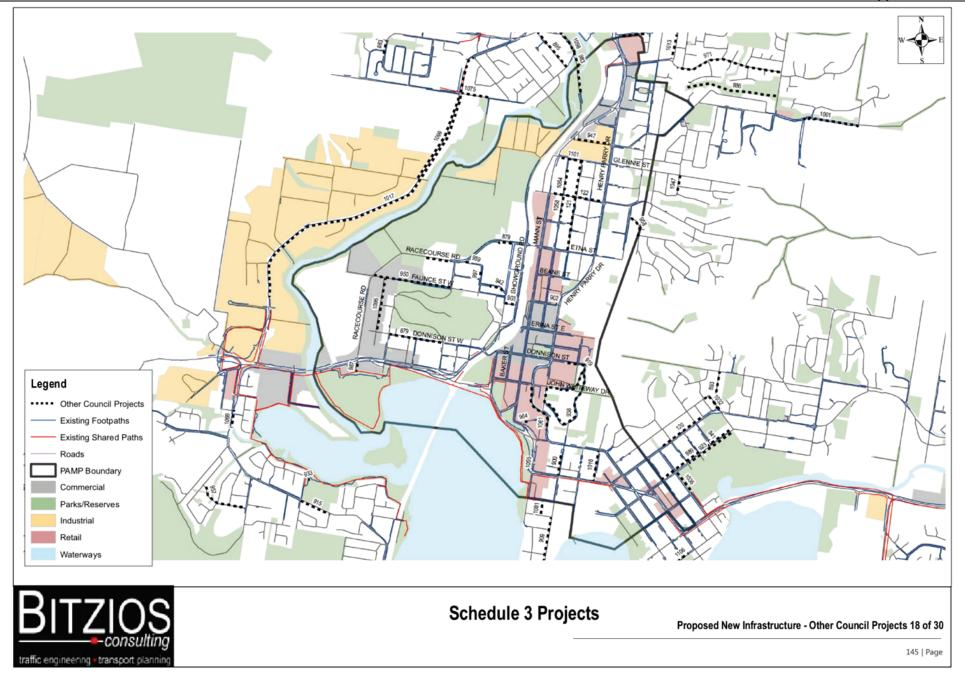


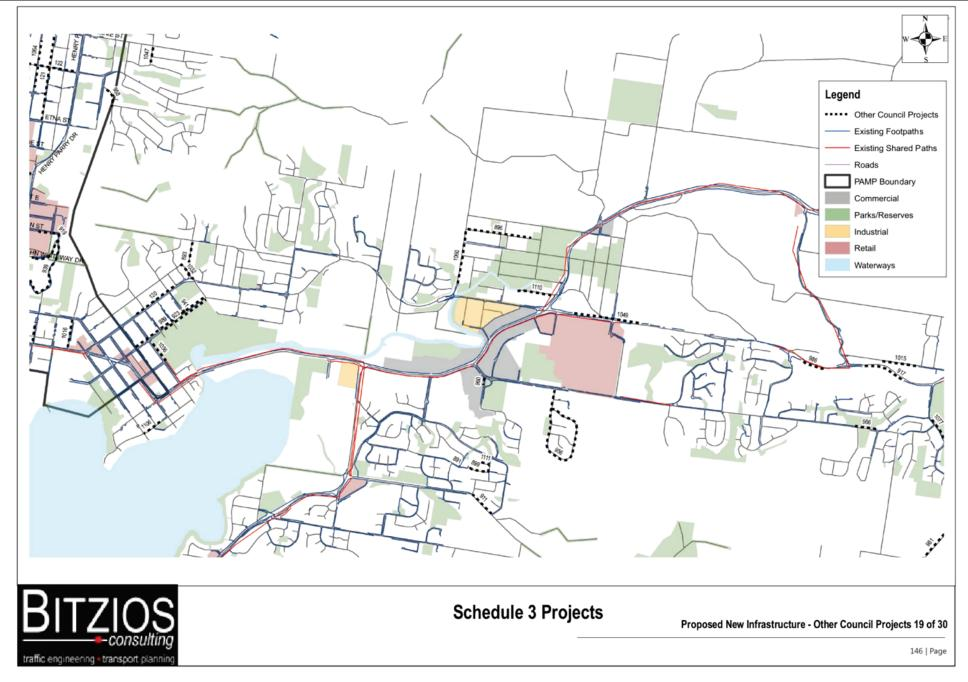


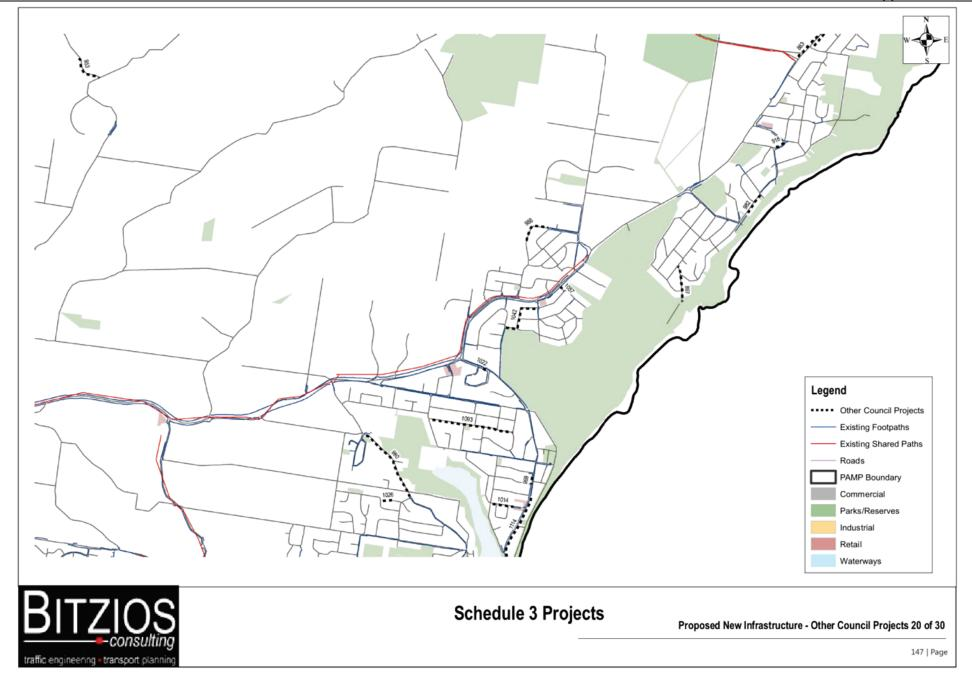


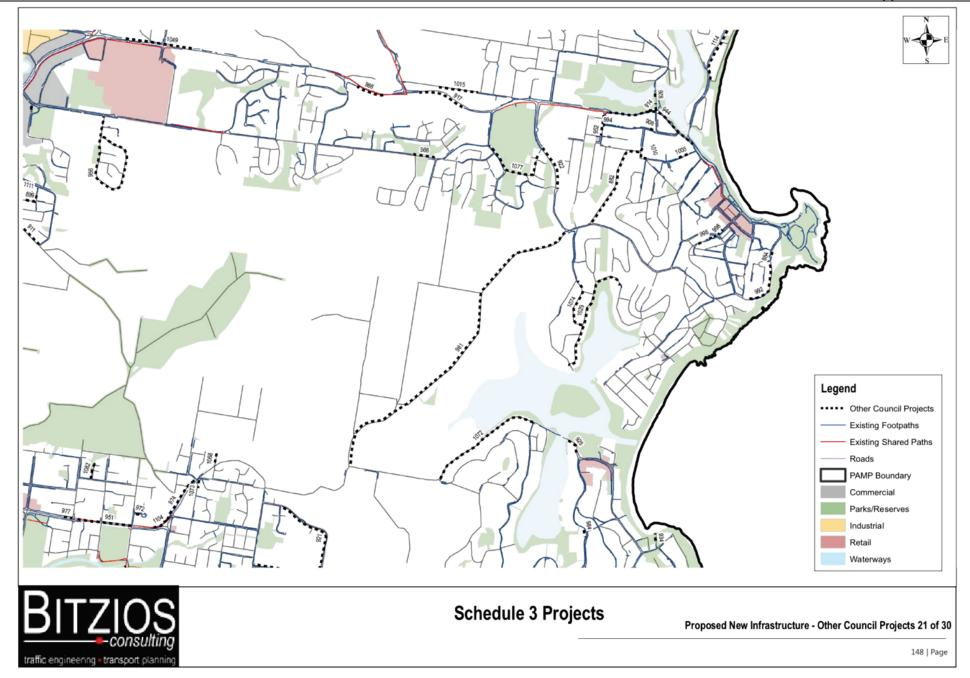


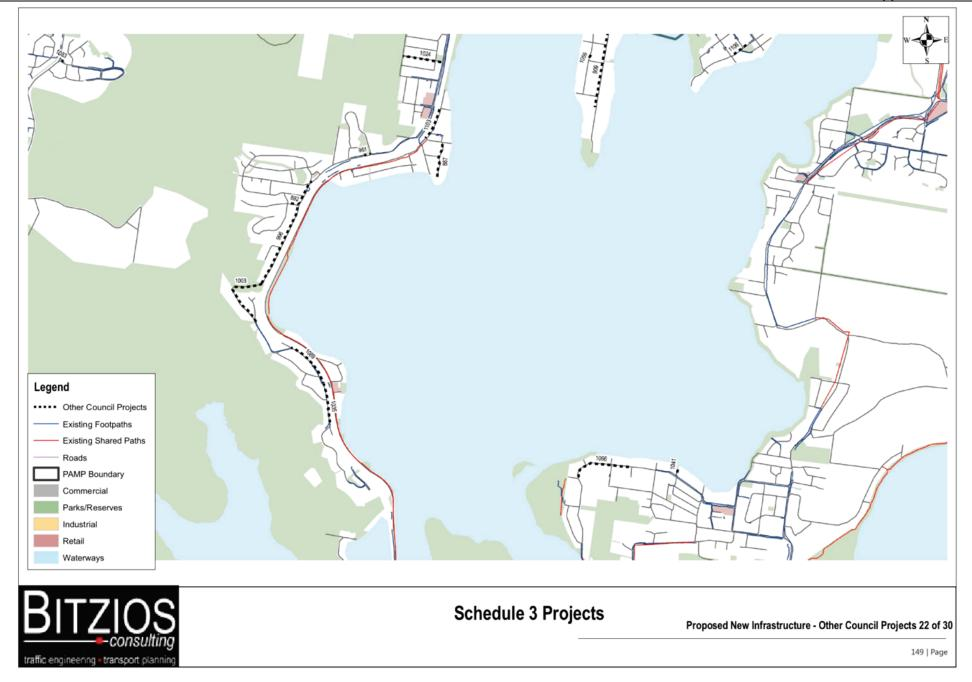


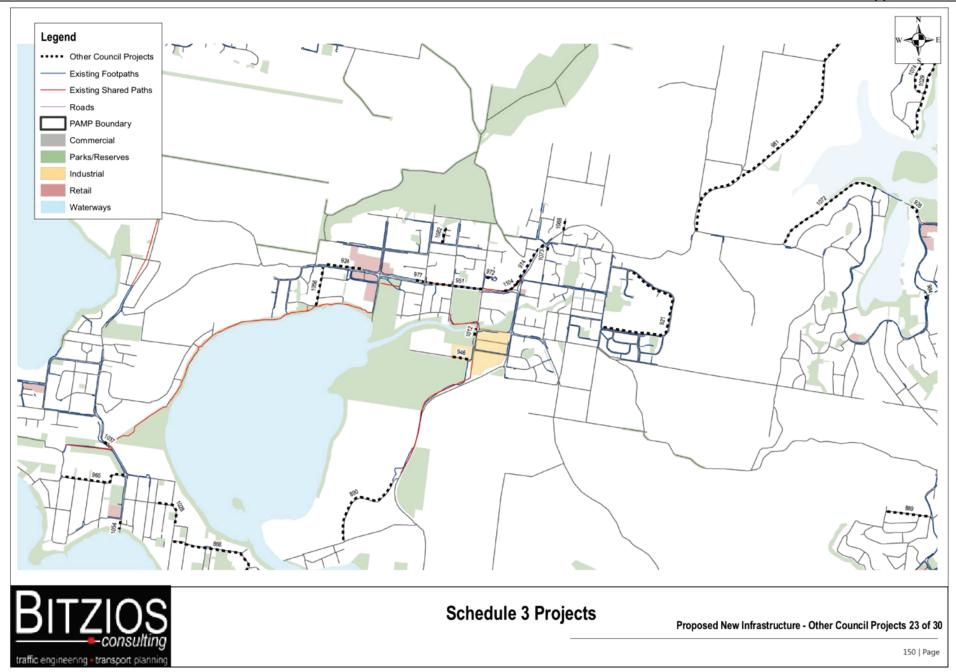


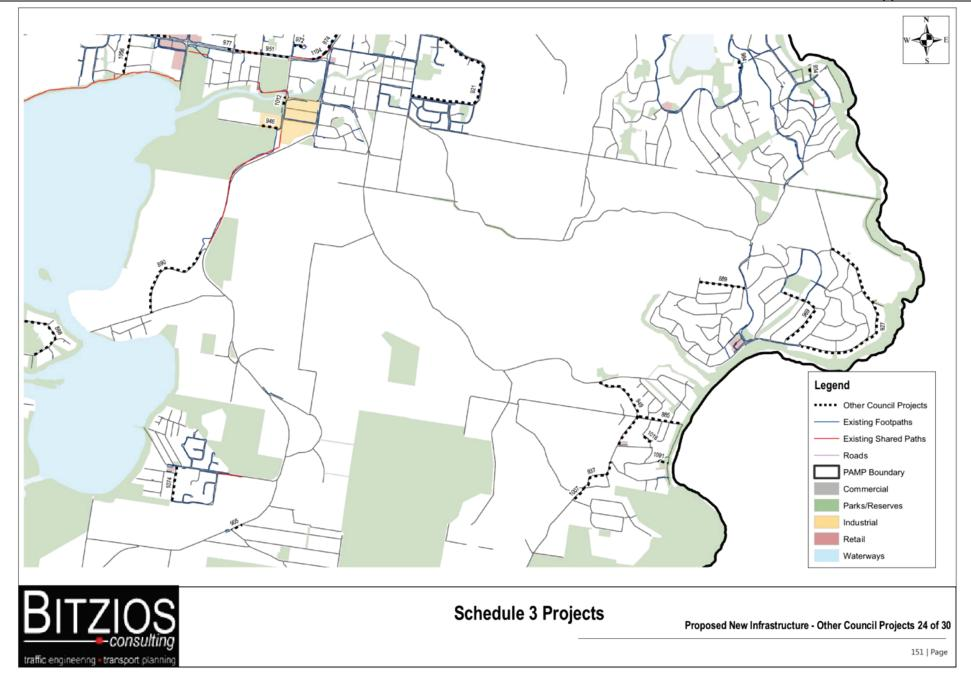


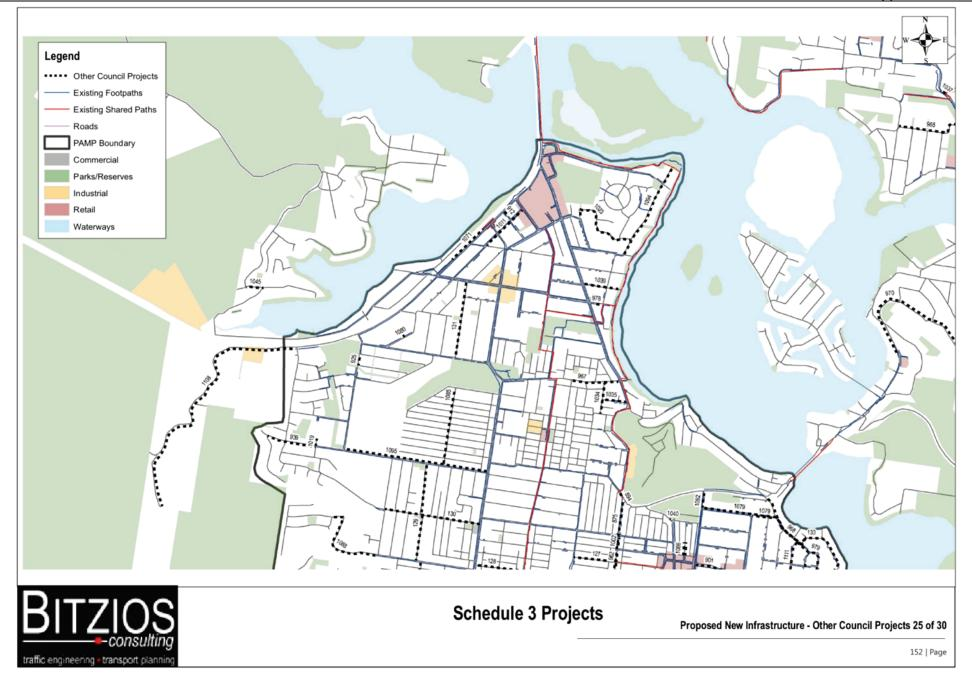


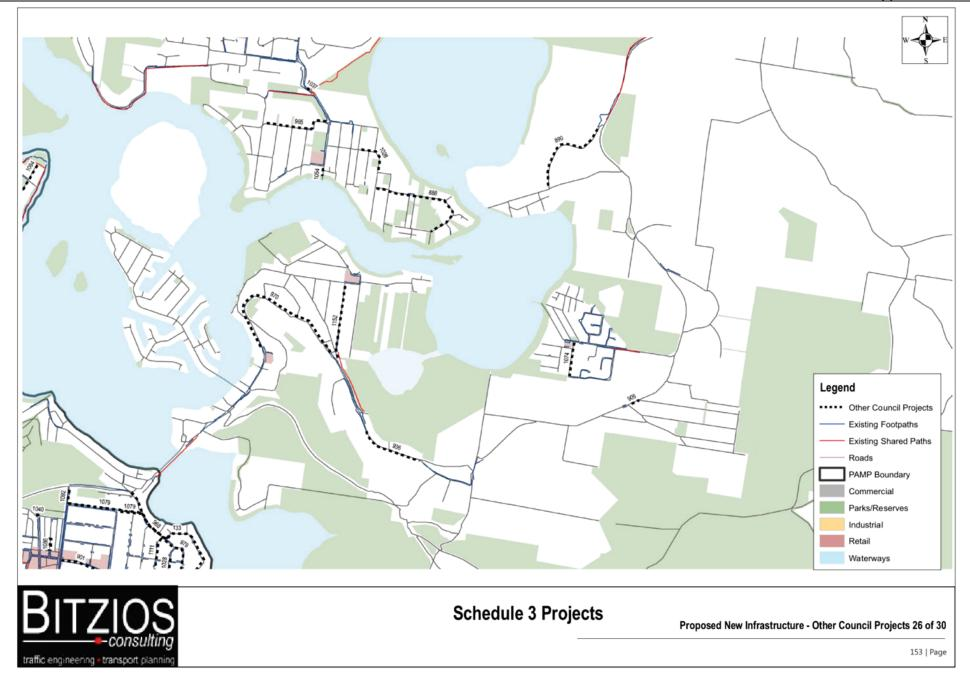


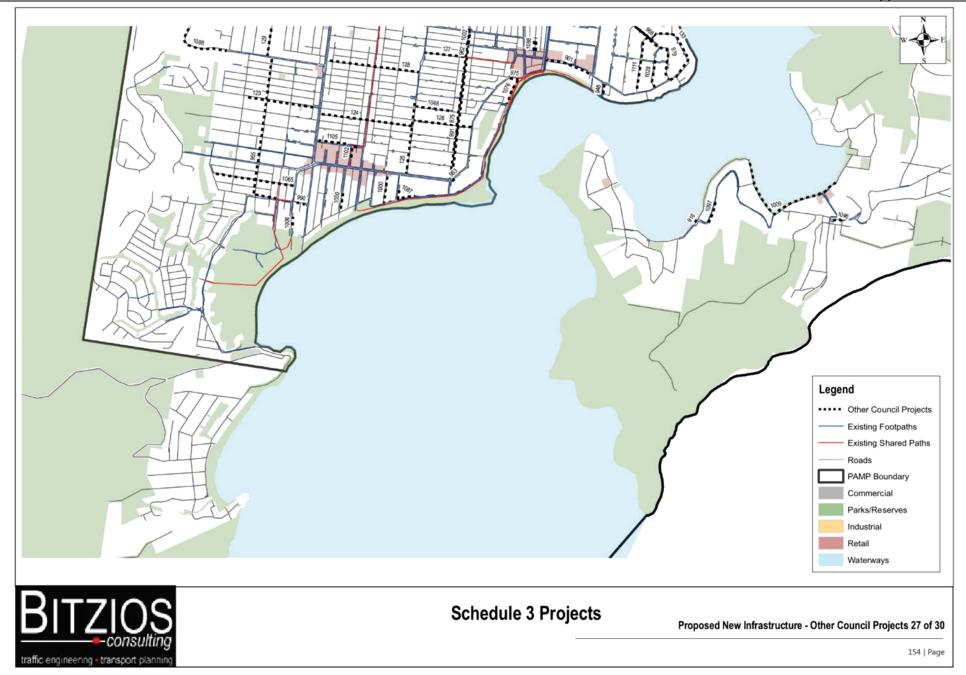


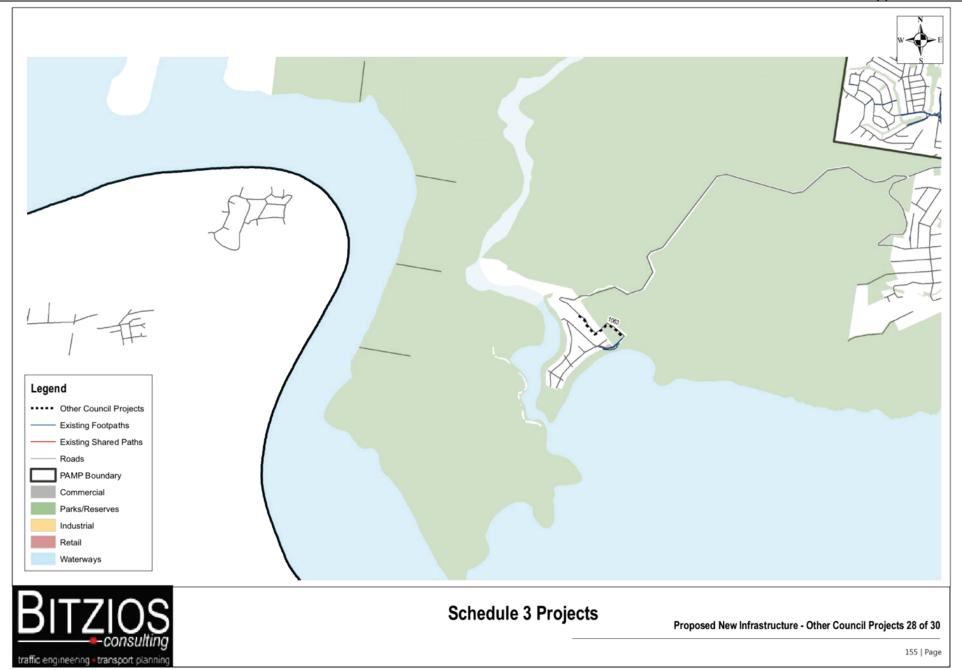


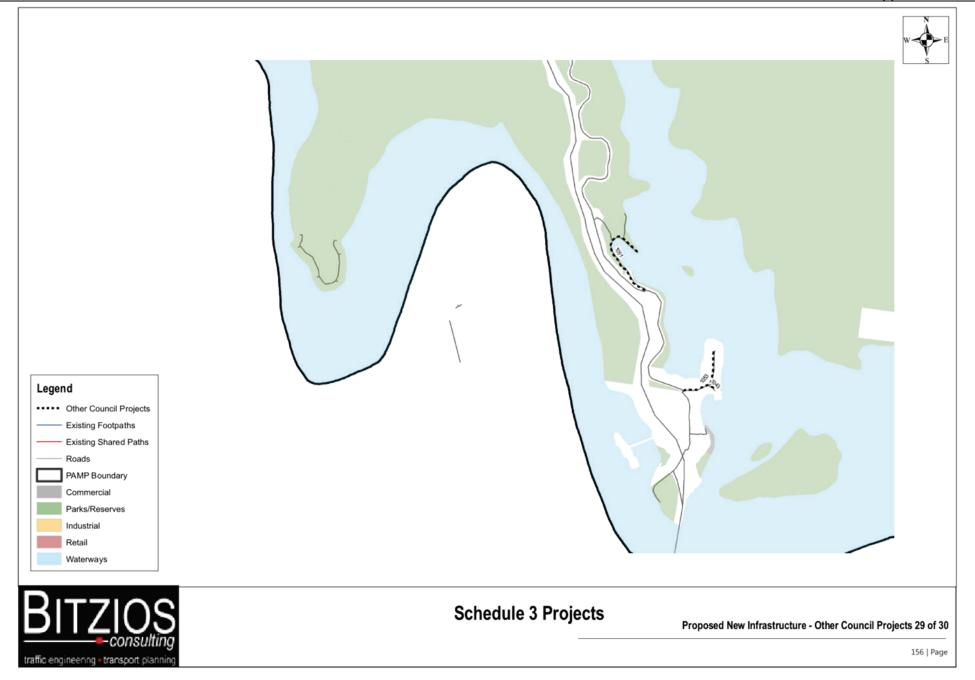


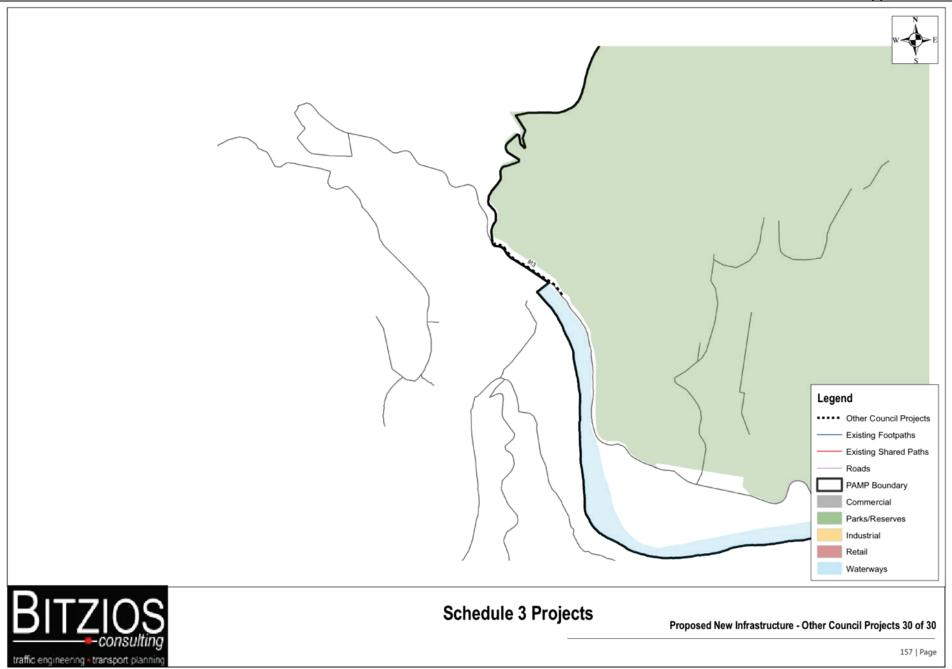










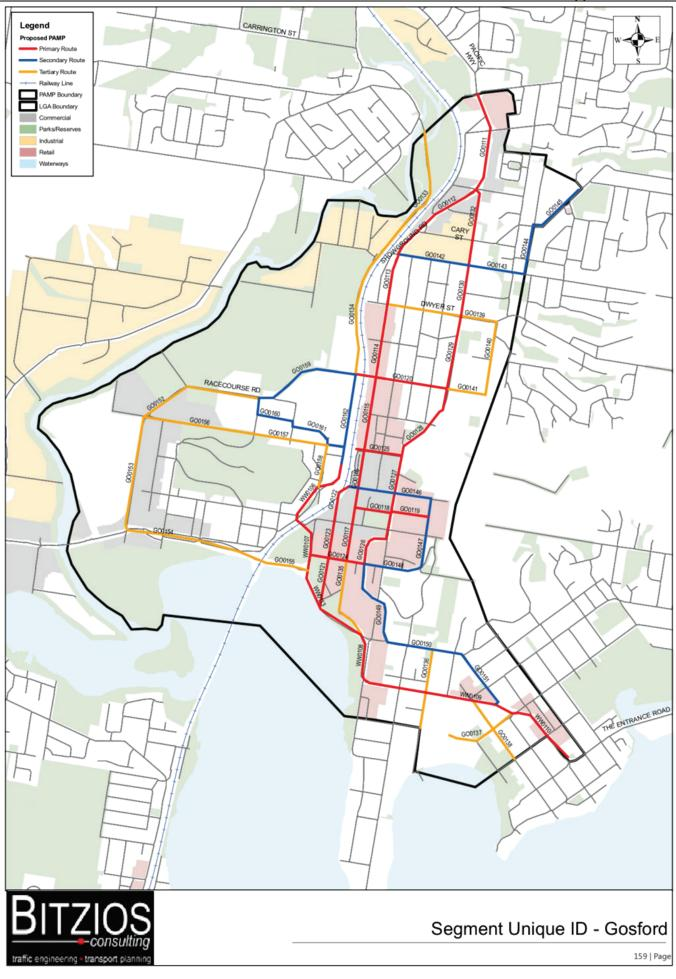


Appendix C: PAMP route segments

158 | Page

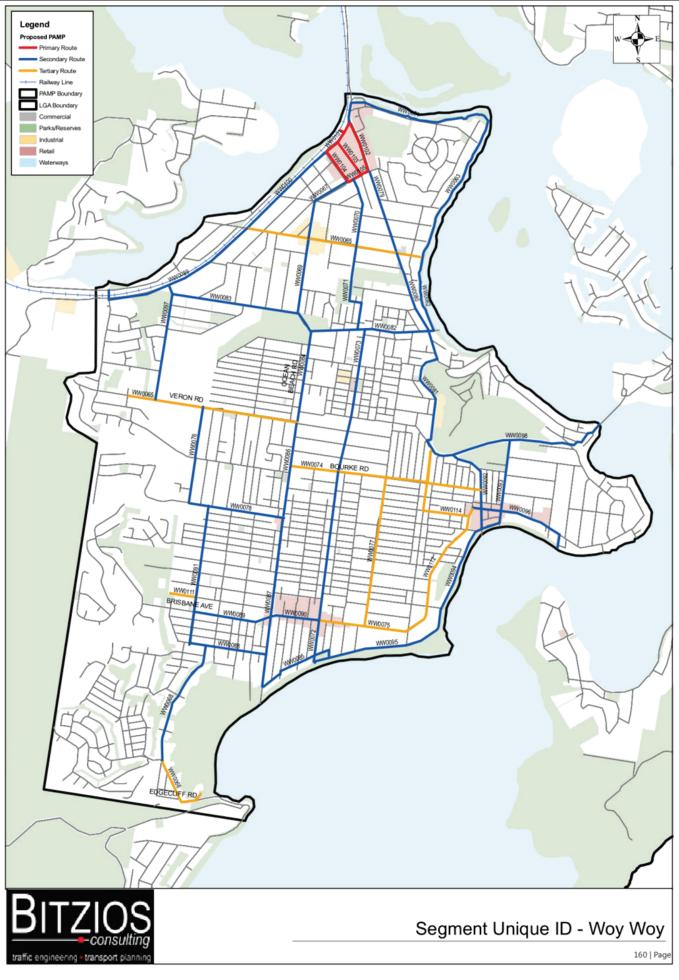
Attachment 4

Draft Central Coast Council PAMP Appendices 2019

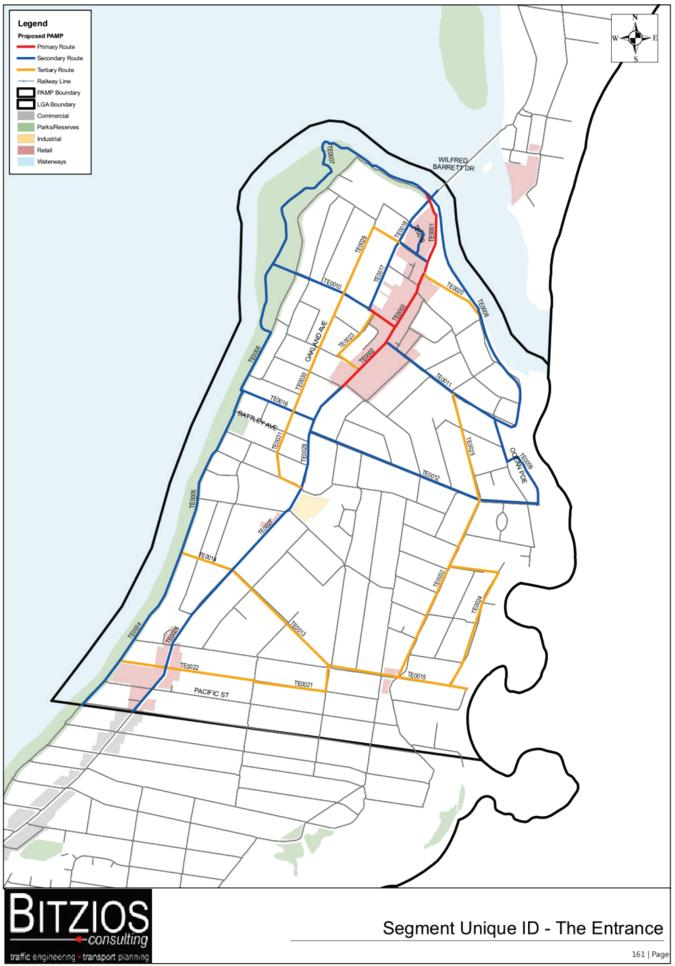




Draft Central Coast Council PAMP Appendices 2019

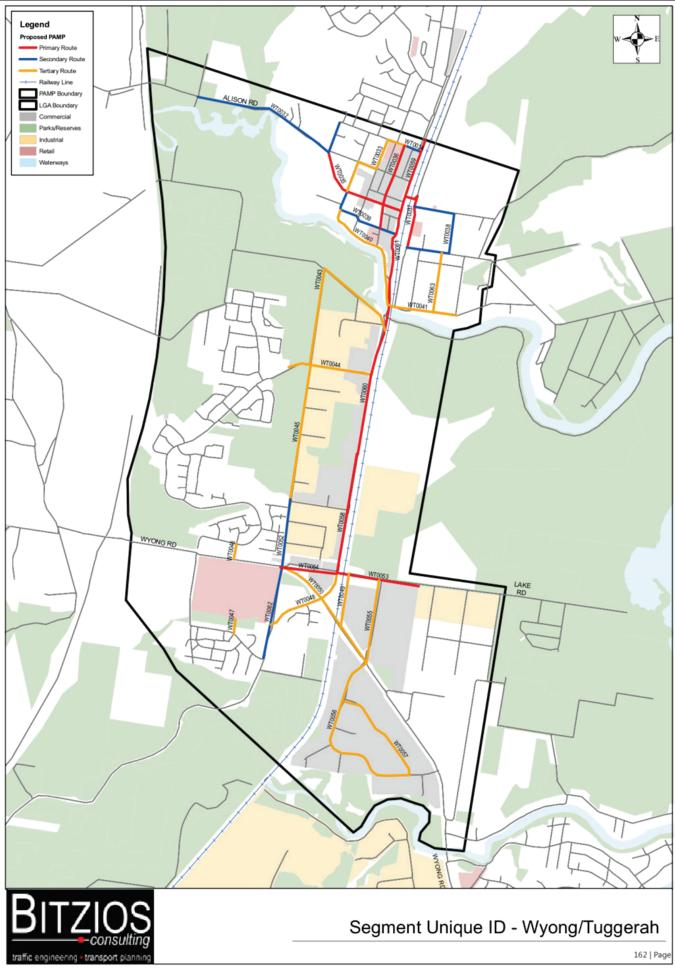






Attachment 4

Draft Central Coast Council PAMP Appendices 2019



Appendix D: PAMP route segment scoring

163 | Page

PAMP Route Segment Scoring

Unique_ID	Priority	Schools	Attractors	Commercial	Recreation	Residential & Other	Crash	Road Hierarchy	Path Continuity	Shared Path	Cost	DDA Compliance	Final Score	Rank
GO0120	Primary Route	9	8		8	5	6	3				10		1
G00120 G00159	Secondary Route	9	8	10	8	5	5	3	10	5	5	10	79 76	2
G00159 G00146		0	10	10	8	5	10	3	10	3	5	10	76	3
G00146 G00147	Secondary Route	9	8	10	8	5	5	3	10	3	3	10	74	3
G00147 G00149	Secondary Route	9	8	10	8	5	5	3	10	3	3	10	74	3
GO0149 GO0157	Secondary Route			10			-		10		-		74	
	Tertiary Route	9	8		8	5	5	3		3	3	10		3
TE0003	Primary Route	0	-	10	8	5	10	-	10		5	10	74	
G00127	Primary Route	9	8	10	8	5	6	3	10	3		10	73	8
GO0132	Primary Route	9	-	10	8	5	0	3	10	5	5	10	73	
WT0038	Secondary Route	0	10	10	8	5	6	3	10	5	3	10	70	10
WT0039	Secondary Route	0	10	10	8	5	5	5	10	3	3	10	69	11
WT0061	Primary Route	0	8	10	8	5	5	5	10	3	5	10	69	11
WW0106	Primary Route	0	8	10	8	5	6	3	10	3	5	10	68	13
GO0162	Secondary Route	9	8	10	8	5	10	3	10	3	1	0	67	14
GO0116	Primary Route	9	8	10	8	5	10	5	0	5	5	0	65	15
WW0109	Primary Route	9	10	10	8	5	10	5	0	5	3	0	65	15
GO0148	Secondary Route	9	5	10	8	5	5	3	10	3	5	0	63	17
TE0010	Secondary Route	0	5	10	8	5	5	3	10	3	3	10	62	18
GO0112	Primary Route	0	0	10	8	5	5	5	10	5	3	10	61	19
WW0110	Primary Route	9	8	10	8	5	6	5	0	5	5	0	61	19
GO0114	Primary Route	9	5	10	8	5	6	5	0	5	5	0	58	21
GO0160	Secondary Route	9	5	0	8	5	0	3	10	3	5	10	58	21
TE0012	Secondary Route	9	8	0	0	5	5	3	10	5	3	10	58	21
TE0016	Secondary Route	9	5	10	8	5	0	3	10	3	5	0	58	21
WW0064	Secondary Route	0	8	10	8	5	6	3	10	3	5	0	58	21
WW0087	Secondary Route	9	8	10	8	5	10	3	0	5	0	0	58	21
WW0108	Primary Route	9	8	10	8	5	8	5	0	5	0	0	58	21
GO0115	Primary Route	9	8	10	0	5	10	5	0	5	5	0	57	28
GO0125	Primary Route	9	8	10	8	5	10	3	0	3	1	0	57	28
GO0142	Secondary Route	9	8	10	8	5	0	3	10	3	1	0	57	28
GO0143	Secondary Route	9	8	0	8	5	0	3	10	3	1	10	57	28
GO0145	Secondary Route	9	8	10	8	5	6	3	0	3	5	0	57	28
TE0001	Primary Route	0	8	10	8	5	5	3	10	5	3	0	57	28
GO0117	Primary Route	9	8	10	8	5	8	5	0	3	0	0	56	34
WT0060	Primary Route	0	0	10	8	5	0	5	10	3	5	10	56	34
WW0079	Secondary Route	9	8	10	8	5	8	5	0	3	0	0	56	34
GO0119	Primary Route	9	8	10	8	5	6	3	0	3	3	0	55	37
GO0135	Tertiary Route	9	8	10	8	5	5	5	0	5	0	0	55	37
GO0161	Secondary Route	0	5	10	8	5	10	3	10	3	1	0	55	37
GO0126	Primary Route	9	8	10	8	5	8	3	0	3	0	0	54	40
WT0059	Primary Route	0	8	10	8	5	10	5	0	3	5	0	54	40
WW0078	Secondary Route	0	5	10	8	5	5	3	10	3	5	0	54	40
G00138	Tertiary Route	9	10	10	8	5	5	3	0	3	0	ő	53	43
TE0002	Primary Route	9	8	10	0	5	8	3	0	5	5	0	53	43
WW0075	Tertiary Route	9	8	10	8	5	5	5	0	3	0	0	53	43
WW0092	Secondary Route	0	5	10	8	5	6	3	10	5	1	0	53	43
WW0093	Secondary Route	0	5	10	8	5	6	3	10	3	3	0	53	43
WT0037	Primary Route	0	10	10	8	5	8	3	0	3	5	0	52	43
WW0112	Tertiary Route	9	8	10	8	5	6	3	0	3	0	0	52	40
G00124	Primary Route	9	8	10	8	5	5	3	0	3	0	0	51	50
G00124 G00128		9	8	10	8	5	5	3	0	3	0	0	51	50
WW0080	Primary Route Secondary Route	9	5	10	8	5	0	5	10	3	5	0	51	50
			-				-							
WW0088	Secondary Route	9	8	0	8	5	0	5	10	3	3	0	51	50
WW0094	Secondary Route	0	5	10	8	5	0	3	10	5	5	0	51	50
WW0096	Secondary Route	0	5	10	8	5	6	3	10	3	1	0	51	50
TE0030	Tertiary Route	9	5	10	8	5	5	5	0	3	0	0	50	56
WT0035	Primary Route	9	10	10	0	5	6	5	0	5	0	0	50	56

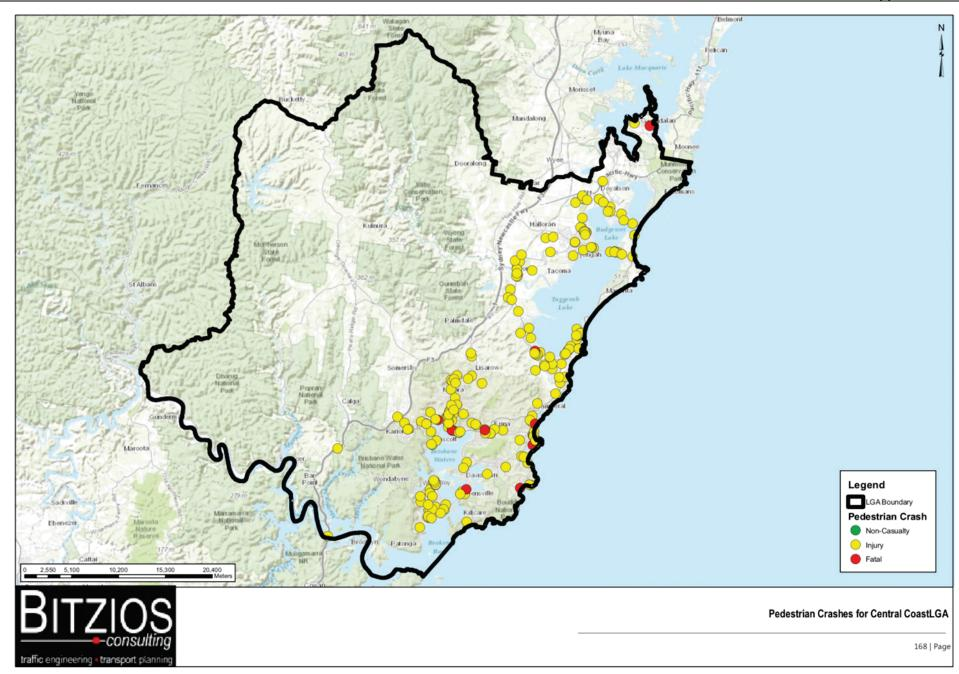
PAMP Route Segment Scoring

Unique_ID	Priority	Schools	Attractors	Commercial	Recreation	Residential & Other	Crash	Road Hierarchy	Path Continuity	Shared Path	Cost	DDA Compliance	Final Score	Rank
WT0062	Secondary Route	9	5	10	8	5	0	3	0	5	5	0	50	56
GO0136	Tertiary Route	9	5	10	8	5	6	3	0	3	0	0	49	59
G00150	Secondary Route	9	10	10	8	5	0	3	0	3	1	0	49	59
WW0095	Secondary Route	0	5	10	8	5	0	3	10	5	3	0	49	59
GO0111	Primary Route	0	5	10	8	5	5	5	0	5	5	0	49	62
G00113			0	10	8	5	0	5	10	5	5	0	40	62
	Primary Route	0							0		5	~		
G00123	Primary Route	0	8	10	8	5	6	3	-	3	-	0	48	62
G00130	Primary Route	9	8	0	8	5	5	3	0	5	5	0	48	62
G00137	Tertiary Route	9	10	10	8	5	0	3	0	3	0	0	48	62
G00152	Tertiary Route	9	8	10	8	5	0	3	0	5	0	0	48	62
TE0031	Tertiary Route	9	8	10	8	5	0	5	0	3	0	0	48	62
WT0045	Tertiary Route	9	5	10	8	5	5	3	0	3	0	0	48	62
WT0063	Tertiary Route	9	8	10	8	5	0	3	0	5	0	0	48	62
WW0071	Secondary Route	9	5	0	8	5	0	3	10	3	5	0	48	62
WW0102	Primary Route	0	5	10	8	5	10	5	0	5	0	0	48	62
GO0122	Primary Route	0	8	10	8	5	10	3	0	3	0	0	47	73
TE0007	Secondary Route	0	5	10	8	5	0	3	0	3	3	10	47	73
WW0085	Secondary Route	0	5	10	8	5	0	3	10	5	1	0	47	73
GO0134	Tertiary Route	9	8	10	8	5	0	3	0	3	0	0	46	76
GO0154	Tertiary Route	0	8	10	8	5	5	5	0	5	0	0	46	76
GO0156	Tertiary Route	9	8	10	8	5	0	3	0	3	0	0	46	76
WT0041	Tertiary Route	9	8	10	8	5	0	3	0	3	0	0	46	76
WW0076	Secondary Route	9	5	0	8	5	0	3	10	3	3	0	46	76
WW0090	Secondary Route	0	5	10	8	5	8	5	0	5	0	0	46	76
WW0098	Secondary Route	0	5	0	8	5	5	5	10	3	5	0	46	76
TE0020	Tertiary Route	0	8	10	8	5	6	3	0	5	0	0	45	83
TE0028	Secondary Route	9	8	10	0	5	0	3	0	5	5	0	45	83
WT0052	Secondary Route	9	5	10	8	5	0	3	0	5	0	0	45	83
WW0070	Secondary Route	9	5	10	8	5	0	3	0	5	0	0	45	83
WW0073	Secondary Route	0	5	10	8	5	0	3	10	3	1	0	45	83
TE0008	Secondary Route	0	8	10	8	5	5	3	0	5	0	0	44	88
TE0022	Tertiary Route	0	8	10	8	5	5	3	0	5	0	0	44	88
WT0036	Primary Route	0	10	10	8	5	0	3	0	3	5	0	44	88
WT0050	Tertiary Route	0	8	10	8	5	5	5	0	3	0	0	44	88
WT0051	Secondary Route	0	8	10	8	5	5	5	0	3	0	0	44	88
WW0103	Primary Route	0	5	10	8	5	10	3	0	3	0	0	44	88
WT0048	Tertiary Route	0	5	10	8	5	5	5	0	5	0	0	43	94
WW0065	Tertiary Route	9	8	0	8	5	5	3	0	5	0	0	43	94
WW0065	Tertiary Route	9	8	0	8	5	5	3	0	5	0	0	43	94
GO0118	Primary Route	0	8	10	8	5	5	3	0	3	0	0	42	97
GO0133	Tertiary Route	0	8	10	8	5	5	3	0	3	0	0	42	97
TE0004	Secondary Route	0	8	10	8	5	0	3	0	3	5	0	42	97
WW0101	Primary Route	0	5	10	8	5	8	3	0	3	0	0	42	97
TE0026	Secondary Route	0	5	10	0	5	8	5	0	5	3	0	41	101
WT0032	Secondary Route	9	8	0	8	5	0	5	0	5	1	0	41	101
WW0072	Secondary Route	0	5	10	8	5	6	3	0	3	1	0	41	101
WW0081	Secondary Route	0	5	0	8	5	0	5	10	3	5	ő	41	101
G00141	Tertiary Route	0	5	0	8	5	5	3	10	3	1	0	40	105
G00144	Secondary Route	0	0	0	8	5	6	3	10	3	5	0	40	105
TE0018	Secondary Route	0	8	10	8	5	0	5	0	3	1	0	40	105
WW0089	Secondary Route	0	5	10	8	5	6	3	0	3	0	0	40	105
GO0153	Tertiary Route	0	5	10	8	5	5	3	0	3	0	0	39	105
G00155 G00158	Tertiary Route	0	5	10	8	5	5	3	0	3	0	0	39	109
WT0040	Tertiary Route	0	10	10	8	5	0	3	0	3	0	0	39	109
WW0062		0	5	10	8	5	0	3	0	3	5	0	39	109
WW0062 WW0063	Secondary Route	0	5	10	8	5	0	3	0	3	5	0	39	109
	Secondary Route	0	-	10	8	5	5	3	0	3	0	0		
WW0067	Secondary Route	U	5	10	0	L D	D D	3	U U	3	0	0	39	109

PAMP Route Segment Scoring

WW007 Tertary Roule 0 5 10 8 5 5 3 0 3 0 0 WW0105 Permary Roule 0 0 10 8 5 0 3 0 0 0 WW0104 Permary Roule 0 8 10 8 5 0 3 0 0 0 0 W00104 Secondary Roule 0 8 10 8 5 0 3 0 3 0 0 W01055 Tertary Roule 0 8 10 8 5 0 3 0 3 0 0 0 0 0 0 3 0	8 5 8 5	Compliance Final Score Rai 0 39 109
WW0105 Primary Route 0 0 10 8 5 8 3 0 5 0 3 0 5 0 3 0 0 WW015 Pernary Route 9 8 0 8 5 0 3 0 3 0	8 5	
WW013 Pernag Rode 0 8 10 8 5 0 5 0 3 0 0 G00155 Tertary Route 0 8 10 8 5 0 3 0 3 0 0 0 G00155 Tertary Route 0 8 10 8 5 0 3 0 3 0 0 0 WT0054 Pernary Route 0 8 10 8 5 0 3 0 3 0 0 0 3 0 0 0 0 0 0 0 3 0 <		
WW0084 Secondar Route 9 8 0 8 5 0 3 0 5 0 000155 Treinay Route 0 8 10 8 5 0 3 0 3 0 0 0 W10054 Prinay Route 0 8 10 8 5 0 3 0 3 0 0 0 W10054 Terlay Route 0 8 10 8 5 0 3 0 3 0 0 0 W10056 Secondar Route 0 8 10 8 5 0 3 0 5 0	8 5	
GO0155 Terting/Route 0 8 10 8 5 0 3 0 3 0 0 UD0154 Prinary Route 0 8 10 8 5 0 3 0 3 0 0 0 0 W10056 Tertlary Route 0 8 10 8 5 0 3 0 3 0 0 0 W10056 Frainary Route 0 10 0 8 5 0 3 0 5 0 0 0 W10067 Prinary Route 0 5 10 8 5 0 3 0 5 0		
TE019 Secondary Route 0 8 10 8 5 0 3 0 3 0 WT0054 Tertary Route 0 8 10 8 5 0 3 0 3 0 0 WT0056 Tertary Route 0 8 10 8 5 6 3 0 3 0 0 0 WT0056 Tertary Route 0 8 10 8 5 6 3 0 3 0 0 0 WT0058 Prinary Route 0 5 10 8 5 5 3 0 5 0		
WT0054 Prinary Route 0 8 10 8 5 0 3 0 3 0 WT0056 Entrary Route 0 10 0 8 5 0 3 0 3 0 0 0 WW007 Prinary Route 0 5 10 8 5 0 3 0		
WT0056 Tertary Route 0 8 10 8 5 0 3 0 3 0 0 WW0057 Primary Route 0 8 10 8 5 6 3 0 5 0 0 WW0057 Primary Route 0 5 10 8 5 0 3 0 0 0 WW0058 Primary Route 0 0 10 8 5 5 0 3 0 0 0 0 0 0 10 8 5 0 3 0 5 0		
WW0099 Secondary Route 0 10 0 8 5 6 3 0 5 0 0 WW0007 Primary Route 0 5 10 8 5 0 3 0 0 0 WW0007 Tertary Route 0 5 10 8 5 5 0 3 0 0 0 WW0007 Tertary Route 0 5 10 8 5 5 3 0 3 1 0 G00150 Secondary Route 0 5 10 8 5 0 3 10 3 1 0 WW0001 Secondary Route 0 5 10 8 5 0 3 0 3 0 0 0 0 0 3 0 0 0 0 0 0 3 0 0 0 0 0 0 0 0		
WV0077 Primary Route 0 8 10 8 5 0 3 0 3 0 0 WV0074 Tertiary Route 0 0 10 8 5 0 5 0 3 0 0 0 WW0074 Tertiary Route 0 0 10 8 5 5 0 3 0 0 0 WW0086 Secondary Route 0 5 10 8 5 0 3 0 3 1 0 WW0101 Secondary Route 0 5 10 8 5 0 3 0 3 1 0 Secondary Route 0 5 10 8 5 5 3 0 3 0 0 0 0 0 0 3 0 0 0 0 0 0 10 10 10 10 10 10 10 <td></td> <td></td>		
WT0058 Primary Route 0 5 0 5 0 3 0 0 WW0076 Secondary Route 0 0 10 8 5 5 0 3 0 0 0 WW0076 Secondary Route 0 5 10 8 5 3 0 3 1 0 GO0150 Secondary Route 0 5 0 8 5 0 3 0 3 1 0 WW0001 Secondary Route 0 5 10 8 5 0 3 0 3 0 3 0 3 0 0 0 0 0 0 0 0 0 0 0 0 0 0 0		
WW0074 Tertiary Route 0 0 10 8 5 5 5 0 3 0 0 WW0086 Secondary Route 0 0 10 8 5 5 3 0 5 0 0 0 0 3 1 0 0 3 1 0 0 3 1 0 0 3 1 0 0 3 1 0 0 3 1 0 0 3 1 0 0 3 1 0 0 3 1 0 0 3 1 0 0 3 1 0 0 3 0 3 0 3 0 3 0 0 3 0 0 3 0 0 3 0 0 3 0 0 3 0 0 3 0 0 3 0 0 3 0		
WW0086 Seconday Rate 0 10 8 5 5 3 0 5 0 0 GO0150 Seconday Rate 0 5 10 8 5 0 3 0 3 1 0 WW0081 Seconday Rate 0 5 10 8 5 0 3 10 3 1 0 WW0010 Seconday Rate 0 5 10 8 5 0 3 0 3 1 0 G00121 Primary Route 0 5 10 8 5 5 3 0 3 0 0 0 G00139 Tettary Route 0 5 10 0 5 8 3 0 3 0 0 0 0 0 3 0 0 0 0 0 0 0 0 0 0 0 0 0 0		
GO150 Secondary Route 0 5 10 8 5 0 3 0 3 1 0 WW0001 Secondary Route 0 5 0 8 5 0 3 10 3 1 0 WW0100 Secondary Route 0 5 10 8 5 0 3 0 3 1 0 G00137 Primary Route 0 5 10 8 5 0 3 0 3 0 0 0 0 3 0 3 0 0 0 0 0 0 0 0 0 0 0 0 0 3 0 3 0		
WW0091 Secondary Route 0 5 0 8 5 0 3 10 3 1 0 WW00100 Secondary Route 0 5 10 8 5 0 3 0 3 1 0 GO0121 Primary Route 0 5 10 8 5 0 3 0 3 0 0 0 GO0121 Primary Route 0 5 10 8 5 5 3 0 3 0 0 0 10 8 5 5 3 0 3 0		
WW0100 Secondary Route 0 5 10 8 5 0 3 0 3 1 0 GO0121 Primary Route 0 5 10 8 5 0 3 0 3 0 0 0 GO0139 Tertiary Route 0 8 10 0 5 5 3 0 3 0 0 0 TE0017 Secondary Route 0 5 10 0 5 5 3 0 3 0 0 0 WT0043 Tertiary Route 0 5 10 8 5 0 3 0 3 0		
GO0121 Primary Route 0 5 10 8 5 0 3 0 3 0 0 GO0139 Tertiary Route 0 0 10 8 5 5 3 0 3 0 0 0 TE0017 Secondary Route 0 5 10 0 5 5 3 0 3 0 0 0 Tetiary Route 0 5 10 0 5 8 3 0 3 0 0 0 WT0043 Tertiary Route 0 5 10 8 5 0 3 0 3 0 0 0 WT0047 Tertiary Route 0 5 10 8 5 0 3 0 3 0 0 0 0 0 0 0 0 0 0 0 0 0 0 0 0 0		
G00139 Tertiary Route 0 10 8 5 5 3 0 3 0 0 TE0017 Secondary Route 0 5 10 0 5 5 3 0 3 0 0 TE0023 Tertiary Route 0 5 10 0 5 8 3 0 3 0 0 0 WT0043 Tertiary Route 0 5 10 8 5 0 3 0 3 0 0 0 WT0047 Tertiary Route 0 5 10 8 5 0 3 0 3 0 0 0 WT0053 Tertiary Route 0 5 10 8 5 0 3 0 3 0 0 0 0 0 0 0 0 0 0 0 0 0 0 0 0 0 0		
TE0017 Secondary Route 0 8 10 0 5 5 3 0 3 0 0 TE0023 Tertiary Route 0 5 10 0 5 8 3 0 3 0 0 0 WT0043 Tertiary Route 0 5 10 8 5 0 3 0 3 0 0 0 WT0049 Tertiary Route 0 5 10 8 5 0 3 0 3 0 0 0 WT0053 Primary Route 0 5 10 8 5 0 3 0 3 0 0 0 WT0055 Tertiary Route 0 5 10 8 5 0 3 0 3 0 0 0 0 0 0 0 0 0 0 0 0 0 0 0 0		
TE0023 Tertiary Route 0 5 10 0 5 8 3 0 3 0 0 WT0043 Tertiary Route 0 5 10 8 5 0 3 0 3 0 0 3 0 0 3 0 0 3 0 0 3 0 0 3 0 0 3 0 0 3 0 0 3 0 0 3 0 0 3 0 0 3 0 0 3 0		0 01 101
WT0043 Tertiary Route 0 5 10 8 5 0 3 0 3 0 0 WT0047 Tertiary Route 0 5 10 8 5 0 3 0 3 0 0 0 WT0049 Tertiary Route 0 5 10 8 5 0 3 0 3 0 0 0 WT0053 Primary Route 0 5 10 8 5 0 3 0 3 0 0 0 WT0057 Tertiary Route 0 5 10 8 5 0 3 0 3 0		
WT0047 Tertiary Route 0 5 10 8 5 0 3 0 3 0 0 WT0049 Tertiary Route 0 5 10 8 5 0 3 0 3 0		• • • •
WT0049 Tertiary Route 0 5 10 8 5 0 3 0 3 0 0 WT0053 Primary Route 0 5 10 8 5 0 3 0 3 0 0 0 0 WT0055 Tertiary Route 0 5 10 8 5 0 3 0 3 0		
WT0053 Primary Route 0 5 10 8 5 0 3 0 3 0 0 WT0055 Tertiary Route 0 5 10 8 5 0 3 0 3 0 0 0 WT0057 Tertiary Route 0 5 10 8 5 0 3 0 3 0		
WT0055 Tertiary Route 0 5 10 8 5 0 3 0 3 0 0 WT0057 Tertiary Route 0 5 10 8 5 0 3 0 3 0		
WT0057 Tertiary Route 0 5 10 8 5 0 3 0 3 0 0 WW0097 Secondary Route 0 5 0 8 5 5 3 0 3 0 0 0 WW0104 Primary Route 0 5 10 8 5 0 3 0 3 0		
WW0097 Secondary Route 0 5 0 8 5 5 3 0 3 5 0 WW0104 Primary Route 0 5 10 8 5 0 3 0 3 0		
WW0104 Primary Route 0 5 10 8 5 0 3 0 3 0 0 GO0129 Primary Route 0 5 0 8 5 6 3 0 5 1 00 TE0011 Secondary Route 0 5 10 0 5 6 3 0 3 1 0 TE0015 Tertiary Route 0 5 10 0 5 5 3 0 5 0 0 TE0015 Tertiary Route 0 5 10 0 5 0 5 0 5 0 0 0 0 0 5 0 5 0		• • • •
GO0129 Primary Route 0 5 0 8 5 6 3 0 5 1 0 TE0011 Secondary Route 0 5 10 0 5 6 3 0 3 1 0 TE0015 Tertiary Route 0 5 10 0 5 5 3 0 3 1 0 TE0027 Secondary Route 0 5 10 0 5 0 5 0 5 0 0 0 5 0 5 0		
TE0011 Secondary Route 0 5 10 0 5 6 3 0 3 1 0 TE0015 Tertiary Route 0 5 10 0 5 5 3 0 3 1 0 TE0015 Tertiary Route 0 5 10 0 5 5 3 0 5 0 0 TE0027 Secondary Route 0 5 10 0 5 0 5 3 0 5 3 0 5 0		
Tettary Route 0 5 10 0 5 5 3 0 5 0 0 TE0027 Secondary Route 0 5 10 0 5 0 5 0 5 3 0 5 3 0 TE0032 Tertiary Route 0 5 10 0 5 5 3 0 5 3 0 5 3 0 5 0 0 0 WW0082 Secondary Route 0 8 0 8 5 5 3 0 3 0		
TE0027 Secondary Route 0 5 10 0 5 0 5 0 5 3 00 TE0032 Tertiary Route 0 5 10 0 5 5 3 0 5 0 0 0 WW0082 Secondary Route 0 8 0 8 5 5 3 0 3 0 0 0 WW0083 Secondary Route 0 5 0 8 5 5 0 3 0		
Tetiary Route 0 5 10 0 5 5 3 0 5 0 0 WW0082 Secondary Route 0 8 0 8 5 5 3 0 3 0 0 0 WW0083 Secondary Route 0 5 0 8 5 5 0 3 0 0 0 0 WW0083 Secondary Route 0 8 0 8 5 0 3 0		
WW0082 Secondary Route 0 8 0 8 5 5 3 0 3 0 0 WW0088 Secondary Route 0 5 0 8 5 5 5 0 3 0 0 0 WW0083 Secondary Route 0 8 0 8 5 5 5 0 3 0 0 0 WW0083 Secondary Route 0 8 0 8 5 0 3 0 3 0 0 0 WT0033 Tertiary Route 0 8 10 0 5 0 3 0 3 0		
WW0068 Secondary Route 0 5 0 8 5 5 0 3 0 0 WW0083 Secondary Route 0 8 0 8 5 5 0 3 0 0 0 WT0033 Secondary Route 0 8 0 8 5 0 3 0 3 3 0 0 WT0033 Tertiary Route 0 8 10 0 5 0 3 0 3 0		
WW0083 Secondary Route 0 8 0 8 5 0 3 0 3 3 0 W10033 Tertiary Route 0 8 10 0 5 0 3 0 3 0		
WT0033 Tertiary Route 0 8 10 0 5 0 3 0 3 0 0 WT0044 Tertiary Route 0 0 10 8 5 0 3 0 3 0 0 0 TE0029 Tertiary Route 0 5 10 0 5 0 5 0 3 0 0 0 WT0034 Secondary Route 0 5 10 0 5 0 3 0		
WT0044 Tertiary Route 0 0 10 8 5 0 3 0 3 0 0 TE0029 Tertiary Route 0 5 10 0 5 0 5 0 3 0 0 0 WT0034 Secondary Route 0 5 10 0 5 0 3 0 3 0 0		
TE0029 Tertiary Route 0 5 10 0 5 0 5 0 3 0 0 WT0034 Secondary Route 0 5 10 0 5 0 3 0 3 0 0 0		
WT0034 Secondary Route 0 5 10 0 5 0 3 0 3 0 0		
I WT0046 Tertiany Route 0 5 10 0 5 0 3 0 2 0 0		0 26 154
		0 26 154
		0 25 156
G00140 Tertiary Route 0 5 0 8 5 0 3 0 3 0 0		
		0 24 15
TE0014 Tertiary Route 0 5 0 8 5 0 3 0 3 0 0		0 k1 101
		0 21 160
		0 19 16
		0 19 16
TE0013 Tertiary Route 0 8 0 0 5 0 3 0 3 0 0		· · · · · · · · · · · · · · · · · · ·
WW0111 Tertiary Route 0 0 0 8 5 0 3 0 3 0 0		0 19 161
TE0021 Tertiary Route 0 5 0 3 0 5 0 0	0 5	0 18 165
TE0024 Tertiary Route 0 5 0 5 0 3 0 0 0	0 5	0 16 166
TE0025 Tertiary Route 0 5 0 0 5 0 3 0 3 0 0	0 5	0 16 166

Appendix E: LGA pedestrian crash map



Appendix F: Audit issue maps and rectification costing schedules

169 | Page

