Appendix A: Prioritised list of projects

#### **PROJECT SUMMARY**

Category	No. Of Projects	Length	Cost
TOTAL: L	EVEL 1 PRIORITY	PROJECTS	\$179,644,000
LEVEL 1 Signature Project - Gosford to Point Clare Shared Path	1	2,977	\$19,560,000
LEVEL 1 Signature Project - Magenta Shared Path	1	1,055	\$12,730,000
LEVEL1 - All other Priority Route projects	140	122,872	\$147,354,000
TOTAL: LEV	/EL 2 OTHER CO	NNECTIONS	\$158,656,929
LEVEL 2 - All Other Connection projects	198	142,704	\$158,656,929

#### TOTAL ALL PROJECTS

\$338,300,929

#### IEVEL 1 Priority Project List Priority Order for Activity Centre & Petween Centre Connections os for priority project mapping (blue 🗕

Priority	Link ID	Road Name	Suburb	Road To	<ul> <li>refer to the following figur</li> <li>Road From</li> </ul>	Length	Works Description	Width	Cost Rate	Cost	Route Score
nonty			Cuburb		Roud From	Longin	TOTAL: LEVEL 1 PRIO			\$179,644,000	Route coore
1	310	Henry Parry Drive	Gosford	126 Henry Parry Drive	Margin Street	159	Shared Path	2.5m	\$1,000	\$159,000	4.5
2	11	Jindalee Avenue	Point Clare	Brisbane Water Drive	Welwyn Avenue	220	Regional Shared Path	3.0m	\$1,000	\$220,000	4.5
3	224	Central Coast Hwy	Bateau Bay	Passage Road	Cresthaven Avenue	351	Shared Path	2.5m	\$1,000	\$351,000	4.5
4	204	Wilfred Barrett Drive	The Entrance	The Entrance Road	North Side Of Bridge	467	Shared Path	2.5m	\$1,000	\$467,000	4.5
5	279	Brisbane Water Drive	Tascott / Point Clare	Glenrock Parade	Penang Street	844	Shared Path	2.5m	\$1,000	\$844,000	4.5
6	98	Central Coast Hwy	Wamberal / Forresters Beach	Tumbi Road	Bakali Road	1,079	Shared Path	2.5m	\$1,000	\$1,079,000	4.5
7	117	Central Coast Hwy	Bateau Bay	Lumby Drive	Bato Skate Park	1,954	Shared Path	2.5m	\$1,000	\$1,954,000	4.5
8	348	Wilfred Barrett Drive	The Entrance North	Magenta Drive	Pelican Beach Road	2,977	Regional Shared Path	3.0m	Estimate	\$12,730,000	4.5
9	13	Railway Bridge	West Gosford / Point Clare	Althea Place	Central Coast Highway	1,055	Regional Shared Path	3.0m	Estimate	\$19,560,000	4.5
10	15	Pacific Hwy	Wyong / Tuggerah	Johnson Road	North Road	1,457	Regional Shared Path	3.0m	\$2,000	\$2,914,000	4.5
11	357	Kurrawa Avenue	Point Clare	Alukea Avenue	Existing Cycleway	1200	Shared Path	2.5m	Estimate	\$6,500,000	4.5
12	373	Central Coast Highway	West Gosford	Brisbane Water Drive	Yallambee Avenue	120	Shared Path	2.5m	\$1,000	\$120,000	4.5
13	374	Webb Street	East Gosford	Adelaide Street	York Street	435	Regional Shared Path	3.0m	\$2,000	\$870,000	4.5
14	393	Dane Drive	Gosford	Railway Line for Fagans Bay Bridge	CC Highway	200	Shared Path	2.5m	\$1,000	\$200,000	4.5
15	278	Munong Avenue	Point Clare	Brisbane Water Drive	Kurrawa Avenue	38	Shared Path	2.5m	\$1,000	\$38,000	4.0
16	273	Brisbane Water Drive	Point Clare	Kurrawa Avenue	Glenrock Parade	70	Shared Path	2.5m	\$1,000	\$70,000	4.0
17	248	Avoca Drive	Green Point	260 Avoca Drive	-	13	Shared Path	2.5m	\$1,000	\$13,000	4.0
18	250	Avoca Drive	Green Point	Avoca Drive	Kanagra Street	18	Shared Path	2.5m	\$1,000	\$18,000	4.0
19	247	Avoca Drive	Green Point	264 Avoca Drive	Greenslope Drive	29	Shared Path	2.5m	\$1,000	\$29,000	4.0
20	237	Avoca Drive	Green Point	Avoca Drive	Beatties Road	31	Shared Path	2.5m	\$1,000	\$31,000	4.0
21	246	Avoca Drive	Green Point	Aroona Road	Cudgee Close	40	Shared Path	2.5m	\$1,000	\$40,000	4.0
22	229	Avoca Drive	Green Point	Davistown Road	323 Avoca Drive	77	Shared Path	2.5m	\$1,000	\$77,000	4.0
23	233	Avoca Drive	Green Point	404 Avoca Drive	Davistown Road Roundabout	95	Shared Path	2.5m	\$1,000	\$95,000	4.0
24	249	Avoca Drive	Green Point	Aroona Drive	248 Avoca Drive	314	Shared Path	2.5m	\$1,000	\$314,000	4.0
25	238	Avoca Drive	Green Point	Elfin Hill Road	Beatties Road	320	Shared Path	2.5m	\$1,000	\$320,000	4.0
26	304	Terrigal Drive	Erina	Chetwynd Road	331 Terrigal Drive	403	Shared Path	2.5m	\$2,000	\$806,000	4.0
27	1	Terrigal Drive	Erina	331 Terrigal Drive	303 Terrigal Drive	341	Regional Shared Path	3.0m	\$2,000	\$682,000	4.0
28	251	Avoca Drive	Green Point	250 Avoca Drive	Orana Street	421	Shared Path	2.5m	\$1,000	\$421,000	4.0
29	81	Avoca Drive	Kincumber	Boora Boora Road	Wiilesee Crescent	422	Regional Shared Path	3.0m	\$1,000	\$422,000	4.0
30	239	Avoca Drive	Green Point	Elfin Hill Road	Aroona Road	511	Shared Path	2.5m	\$1,000	\$511,000	4.0

Priority	Link ID	Road Name	Suburb	Road To	Road From	Length	Works Description	Width	Cost Rate	Cost	Route Score
31	305	Terrigal Drive	Erina	303 Terrigal Drive	Serpentine Road	552	Shared Path	2.5m	\$1,000	\$552,000	4.0
32	2	Terrigal Drive	Terrigal	Serpentine Road	Duffys Road	799	Regional Shared Path	3.0m	\$2,000	\$1,598,000	4.0
33	3	Terrigal Drive	Terrigal	Bellbird Avenue	Whiting Avenue	937	Regional Shared Path	3.0m	\$2,000	\$1,874,000	4.0
34	54	Avoca Drive	Kincumber / Green Point	Davistown Road	Boora Boora Road	1,270	Regional Shared Path	3.0m	\$1,000	\$1,270,000	4.0
35	47	Tumbi Road	Wamberal	Lea Avenue	Bellevue Road	2,108	Regional Shared Path	3.0m	\$2,000	\$4,216,000	4.0
36	99	Tumbi Road	Tumbi Umbi	Eastern Road	Bellevue Road	3,100	Regional Shared Path	3.0m	\$2,000	\$6,200,000	4.0
37	361	Central Coast Hwy	Erina	Terrigal Drive	Avoca Drive	1650	Regional Shared Path	3.0m	Estimate	\$4,950,000	4.0
38	226	Wallarah Road	Kanwal	Walker Avenue	274 Wallarah Road	116	Shared Path	2.5m	\$450	\$52,200	3.5
39	182	Pacific Hwy	Tuggerah	76 Pacific Highway	Wyong Road	134	Shared Path	2.5m	\$1,000	\$134,000	3.5
40	86	Ocean Beach Road	Woy Woy	Gallipoli Avenue	Waterloo Avenue	241	Regional Shared Path	3.0m	\$1,000	\$241,000	3.5
41	206	Lakedge Avenue	Berkeley Vale	198 Lakedge Avenue	Bundilla Parade	295	Shared Path	2.5m	\$450	\$132,750	3.5
42	200	Sparks Road	Woongarrah	100m north of Peppercorn Avenue	Hiawatha Road	371	Shared Path	2.5m	\$450	\$166,950	3.5
43	38	Victoria Road	Woy Woy	Ocean Beach Road	Edward Street	351	Regional Shared Path	3.0m	\$540	\$189,540	3.5
44	267	Ocean Beach Road	Umina Beach	Gallipoli Avenue	Bourke Road	431	Shared Path	2.5m	\$1,000	\$431,000	3.5
45	164	Lakedge Avenue	Berkeley Vale	Gregory Street	Emerald Place	483	Shared Path	2.5m	\$450	\$217,350	3.5
46	269	Ocean Beach Road	Woy Woy	Rawson Road	Railway Street	526	Shared Path	2.5m	\$1,000	\$526,000	3.5
47	280	Pacific Highway	Wyoming	Pemell Street	Wyoming Road	606	Shared Path	2.5m	\$1,000	\$606,000	3.5
48	296	Ocean Beach Road	Woy Woy	Dunban Road	Rawson Road	611	Shared Path	2.5m	\$1,000	\$611,000	3.5
49	297	Ocean Beach Road	Woy Woy	Waterloo Avenue	Dunban Road	614	Shared Path	2.5m	\$1,000	\$614,000	3.5
50	95	Pacific Hwy	Wyoming	Glennie Street	Pemell Street	614	Regional Shared Path	3.0m	\$1,000	\$614,000	3.5
51	96	Pacific Hwy	Wyoming	Wyoming Road	Manns Road	868	Regional Shared Path	3.0m	\$1,000	\$868,000	3.5
52	9	Narara Valley Drive	Narara	Carrington Street	Pearson Street	951	Regional Shared Path	3.0m	\$540	\$513,540	3.5
53	306	Karalta Road	Erina	Central Coast Highway	Erina Fair East Access	1,159	Shared Path	2.5m	\$450	\$521,550	3.5
54	37	Blackwall Road	Woy Woy	Mcmaster Road	Victoria Road	1,374	Regional Shared Path	3.0m	\$1,000	\$1,374,000	3.5
55	30	Toowoon Bay Road	Long Jetty / Toowoon Bay	Tuggerah Parade	Werrina Parade	1,491	Regional Shared Path	3.0m	\$540	\$805,140	3.5
56	16	Pacific Hwy / Watanobbi Road	Watanobbi / Wyong	North Road	Harrington Close	1,803	Regional Shared Path	3.0m	\$1,000	\$1,803,000	3.5
57	50	Narara Valley Drive	Narara / Niagara Park	Pearson Street	Alan Street	1,881	Regional Shared Path	3.0m	\$540	\$1,015,740	3.5
58	97	Pacific Highway	Lisarow / Ourimbah	Dora Street	Glen Road	1,954	Regional Shared Path	3.0m	\$1,000	\$1,954,000	3.5
59	33	Mann Street	Gosford / North Gosford	Dane Drive	Glennie Street	2,194	Regional Shared Path	3.0m	\$1,000	\$2,194,000	3.5
60	112	Main Road	Toukley / Noraville	Tamar Avenue	Central Coast Highway	2,742	Shared Path	2.5m	\$1,000	\$2,742,000	3.5
61	116	Central Coast Hwy	Long Jetty / The Entrance	Tuggerah Parade	Torrens Avenue	3,583	Shared Path	2.5m	\$1,000	\$3,583,000	3.5
62	21	Wallarah Road	Gorokan / Toukley	Lake Haven Drive	Moss Avenue	3,938	Regional Shared Path	3.0m	\$1,000	\$3,938,000	3.5
63	53	Pacific Hwy	Narara / Niagra Park / Lisarow	Manns Road	Dora Street	4,253	Regional Shared Path	3.0m	\$1,000	\$4,253,000	3.5
64	20	Pacific Hwy	Kangy Angy / Tuggerah	Burns Road	Tonkiss Street	6,029	Regional Shared Path	3.0m	\$1,000	\$6,029,000	3.5
65	201a	Sparks Road	Woongarrah	East of Peppercorn Avenue	Mountain View Drive	425	Shared Path	2.5m	\$1,000	\$425,000	3.5
66	201b	Sparks Road	Woongarrah	East of Mountain View Drive	Pacific Highway	360	Shared Path	2.5m	\$1,000	\$360,000	3.5
67	199	Sparks Road	Woongarrah	Hiawatha Road	Sparks Road	201	Shared Path	2.5m	\$450	\$90,450	3.5
68	62	Maitland Bay Drive	Daleys Point	Maitland Bay Drive	Daley Avenue	110	Regional Shared Path	3.0m	\$1,000	\$110,000	3.0
69	219	Pacific Highway	Kanwal	Wyong Hospital Access	654 Pacific Highway	182	Shared Path	2.5m	\$1,000	\$182,000	3.0
70	83	Davies Street	Kincumber	Warrana Road	Avoca Drive	192	Regional Shared Path	3.0m	\$540	\$103,680	3.0
71	79	Avoca Drive	Kincumber	Kincumber Village Reserve	Davies Street	201	Regional Shared Path	3.0m	\$1,000	\$201,000	3.0
72	63	Maitland Bay Drive	Booker Bay / Blackwall	Booker Bay Road	Orange Grove Road	229	Regional Shared Path	3.0m	\$1,000	\$229,000	3.0
73	80	Avoca Drive	Kincumber	Davies Street	Killuna Road	230	Regional Shared Path	3.0m	\$1,000	\$230,000	3.0
74	106	Pacific Highway	Wadalba	Johns Road	469 Pacific Highway	284	Shared Path	2.5m	\$1,000	\$284,000	3.0

Priority	Link ID	Road Name	Suburb	Road To	Road From	Length	Works Description	Width	Cost Rate	Cost	Route Score
75	218	Pacific Hwy	Hamlyn Terrace	654 Pacific Highway	Pacific Highway	300	Shared Path	2.5m	\$1,000	\$300,000	3.0
76	217	Pacific Hwy	Hamlyn Terrace	Pacific Highway	Louisiana Road	300	Shared Path	2.5m	\$1,000	\$300,000	3.0
77	111	Pacific Hwy	Charmhaven	Jetty Avenue	143 Pacific Highway	253	Regional Shared Path	3.0m	\$1,000	\$253,000	3.0
78	174	Pacific Hwy	Charmhaven	Charmhaven Avenue	Jetty Avenue	306	Shared Path	2.5m	\$1,000	\$306,000	3.0
79	82	Avoca Drive	Kincumber	Willesee Crescent	Carrak Road	262	Regional Shared Path	3.0m	\$1,000	\$262,000	3.0
80	87	Daley Avenue	Daleys Point	Maitland Bay Drive	Helmsman Boulevard	428	Regional Shared Path	3.0m	\$540	\$231,120	3.0
81	114	Pacific Highway	Watanobbi	Amy Close	Lucca Road	553	Shared Path	2.5m	\$1,000	\$553,000	3.0
82	107	Pacific Highway	Wadalba	London Drive	Myrtle Terrace	608	Shared Path	2.5m	\$1,000	\$608,000	3.0
83	108	Pacific Highway	Wadalba	Figtree Boulevard	Louisiana Road	648	Shared Path	2.5m	\$1,000	\$648,000	3.0
84	92	The Scenic Road	Kincumber	Hawke Street	Cullens Road	541	Regional Shared Path	3.0m	\$1,000	\$541,000	3.0
85	88	Empire Bay Drive	Empire Bay	Poole Close	300m south of Awinya Close	587	Regional Shared Path	3.0m	\$1,000	\$587,000	3.0
86	122	Greenfield Road	Empire Bay	Empire Bay Drive	Shelly Beach Road	722	Shared Path	2.5m	\$450	\$324,900	3.0
87	115	Pacific Highway	Watanobbi	Lucca Road	Johns Road	801	Shared Path	2.5m	\$1,000	\$801,000	3.0
88	109	Pacific Highway	Hamlyn Terrace	Wyong Hospital Access	Wallarah Road	1,114	Shared Path	2.5m	\$1,000	\$1,114,000	3.0
89	309	Picnic Parade / Maitland Bay Drive	Ettalong Beach	The Esplanade	Booker Bay Road	1,178	Shared Path	2.5m	\$1,000	\$1,178,000	3.0
90	57	Empire Bay Drive	Empire Bay / Bensville	Currong Road	Kallaroo Road	1,093	Regional Shared Path	3.0m	\$1,000	\$1,093,000	3.0
91	331	Pacific Highway	Charmhaven	Sparks Road	Pacific Highway	1,524	Shared Path	2.5m	\$1,000	\$1,524,000	3.0
92	60	Rickard Road	Daleys Point / Empire Bay	Empire Bay Drive	Kendall Road	1,325	Regional Shared Path	3.0m	\$1,000	\$1,325,000	3.0
93	120	Empire Bay Drive	Bensville	Kallaroo Road	Mackillop Road	2,109	Shared Path	2.5m	\$1,000	\$2,109,000	3.0
94	356	Empire Bay Drive	Empire Bay	Empire Bay Public School	Kallaroo Road	3000	Regional Shared Path	3.0m	\$2,000	\$6,000,000	3.0
95	358	Carrak Road	Kincumber	Existing NE corner (Avoca Drive)	Exsiting SE corner (Foreshore)	310	Shared Path	2.5m	Estimate	\$833,000	3.0
96	359	Melbourne Avenue	Umina Beach	Brisbane Avenue	Existing at Hobart Avenue	130	Shared Path	2.5m	\$1,000	\$130,000	3.0
97	364	Empire Bay Drive	Kincumber	Avoca Drive	Scenic Road	400	Regional Shared Path	3.0m	\$2,000	\$800,000	3.0
98	370	Trafalgar Avenue	Umina Beach	West Street	Wellington Street	220	Shared Path	2.5m	\$1,000	\$220,000	3.0
99	385	Donnison Street	Gosford	Riou Street	Mann Street	345	Shared Path	2.5m	\$1,000	\$345,000	3.0
100	396	Ocean Beach Road	Umina Beach	West Street	The Esplanade	580	Shared Path	2.5m	\$1,000	\$580,000	3.0
101	215	Brush Road	Ourimbah	Brownlee Street	Mill Street	61	Shared Path	2.5m	\$450	\$27,450	2.5
102	170	Goorama Avenue	San Remo	Perouse Avenue	Barker Avenue	69	Shared Path	2.5m	\$450	\$31,050	2.5
103	130	Pacific Highway	Lake Munmorah	275 Pacific Highway	275 Pacific Highway	81	Shared Path	2.5m	\$1,000	\$81,000	2.5
104	169	Goorama Avenue	San Remo	Richardson Road	Perouse Avenue	99	Shared Path	2.5m	\$450	\$44,550	2.5
105	213	Chittaway Road	Ourimbah	Brownlee Street	Sports Field Access	109	Shared Path	2.5m	\$450	\$49,050	2.5
106	129	Pacific Highway	Lake Munmorah	Tall Timbers Road	275 Pacific Highway	122	Shared Path	2.5m	\$1,000	\$122,000	2.5
107	344	Yakkalla Road	Shelly Beach	Yakkalla Road	Central Coast Highway	164	Shared Path	2.5m	\$450	\$73,800	2.5
108	214	Brownlee Road	Ourimbah	Chittaway Road	Brush Road	252	Shared Path	2.5m	\$450	\$113,400	2.5
109	6	York Street	Point Frederick	Olympic Pool	Masons Parade	217	Regional Shared Path	3.0m	\$1,000	\$217,000	2.5
110	271	Railway Street	Woy Woy	Ocean Beach Road	Charlton Street	267	Shared Path	2.5m	\$450	\$120,150	2.5
111	14	Brisbane Water Drive	Woy Woy	Charlton Street	Blackwall Road	317	Regional Shared Path	3.0m	\$1,000	\$317,000	2.5
112	5	Central Coast Hwy	East Gosford	Webb Street	Adelaide Street	513	Regional Shared Path	3.0m	\$2,000	\$1,026,000	2.5
113	17	Alison Road	Wyong	Anzac Avenue	Pacific Highway	747	Regional Shared Path	3.0m	\$540	\$403,380	2.5
114	329	Lukela Avenue / Sunrise Avenue	Halekulani	Woolana Avenue	Natuna Avenue	994	Shared Path	2.5m	\$450	\$447,300	2.5
115	27	Dudley Street	Gorokan	Wallarah Road	Goobarabah Avenue	1,576	Regional Shared Path	3.0m	\$540	\$851,040	2.5
116	78a	Hawke Street	Kincumber	Cochrone Street	Existing at car park	90	Shared Path	2.5m	\$1,000	\$90,000	2.5
117	78	Railway Street	Woy Woy	Shoalhaven Drive	Ocean Beach Road	1,896	Shared Path	2.5m	\$450	\$853,200	2.5
118	178	Pacific Highway	Doyalson	Goorama Avenue	Rutleys Road	5,907	Shared Path	2.5m	\$1,000	\$5,907,000	2.5

Priority	Link ID	Road Name	Suburb	Road To	Road From	Length	Works Description	Width	Cost Rate	Cost	Route Score
119	328	Pacific Highway / Rutleys Road	Mannering Park	Pacific Highway	Griffith Street	4,087	Shared Path	2.5m	\$1,000	\$4,087,000	2.5
120	136	Tall Timbers Road	Kingfisher Shores	187 Tall Timbers Road	Macquarie Shores Home Village	286	Shared Path	2.5m	\$450	\$128,700	2.5
121	135	Tall Timbers Road	Kingfisher Shores	Karkoola Avenue	187 Tall Timbers Road	508	Shared Path	2.5m	\$450	\$228,600	2.5
122	349	Kingfisher Shores	Mannering Park	Tall Timbers Road / Karkoola Avenue	Griffith Street	2,236	Shared Path	2.5m	\$2,000	\$4,472,000	2.5
123	178a	Pacific Highway	Doyalson	Goorama Avenue	Rutleys Road	1,750	Shared Path	2.5m	\$1,000	\$5,907,000	2.5
124	362	Humphreys Road	Kincumber South	Empire Bay Drive	Humphreys Road	75	Regional Shared Path	3.0m	\$2,000	\$150,000	2.5
125	367	Warrana Road	Kincumber	Existing at Reserve Oval	Gunya Road	250	Shared Path	2.5m	\$1,000	\$250,000	2.5
126	368	Samantha Crescent	Kincumber	Gunya Road	Existing at Kincumber Reserve	345	Shared Path	2.5m	\$1,000	\$345,000	2.5
127	372	Gunya Road	Kincumber	Samantha Crescent	Samantha Crescent	315	Shared Path	2.5m	\$1,000	\$315,000	2.5
128	379	Humphreys Road	Kincumber South	Empire Bay Drive	MacKillop Road	575	Regional Shared Path	3.0m	\$1,000	\$575,000	2.5
129	207	Wyong Road	Tuggerah	Gavenlock Road	Pacific Highway	303	Shared Path	2.5m	\$1,000	\$303,000	2.0
130	105	Merinda Avenue	Charmhaven	Dash Road	Moala Parade	605	Shared Path	2.5m	\$450	\$272,250	2.0
131	93	Avoca Drive	Kincumber	Oberton Street	Scenic Highway	1,873	Regional Shared Path	3.0m	\$2,000	\$3,746,000	2.0
132	56	Avoca Drive	Kincumber / Picketts Valley / Avoca Beach	Scenic Highway	Cape Three Points Road	2,157	Regional Shared Path	3.0m	\$2,000	\$4,314,000	2.0
133	351	Elizabeth Bay Drive	Budgewoi Penninsula	Mimosa Road	Greenacre Avenue	3,671	Regional Shared Path	3.0m	\$1,000	\$3,671,000	2.0
134	355	Ourringo Street	Budgewoi	Mimosa Road	Budgewoi Road	1,245	Shared Path	2.5m	\$450	\$560,250	2.0
135	26	Goobarabah Avenue	Lake Haven	Lake Haven Drive	Gorokan Drive	481	Regional Shared Path	3.0m	\$540	\$259,740	1.5
136	4	Terrigal Esplanade	Terrigal	Campbell Crescent	The Haven	505	Regional Shared Path	3.0m	\$1,000	\$505,000	1.5
137	28	Lake Haven Park	Lake Haven	Goobarabah Avenue	Dash Road	567	Regional Shared Path	3.0m	\$540	\$306,180	1.5
138	44	The Esplanade	Umina Beach	Sydney Avenue	Norman Street	831	Regional Shared Path	3.0m	\$1,000	\$831,000	1.5
139	74	Scenic Highway	Kincumber / Picketts Valley / Terrigal	Kurrawyba Avenue	The Haven	994	Regional Shared Path	3.0m	\$1,000	\$994,000	1.5
140	363	Malinya Road	Davistown	Coomal Avenue	Henderson Road	800	Shared Path	2.5m	\$2,000	\$1,600,000	1.0
141	376	Manns Road	Narara	Narara Valley Drive	Pacific Highway	200	Shared Path	2.5m	\$1,000	\$200,000	0.5
142	68	Avoca Drive	Avoca Beach	Cape Three Points Road	Burns Street	1,023	Regional Shared Path	3.0m	\$1,000	\$1,023,000	0.5

iority	Link ID	Road Name	Suburb	Priority Corridors	Road From	Length	Works Description	Width	Cost Rate	Cost	Route Score
							TOTAL: LEVEL 2 PRIO		-	\$158,656,929	
-	152	Chittaway Road	Chittaway Bay	Kauai Avenue	Chittaway Road	24	Shared Path	2.5m	\$450	\$10,800	0.0
-	186	Summerland Point Recreational Reserve	Summerland Point	Facility Building	Existing Path	27	Shared Path	2.5m	\$450	\$12,150	0.0
-	171	Goorama Avenue	San Remo	Barker Avenue	Highview Avenue	34	Shared Path	2.5m	\$450	\$15,300	0.0
-	189	Charmhaven Avenue	Charmhaven	Alan Avenue	Pacific Highway	40	Shared Path	2.5m	\$450	\$18,000	0.0
-	165	Lakedge Avenue	Berkeley Vale	17 Lakedge Avenue	Existing Path	51	Shared Path	2.5m	\$450	\$22,950	0.0
-	175	Yangoora Street	Killarney Vale	Tasman Avenue	Reserve	53	Shared Path	2.5m	\$450	\$23,850	0.0
-	151	Chittaway Road	Chittaway Bay	Moloki Avenue	Kauai Avenue	64	Shared Path	2.5m	\$450	\$28,800	0.0
-	153	Woodbury Park Drive	Mardi	Woolmers Crescent	Brickendon Avenue	64	Shared Path	2.5m	\$450	\$28,800	0.0
-	150	Chittaway Road	Chittaway Bay	Aston Wilde Drive	Moloki Avenue	66	Shared Path	2.5m	\$450	\$29,700	0.0
-	180	Cresthaven Avenue	Bateau Bay	Lancaster Parade	Aurora Place	71	Shared Path	2.5m	\$450	\$31,950	0.0
-	210	Van Stappen Road	Wadalba	Figtree Boulevard	Orchid Way	74	Shared Path	2.5m	\$450	\$33,300	0.0
-	313	Brisbane Water Drive	Point Clare	Brisbane Water Drive	Koolinda Avenue	17	Shared Path	2.5m	\$2,000	\$34,000	0.0
-	197	Louisiana Road	Kanwal	Wahroonga Road	165 Louisiana Road	84	Shared Path	2.5m	\$450	\$37,800	0.0
-	145	Albert Warner Drive	Wallarah	St Albans Road	Albert Warner Drive	86	Shared Path	2.5m	\$450	\$38,700	0.0
-	160	Mulloway Road	Chain Valley Bay	Tarwhine Avenue	Trevally Avenue	89	Shared Path	2.5m	\$450	\$40,050	0.0
-	172	O'Leander Street	Norah Head	Evans Road	Central Coast Highway	95	Shared Path	2.5m	\$450	\$42,750	0.0
-	161	Mulloway Road	Chain Valley Bay	Teraglin Drive	Tarwhine Avenue	96	Shared Path	2.5m	\$450	\$43,200	0.0
-	216	Lindsay Street	Long Jetty	Koorinda Avenue	Waterview Street	106	Shared Path	2.5m	\$450	\$47,700	0.0
-	188	Summerland Point Recreational Reserve	Summerland Point	East towards Existing Path	Reserve access road	109	Shared Path	2.5m	\$450	\$49,050	0.0
-	163	Hutton Road	The Entrance North	Roberts Street	42 Hutton Road	110	Shared Path	2.5m	\$450	\$49,500	0.0
-	228	Craigee Avenue	Hamlyn Terrace	Wiowera Road	Pacific Highway	110	Shared Path	2.5m	\$450	\$49,500	0.0
-	402	Pier Avenue	Saratoga	Steyne Road	Saratoga Oval	50	Shared Path	2.5m	\$1,000	\$50,000	0.0
-	404	Reserve	Wamberal	Terrigal Lagoon Foreshore Cycleway	Foreshore to Bundara Avenue	50	Shared Path	2.5m	\$1,000	\$50,000	0.0
-	142	Woongarragh Neighbourhood Park	Woongarrah	Sun Orchid Road	Waterside Drive	113	Shared Path	2.5m	\$450	\$50,850	0.0
-	22	Moss Avenue	Toukley / Canton Beach	Crossingham Street	Yaralla Street	97	Regional Shared Path	3.0m	\$540	\$52,380	0.0
-	196	Wahroonga Road	Kanwal	140 Wahroonga Road	Louisiana Road	121	Shared Path	2.5m	\$450	\$54,450	0.0
-	198	Off-Road Link	Hamlyn Terrace	Gahnia Place	Lakewood Drive	136	Shared Path	2.5m	\$450	\$61,200	0.0
-	147	Albert Warner Drive	Wallarah	Aldenham Road	Railway Road	144	Shared Path	2.5m	\$450	\$64,800	0.0
-	146	Albert Warner Drive	Wallarah	St Albans Road	Aldenham Road	148	Shared Path	2.5m	\$450	\$66,600	0.0
-	42	Lorinya Avenue	Ettalong Beach	Beach Street	Uligandi Street	126	Regional Shared Path	3.0m	\$540	\$68,040	0.0
-	128	Summerland Road	Gwandalan	150m west of Kanangra Drive	Kanangra Drive	155	Shared Path	2.5m	\$450	\$69,750	0.0
-	143	Hamlyn Road	Hamlyn Terrace	Warnervale Road	Kite Crescent	171	Shared Path	2.5m	\$450	\$76,950	0.0
-	211	Pacific Highway	Blue Haven	On-Ramp	Motorway	78	Shared Path	2.5m	\$1,000	\$78,000	0.0
-	113	Evans Road	Canton Beach	Brentwood Place	O'Leander Street	181	Shared Path	2.5m	\$450	\$81,450	0.0
-	41	Beach Street	Ettalong Beach	Lorinya Avenue	Broken Bay Road	157	Regional Shared Path	3.0m	\$540	\$84,780	0.0
-	227	Craigee Avenue	Kanwal	Rolfe Avenue	Kanwal Public School	191	Shared Path	2.5m	\$450	\$85,950	0.0
-	337	Louisiana Road	Hamlyn Terrace	87 Louisiana Road	Clinton Way	193	Shared Path	2.5m	\$450	\$86,850	0.0
-	409	Myler Avenue	Empire Bay	Gordon Road	Foreshore Reserve	90	Shared Path	2.5m	\$1,000	\$90,000	0.0
-	281	Pacific Highway	Wyoming	Wyoming Road	Pemell Street	47	Shared Path	2.5m	\$2,000	\$94,000	0.0
-	19	Green Close	Mardi	Woodbury Park Drive	Gavenlock Road	177	Regional Shared Path	3.0m	\$540	\$95,580	0.0
-	193	Pacific Highway	Tuggerah	Tonkiss Street	Pacific Highway	103	Shared Path	2.5m	\$1,000	\$103,000	0.0
-	181	Coleridge Road	Bateau Bay	Shakespeare Avenue	Central Coast Highway	229	Shared Path	2.5m	\$450	\$103,050	0.0

Priority	Link ID	Road Name	Suburb	Road To	Road From	Length	Works Description	Width	Cost Rate	Cost	Route Score
-	202	Off-Road Link	Hamlyn Terrace	Hamlyn Road	Pardalote Parade	229	Shared Path	2.5m	\$450	\$103,050	0.0
-	191	Chittaway Road	Ourimbah	Pacific Highway	Chittaway Road	105	Shared Path	2.5m	\$1,000	\$105,000	0.0
-	405	Reserve	Wamberal	Terrigal Lagoon Foreshore Cycleway	Foreshore to Wallent Close	105	Shared Path	2.5m	\$1,000	\$105,000	0.0
-	104	Moala Parade	Charmhaven	Stratford Avenue	Merinda Avenue	258	Shared Path	2.5m	\$450	\$116,100	0.0
-	285	Victoria Street	Norah Head	Bungary Rd	Soldiers Point Drive	118	Shared Path	2.5m	\$1,000	\$118,220	0.0
-	187	Summerland Point Recreational Reserve	Summerland Point	Existing Path	Government Road	281	Shared Path	2.5m	\$450	\$126,450	0.0
-	333	Warnervale Road	Hamlyn Terrace	Mornarch Drive	Warnervale Road	129	Shared Path	2.5m	\$1,000	\$129,000	0.0
-	148	Chittaway Road	Chittaway Bay	Lakedge Avenue	Chittaway Road	291	Shared Path	2.5m	\$450	\$130,950	0.0
-	149	Chittaway Road	Chittaway Bay	Chittaway Road	Aston Wilde Drive	293	Shared Path	2.5m	\$450	\$131,850	0.0
-	144	Warnervale Road	Hamlyn Terrace	Primrose Drive	Hamlyn Road	134	Shared Path	2.5m	\$1,000	\$134,000	0.0
-	194	Wahroonga Road	Kanwal	Kanwal Age Care Access	100 Wahroonga Road	300	Shared Path	2.5m	\$450	\$135,000	0.0
-	195	Wahroonga Road	Kanwal	100 Wahroonga Road	140 Wahroonga Road	300	Shared Path	2.5m	\$450	\$135,000	0.0
-	203	Central Coast Hwy	Noraville	Main Road	Ada Avenue	137	Shared Path	2.5m	\$1,000	\$137,000	0.0
-	137	Bungary Road	Norah Head	Central Coast Highway	Park Street	140	Shared Path	2.5m	\$1,000	\$140,000	0.0
-	221	Eastern Road	Killarney Vale	Mawson Drive	Tuggerah Football Club	146	Shared Path	2.5m	\$1,000	\$146,000	0.0
-	225	Central Coast Hwy	Bateau Bay	Cresthaven Avenue	Lumby Drive	148	Shared Path	2.5m	\$1,000	\$148,000	0.0
-	94	Duffys Road	Terrigal	King Avenue	Terrigal Drive	275	Regional Shared Path	3.0m	\$540	\$148,500	0.0
-	286	Serpentine Road	Erina Heights	Vicary Road	Central Coast Highway	344	Shared Path	2.5m	\$450	\$154,800	0.0
-	179	Cresthaven Avenue	Bateau Bay	Aurora Place	Dunning Avenue	158	Shared Path	2.5m	\$1,000	\$158,000	0.0
-	162	Teraglin Drive	Chain Valley Bay	Mulloway Road	40 Teraglin Drive	357	Shared Path	2.5m	\$450	\$160,650	0.0
-	209	Van Stappen Road	Wadalba	Orchid Way	End (East Of Mascot Avenue)	360	Shared Path	2.5m	\$450	\$162,000	0.0
-	157	Cresthaven Avenue	Bateau Bay	Lancaster Parade	Morely Avenue	167	Shared Path	2.5m	\$1,000	\$167,000	0.0
-	39	Charlton Street	Woy Woy	Victoria Road	Railway Street	311	Regional Shared Path	3.0m	\$540	\$167,940	0.0
-	366	Frederick Street	East Gosford	Duke Street	York Street	170	Shared Path	2.5m	\$1,000	\$170,000	0.0
-	298	Irwan Street	Saratoga	Steyne Road	Saratoga Wetland	387	Shared Path	2.5m	\$450	\$174,150	0.0
-	156	Cresthaven Avenue	Bateau Bay	Lancaster Parade	Lamb Close	175	Shared Path	2.5m	\$1,000	\$175,000	0.0
-	341	Chittaway Road	Chittaway Bay	Chittaway Bay Public School	Kauai Avenue	390	Shared Path	2.5m	\$450	\$175,500	0.0
-	168	Bungary Road	Norah Head	Mitchell Street	Maitland Street	182	Shared Path	2.5m	\$1,000	\$182,000	0.0
-	315	Brisbane Water Drive (North Side)	Point Clare	Koolinda Avenue	Girralong Avenue	91	Shared Path	2.5m	\$2,000	\$182,000	0.0
-	295	Brisbane Water Drive	Woy Woy	Brickwharf Road	Brisbane Water	94	Shared Path	2.5m	\$2,000	\$188,000	0.0
-	121	Davistown Road	Davistown	Mccauley Street	Emora Avenue	419	Shared Path	2.5m	\$450	\$188,550	0.0
-	159	Cresthaven Avenue	Bateau Bay	Lancaster Parade	Dunning Avenue	196	Shared Path	2.5m	\$1,000	\$196,000	0.0
-	314	Brisbane Water Drive (South Side)	Point Clare	Koolinda Avenue	Girralong Avenue	98	Shared Path	2.5m	\$2,000	\$196,000	0.0
-	40	George Street	Woy Woy	Victoria Road	Railway Street	364	Regional Shared Path	3.0m	\$540	\$196,560	0.0
-	84	Fyffe Lane	Umina Beach	The Esplanade	West Street	364	Regional Shared Path	3.0m	\$540	\$196,560	0.0
-	390	Showground Road	Gosford	Pemell Street	Showground Road	200	Shared Path	2.5m	\$1,000	\$200,000	0.0
-	101	Dudley Street	Lake Haven	Goobarabah Avenue	Chelmsford Road East	454	Shared Path	2.5m	\$450	\$204,300	0.0
-	284	Bungary Rd	Norah Head	Maitland Street	Victoria Street	207	Shared Path	2.5m	\$1,000	\$207,388	0.0
-	141	Bungary Road	Norah Head	Macquarie Street	Mitchell Street	208	Shared Path	2.5m	\$1,000	\$208,000	0.0
-	205	Cresthaven Avenue	Bateau Bay	Sherwood Close	Parkview Place	212	Shared Path	2.5m	\$1,000	\$212,000	0.0
-	140	Bungary Road	Norah Head	Cliff Street	Macquarie Street	215	Shared Path	2.5m	\$1,000	\$215,000	0.0
-	139	Bungary Road	Norah Head	Henderson Street	Cliff Street	220	Shared Path	2.5m	\$1,000	\$220,000	0.0
-	380	Fairview Street	Woy Woy	Fairview Street via Oval	Edward Street	220	Shared Path	2.5m	\$1,000	\$220,000	0.0
-	138	Bungary Road	Norah Head	Park Street	Henderson Street	222	Shared Path	2.5m	\$1,000	\$222,000	0.0

Priority	Link ID	Road Name	Suburb	Road To	Road From	Length	Works Description	Width	Cost Rate	Cost	Route Score
-	155	Cresthaven Avenue	Bateau Bay	Lamb Close	Sir Joseph Bank Drive	233	Shared Path	2.5m	\$1,000	\$233,000	0.0
-	282	Koninderie Parade	Narara	Yurunga Avenue	End (East Of Willari Avenue)	524	Shared Path	2.5m	\$450	\$235,800	0.0
-	339	River Road	Wyong	Panonia Road	Rankens Court	537	Shared Path	2.5m	\$450	\$241,650	0.0
-	391	Spring Avenue	Springfield	Wells Street	Newcastle Street	245	Shared Path	2.5m	\$1,000	\$245,000	0.0
-	158	Cresthaven Avenue	Bateau Bay	Morely Avenue	Lancaster Parade	250	Shared Path	2.5m	\$1,000	\$250,000	0.0
-	394	Parsons Road	Lisarow	Pacific Highway	Newling Street	250	Shared Path	2.5m	\$1,000	\$250,000	0.0
-	90	Broula Road	Kincumber South	Mackillop Road	Cockle Bay	252	Regional Shared Path	3.0m	\$1,000	\$252,000	0.0
-	317	Brisbane Water Drive (North Side)	Point Clare	Tania Drive	162 Brisbane Water Drive	128	Shared Path	2.5m	\$2,000	\$256,000	0.0
-	126	Summerland Road	Summerland Point	Cams Boulevard	Omega Avenue	574	Shared Path	2.5m	\$450	\$258,300	0.0
-	220	Eastern Road	Killarney Vale	Northumberland Avenue	Mawson Drive	265	Shared Path	2.5m	\$1,000	\$265,000	0.0
-	346	Adelaide Street	East Gosford	Victoria Street	Russell Street	265	Shared Path	2.5m	\$1,000	\$265,000	0.0
-	185	Moss Avenue	Toukley	Crossingham Street	Yaralla Street	266	Shared Path	2.5m	\$1,000	\$266,000	0.0
-	332	Warnervale Road	Hamlyn Terrace	Louisiana Road	Skye Close	269	Shared Path	2.5m	\$1,000	\$269,000	0.0
-	321	Yallambee Avenue	West Gosford	Central Coast Highway	Yallambee Avenue	278	Shared Path	2.5m	\$1,000	\$278,000	0.0
-	395	Newling Street	Lisarow	Lisarow High School	Parsons Road	280	Shared Path	2.5m	\$1,000	\$280,000	0.0
-	192	Pacific Highway	Tuggerah	Tambelin Street	Pacific Highway	300	Shared Path	2.5m	\$1,000	\$300,000	0.0
-	173	O'Leander Street	Norah Head	Brisbane Street	Brisbane Road	694	Shared Path	2.5m	\$450	\$312,300	0.0
-	386	Day Street	Wyoming	Chamerlain Road	HN48 (Alan Davidson Park)	315	Shared Path	2.5m	\$1,000	\$315,000	0.0
-	408	Pine Avenue	Davistown	Kincumber Crescent.	Lilli Pilli Street	320	Shared Path	2.5m	\$1,000	\$320,000	0.0
-	208	Orchid Way	Wadalba	Hulda Road	Figtree Boulevard	731	Shared Path	2.5m	\$450	\$328,950	0.0
-	124	Kanangra Drive	Gwandalan	Parraweena Road	Bonny Boy Way	742	Shared Path	2.5m	\$450	\$333,900	0.0
-	25	Laken Haven Drive	Kanwal / Gorokan	Wallarah Road	Hillsdale Close	337	Regional Shared Path	3.0m	\$1,000	\$337,000	0.0
-	399	Reserve	Bensville	Empire Bay Drive through reserve	Kallaroo Road	340	Shared Path	2.5m	\$1,000	\$340,000	0.0
-	35	Baker Street	Gosford	Central Coast Highway	Mann Street	634	Regional Shared Path	3.0m	\$540	\$342,360	0.0
-	45	Woy Woy Road	Kariong / Woy Woy Bay / Woy Woy	Dandaloo Street	Central Coast Highway	349	Regional Shared Path	3.0m	\$1,000	\$349,000	0.0
-	401	Reserve	Terrigal	Thames Drive through reserve	Windermere Drive	175	Shared Path	2.5m	\$2,000	\$350,000	0.0
-	125	Kanangra Drive	Gwandalan	Summerland Road	Heritage Walk	807	Shared Path	2.5m	\$450	\$363,150	0.0
-	381	Deane Street	Narara	Narara Valley Drive	Hanlan Street South	365	Shared Path	2.5m	\$1,000	\$365,000	0.0
-	411	South Street	Umina Beach	South Street (eastern side)	South Street	370	Shared Path	2.5m	\$1,000	\$370,000	0.0
-	190	Chittaway Road	Ourimbah	Brownlee Street	The Boulevarde	372	Shared Path	2.5m	\$1,000	\$372,000	0.0
-	384	Henderson Road	Saratoga	Malinya Road	High Street	375	Shared Path	2.5m	\$1,000	\$375,000	0.0
-	389	Newcastle Street	Springfield	Springfield Road	Spring Avenue	380	Shared Path	2.5m	\$1,000	\$380,000	0.0
-	302	Central Coast Hwy	Somersby	Central Coast Highway	F3 (south exit)	401	Shared Path	2.5m	\$1,000	\$401,000	0.0
-	36	Beane Street W	West Gosford	Racecourse Road	Manns Road	406	Regional Shared Path	3.0m	\$1,000	\$406,000	0.0
-	320	Brisbane Water Drive (East Side)	Point Clare	Manooka Road	258 Brisbane Water Drive	210	Shared Path	2.5m	\$2,000	\$420,000	0.0
-	127	Summerland Road	Gwandalan	Cams Boulevard	150m west of Kanangra Drive	965	Shared Path	2.5m	\$450	\$434,250	0.0
-	388	Willow Road	Springfield	Barralong Road	Springfield Road	435	Shared Path	2.5m	\$1,000	\$435,000	0.0
-	34	Batley Street / Faunce Street	Gosford	Racecourse Road	Showground Road	815	Regional Shared Path	3.0m	\$540	\$440,100	0.0
-	55	Mackillop Road	Kincumber South	Humphreys Road	Empire Bay Drive	817	Regional Shared Path	3.0m	\$540	\$441,180	0.0
-	338	Wahroonga Road	Wyongah	Pearce Road	Tuggerawong Road	982	Shared Path	2.5m	\$450	\$441,900	0.0
-	382	Reserve	Terrigal	Kings Avenue	Charles Kay Drive	450	Shared Path	2.5m	\$1,000	\$450,000	0.0
-	319	Brisbane Water Drive (West Side)	Point Clare	Manooka Road	241 Brisbane Water Drive	230	Shared Path	2.5m	\$2,000	\$460,000	0.0
-	406	Reserve	Saratoga	Pier Avenue	Existing	475	Shared Path	2.5m	\$1,000	\$475,000	0.0
-	345	Showground Road	Narara	Manns Road	Maliwa Road	496	Shared Path	2.5m	\$1,000	\$496,000	0.0

Priority	Link ID	Road Name	Suburb	Road To	Road From	Length	Works Description	Width	Cost Rate	Cost	Route Score
-	412	Pacific Highway	Lake Munmorah	Elizabeth Bay Drive	Parklees Village	500	Shared Path	2.5m	\$1,000	\$500,000	0.0
-	91	Village Road / Mimosa Avenue	Saratoga	Brooklyn Road	Davistown Road	928	Regional Shared Path	3.0m	\$540	\$501,120	0.0
-	316	Brisbane Water Drive (North Side)	Point Clare	Koolinda Avenue	Tania Drive	255	Shared Path	2.5m	\$2,000	\$510,000	0.0
-	43	Barrenjoey Road	Ettalong Beach / Blackwall	Uligandi Street	Maitland Bay Road	512	Regional Shared Path	3.0m	\$1,000	\$512,000	0.0
-	311	Brisbane Water Drive	Point Clare	Lorraine Avenue	Penang Street	258	Shared Path	2.5m	\$2,000	\$516,000	0.0
-	85	Hillview Street	Woy Woy	Veron Road	Railway Street	962	Regional Shared Path	3.0m	\$540	\$519,480	0.0
-	268	Veron Road	Umina Beach	Hillview Street	Ocean Beach Road	1,166	Shared Path	2.5m	\$450	\$524,700	0.0
-	365	Bowden Road	Woy Woy	Edward Street	Existing on Foreshore	600	Shared Path	2.5m	\$1,000	\$600,000	0.0
-	387	Springfield Road	Springfield	Willow Road	Newcastle Street	635	Shared Path	2.5m	\$1,000	\$635,000	0.0
-	330	Leonard Avenue / Ninth Avenue	Toukley	Seventh Avenue	Central Coast Highway	1,486	Shared Path	2.5m	\$450	\$668,700	0.0
-	29	Fairview Avenue / Dening Street	The Entrance	Tuggerah Parade	Marine Parade	1,266	Regional Shared Path	3.0m	\$540	\$683,640	0.0
-	24	Athol Street / Norman Street	Toukley	Crossingham Street	Leonard Avenue	1,279	Regional Shared Path	3.0m	\$540	\$690,660	0.0
-	89	Palmers Lane	Empire Bay	Empire Bay Drive	Cockle Bay	703	Regional Shared Path	3.0m	\$1,000	\$703,000	0.0
-	318	Brisbane Water Drive (North Side)	Point Clare	162 Brisbane Water Drive	Penang Street	375	Shared Path	2.5m	\$2,000	\$750,000	0.0
-	410	Starboard Avenue	Bensville	Starboard Avenue (Half cct)	Starboard Avenue	750	Shared Path	2.5m	\$1,000	\$750,000	0.0
-	49	Showground Road	Gosford	Central Coast Highway	Etna Street	1,414	Regional Shared Path	3.0m	\$540	\$763,560	0.0
-	7	Manns Road	West Gosford / Narara	Dell Road	Narara Creek Road	788	Regional Shared Path	3.0m	\$1,000	\$788,000	0.0
-	65	Bourke Road	Ettalong Beach / Umina Beach	Ocean Beach Road	Broken Bay Road	1,501	Regional Shared Path	3.0m	\$540	\$810,540	0.0
-	312	Brisbane Water Drive	Point Clare	Lorraine Avenue	Brisbane Water Drive	406	Shared Path	2.5m	\$2,000	\$812,000	0.0
-	342	Grandview Street	Shelly Beach	Shelly Beach Drive	Oaks Avenue	834	Shared Path	2.5m	\$1,000	\$834,000	0.0
-	8	Manns Road	Narara	Narara Creek Road	Showground Road	856	Regional Shared Path	3.0m	\$1,000	\$856,000	0.0
-	339	Johns Road / Murrawal Road	Wyongah	161 Johns Road	Tuggerawong Road	1,936	Shared Path	2.5m	\$450	\$871,200	0.0
-	327	Kanangra Drive	Point Wolstoncroft	New Estate	Point Wolstoncroft	874	Shared Path	2.5m	\$1,000	\$874,000	0.0
-	336	Virgina Road	Warnervale	Warnervale Road	Sparks Road	883	Shared Path	2.5m	\$1,000	\$883,000	0.0
-	383	Althorp Street	East Gosford	Coburg Street	York Street	890	Shared Path	2.5m	\$1,000	\$890,000	0.0
-	100	Lake Road	Tuggerah	Pacific Highway	Lagoon Drive	1,986	Shared Path	2.5m	\$450	\$893,700	0.0
-	48	Showground Road	Narara	Glennie Street	Maliwa Road	954	Regional Shared Path	3.0m	\$1,000	\$954,000	0.0
-	340	Woodbury Park Drive	Mardi	Woolmers Crescent	Green Close	1,068	Shared Path	2.5m	\$1,000	\$1,068,000	0.0
-	378	Ilya Avenue	Erina	Karalta Road	HN48/54 Legge Place	550	Shared Path	2.5m	\$2,000	\$1,100,000	0.0
-	407	Hardys Bay Parade	Killcare	Fishermans Parade, Daleys Point	Hardys Bay Parade	1100	Shared Path	2.5m	\$1,000	\$1,100,000	0.0
-	52	Hanlan Street	Narara	Carrington Street	Pearson Street	1,112	Regional Shared Path	3.0m	\$1,000	\$1,112,000	0.0
-	51	Railway Crescent	Niagara Park / Lisarow	Washington Avenue	Dora Street	2,086	Regional Shared Path	3.0m	\$540	\$1,126,440	0.0
-	70	Davistown Road	Davistown / Saratoga / Yattalunga	High Street	200m north of Elvys Avenue	1,127	Shared Path	2.5m	\$1,000	\$1,127,000	0.0
-	375	Rawson Road	Woy Woy	Woy Woy Road	Edward Street	1130	Shared Path	2.5m	\$1,000	\$1,130,000	0.0
-	119	Barralong Road	Erina	Meadow Road	Central Coast Highway	1,162	Shared Path	2.5m	\$1,000	\$1,162,000	0.0
-	118	Chittaway Road	Ourimbah	Chittaway Road	Burns Road	1,171	Shared Path	2.5m	\$1,000	\$1,171,000	0.0
-	392	Kallaroo Road	Bensville	Waterfront Foreshore	Empire Bay Drive	1225	Shared Path	2.5m	\$1,000	\$1,225,000	0.0
-	347	High Street / Mimosa Street	Saratoga	Davistown Road	Village Road	631	Shared Path	2.5m	\$2,000	\$1,262,000	0.0
-	354	Woy Woy Road	Kariong	Woy Woy Road	Woy Woy Bay Road	1,279	Shared Path	2.5m	\$1,000	\$1,279,000	0.0
-	71	Illoura Reserve	Davistown	Davistown Road	Pyang Avenue	1,338	Regional Shared Path	3.0m	\$1,000	\$1,338,000	0.0
-	343	Bateau Bay Road	Shelly Beach	Lakin Street	Shelly Beach Road	1,356	Shared Path	2.5m	\$1,000	\$1,356,000	0.0
-	31	Shelly Beach Drive	Shelly Beach	Central Coast Highway	Shelly Beach Slsc	1,372	Regional Shared Path	3.0m	\$1,000	\$1,372,000	0.0
-	12	Blackwall Road	Woy Woy	Victoria Road	Brisbane Water Drive	783	Regional Shared Path	3.0m	\$2,000	\$1,566,000	0.0
-	61	Helmsman Boulevard	Daleys Point / Sthuberts Island	Empire Bay Drive	Beachfront Parade	1,626	Regional Shared Path	3.0m	\$1,000	\$1,626,000	0.0

Priority	Link ID	Road Name	Suburb	Road To	Road From	Length	Works Description	Width	Cost Rate	Cost	Route Score
-	397	Copacabana Drive	Copacabana	Pampas Avenue	Cullens Road	840	Shared Path	2.5m	\$2,000	\$1,680,000	0.0
-	335	Warnervale Road	Warnervale	Nikko Road	Minnesota Road	1,715	Shared Path	2.5m	\$1,000	\$1,715,000	0.0
-	326	Kanangra Drive	Chain Valley Bay	Summerland Road	Chain Valley Bay Road	3,874	Shared Path	2.5m	\$450	\$1,743,300	0.0
-	77	Ocean View Drive	Terrigal / Wamberal	Old Gosford Road	Terrigal Drive	1,789	Regional Shared Path	3.0m	\$1,000	\$1,789,000	0.0
-	110	The Corso / Malvina Parade	Lake Haven	Suncrest Parade	Chelmsford Road East	1,887	Regional Shared Path	3.0m	\$1,000	\$1,887,000	0.0
-	323	Manns Road (East Side)	West Gosford	Stockyard Place	Dell Road	1,919	Shared Path	2.5m	\$1,000	\$1,919,000	0.0
-	353	Woy Woy Road	Kariong	Bambara Road	Jeniwa Close	988	Shared Path	2.5m	\$2,000	\$1,976,000	0.0
-	46	Woy Woy Bay Road	Phegans Bay / Woy Woy Bay	Woy Woy Road	Woy Woy Bay Reserve	1,061	Regional Shared Path	3.0m	\$2,000	\$2,122,000	0.0
-	72	King Avenue	Erina / Terrigal	Karalta Road	Duffys Road	2,135	Shared Path	2.5m	\$1,000	\$2,135,000	0.0
-	322	Manns Road (West Side)	West Gosford	Dell Road	Dyer Crescent	2,145	Shared Path	2.5m	\$1,000	\$2,145,000	0.0
-	18	Panonia Road / Mcdonagh Road	Wyong	Pacific Highway	500m east of Lewis Avenue	2,171	Regional Shared Path	3.0m	\$1,000	\$2,171,000	0.0
-	58	Cockle Bay East Side	Bensville / Kincumber South	Palmers Lane	Humphreys Road	2,355	Regional Shared Path	3.0m	\$1,000	\$2,355,000	0.0
-	69	Steyne Road	Saratoga	Willaroo Road	Brooklyn Road	1,286	Regional Shared Path	3.0m	\$2,000	\$2,572,000	0.0
-	398	Davistown Road	Saratoga	Existing at Coomal Avenue	Existing at HN208	1375	Regional Shared Path	3.0m	\$2,000	\$2,750,000	0.0
-	32	Racecourse Road	West Gosford / Gosford	Central Coast Highway	Showground Road	2,813	Regional Shared Path	3.0m	\$1,000	\$2,813,000	0.0
-	64	Booker Bay Road / Ocean View Road	Ettalong Beach / Booker Bay	Existing at Ferry Road Wharf	Maitland Bay Drive	1,843	Regional Shared Path	3.0m	\$2,000	\$3,686,000	0.0
-	76	Willoughby Road	Wamberal / Terrigal	Central Coast Highway	Terrigal Drive	2,207	Regional Shared Path	3.0m	\$2,000	\$4,414,000	0.0
-	66	Cape Three Points Road	Copacabana / Avoca Beach	Cullens Road	Avoca Drive	2,528	Regional Shared Path	3.0m	\$2,000	\$5,056,000	0.0
-	123	Woy Woy Road	Horsfield Bay	Railway Street	Woy Woy Bay Road	2,621	Shared Path	2.5m	\$2,000	\$5,242,000	0.0
-	10	Central Coast Hwy	Kariong / West Gosford	Kangoo Road	Brisbane Water Drive	3,760	Regional Shared Path	3.0m	\$2,000	\$7,520,000	0.0
-	350	Pacific Highway	Wybung	Elizabeth Bay Drive	Pacific Highway	3,812	Shared Path	2.5m	\$2,000	\$7,624,000	0.0
-	352	Scenic Highway	North Avoca	Avoca Drive	Tramway Road	4,274	Shared Path	2.5m	\$2,000	\$8,548,000	0.0
-	167	Scenic Drive	San Remo	Highview Avenue	Slade Park	4,950	Shared Path	2.5m	\$2,000	\$9,900,000	0.0
-	103	Tuggerawong Road	Tacoma To Gorokan	Mcdonagh Road	Wallarah Road	9,937	Shared Path	2.5m	\$1,000	\$9,937,000	0.0

#### LEVEL 1 Priority Project List - Priority Order

Priority	Link ID	Road Name	Suburb	Road To	Road From	Length	Works Description	Width	Cost Rate	Cost	Route Score
	-				-	-	TOTAL	.: ALL PR	OJECTS	\$338,300,929	
27	1	Terrigal Drive	Erina	331 Terrigal Drive	303 Terrigal Drive	341	Regional Shared Path	3.0m	\$2,000	\$682,000	4.0
32	2	Terrigal Drive	Terrigal	Serpentine Road	Duffys Road	799	Regional Shared Path	3.0m	\$2,000	\$1,598,000	4.0
33	3	Terrigal Drive	Terrigal	Bellbird Avenue	Whiting Avenue	937	Regional Shared Path	3.0m	\$2,000	\$1,874,000	4.0
136	4	Terrigal Esplanade	Terrigal	Campbell Crescent	The Haven	505	Regional Shared Path	3.0m	\$1,000	\$505,000	1.5
112	5	Central Coast Hwy	East Gosford	Webb Street	Adelaide Street	513	Regional Shared Path	3.0m	\$2,000	\$1,026,000	2.5
109	6	York Street	Point Frederick	Olympic Pool	Masons Parade	217	Regional Shared Path	3.0m	\$1,000	\$217,000	2.5
-	7	Manns Road	West Gosford / Narara	Dell Road	Narara Creek Road	788	Regional Shared Path	3.0m	\$1,000	\$788,000	0.0
-	8	Manns Road	Narara	Narara Creek Road	Showground Road	856	Regional Shared Path	3.0m	\$1,000	\$856,000	0.0
52	9	Narara Valley Drive	Narara	Carrington Street	Pearson Street	951	Regional Shared Path	3.0m	\$540	\$513,540	3.5
-	10	Central Coast Hwy	Kariong / West Gosford	Kangoo Road	Brisbane Water Drive	3,760	Regional Shared Path	3.0m	\$2,000	\$7,520,000	0.0
2	11	Jindalee Avenue	Point Clare	Brisbane Water Drive	Welwyn Avenue	220	Regional Shared Path	3.0m	\$1,000	\$220,000	4.5
-	12	Blackwall Road	Woy Woy	Victoria Road	Brisbane Water Drive	783	Regional Shared Path	3.0m	\$2,000	\$1,566,000	0.0
9	13	Railway Bridge	West Gosford / Point Clare	Althea Place	Central Coast Highway	1,055	Regional Shared Path	3.0m	Estimate	\$19,560,000	4.5
111	14	Brisbane Water Drive	Woy Woy	Charlton Street	Blackwall Road	317	Regional Shared Path	3.0m	\$1,000	\$317,000	2.5
10	15	Pacific Hwy	Wyong / Tuggerah	Johnson Road	North Road	1,457	Regional Shared Path	3.0m	\$2,000	\$2,914,000	4.5
56	16	Pacific Hwy / Watanobbi Road	Watanobbi / Wyong	North Road	Harrington Close	1,803	Regional Shared Path	3.0m	\$1,000	\$1,803,000	3.5
113	17	Alison Road	Wyong	Anzac Avenue	Pacific Highway	747	Regional Shared Path	3.0m	\$540	\$403,380	2.5
-	18	Panonia Road / Mcdonagh Road	Wyong	Pacific Highway	500m east of Lewis Avenue	2,171	Regional Shared Path	3.0m	\$1,000	\$2,171,000	0.0
-	19	Green Close	Mardi	Woodbury Park Drive	Gavenlock Road	177	Regional Shared Path	3.0m	\$540	\$95,580	0.0
64	20	Pacific Hwy	Kangy Angy / Tuggerah	Burns Road	Tonkiss Street	6,029	Regional Shared Path	3.0m	\$1,000	\$6,029,000	3.5
62	21	Wallarah Road	Gorokan / Toukley	Lake Haven Drive	Moss Avenue	3,938	Regional Shared Path	3.0m	\$1,000	\$3,938,000	3.5
-	22	Moss Avenue	Toukley / Canton Beach	Crossingham Street	Yaralla Street	97	Regional Shared Path	3.0m	\$540	\$52,380	0.0
-	24	Athol Street / Norman Street	Toukley	Crossingham Street	Leonard Avenue	1,279	Regional Shared Path	3.0m	\$540	\$690,660	0.0
-	25	Laken Haven Drive	Kanwal / Gorokan	Wallarah Road	Hillsdale Close	337	Regional Shared Path	3.0m	\$1,000	\$337,000	0.0
135	26	Goobarabah Avenue	Lake Haven	Lake Haven Drive	Gorokan Drive	481	Regional Shared Path	3.0m	\$540	\$259,740	1.5
115	27	Dudley Street	Gorokan	Wallarah Road	Goobarabah Avenue	1,576	Regional Shared Path	3.0m	\$540	\$851,040	2.5
137	28	Lake Haven Park	Lake Haven	Goobarabah Avenue	Dash Road	567	Regional Shared Path	3.0m	\$540	\$306,180	1.5
-	29	Fairview Avenue / Dening Street	The Entrance	Tuggerah Parade	Marine Parade	1,266	Regional Shared Path	3.0m	\$540	\$683,640	0.0
55	30	Toowoon Bay Road	Long Jetty / Toowoon Bay	Tuggerah Parade	Werrina Parade	1,491	Regional Shared Path	3.0m	\$540	\$805,140	3.5
-	31	Shelly Beach Drive	Shelly Beach	Central Coast Highway	Shelly Beach Slsc	1,372	Regional Shared Path	3.0m	\$1,000	\$1,372,000	0.0
-	32	Racecourse Road	West Gosford / Gosford	Central Coast Highway	Showground Road	2,813	Regional Shared Path	3.0m	\$1,000	\$2,813,000	0.0
59	33	Mann Street	Gosford / North Gosford	Dane Drive	Glennie Street	2,194	Regional Shared Path	3.0m	\$1,000	\$2,194,000	3.5
-	34	Batley Street / Faunce Street	Gosford	Racecourse Road	Showground Road	815	Regional Shared Path	3.0m	\$540	\$440,100	0.0
-	35	Baker Street	Gosford	Central Coast Highway	Mann Street	634	Regional Shared Path	3.0m	\$540	\$342,360	0.0
-	36	Beane Street W	West Gosford	Racecourse Road	Manns Road	406	Regional Shared Path	3.0m	\$1,000	\$406,000	0.0
54	37	Blackwall Road	Woy Woy	Mcmaster Road	Victoria Road	1,374	Regional Shared Path	3.0m	\$1,000	\$1,374,000	3.5
43	38	Victoria Road	Woy Woy	Ocean Beach Road	Edward Street	351	Regional Shared Path	3.0m	\$540	\$189,540	3.5
-	39	Charlton Street	Woy Woy	Victoria Road	Railway Street	311	Regional Shared Path	3.0m	\$540	\$167,940	0.0
-	40	George Street	Woy Woy	Victoria Road	Railway Street	364	Regional Shared Path	3.0m	\$540	\$196,560	0.0
-	41	Beach Street	Ettalong Beach	Lorinya Avenue	Broken Bay Road	157	Regional Shared Path	3.0m	\$540	\$84,780	0.0
-	42	Lorinya Avenue	Ettalong Beach	Beach Street	Uligandi Street	126	Regional Shared Path	3.0m	\$540	\$68,040	0.0
-	43	Barrenjoey Road	Ettalong Beach / Blackwall	Uligandi Street	Maitland Bay Road	512	Regional Shared Path	3.0m	\$1,000	\$512,000	0.0

Priority	Link ID	Road Name	Suburb	Road To	Road From	Length	Works Description	Width	Cost Rate	Cost	Route Score
138	44	The Esplanade	Umina Beach	Sydney Avenue	Norman Street	831	Regional Shared Path	3.0m	\$1,000	\$831,000	1.5
-	45	Woy Woy Road	Kariong / Woy Woy Bay / Woy Woy	Dandaloo Street	Central Coast Highway	349	Regional Shared Path	3.0m	\$1,000	\$349,000	0.0
-	46	Woy Woy Bay Road	Phegans Bay / Woy Woy Bay	Woy Woy Road	Woy Woy Bay Reserve	1,061	Regional Shared Path	3.0m	\$2,000	\$2,122,000	0.0
35	47	Tumbi Road	Wamberal	Lea Avenue	Bellevue Road	2,108	Regional Shared Path	3.0m	\$2,000	\$4,216,000	4.0
-	48	Showground Road	Narara	Glennie Street	Maliwa Road	954	Regional Shared Path	3.0m	\$1,000	\$954,000	0.0
-	49	Showground Road	Gosford	Central Coast Highway	Etna Street	1,414	Regional Shared Path	3.0m	\$540	\$763,560	0.0
57	50	Narara Valley Drive	Narara / Niagara Park	Pearson Street	Alan Street	1,881	Regional Shared Path	3.0m	\$540	\$1,015,740	3.5
-	51	Railway Crescent	Niagara Park / Lisarow	Washington Avenue	Dora Street	2,086	Regional Shared Path	3.0m	\$540	\$1,126,440	0.0
-	52	Hanlan Street	Narara	Carrington Street	Pearson Street	1,112	Regional Shared Path	3.0m	\$1,000	\$1,112,000	0.0
63	53	Pacific Hwy	Narara / Niagra Park / Lisarow	Manns Road	Dora Street	4,253	Regional Shared Path	3.0m	\$1,000	\$4,253,000	3.5
34	54	Avoca Drive	Kincumber / Green Point	Davistown Road	Boora Boora Road	1,270	Regional Shared Path	3.0m	\$1,000	\$1,270,000	4.0
-	55	Mackillop Road	Kincumber South	Humphreys Road	Empire Bay Drive	817	Regional Shared Path	3.0m	\$540	\$441,180	0.0
132	56	Avoca Drive	Kincumber / Picketts Valley / Avoca Beach	Scenic Highway	Cape Three Points Road	2,157	Regional Shared Path	3.0m	\$2,000	\$4,314,000	2.0
90	57	Empire Bay Drive	Empire Bay / Bensville	Currong Road	Kallaroo Road	1,093	Regional Shared Path	3.0m	\$1,000	\$1,093,000	3.0
-	58	Cockle Bay East Side	Bensville / Kincumber South	Palmers Lane	Humphreys Road	2,355	Regional Shared Path	3.0m	\$1,000	\$2,355,000	0.0
92	60	Rickard Road	Daleys Point / Empire Bay	Empire Bay Drive	Kendall Road	1,325	Regional Shared Path	3.0m	\$1,000	\$1,325,000	3.0
-	61	Helmsman Boulevard	Daleys Point / Sthuberts Island	Empire Bay Drive	Beachfront Parade	1,626	Regional Shared Path	3.0m	\$1,000	\$1,626,000	0.0
68	62	Maitland Bay Drive	Daleys Point	Maitland Bay Drive	Daley Avenue	110	Regional Shared Path	3.0m	\$1,000	\$110,000	3.0
72	63	Maitland Bay Drive	Booker Bay / Blackwall	Booker Bay Road	Orange Grove Road	229	Regional Shared Path	3.0m	\$1,000	\$229,000	3.0
-	64	Booker Bay Road / Ocean View Road	Ettalong Beach / Booker Bay	Existing at Ferry Road Wharf	Maitland Bay Drive	1,843	Regional Shared Path	3.0m	\$2,000	\$3,686,000	0.0
-	65	Bourke Road	Ettalong Beach / Umina Beach	Ocean Beach Road	Broken Bay Road	1,501	Regional Shared Path	3.0m	\$540	\$810,540	0.0
-	66	Cape Three Points Road	Copacabana / Avoca Beach	Cullens Road	Avoca Drive	2,528	Regional Shared Path	3.0m	\$2,000	\$5,056,000	0.0
142	68	Avoca Drive	Avoca Beach	Cape Three Points Road	Burns Street	1,023	Regional Shared Path	3.0m	\$1,000	\$1,023,000	0.5
-	69	Steyne Road	Saratoga	Willaroo Road	Brooklyn Road	1,286	Regional Shared Path	3.0m	\$2,000	\$2,572,000	0.0
-	70	Davistown Road	Davistown / Saratoga / Yattalunga	High Street	200m north of Elvys Avenue	1,127	Shared Path	2.5m	\$1,000	\$1,127,000	0.0
-	71	Illoura Reserve	Davistown	Davistown Road	Pyang Avenue	1,338	Regional Shared Path	3.0m	\$1,000	\$1,338,000	0.0
-	72	King Avenue	Erina / Terrigal	Karalta Road	Duffys Road	2,135	Shared Path	2.5m	\$1,000	\$2,135,000	0.0
139	74	Scenic Highway	Kincumber / Picketts Valley / Terrigal	Kurrawyba Avenue	The Haven	994	Regional Shared Path	3.0m	\$1,000	\$994,000	1.5
-	76	Willoughby Road	Wamberal / Terrigal	Central Coast Highway	Terrigal Drive	2,207	Regional Shared Path	3.0m	\$2,000	\$4,414,000	0.0
-	77	Ocean View Drive	Terrigal / Wamberal	Old Gosford Road	Terrigal Drive	1,789	Regional Shared Path	3.0m	\$1,000	\$1,789,000	0.0
117	78	Railway Street	Woy Woy	Shoalhaven Drive	Ocean Beach Road	1,896	Shared Path	2.5m	\$450	\$853,200	2.5
116	78a	Hawke Street	Kincumber	Cochrone Street	Existing at car park	90	Shared Path	2.5m	\$1,000	\$90,000	2.5
71	79	Avoca Drive	Kincumber	Kincumber Village Reserve	Davies Street	201	Regional Shared Path	3.0m	\$1,000	\$201,000	3.0
73	80	Avoca Drive	Kincumber	Davies Street	Killuna Road	230	Regional Shared Path	3.0m	\$1,000	\$230,000	3.0
29	81	Avoca Drive	Kincumber	Boora Boora Road	Wiilesee Crescent	422	Regional Shared Path	3.0m	\$1,000	\$422,000	4.0
79	82	Avoca Drive	Kincumber	Willesee Crescent	Carrak Road	262	Regional Shared Path	3.0m	\$1,000	\$262,000	3.0
70	83	Davies Street	Kincumber	Warrana Road	Avoca Drive	192	Regional Shared Path	3.0m	\$540	\$103,680	3.0
-	84	Fyffe Lane	Umina Beach	The Esplanade	West Street	364	Regional Shared Path	3.0m	\$540	\$196,560	0.0
-	85	Hillview Street	Woy Woy	Veron Road	Railway Street	962	Regional Shared Path	3.0m	\$540	\$519,480	0.0
40	86	Ocean Beach Road	Woy Woy	Gallipoli Avenue	Waterloo Avenue	241	Regional Shared Path	3.0m	\$1,000	\$241,000	3.5
80	87	Daley Avenue	Daleys Point	Maitland Bay Drive	Helmsman Boulevard	428	Regional Shared Path	3.0m	\$540	\$231,120	3.0
85	88	Empire Bay Drive	Empire Bay	Poole Close	300m south of Awinya Close	587	Regional Shared Path	3.0m	\$1,000	\$587,000	3.0
-	89	Palmers Lane	Empire Bay	Empire Bay Drive	Cockle Bay	703	Regional Shared Path	3.0m	\$1,000	\$703,000	0.0
-	90	Broula Road	Kincumber South	Mackillop Road	Cockle Bay	252	Regional Shared Path	3.0m	\$1,000	\$252,000	0.0

Priority	Link ID	Road Name	Suburb	Road To	Road From	Length	Works Description	Width	Cost Rate	Cost	Route Score
-	91	Village Road / Mimosa Avenue	Saratoga	Brooklyn Road	Davistown Road	928	Regional Shared Path	3.0m	\$540	\$501,120	0.0
84	92	The Scenic Road	Kincumber	Hawke Street	Cullens Road	541	Regional Shared Path	3.0m	\$1,000	\$541,000	3.0
131	93	Avoca Drive	Kincumber	Oberton Street	Scenic Highway	1,873	Regional Shared Path	3.0m	\$2,000	\$3,746,000	2.0
-	94	Duffys Road	Terrigal	King Avenue	Terrigal Drive	275	Regional Shared Path	3.0m	\$540	\$148,500	0.0
50	95	Pacific Hwy	Wyoming	Glennie Street	Pemell Street	614	Regional Shared Path	3.0m	\$1,000	\$614,000	3.5
51	96	Pacific Hwy	Wyoming	Wyoming Road	Manns Road	868	Regional Shared Path	3.0m	\$1,000	\$868,000	3.5
58	97	Pacific Highway	Lisarow / Ourimbah	Dora Street	Glen Road	1,954	Regional Shared Path	3.0m	\$1,000	\$1,954,000	3.5
6	98	Central Coast Hwy	Wamberal / Forresters Beach	Tumbi Road	Bakali Road	1,079	Shared Path	2.5m	\$1,000	\$1,079,000	4.5
36	99	Tumbi Road	Tumbi Umbi	Eastern Road	Bellevue Road	3,100	Regional Shared Path	3.0m	\$2,000	\$6,200,000	4.0
-	100	Lake Road	Tuggerah	Pacific Highway	Lagoon Drive	1,986	Shared Path	2.5m	\$450	\$893,700	0.0
-	101	Dudley Street	Lake Haven	Goobarabah Avenue	Chelmsford Road East	454	Shared Path	2.5m	\$450	\$204,300	0.0
-	103	Tuggerawong Road	Tacoma To Gorokan	Mcdonagh Road	Wallarah Road	9,937	Shared Path	2.5m	\$1,000	\$9,937,000	0.0
-	104	Moala Parade	Charmhaven	Stratford Avenue	Merinda Avenue	258	Shared Path	2.5m	\$450	\$116,100	0.0
130	105	Merinda Avenue	Charmhaven	Dash Road	Moala Parade	605	Shared Path	2.5m	\$450	\$272,250	2.0
74	106	Pacific Highway	Wadalba	Johns Road	469 Pacific Highway	284	Shared Path	2.5m	\$1,000	\$284,000	3.0
82	107	Pacific Highway	Wadalba	London Drive	Myrtle Terrace	608	Shared Path	2.5m	\$1,000	\$608,000	3.0
83	108	Pacific Highway	Wadalba	Figtree Boulevard	Louisiana Road	648	Shared Path	2.5m	\$1,000	\$648,000	3.0
88	109	Pacific Highway	Hamlyn Terrace	Wyong Hospital Access	Wallarah Road	1,114	Shared Path	2.5m	\$1,000	\$1,114,000	3.0
-	110	The Corso / Malvina Parade	Lake Haven	Suncrest Parade	Chelmsford Road East	1,887	Regional Shared Path	3.0m	\$1,000	\$1,887,000	0.0
77	111	Pacific Hwy	Charmhaven	Jetty Avenue	143 Pacific Highway	253	Regional Shared Path	3.0m	\$1,000	\$253,000	3.0
60	112	Main Road	Toukley / Noraville	Tamar Avenue	Central Coast Highway	2,742	Shared Path	2.5m	\$1,000	\$2,742,000	3.5
-	113	Evans Road	Canton Beach	Brentwood Place	O'Leander Street	181	Shared Path	2.5m	\$450	\$81,450	0.0
81	114	Pacific Highway	Watanobbi	Amy Close	Lucca Road	553	Shared Path	2.5m	\$1,000	\$553,000	3.0
87	115	Pacific Highway	Watanobbi	Lucca Road	Johns Road	801	Shared Path	2.5m	\$1,000	\$801,000	3.0
61	116	Central Coast Hwy	Long Jetty / The Entrance	Tuggerah Parade	Torrens Avenue	3,583	Shared Path	2.5m	\$1,000	\$3,583,000	3.5
7	117	Central Coast Hwy	Bateau Bay	Lumby Drive	Bato Skate Park	1,954	Shared Path	2.5m	\$1,000	\$1,954,000	4.5
-	118	Chittaway Road	Ourimbah	Chittaway Road	Burns Road	1,171	Shared Path	2.5m	\$1,000	\$1,171,000	0.0
-	119	Barralong Road	Erina	Meadow Road	Central Coast Highway	1,162	Shared Path	2.5m	\$1,000	\$1,162,000	0.0
93	120	Empire Bay Drive	Bensville	Kallaroo Road	Mackillop Road	2,109	Shared Path	2.5m	\$1,000	\$2,109,000	3.0
-	121	Davistown Road	Davistown	Mccauley Street	Emora Avenue	419	Shared Path	2.5m	\$450	\$188,550	0.0
86	122	Greenfield Road	Empire Bay	Empire Bay Drive	Shelly Beach Road	722	Shared Path	2.5m	\$450	\$324,900	3.0
-	123	Woy Woy Road	Horsfield Bay	Railway Street	Woy Woy Bay Road	2,621	Shared Path	2.5m	\$2,000	\$5,242,000	0.0
-	124	Kanangra Drive	Gwandalan	Parraweena Road	Bonny Boy Way	742	Shared Path	2.5m	\$450	\$333,900	0.0
-	125	Kanangra Drive	Gwandalan	Summerland Road	Heritage Walk	807	Shared Path	2.5m	\$450	\$363,150	0.0
-	126	Summerland Road	Summerland Point	Cams Boulevard	Omega Avenue	574	Shared Path	2.5m	\$450	\$258,300	0.0
-	127	Summerland Road	Gwandalan	Cams Boulevard	150m west of Kanangra Drive	965	Shared Path	2.5m	\$450	\$434,250	0.0
-	128	Summerland Road	Gwandalan	150m west of Kanangra Drive	Kanangra Drive	155	Shared Path	2.5m	\$450	\$69,750	0.0
106	129	Pacific Highway	Lake Munmorah	Tall Timbers Road	275 Pacific Highway	122	Shared Path	2.5m	\$1,000	\$122,000	2.5
103	130	Pacific Highway	Lake Munmorah	275 Pacific Highway	275 Pacific Highway	81	Shared Path	2.5m	\$1,000	\$81,000	2.5
121	135	Tall Timbers Road	Kingfisher Shores	Karkoola Avenue	187 Tall Timbers Road	508	Shared Path	2.5m	\$450	\$228,600	2.5
120	136	Tall Timbers Road	Kingfisher Shores	187 Tall Timbers Road	Macquarie Shores Home Village	286	Shared Path	2.5m	\$450	\$128,700	2.5
-	137	Bungary Road	Norah Head	Central Coast Highway	Park Street	140	Shared Path	2.5m	\$1,000	\$140,000	0.0
-	138	Bungary Road	Norah Head	Park Street	Henderson Street	222	Shared Path	2.5m	\$1,000	\$222,000	0.0
-	139	Bungary Road	Norah Head	Henderson Street	Cliff Street	220	Shared Path	2.5m	\$1,000	\$220,000	0.0

Priority	Link ID	Road Name	Suburb	Road To	Road From	Length	Works Description	Width	Cost Rate	Cost	Route Score
-	140	Bungary Road	Norah Head	Cliff Street	Macquarie Street	215	Shared Path	2.5m	\$1,000	\$215,000	0.0
-	141	Bungary Road	Norah Head	Macquarie Street	Mitchell Street	208	Shared Path	2.5m	\$1,000	\$208,000	0.0
-	142	Woongarragh Neighbourhood Park	Woongarrah	Sun Orchid Road	Waterside Drive	113	Shared Path	2.5m	\$450	\$50,850	0.0
-	143	Hamlyn Road	Hamlyn Terrace	Warnervale Road	Kite Crescent	171	Shared Path	2.5m	\$450	\$76,950	0.0
-	144	Warnervale Road	Hamlyn Terrace	Primrose Drive	Hamlyn Road	134	Shared Path	2.5m	\$1,000	\$134,000	0.0
-	145	Albert Warner Drive	Wallarah	St Albans Road	Albert Warner Drive	86	Shared Path	2.5m	\$450	\$38,700	0.0
-	146	Albert Warner Drive	Wallarah	St Albans Road	Aldenham Road	148	Shared Path	2.5m	\$450	\$66,600	0.0
-	147	Albert Warner Drive	Wallarah	Aldenham Road	Railway Road	144	Shared Path	2.5m	\$450	\$64,800	0.0
-	148	Chittaway Road	Chittaway Bay	Lakedge Avenue	Chittaway Road	291	Shared Path	2.5m	\$450	\$130,950	0.0
-	149	Chittaway Road	Chittaway Bay	Chittaway Road	Aston Wilde Drive	293	Shared Path	2.5m	\$450	\$131,850	0.0
-	150	Chittaway Road	Chittaway Bay	Aston Wilde Drive	Moloki Avenue	66	Shared Path	2.5m	\$450	\$29,700	0.0
-	151	Chittaway Road	Chittaway Bay	Moloki Avenue	Kauai Avenue	64	Shared Path	2.5m	\$450	\$28,800	0.0
-	152	Chittaway Road	Chittaway Bay	Kauai Avenue	Chittaway Road	24	Shared Path	2.5m	\$450	\$10,800	0.0
-	153	Woodbury Park Drive	Mardi	Woolmers Crescent	Brickendon Avenue	64	Shared Path	2.5m	\$450	\$28,800	0.0
-	155	Cresthaven Avenue	Bateau Bay	Lamb Close	Sir Joseph Bank Drive	233	Shared Path	2.5m	\$1,000	\$233,000	0.0
-	156	Cresthaven Avenue	Bateau Bay	Lancaster Parade	Lamb Close	175	Shared Path	2.5m	\$1,000	\$175,000	0.0
-	157	Cresthaven Avenue	Bateau Bay	Lancaster Parade	Morely Avenue	167	Shared Path	2.5m	\$1,000	\$167,000	0.0
-	158	Cresthaven Avenue	Bateau Bay	Morely Avenue	Lancaster Parade	250	Shared Path	2.5m	\$1,000	\$250,000	0.0
-	159	Cresthaven Avenue	Bateau Bay	Lancaster Parade	Dunning Avenue	196	Shared Path	2.5m	\$1,000	\$196,000	0.0
-	160	Mulloway Road	Chain Valley Bay	Tarwhine Avenue	Trevally Avenue	89	Shared Path	2.5m	\$450	\$40,050	0.0
-	161	Mulloway Road	Chain Valley Bay	Teraglin Drive	Tarwhine Avenue	96	Shared Path	2.5m	\$450	\$43,200	0.0
-	162	Teraglin Drive	Chain Valley Bay	Mulloway Road	40 Teraglin Drive	357	Shared Path	2.5m	\$450	\$160,650	0.0
-	163	Hutton Road	The Entrance North	Roberts Street	42 Hutton Road	110	Shared Path	2.5m	\$450	\$49,500	0.0
45	164	Lakedge Avenue	Berkeley Vale	Gregory Street	Emerald Place	483	Shared Path	2.5m	\$450	\$217,350	3.5
-	165	Lakedge Avenue	Berkeley Vale	17 Lakedge Avenue	Existing Path	51	Shared Path	2.5m	\$450	\$22,950	0.0
-	167	Scenic Drive	San Remo	Highview Avenue	Slade Park	4,950	Shared Path	2.5m	\$2,000	\$9,900,000	0.0
-	168	Bungary Road	Norah Head	Mitchell Street	Maitland Street	182	Shared Path	2.5m	\$1,000	\$182,000	0.0
104	169	Goorama Avenue	San Remo	Richardson Road	Perouse Avenue	99	Shared Path	2.5m	\$450	\$44,550	2.5
102	170	Goorama Avenue	San Remo	Perouse Avenue	Barker Avenue	69	Shared Path	2.5m	\$450	\$31,050	2.5
-	171	Goorama Avenue	San Remo	Barker Avenue	Highview Avenue	34	Shared Path	2.5m	\$450	\$15,300	0.0
-	172	O'Leander Street	Norah Head	Evans Road	Central Coast Highway	95	Shared Path	2.5m	\$450	\$42,750	0.0
-	173	O'Leander Street	Norah Head	Brisbane Street	Brisbane Road	694	Shared Path	2.5m	\$450	\$312,300	0.0
78	174	Pacific Hwy	Charmhaven	Charmhaven Avenue	Jetty Avenue	306	Shared Path	2.5m	\$1,000	\$306,000	3.0
-	175	Yangoora Street	Killarney Vale	Tasman Avenue	Reserve	53	Shared Path	2.5m	\$450	\$23,850	0.0
118	178	Pacific Highway	Doyalson	Goorama Avenue	Rutleys Road	5,907	Shared Path	2.5m	\$1,000	\$5,907,000	2.5
123	178a	Pacific Highway	Doyalson	Goorama Avenue	Rutleys Road	1,750	Shared Path	2.5m	\$1,000	\$5,907,000	2.5
-	179	Cresthaven Avenue	Bateau Bay	Aurora Place	Dunning Avenue	158	Shared Path	2.5m	\$1,000	\$158,000	0.0
-	180	Cresthaven Avenue	Bateau Bay	Lancaster Parade	Aurora Place	71	Shared Path	2.5m	\$450	\$31,950	0.0
-	181	Coleridge Road	Bateau Bay	Shakespeare Avenue	Central Coast Highway	229	Shared Path	2.5m	\$450	\$103,050	0.0
39	182	Pacific Hwy	Tuggerah	76 Pacific Highway	Wyong Road	134	Shared Path	2.5m	\$1,000	\$134,000	3.5
-	185	Moss Avenue	Toukley	Crossingham Street	Yaralla Street	266	Shared Path	2.5m	\$1,000	\$266,000	0.0
-	186	Summerland Pt Recreational Reserve	Summerland Point	Facility Building	Existing Path	27	Shared Path	2.5m	\$450	\$12,150	0.0
-		Summerland Point Recreational Reserve	Summerland Point	Existing Path	Government Road	281	Shared Path	2.5m	\$450	\$126,450	0.0
-	188	Summerland Pt Recreational Reserve	Summerland Point	East towards Existing Path	Reserve access road	109	Shared Path	2.5m	\$450	\$49,050	0.0

Priority	Link ID	Road Name	Suburb	Road To	Road From	Length	Works Description	Width	Cost Rate	Cost	Route Score
-	189	Charmhaven Avenue	Charmhaven	Alan Avenue	Pacific Highway	40	Shared Path	2.5m	\$450	\$18,000	0.0
-	190	Chittaway Road	Ourimbah	Brownlee Street	The Boulevarde	372	Shared Path	2.5m	\$1,000	\$372,000	0.0
-	191	Chittaway Road	Ourimbah	Pacific Highway	Chittaway Road	105	Shared Path	2.5m	\$1,000	\$105,000	0.0
-	192	Pacific Highway	Tuggerah	Tambelin Street	Pacific Highway	300	Shared Path	2.5m	\$1,000	\$300,000	0.0
-	193	Pacific Highway	Tuggerah	Tonkiss Street	Pacific Highway	103	Shared Path	2.5m	\$1,000	\$103,000	0.0
-	194	Wahroonga Road	Kanwal	Kanwal Age Care Access	100 Wahroonga Road	300	Shared Path	2.5m	\$450	\$135,000	0.0
-	195	Wahroonga Road	Kanwal	100 Wahroonga Road	140 Wahroonga Road	300	Shared Path	2.5m	\$450	\$135,000	0.0
-	196	Wahroonga Road	Kanwal	140 Wahroonga Road	Louisiana Road	121	Shared Path	2.5m	\$450	\$54,450	0.0
-	197	Louisiana Road	Kanwal	Wahroonga Road	165 Louisiana Road	84	Shared Path	2.5m	\$450	\$37,800	0.0
-	198	Off-Road Link	Hamlyn Terrace	Gahnia Place	Lakewood Drive	136	Shared Path	2.5m	\$450	\$61,200	0.0
67	199	Sparks Road	Woongarrah	Hiawatha Road	Sparks Road	201	Shared Path	2.5m	\$450	\$90,450	3.5
42	200	Sparks Road	Woongarrah	100m north of Peppercorn Avenue	Hiawatha Road	371	Shared Path	2.5m	\$450	\$166,950	3.5
65	201a	Sparks Road	Woongarrah	East of Peppercorn Avenue	Mountain View Drive	425	Shared Path	2.5m	\$1,000	\$425,000	3.5
66	201b	Sparks Road	Woongarrah	East of Mountain View Drive	Pacific Highway	360	Shared Path	2.5m	\$1,000	\$360,000	3.5
-	202	Off-Road Link	Hamlyn Terrace	Hamlyn Road	Pardalote Parade	229	Shared Path	2.5m	\$450	\$103,050	0.0
-	203	Central Coast Hwy	Noraville	Main Road	Ada Avenue	137	Shared Path	2.5m	\$1,000	\$137,000	0.0
4	204	Wilfred Barrett Drive	The Entrance	The Entrance Road	North Side Of Bridge	467	Shared Path	2.5m	\$1,000	\$467,000	4.5
-	205	Cresthaven Avenue	Bateau Bay	Sherwood Close	Parkview Place	212	Shared Path	2.5m	\$1,000	\$212,000	0.0
41	206	Lakedge Avenue	Berkeley Vale	198 Lakedge Avenue	Bundilla Parade	295	Shared Path	2.5m	\$450	\$132,750	3.5
129	207	Wyong Road	Tuggerah	Gavenlock Road	Pacific Highway	303	Shared Path	2.5m	\$1,000	\$303,000	2.0
-	208	Orchid Way	Wadalba	Hulda Road	Figtree Boulevard	731	Shared Path	2.5m	\$450	\$328,950	0.0
-	209	Van Stappen Road	Wadalba	Orchid Way	End (East Of Mascot Avenue)	360	Shared Path	2.5m	\$450	\$162,000	0.0
-	210	Van Stappen Road	Wadalba	Figtree Boulevard	Orchid Way	74	Shared Path	2.5m	\$450	\$33,300	0.0
-	211	Pacific Highway	Blue Haven	On-Ramp	Motorway	78	Shared Path	2.5m	\$1,000	\$78,000	0.0
105	213	Chittaway Road	Ourimbah	Brownlee Street	Sports Field Access	109	Shared Path	2.5m	\$450	\$49,050	2.5
108	214	Brownlee Road	Ourimbah	Chittaway Road	Brush Road	252	Shared Path	2.5m	\$450	\$113,400	2.5
101	215	Brush Road	Ourimbah	Brownlee Street	Mill Street	61	Shared Path	2.5m	\$450	\$27,450	2.5
-	216	Lindsay Street	Long Jetty	Koorinda Avenue	Waterview Street	106	Shared Path	2.5m	\$450	\$47,700	0.0
76	217	Pacific Hwy	Hamlyn Terrace	Pacific Highway	Louisiana Road	300	Shared Path	2.5m	\$1,000	\$300,000	3.0
75	218	Pacific Hwy	Hamlyn Terrace	654 Pacific Highway	Pacific Highway	300	Shared Path	2.5m	\$1,000	\$300,000	3.0
69	219	Pacific Highway	Kanwal	Wyong Hospital Access	654 Pacific Highway	182	Shared Path	2.5m	\$1,000	\$182,000	3.0
-	220	Eastern Road	Killarney Vale	Northumberland Avenue	Mawson Drive	265	Shared Path	2.5m	\$1,000	\$265,000	0.0
-	221	Eastern Road	Killarney Vale	Mawson Drive	Tuggerah Football Club	146	Shared Path	2.5m	\$1,000	\$146,000	0.0
3	224	Central Coast Hwy	Bateau Bay	Passage Road	Cresthaven Avenue	351	Shared Path	2.5m	\$1,000	\$351,000	4.5
-	225	Central Coast Hwy	Bateau Bay	Cresthaven Avenue	Lumby Drive	148	Shared Path	2.5m	\$1,000	\$148,000	0.0
38	226	Wallarah Road	Kanwal	Walker Avenue	274 Wallarah Road	116	Shared Path	2.5m	\$450	\$52,200	3.5
-	227	Craigee Avenue	Kanwal	Rolfe Avenue	Kanwal Public School	191	Shared Path	2.5m	\$450	\$85,950	0.0
-	228	Craigee Avenue	Hamlyn Terrace	Wiowera Road	Pacific Highway	110	Shared Path	2.5m	\$450	\$49,500	0.0
22	229	Avoca Drive	Green Point	Davistown Road	323 Avoca Drive	77	Shared Path	2.5m	\$1,000	\$77,000	4.0
23	233	Avoca Drive	Green Point	404 Avoca Drive	Davistown Road Roundabout	95	Shared Path	2.5m	\$1,000	\$95,000	4.0
20	237	Avoca Drive	Green Point	Avoca Drive	Beatties Road	31	Shared Path	2.5m	\$1,000	\$31,000	4.0
25	238	Avoca Drive	Green Point	Elfin Hill Road	Beatties Road	320	Shared Path	2.5m	\$1,000	\$320,000	4.0
30	239	Avoca Drive	Green Point	Elfin Hill Road	Aroona Road	511	Shared Path	2.5m	\$1,000	\$511,000	4.0
21	246	Avoca Drive	Green Point	Aroona Road	Cudgee Close	40	Shared Path	2.5m	\$1,000	\$40,000	4.0

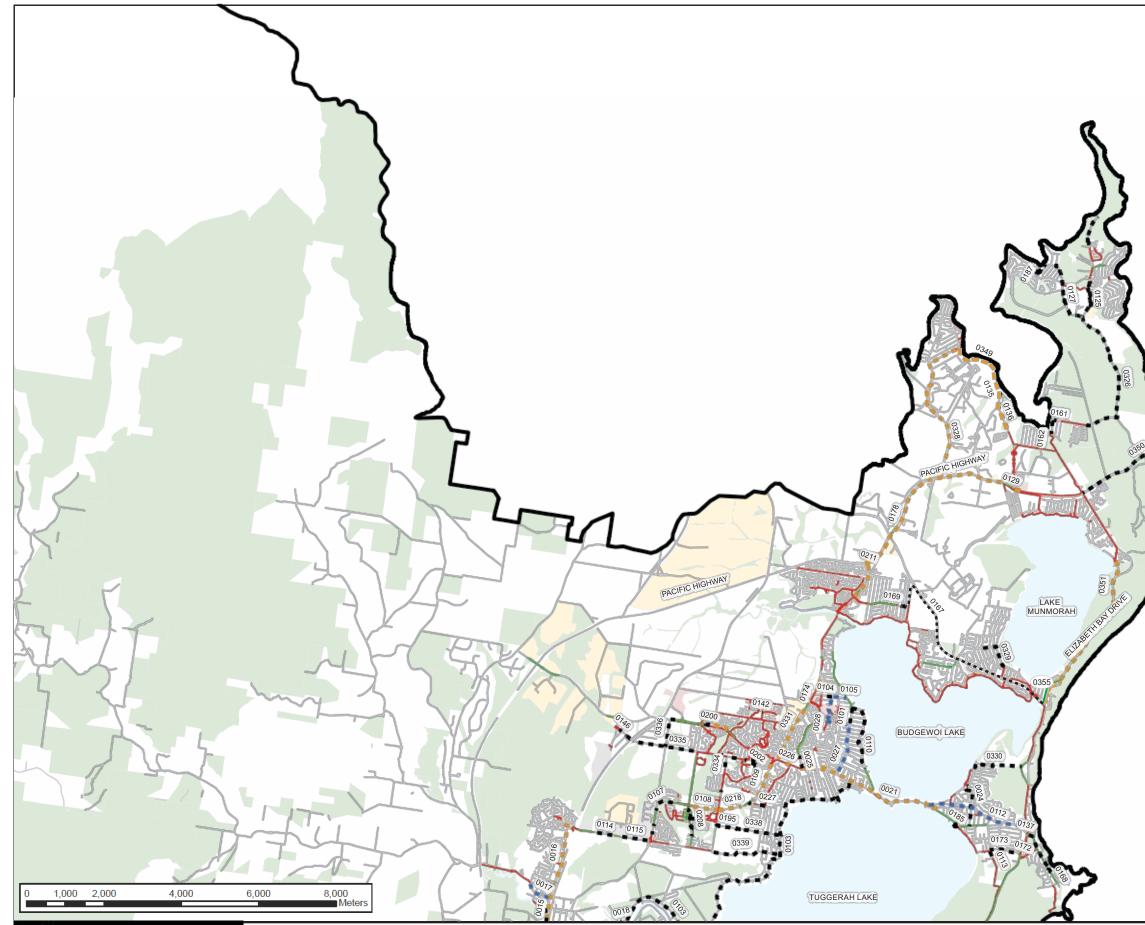
Priority	Link ID	Road Name	Suburb	Road To	Road From	Length	Works Description	Width	Cost Rate	Cost	Route Score
19	247	Avoca Drive	Green Point	264 Avoca Drive	Greenslope Drive	29	Shared Path	2.5m	\$1,000	\$29,000	4.0
17	248	Avoca Drive	Green Point	260 Avoca Drive	-	13	Shared Path	2.5m	\$1,000	\$13,000	4.0
24	249	Avoca Drive	Green Point	Aroona Drive	248 Avoca Drive	314	Shared Path	2.5m	\$1,000	\$314,000	4.0
18	250	Avoca Drive	Green Point	Avoca Drive	Kanagra Street	18	Shared Path	2.5m	\$1,000	\$18,000	4.0
28	251	Avoca Drive	Green Point	250 Avoca Drive	Orana Street	421	Shared Path	2.5m	\$1,000	\$421,000	4.0
44	267	Ocean Beach Road	Umina Beach	Gallipoli Avenue	Bourke Road	431	Shared Path	2.5m	\$1,000	\$431,000	3.5
-	268	Veron Road	Umina Beach	Hillview Street	Ocean Beach Road	1,166	Shared Path	2.5m	\$450	\$524,700	0.0
46	269	Ocean Beach Road	Woy Woy	Rawson Road	Railway Street	526	Shared Path	2.5m	\$1,000	\$526,000	3.5
110	271	Railway Street	Woy Woy	Ocean Beach Road	Charlton Street	267	Shared Path	2.5m	\$450	\$120,150	2.5
16	273	Brisbane Water Drive	Point Clare	Kurrawa Avenue	Glenrock Parade	70	Shared Path	2.5m	\$1,000	\$70,000	4.0
15	278	Munong Avenue	Point Clare	Brisbane Water Drive	Kurrawa Avenue	38	Shared Path	2.5m	\$1,000	\$38,000	4.0
5	279	Brisbane Water Drive	Tascott / Point Clare	Glenrock Parade	Penang Street	844	Shared Path	2.5m	\$1,000	\$844,000	4.5
47	280	Pacific Highway	Wyoming	Pemell Street	Wyoming Road	606	Shared Path	2.5m	\$1,000	\$606,000	3.5
-	281	Pacific Highway	Wyoming	Wyoming Road	Pemell Street	47	Shared Path	2.5m	\$2,000	\$94,000	0.0
-	282	Koninderie Parade	Narara	Yurunga Avenue	End (East Of Willari Avenue)	524	Shared Path	2.5m	\$450	\$235,800	0.0
-	284	Bungary Rd	Norah Head	Maitland Street	Victoria Street	207	Shared Path	2.5m	\$1,000	\$207,388	0.0
-	285	Victoria Street	Norah Head	Bungary Rd	Soldiers Point Drive	118	Shared Path	2.5m	\$1,000	\$118,220	0.0
-	286	Serpentine Road	Erina Heights	Vicary Road	Central Coast Highway	344	Shared Path	2.5m	\$450	\$154,800	0.0
-	295	Brisbane Water Drive	Woy Woy	Brickwharf Road	Brisbane Water	94	Shared Path	2.5m	\$2,000	\$188,000	0.0
48	296	Ocean Beach Road	Woy Woy	Dunban Road	Rawson Road	611	Shared Path	2.5m	\$1,000	\$611,000	3.5
49	297	Ocean Beach Road	Woy Woy	Waterloo Avenue	Dunban Road	614	Shared Path	2.5m	\$1,000	\$614,000	3.5
-	298	Irwan Street	Saratoga	Steyne Road	Saratoga Wetland	387	Shared Path	2.5m	\$450	\$174,150	0.0
-	302	Central Coast Hwy	Somersby	Central Coast Highway	F3 (south exit)	401	Shared Path	2.5m	\$1,000	\$401,000	0.0
26	304	Terrigal Drive	Erina	Chetwynd Road	331 Terrigal Drive	403	Shared Path	2.5m	\$2,000	\$806,000	4.0
31	305	Terrigal Drive	Erina	303 Terrigal Drive	Serpentine Road	552	Shared Path	2.5m	\$1,000	\$552,000	4.0
53	306	Karalta Road	Erina	Central Coast Highway	Erina Fair East Access	1,159	Shared Path	2.5m	\$450	\$521,550	3.5
89	309	Picnic Parade / Maitland Bay Drive	Ettalong Beach	The Esplanade	Booker Bay Road	1,178	Shared Path	2.5m	\$1,000	\$1,178,000	3.0
1	310	Henry Parry Drive	Gosford	126 Henry Parry Drive	Margin Street	159	Shared Path	2.5m	\$1,000	\$159,000	4.5
-	311	Brisbane Water Drive	Point Clare	Lorraine Avenue	Penang Street	258	Shared Path	2.5m	\$2,000	\$516,000	0.0
-	312	Brisbane Water Drive	Point Clare	Lorraine Avenue	Brisbane Water Drive	406	Shared Path	2.5m	\$2,000	\$812,000	0.0
-	313	Brisbane Water Drive	Point Clare	Brisbane Water Drive	Koolinda Avenue	17	Shared Path	2.5m	\$2,000	\$34,000	0.0
-	314	Brisbane Water Drive (South Side)	Point Clare	Koolinda Avenue	Girralong Avenue	98	Shared Path	2.5m	\$2,000	\$196,000	0.0
-	315	Brisbane Water Drive (North Side)	Point Clare	Koolinda Avenue	Girralong Avenue	91	Shared Path	2.5m	\$2,000	\$182,000	0.0
-	316	Brisbane Water Drive (North Side)	Point Clare	Koolinda Avenue	Tania Drive	255	Shared Path	2.5m	\$2,000	\$510,000	0.0
-	317	Brisbane Water Drive (North Side)	Point Clare	Tania Drive	162 Brisbane Water Drive	128	Shared Path	2.5m	\$2,000	\$256,000	0.0
-	318	Brisbane Water Drive (North Side)	Point Clare	162 Brisbane Water Drive	Penang Street	375	Shared Path	2.5m	\$2,000	\$750,000	0.0
-	319	Brisbane Water Drive (West Side)	Point Clare	Manooka Road	241 Brisbane Water Drive	230	Shared Path	2.5m	\$2,000	\$460,000	0.0
-	320	Brisbane Water Drive (East Side)	Point Clare	Manooka Road	258 Brisbane Water Drive	210	Shared Path	2.5m	\$2,000	\$420,000	0.0
-	321	Yallambee Avenue	West Gosford	Central Coast Highway	Yallambee Avenue	278	Shared Path	2.5m	\$1,000	\$278,000	0.0
-	322	Manns Road (West Side)	West Gosford	Dell Road	Dyer Crescent	2,145	Shared Path	2.5m	\$1,000	\$2,145,000	0.0
-	323	Manns Road (East Side)	West Gosford	Stockyard Place	Dell Road	1,919	Shared Path	2.5m	\$1,000	\$1,919,000	0.0
-	326	Kanangra Drive	Chain Valley Bay	Summerland Road	Chain Valley Bay Road	3,874	Shared Path	2.5m	\$450	\$1,743,300	0.0
-	327	Kanangra Drive	Point Wolstoncroft	New Estate	Point Wolstoncroft	874	Shared Path	2.5m	\$1,000	\$874,000	0.0
119	328	Pacific Highway / Rutleys Road	Mannering Park	Pacific Highway	Griffith Street	4,087	Shared Path	2.5m	\$1,000	\$4,087,000	2.5

Priority	Link ID	Road Name	Suburb	Road To	Road From	Length	Works Description	Width	Cost Rate	Cost	Route Score
114	329	Lukela Avenue / Sunrise Avenue	Halekulani	Woolana Avenue	Natuna Avenue	994	Shared Path	2.5m	\$450	\$447,300	2.5
_	330	Leonard Avenue / Ninth Avenue	Toukley	Seventh Avenue	Central Coast Highway	1,486	Shared Path	2.5m	\$450	\$668,700	0.0
91	331	Pacific Highway	Charmhaven	Sparks Road	Pacific Highway	1,524	Shared Path	2.5m	\$1,000	\$1,524,000	3.0
-	332	Warnervale Road	Hamlyn Terrace	Louisiana Road	Skye Close	269	Shared Path	2.5m	\$1,000	\$269,000	0.0
-	333	Warnervale Road	Hamlyn Terrace	Mornarch Drive	Warnervale Road	129	Shared Path	2.5m	\$1,000	\$129,000	0.0
-	335	Warnervale Road	Warnervale	Nikko Road	Minnesota Road	1,715	Shared Path	2.5m	\$1,000	\$1,715,000	0.0
-	336	Virgina Road	Warnervale	Warnervale Road	Sparks Road	883	Shared Path	2.5m	\$1,000	\$883,000	0.0
-	337	Louisiana Road	Hamlyn Terrace	87 Louisiana Road	Clinton Way	193	Shared Path	2.5m	\$450	\$86,850	0.0
-	338	Wahroonga Road	Wyongah	Pearce Road	Tuggerawong Road	982	Shared Path	2.5m	\$450	\$441,900	0.0
-	339	River Road	Wyong	Panonia Road	Rankens Court	537	Shared Path	2.5m	\$450	\$241,650	0.0
-	339	Johns Road / Murrawal Road	Wyongah	161 Johns Road	Tuggerawong Road	1,936	Shared Path	2.5m	\$450	\$871,200	0.0
-	340	Woodbury Park Drive	Mardi	Woolmers Crescent	Green Close	1,068	Shared Path	2.5m	\$1,000	\$1,068,000	0.0
-	341	Chittaway Road	Chittaway Bay	Chittaway Bay Public School	Kauai Avenue	390	Shared Path	2.5m	\$450	\$175,500	0.0
-	342	Grandview Street	Shelly Beach	Shelly Beach Drive	Oaks Avenue	834	Shared Path	2.5m	\$1,000	\$834,000	0.0
-	343	Bateau Bay Road	Shelly Beach	Lakin Street	Shelly Beach Road	1,356	Shared Path	2.5m	\$1,000	\$1,356,000	0.0
107	344	Yakkalla Road	Shelly Beach	Yakkalla Road	Central Coast Highway	164	Shared Path	2.5m	\$450	\$73,800	2.5
-	345	Showground Road	Narara	Manns Road	Maliwa Road	496	Shared Path	2.5m	\$1,000	\$496,000	0.0
-	346	Adelaide Street	East Gosford	Victoria Street	Russell Street	265	Shared Path	2.5m	\$1,000	\$265,000	0.0
-	347	High Street / Mimosa Street	Saratoga	Davistown Road	Village Road	631	Shared Path	2.5m	\$2,000	\$1,262,000	0.0
8	348	Wilfred Barrett Drive	The Entrance North	Magenta Drive	Pelican Beach Road	2,977	Regional Shared Path	3.0m	Estimate	\$12,730,000	4.5
122	349	Kingfisher Shores	Mannering Park	Tall Timbers Road / Karkoola Avenue	Griffith Street	2,236	Shared Path	2.5m	\$2,000	\$4,472,000	2.5
-	350	Pacific Highway	Wybung	Elizabeth Bay Drive	Pacific Highway	3,812	Shared Path	2.5m	\$2,000	\$7,624,000	0.0
133	351	Elizabeth Bay Drive	Budgewoi Penninsula	Mimosa Road	Greenacre Avenue	3,671	Regional Shared Path	3.0m	\$1,000	\$3,671,000	2.0
-	352	Scenic Highway	North Avoca	Avoca Drive	Tramway Road	4,274	Shared Path	2.5m	\$2,000	\$8,548,000	0.0
-	353	Woy Woy Road	Kariong	Bambara Road	Jeniwa Close	988	Shared Path	2.5m	\$2,000	\$1,976,000	0.0
-	354	Woy Woy Road	Kariong	Woy Woy Road	Woy Woy Bay Road	1,279	Shared Path	2.5m	\$1,000	\$1,279,000	0.0
134	355	Ourringo Street	Budgewoi	Mimosa Road	Budgewoi Road	1,245	Shared Path	2.5m	\$450	\$560,250	2.0
94	356	Empire Bay Drive	Empire Bay	Empire Bay Public School	Kallaroo Road	3000	Regional Shared Path	3.0m	\$2,000	\$6,000,000	3.0
11	357	Kurrawa Avenue	Point Clare	Alukea Avenue	Existing Cycleway	1200	Shared Path	2.5m	Estimate	\$6,500,000	4.5
95	358	Carrak Road	Kincumber	Existing NE corner (Avoca Drive)	Exsiting SE corner (Foreshore)	310	Shared Path	2.5m	Estimate	\$833,000	3.0
96	359	Melbourne Avenue	Umina Beach	Brisbane Avenue	Existing at Hobart Avenue	130	Shared Path	2.5m	\$1,000	\$130,000	3.0
37	361	Central Coast Hwy	Erina	Terrigal Drive	Avoca Drive	1650	Regional Shared Path	3.0m	Estimate	\$4,950,000	4.0
124	362	Humphreys Road	Kincumber South	Empire Bay Drive	Humphreys Road	75	Regional Shared Path	3.0m	\$2,000	\$150,000	2.5
140	363	Malinya Road	Davistown	Coomal Avenue	Henderson Road	800	Shared Path	2.5m	\$2,000	\$1,600,000	1.0
97	364	Empire Bay Drive	Kincumber	Avoca Drive	Scenic Road	400	Regional Shared Path	3.0m	\$2,000	\$800,000	3.0
-	365	Bowden Road	Woy Woy	Edward Street	Existing on Foreshore	600	Shared Path	2.5m	\$1,000	\$600,000	0.0
<u> </u>	366	Frederick Street	East Gosford	Duke Street	York Street	170	Shared Path	2.5m	\$1,000	\$170,000	0.0
125	367	Warrana Road	Kincumber	Existing at Reserve Oval	Gunya Road	250	Shared Path	2.5m	\$1,000	\$250,000	2.5
126	368	Samantha Crescent	Kincumber	Gunya Road	Existing at Kincumber Reserve	345	Shared Path	2.5m	\$1,000	\$345,000	2.5
98	370	Trafalgar Avenue	Umina Beach	West Street	Wellington Street	220	Shared Path	2.5m	\$1,000	\$220,000	3.0
127	372	Gunya Road	Kincumber	Samantha Crescent	Samantha Crescent	315	Shared Path	2.5m	\$1,000	\$315,000	2.5
12	373	Central Coast Highway	West Gosford	Brisbane Water Drive	Yallambee Avenue	120	Shared Path	2.5m	\$1,000	\$120,000	4.5
13	374	Webb Street	East Gosford	Adelaide Street	York Street	435	Regional Shared Path	3.0m	\$2,000	\$870,000	4.5
-	375	Rawson Road	Woy Woy	Woy Woy Road	Edward Street	1130	Shared Path	2.5m	\$1,000	\$1,130,000	0.0

Priority	Link ID	Road Name	Suburb	Road To	Road From	Length	Works Description	Width	Cost Rate	Cost	Route Score
141	376	Manns Road	Narara	Narara Valley Drive	Pacific Highway	200	Shared Path	2.5m	\$1,000	\$200,000	0.5
-	378	Ilya Avenue	Erina	Karalta Road	HN48/54 Legge Place	550	Shared Path	2.5m	\$2,000	\$1,100,000	0.0
128	379	Humphreys Road	Kincumber South	Empire Bay Drive	MacKillop Road	575	Regional Shared Path	3.0m	\$1,000	\$575,000	2.5
-	380	Fairview Street	Woy Woy	Fairview Street via Oval	Edward Street	220	Shared Path	2.5m	\$1,000	\$220,000	0.0
-	381	Deane Street	Narara	Narara Valley Drive	Hanlan Street South	365	Shared Path	2.5m	\$1,000	\$365,000	0.0
-	382	Reserve	Terrigal	Kings Avenue	Charles Kay Drive	450	Shared Path	2.5m	\$1,000	\$450,000	0.0
-	383	Althorp Street	East Gosford	Coburg Street	York Street	890	Shared Path	2.5m	\$1,000	\$890,000	0.0
-	384	Henderson Road	Saratoga	Malinya Road	High Street	375	Shared Path	2.5m	\$1,000	\$375,000	0.0
99	385	Donnison Street	Gosford	Riou Street	Mann Street	345	Shared Path	2.5m	\$1,000	\$345,000	3.0
-	386	Day Street	Wyoming	Chamerlain Road	HN48 (Alan Davidson Park)	315	Shared Path	2.5m	\$1,000	\$315,000	0.0
-	387	Springfield Road	Springfield	Willow Road	Newcastle Street	635	Shared Path	2.5m	\$1,000	\$635,000	0.0
-	388	Willow Road	Springfield	Barralong Road	Springfield Road	435	Shared Path	2.5m	\$1,000	\$435,000	0.0
-	389	Newcastle Street	Springfield	Springfield Road	Spring Avenue	380	Shared Path	2.5m	\$1,000	\$380,000	0.0
-	390	Showground Road	Gosford	Pemell Street	Showground Road	200	Shared Path	2.5m	\$1,000	\$200,000	0.0
-	391	Spring Avenue	Springfield	Wells Street	Newcastle Street	245	Shared Path	2.5m	\$1,000	\$245,000	0.0
-	392	Kallaroo Road	Bensville	Waterfront Foreshore	Empire Bay Drive	1225	Shared Path	2.5m	\$1,000	\$1,225,000	0.0
14	393	Dane Drive	Gosford	Railway Line for Fagans Bay Bridge	CC Highway	200	Shared Path	2.5m	\$1,000	\$200,000	4.5
-	394	Parsons Road	Lisarow	Pacific Highway	Newling Street	250	Shared Path	2.5m	\$1,000	\$250,000	0.0
-	395	Newling Street	Lisarow	Lisarow High School	Parsons Road	280	Shared Path	2.5m	\$1,000	\$280,000	0.0
100	396	Ocean Beach Road	Umina Beach	West Street	The Esplanade	580	Shared Path	2.5m	\$1,000	\$580,000	3.0
-	397	Copacabana Drive	Copacabana	Pampas Avenue	Cullens Road	840	Shared Path	2.5m	\$2,000	\$1,680,000	0.0
-	398	Davistown Road	Saratoga	Existing at Coomal Avenue	Existing at HN208	1375	Regional Shared Path	3.0m	\$2,000	\$2,750,000	0.0
-	399	Reserve	Bensville	Empire Bay Drive through reserve	Kallaroo Road	340	Shared Path	2.5m	\$1,000	\$340,000	0.0
-	401	Reserve	Terrigal	Thames Drive through reserve	Windermere Drive	175	Shared Path	2.5m	\$2,000	\$350,000	0.0
-	402	Pier Avenue	Saratoga	Steyne Road	Saratoga Oval	50	Shared Path	2.5m	\$1,000	\$50,000	0.0
-	404	Reserve	Wamberal	Terrigal Lagoon Foreshore Cycleway	Foreshore to Bundara Avenue	50	Shared Path	2.5m	\$1,000	\$50,000	0.0
-	405	Reserve	Wamberal	Terrigal Lagoon Foreshore Cycleway	Foreshore to Wallent Close	105	Shared Path	2.5m	\$1,000	\$105,000	0.0
-	406	Reserve	Saratoga	Pier Avenue	Existing	475	Shared Path	2.5m	\$1,000	\$475,000	0.0
-	407	Hardys Bay Parade	Killcare	Fishermans Parade, Daleys Point	Hardys Bay Parade	1100	Shared Path	2.5m	\$1,000	\$1,100,000	0.0
-	408	Pine Avenue	Davistown	Kincumber Crescent.	Lilli Pilli Street	320	Shared Path	2.5m	\$1,000	\$320,000	0.0
-	409	Myler Avenue	Empire Bay	Gordon Road	Foreshore Reserve	90	Shared Path	2.5m	\$1,000	\$90,000	0.0
-	410	Starboard Avenue	Bensville	Starboard Avenue (Half cct)	Starboard Avenue	750	Shared Path	2.5m	\$1,000	\$750,000	0.0
-	411	South Street	Umina Beach	South Street (eastern side)	South Street	370	Shared Path	2.5m	\$1,000	\$370,000	0.0
-	412	Pacific Highway	Lake Munmorah	Elizabeth Bay Drive	Parklees Village	500	Shared Path	2.5m	\$1,000	\$500,000	0.0

Bike Plan Proposed New Infrastrucutre

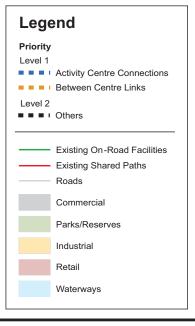
Appendix B: Proposed New Infrastructure





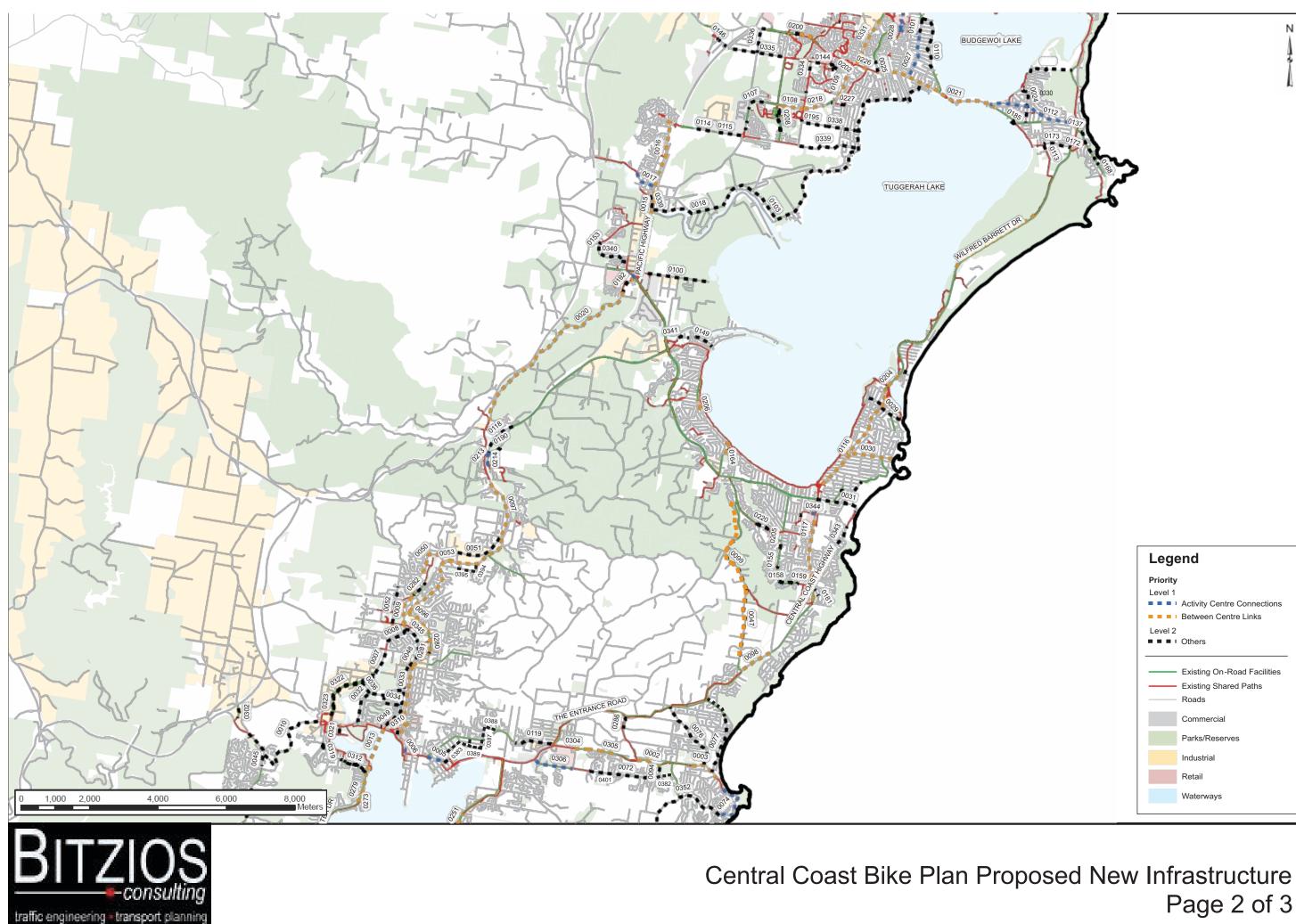
Central Coast Bike Plan Proposed New Infrastructure

# Page 1 of 3

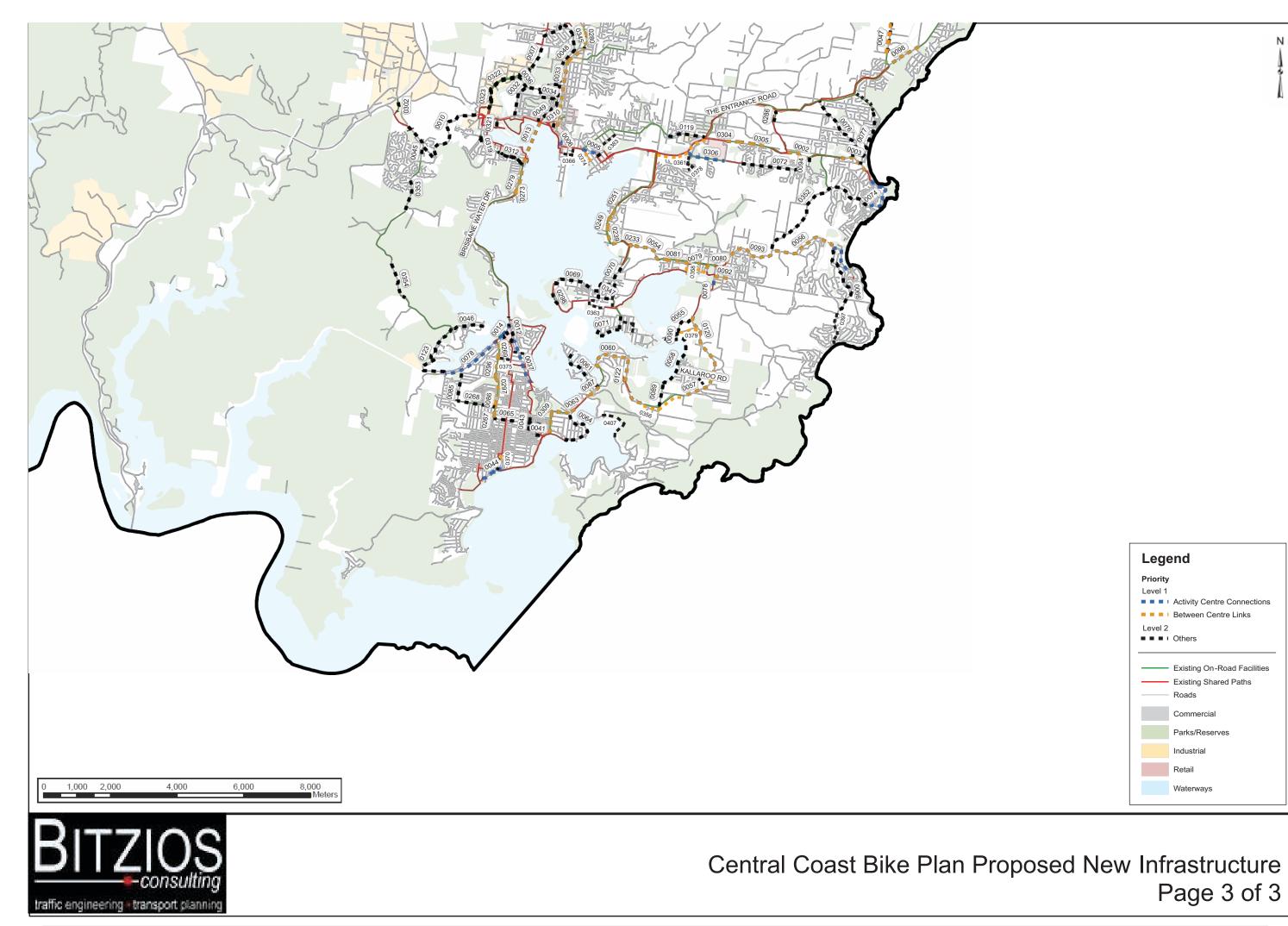


Ν





# Page 2 of 3

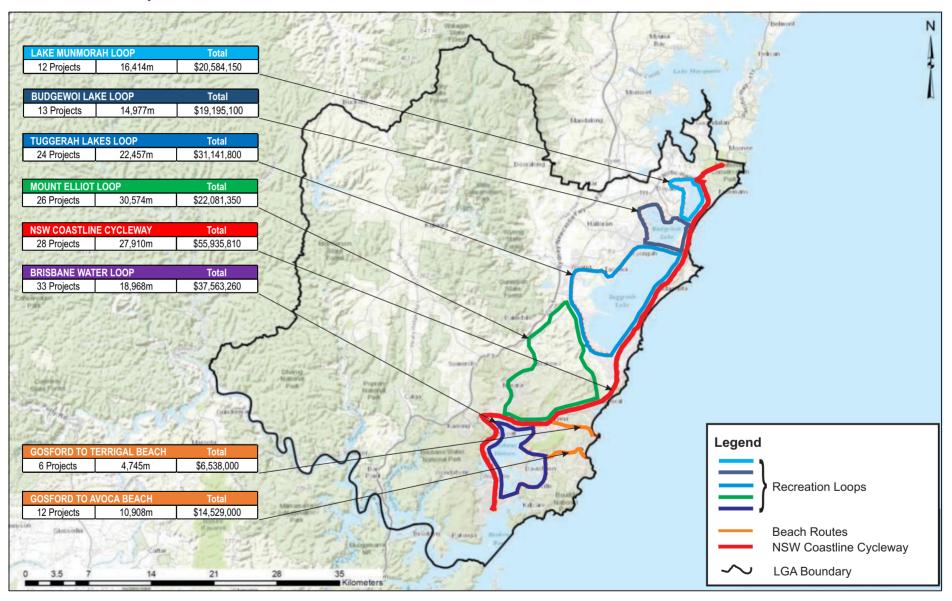


# Page 3 of 3



Appendix C Recreational Loops and Routes

#### **Recreational Loops and Routes**



Bike Plan Proposed New Infrastrucutre

Appendix D: Prioritised list of routes

#### **ROUTE PRIORITISATION AND SCORING** – refer to the following figures for priority route mapping

Points: 1 point 0.5 point

Route No.	Catchment area	Corridor name	Connection type	Priority 1 - Connections to Centres	Priority 2 - Connections to PT	Priority 3 - Connections to schools	Priority 4 Connections between centres	Priority 5 - Recreation and tourism routes	Score	Priority (H=High, M=Medium, L=Low)
R9	Gosford 5km	Gosford Activity Centre south to Tascott. Includes Centre to Centre (Gosford to Woy Woy)	Centre to Centre	Gosford, Point Clare	Gosford Station, Gosford Bus Interchange, Point Clare Station, Tascott Station	Point Clare Public	Gosford to Woy Woy	Depends on alignment - Brisbane Water and Coastline Cycleway	4.5	н
R5	Gosford 5km	Gosford to Erina Connection. Includes centre to centre connection (Gosford to Erina to Terrigal)	Centre to Centre	Gosford, Erina	Gosford Station, Gosford Bus Interchange, Erina Fair Bus Interchange	Gosford TAFE, Gosford East Public, Woodport Public	Gosford to Erina/ Terrigal	Depends on alignment - Brisbane Water and Coastline Cycleway	4.5	н
R17	Tuggerah 2.5km	Tuggerah Activity Centre north to Wyong Centre. Includes to Centre to centre Connection (Tuggerah to Wyong to Warnervale)	Centre to Centre	Tuggerah Centre, Wyong Centre	Tuggerah Station, Wyong Station	Wyong High School and Wyong TAFE	Tuggerah to Wyong	Depends on alignment Tuggerah Lake Cycleway	4.5	н
R85	The Entrance 1.25km	The Entrance to Toukley Connection	Centre to Centre	The Entrance local centre and Toukley local centre	The Entrance Bus Interchange	The Entrance Public School and Glenvale School	The Entrance to Toukley	Coastline Cycleway	4.5	Н
R86	Erina 2.5km	Erina to Long Jetty	Centre to Centre	Erina Centre and Long Jetty local Centre	Erina Fair Bus Interchange and Bay Village Bus Interchange	Central Coast Grammar School, Bateau Bay Public School	Erina to Long Jetty	Depends on alignment - part of alternative Coastline Cycleway route if not using Coast line	4.5	н
R3	Erina 2.5km	Erina to Terrigal Centre to Centre Connection	Centre to Centre	Erina Centre	Erina Fair Bus Interchange	Erina High, Woodport Public	Erina to Terrigal	n/a	4.0	Н
R2	Erina 2.5km	Erina to Kincumber Centre to Centre Connection	Centre to Centre	Erina Centre, Kincumber local centre	Erina Fair Bus Interchange	Green Point Christian College, Erina High, Woodport Public	Kincumber to Erina	Depends on alignment - Brisbane Water	4.0	Н
R47	Erina 2.5km	Erina Activity Centre south west (towards Green Point)	Within Centre	Erina Centre	Erina Fair Bus Interchange	Erina High, Woodport Public	n/a	Depends on alignment - Brisbane Water and Coastline Cycleway	3.5	н
R63	Point Clare 1.25km	Point Clare School Connection (north-west to south-east)	School Connection	Point Clare	Point Clare Station	Point Clare Public	Gosford to Woy Woy	Depends on alignment - Brisbane Water and Coastline Cycleway	3.5	Н
-	Point Clare 1.25km	Point Clare School Connection (south-west to north-east)	School Connection	Point Clare	Tascott Station, Point Clare Station	Point Clare Public	Gosford to Woy Woy	Depends on alignment - Brisbane Water and Coastline Cycleway	3.5	н
R38	Woy Woy 2.5km	Woy Woy Activity Centre south east to Blackwall/Ettalong	Within Centre	Woy Woy Centre, Ettalong Centre	Woy Woy Station, Woy Woy Bus Interchange	Woy Woy Public, Brisbane Water Secondary	n/a	Depends on alignment - Brisbane Water and Coastline Cycleway	3.5	н
R7	Gosford 5km	Gosford Activity Centre north to Niagara Park (Pacific Hwy). Includes Centre to Centre (Gosford to Ourimbah to Tuggerah to Wyong)	Centre to Centre	Gosford	Gosford Station, Gosford Bus Interchange, Narara Station, Niagara Park Station	Uni of Newcastle, Ourimbah TAFE	Gosford to Ourimbah	n/a	3.5	н
R20	Umina 1.25km	Woy Woy to Umina Centre to centre connection	Centre to Centre	Woy Woy Centre, Umina Centre	Woy Woy Station, Woy Woy Bus Interchange	Woy Woy Public, Brisbane Water Secondary	Woy Woy to Umina	n/a	3.5	Н
R8	Ourimbah 1.25km / Uni 5km	Gosford Centre to Ourimbah TAFE/Uni Campus (and centre). Includes centre to centre connection (Gosford to Ourimbah to Tuggerah etc)	Centre to Centre	Gosford, Ourimbah local centre (outside 5km radius)	Gosford Station, Gosford Bus Interchange, Narara Station, Niagara Park Station, Lisarow Station, Ourimbah Station	Gosford TAFE, Ourimbah TAFE, Uni of Newcastle	Gosford, Ourimbah	n/a	3.5	н
R21	Ourimbah 1.25km / Uni 5km	Tuggerah Centre to Ourimbah TAFE/Uni Campus (and centre). Includes centre to centre connection (Gosford to Ourimbah to Tuggerah etc)	Centre to Centre	Tuggerah, Ourimbah local centre (outside 5km radius)	Tuggerah Station, Tuggerah Westfield Bus Interchange, Ourimbah Station	Uni of Newcastle, Ourimbah TAFE	Gosford to Tuggerah	n/a	3.5	Н

n/a

# **Route Prioritisation and Scoring**

loute No.	Catchment area	Corridor name	Connection type	Priority 1 - Connections to Centres	Priority 2 - Connections to PT	Priority 3 - Connections to schools	Priority 4 Connections between centres	Priority 5 - Recreation and tourism routes	Score	Priority (H=High M=Medium, L=Lo
R1	Tuggerah 2.5km	Tuggerah Activity Centre south east to Chittaway Bay. Includes Centre to centre connection (Tuggerah to Killarney Vale)	Centre to Centre	Tuggerah Centre	Tuggerah Station	n/a	Tuggerah to Killarney Vale	Depends on alignment Tuggerah Lake Cycleway	3.5	Н
R33	Toukley 1.25km	Toukley Activity Centre East West Connection	Within Centre	Toukley local centre	Toukley centre bus stops	Toukley Public, St Marys	Warnervale to Toukley	Depends on alignment Tuggerah Lake/Budgewoi Lake Cycleway	3.5	н
R4	Wyong 2.5km	Wyong to Lake Haven Town Centre north south Connection. Includes Centre to Centre connection (Wyong to Warnervale)	Centre to Centre	Wyong Centre, Lake Haven Centre	Wyong station,	Wyong Grove Primary	Wyong to Warnervale	Depends on alignment Tuggerah Lake Cycleway	3.5	н
R18	Warnervale 2.5km	Warnervale Town Centre to Lake Haven/ Toukley Centre Connection	Centre to Centre	Warnervale Centre, Lake Haven Centre	n/a	Kanwal Public School	Warnervale to Lake Haven	Depends on alignment Tuggerah Lake Cycleway	3.5	н
R12	The Entrance 1.25km	The Entrance Activity Centre north south. Includes Centre to Centre Connection (The Entrance to Killarney Vale to Tuggerah)	Centre to Centre	The Entrance local centre	The Entrance Bus Interchange	The Entrance Public School, Catholic School	The Entrance to Killarney Vale	Depends on alignment - Tuggerah Lake and Coastline Cycleway	3.5	н
R12	Killarney Vale 1.25km	Killarney Vale to Tuggerah Centre to Centre Connection	Centre to Centre	Killarney Vale and Tuggerah	n/a	Killarney Vale Public, Berkley Vale Public	Killarney Vale to Tuggerah	Depends on alignment - Tuggerah Lake	3.5	н
-	Gosford 5km	Gosford School Connection (approx. Racecourse Rd)	School Connection	Gosford	Gosford Station, Gosford Bus Interchange	Gosford High, Henry Kendall High, Gosford Public	n/a	n/a	3.0	М
R37	Gosford 5km	West Gosford to CBD Connection (across Narara Creek)	Within Centre	Gosford	Gosford Station, Gosford Bus Interchange	Henry Kendall High, Gosford Public	n/a	n/a	3.0	М
R3	Erina 2.5km	Erina Activity Centre East towards Terrigal	Within Centre	Erina Centre	Erina Fair Bus Interchange	n/a	Erina to Terrigal	n/a	3.0	М
-	Woy Woy 2.5km	Woy Woy School Connection north south	School Connection	Woy Woy Centre	Woy Woy Station, Woy Woy Bus Interchange	Woy Woy Public	n/a	n/a	3.0	М
R42	Tuggerah 2.5km	Tuggerah Activity Centre north west to Mardi	Within Centre	Tuggerah Centre	Tuggerah Station, Tuggerah Bus Station	St Peters Catholic	n/a	n/a	3.0	М
-	Tuggerah 2.5km	Mardi School Connection	School Connection	Tuggerah Centre	Tuggerah Station, Tuggerah Bus Station	St Peters Catholic, Aspect	n/a	n/a	3.0	М
-	Tuggerah 2.5km	Tuggerah School Connection	School Connection	Tuggerah Centre	Tuggerah Station, Tuggerah Railway Bus Interchange	Tuggerah Public	n/a	n/a	3.0	М
-	Wyong 2.5km	Wyong Activity Centre to west	School Connection	Wyong Centre	Wyong station,	Wyong Baptist, Wyong TAFE and Wyong High School	n/a	n/a	3.0	М
-	Wyong 2.5km	Wyong School Connection West	School Connection	Wyong Centre	Wyong station,	Wyong Primary, Wyong Grove, Wyong TAFE and Wyong High School	n/a	n/a	3.0	М
-	Wyong 2.5km	Wyong School Connection East	School Connection	Wyong Centre	Wyong station,	St Celias	n/a	n/a	3.0	М
-	Lake Haven 1.25km	Gorokan School Connection	School Connection	Lake Haven local centre	Lake Haven Bus Interchange	Gorokan High and Gorokan Primary	n/a	Budgewoi Lake - depends on alignment	3.0	М
R14	Kincumber 1.25km	Kincumber to Ettalong Centre to Centre Connection	Centre to Centre	Kincumber local centre, Ettalong local centre	n/a	Empire Bay Public, The Coast Christian	Kincumber to Ettalong	Depends on alignment - Brisbane Water	3.0	М
R89	Lake Haven 1.25km, San Remo 1.25km	Lake Haven to San Remo Centre to Centre	Centre to Centre	Lake Haven local centre to San Remo local centre	Lake Haven Bus Interchange	Northlakes Public School	Lake Haven to San Remo	Budgewoi Lake - depends on alignment	3.0	М
	San Remo & Mannering Park 1.25km	San Remo to Mannering Park Centre to Centre Connection	Centre to Centre	San Remo local centre to Mannering Park local centre	n/a	Mannering Park Public School, Northlakes Public School	San Remo to Mannering Park	Budgewoi Lake - depends on alignment	2.5	М
R22	Gosford 5km	Gosford Activity Centre west to east (Central Coast Hwy)	Within Centre	Gosford	Gosford Station, Gosford Bus Interchange	n/a	n/a	Depends on alignment - part of alternative Coastline Cycleway route if not using Ettalong Ferry	2.5	М
२३९	Woy Woy 2.5km	Woy Woy Activity Centre south west	Within Centre	Woy Woy Centre	Woy Woy Station, Woy Woy Bus Interchange	St John the Baptist Catholic Primary, Aspect Woy Woy	n/a	n/a	2.5	М
R43	Woy Woy 2.5km	Woy Woy Activity Centre south to Umina Beach	Within Centre	Woy Woy Centre, Umina Centre	Woy Woy Station, Woy Woy Bus Interchange	Woy Woy South Public - senior and primary	n/a	n/a	2.5	М

# **Route Prioritisation and Scoring**

Route No.	Catchment area	Corridor name	Connection type	Priority 1 - Connections to Centres	Priority 2 - Connections to PT	Priority 3 - Connections to schools	Priority 4 Connections between centres	Priority 5 - Recreation and tourism routes	Score	Priority (H=High, M=Medium, L=Low)
R28	Ourimbah 1.25km / Uni 5km	Ourimbah local Centre to TAFE/Uni Connection	Within Centre	Ourimbah local centre	Ourimbah Station	Uni of Newcastle, Ourimbah TAFE	n/a	n/a	2.5	М
R40	Wyong 2.5km	Wyong Activity Centre to east	Within Centre	Wyong Centre	Wyong station,	n/a	n/a	Depends on alignment Tuggerah Lake Cycleway	2.5	М
R15	Lake Haven 1.25km	Lake Haven Activity Centre south east (towards Gorokan)	Within Centre	Lake Haven local centre	Lake Haven Bus Interchange	Depends on alignment	n/a	Budgewoi Lake - depends on alignment	2.5	М
R32	The Entrance 1.25km	The Entrance Activity Centre east west	Within Centre	The Entrance local centre	The Entrance Bus Interchange	The Entrance Public School, Catholic School	n/a	n/a	2.5	М
R23	Killarney Vale 1.25km	Killarney Vale Centre to south (Bay Village Bus Interchange)	Within Centre	Killarney Vale Local Centre	Bay Village Bus Interchange	Our Lady of the Rosary Catholic, Tuggerah Lakes Secondary, Bateau Bay Public	n/a	n/a	2.5	М
-	Killarney Vale 1.25km	Killarney Vale School Connection	School Connection	Killarney Vale Local Centre	Bay Village Bus Interchange	Our Lady of the Rosary Catholic, Tuggerah Lakes Secondary, Brooks Ave Public	n/a	n/a	2.5	М
R15	Toukley 1.25km	Lake Haven to Toukley Centre to Centre connection	Centre to Centre	Lake Haven and Toukley Local Centres	Toukley centre bus stops	n/a	Warnervale to Toukley	Depends on alignment Tuggerah Lake/Budgewoi Lake Cycleway	2.5	М
R92	San Remo & Budgewoi 1.25km	San Remo to Budgewoi Centre to Centre Connection	Centre to Centre	San Remo local centre, Budgewoi local centre	n/a	Northlakes Public School, Budgewoi Public School	San Remo to Budgewoi	Depends on alignment Budgewoi Lake Cycleway	2.5	М
R91	Budgewoi & Lake Munmorah 1.25km	Budgewoi to Lake Munmorah Centre to Centre Connection	Centre to Centre	Budgewoi local centre, Lake Munmorah local centre	n/a	Lake Munmorah Public School, St. Brigid's Catholic College, St Brendan's Lake Munmorah, Budgewoi Public School	Budgewoi to Lake Munmorah	Depends on alignment - Lake Munmorah and Coastline Cycleway	2.5	М
R90	Budgewoi 1.25km	Budgewoi Centre to Noraville	Centre to Centre	Budgewoi local centre	n/a	Budgewoi Public School, St Mary's Toukley Catholic Primary School	Budgewoi	Depends on alignment - Tuggerah Lake and Coastline Cycleway	2.5	М
-	Gosford 5km	Narara School Connection	School Connection	n/a	Narara Station	Narara Valley High, Glenvale School, Dale Christian, St Philip's Christian	n/a	n/a	2.0	М
R30	Terrigal 1.25km	Terrigal Activity Centre north	Within Centre	Terrigal local centre	n/a	Depends on alignment - Terrigal Public	n/a	Coastline Cycleway	2.0	М
-	Umina 1.25km	Umina Beach School Connection - south west to north west	School Connection	Umina local centre	n/a	Umina Beach Public School	n/a	Depends on alignment - Coastal Cycleway	2.0	М
R35	Tuggerah 2.5km	Tuggerah Activity Centre west to Tuggerah Interchange	Within Centre	Tuggerah Centre	Tuggerah Station, Tuggerah Bus Station	n/a	n/a	n/a	2.0	М
R25	Lake Haven 1.25km	Lake Haven Activity Centre north (towards Charmhaven)	Within Centre	Lake Haven local centre	Lake Haven Bus Interchange	Gorokan High, depends on alignment	n/a	n/a	2.0	М
R34	Toukley 1.25km	Toukley Activity Centre North south Connection	Within Centre	Toukley local centre	Toukley centre bus stops	Toukley Public	n/a	n/a	2.0	М
R13	Kincumber 1.25km	Kincumber to Avoca Beach Centre to Centre Connection	Centre to Centre	Kincumber local centre, Avoca Beach local centre	n/a	Kincumber Public	Kincumber to Avoca Beach	n/a	2.0	М
R87	Lake Munmorah 1.25km	Lake Munmorah Centre to Doyalson North	Centre to Centre	Lake Munmorah local centre	n/a	Lake Munmorah Public School, St. Brigid's Catholic College, St Brendan's Lake Munmorah	Lake Munmorah	n/a	2.0	М
-	Gosford 5km	Point Frederick School Connection	School Connection	n/a	n/a	St Edward's Christian Brothers, St Joseph's Catholic, Gosford East Public	n/a	Depends on alignment	1.5	L
-	Terrigal 1.25km	Terrigal School Connection	School Connection	Terrigal local centre	n/a	Terrigal High, Terrigal Public, Aspect Central Coast	n/a	n/a	1.5	L

### **Route Prioritisation and Scoring**

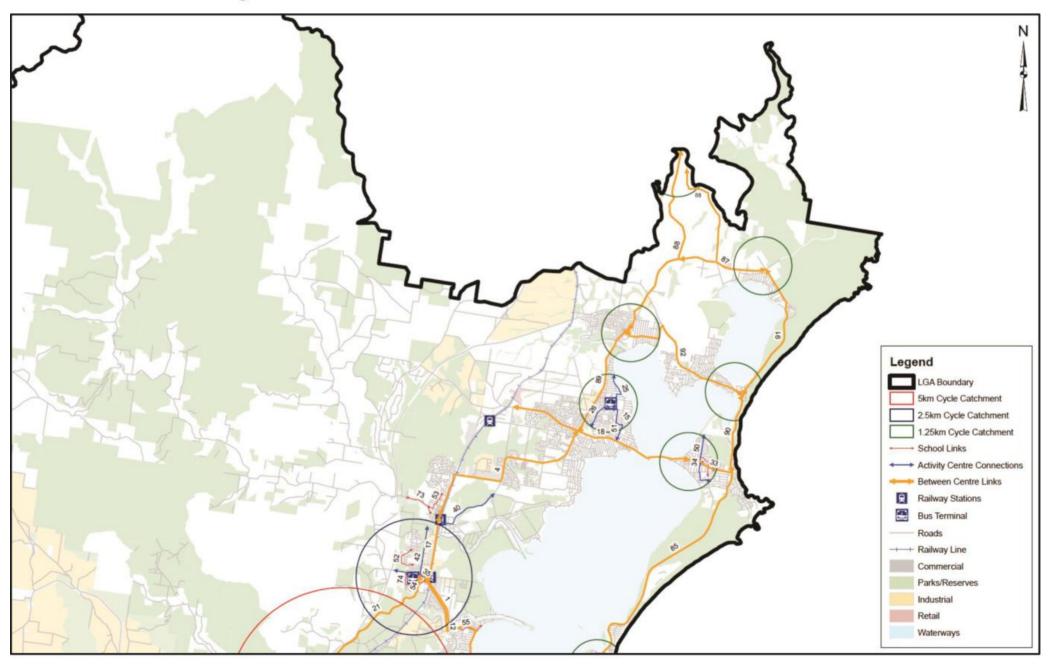
Route No.	Catchment area	Corridor name	Connection type	Priority 1 - Connections to Centres	Priority 2 - Connections to PT	Priority 3 - Connections to schools	Priority 4 Connections between centres	Priority 5 - Recreation and tourism routes	Score	Priority (H=High, M=Medium, L=Low)
R29	Terrigal 1.25km	Terrigal Activity Centre South to North Avoca	Within Centre	Terrigal local centre	n/a	n/a	n/a	Coastline Cycleway	1.5	L
-	Avoca 1.25km	Avoca Beach School Connection	School Connection	Avoca Beach local centre	n/a	Avoca Beach Public	n/a	n/a	1.5	L
R44	Ettalong 1.25km	Ettalong Activity Centre North South	Within Centre	Ettalong local centre	n/a	Ettalong Public	n/a	Depends on alignment - Coastal Cycleway	1.5	L
-	Ettalong 1.25km	Ettalong School Connection	School Connection	Ettalong local centre	n/a	Ettalong Public, Woy Woy South Public	n/a	n/a	1.5	L
R36	Umina 1.25km	Umina Beach Activity Centre Connection - south west to north east	Within Centre	Umina local centre	n/a	Umina Beach Public School	n/a	n/a	1.5	L
R26	Lake Haven 1.25km	Lake Haven Activity Centre south west (towards Kanwal)	Within Centre	Lake Haven local centre	Lake Haven Bus Interchange	n/a	n/a	n/a	1.5	L
-	Gosford 5km	Kariong School Connection (across Central Coast Hwy)	School Connection	n/a	n/a	Kariong Mountains High	n/a	n/a	1	L
-	Gosford 5km	Wyoming School Connection	School Connection	n/a	n/a	Valley View Public, Wyoming Public, Our Lady of the Rosary Catholic	n/a	n/a	1	L
-	Gosford 5km	East Gosford School Connection	School Connection	n/a	n/a	St Edward's Christian Brothers, St Joseph's Catholic, Gosford East Public, St patricks	n/a	n/a	1	L
-	Erina 2.5km	Erina High School Connection	School Connection	n/a	n/a	Erina High, Woodport Public	n/a	n/a	1	L
-	Erina 2.5km	Erina Heights School Connection	School Connection	n/a	n/a	Erina Heights Public School, Our Lady of the Sea	n/a	n/a	1	L
R31	Terrigal 1.25km	Terrigal Activity Centre west	Within Centre	Terrigal local centre	n/a	Depends on alignment - Terrigal Public, Terrigal High	n/a	n/a	1	L
R24	Kincumber 1.25km	Kincumber Activity Centre Connection	Within Centre	Kincumber local centre	n/a	Kincumber High, Kincumber Public, Holy Cross Catholic	n/a	n/a	1	L
-	Kincumber 1.25km	Kincumber School Connection	School Connection	Kincumber local centre	n/a	Kincumber High, Kincumber Public, Holy Cross Catholic	n/a	n/a	1	L
-	Woy Woy 2.5km	Woy Woy School Connection east west	School Connection	n/a	n/a	Brisbane Water Secondary, St John the Baptist Catholic Primary, Aspect Woy Woy	n/a	n/a	1	L
R45	Ettalong 1.25km	Ettalong Activity Centre East West	Within Centre	Ettalong local centre	n/a	Ettalong Public	n/a	n/a	1	L
-	Toukley 1.25km	Toukley School Connection	School Connection	n/a	n/a	Toukley Public, St Marys	n/a	n/a	1	L
-	The Entrance 1.25km	The Entrance school connection east west	School Connection	n/a	n/a	The Entrance Public School	n/a	n/a	1	L
R41	Avoca 1.25km	Avoca Beach Activity Centre south	Within Centre	Avoca Beach local centre	n/a	n/a	n/a	n/a	0.5	L
R27	Long Jetty 1.25km	Long Jetty Activity Centre East West	Within Centre	Long Jetty local Centre	n/a	n/a	n/a	n/a	0.5	L

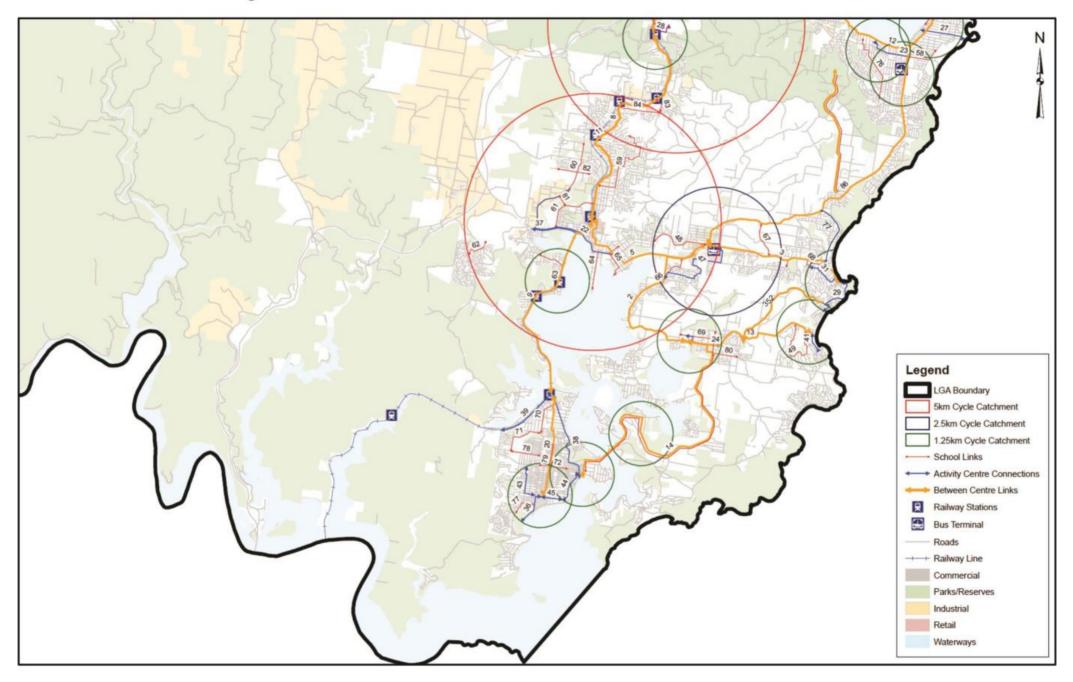
#### Notes on points:

Connections to Strategic Centres score 1 point,

Connections to Local Centres score 0.5 point

If connection extends to a centre outside the radius, scores only 0.5 point





Appendix E: Audit findings

### AUDIT ISSUES Rectification of Existing Issues

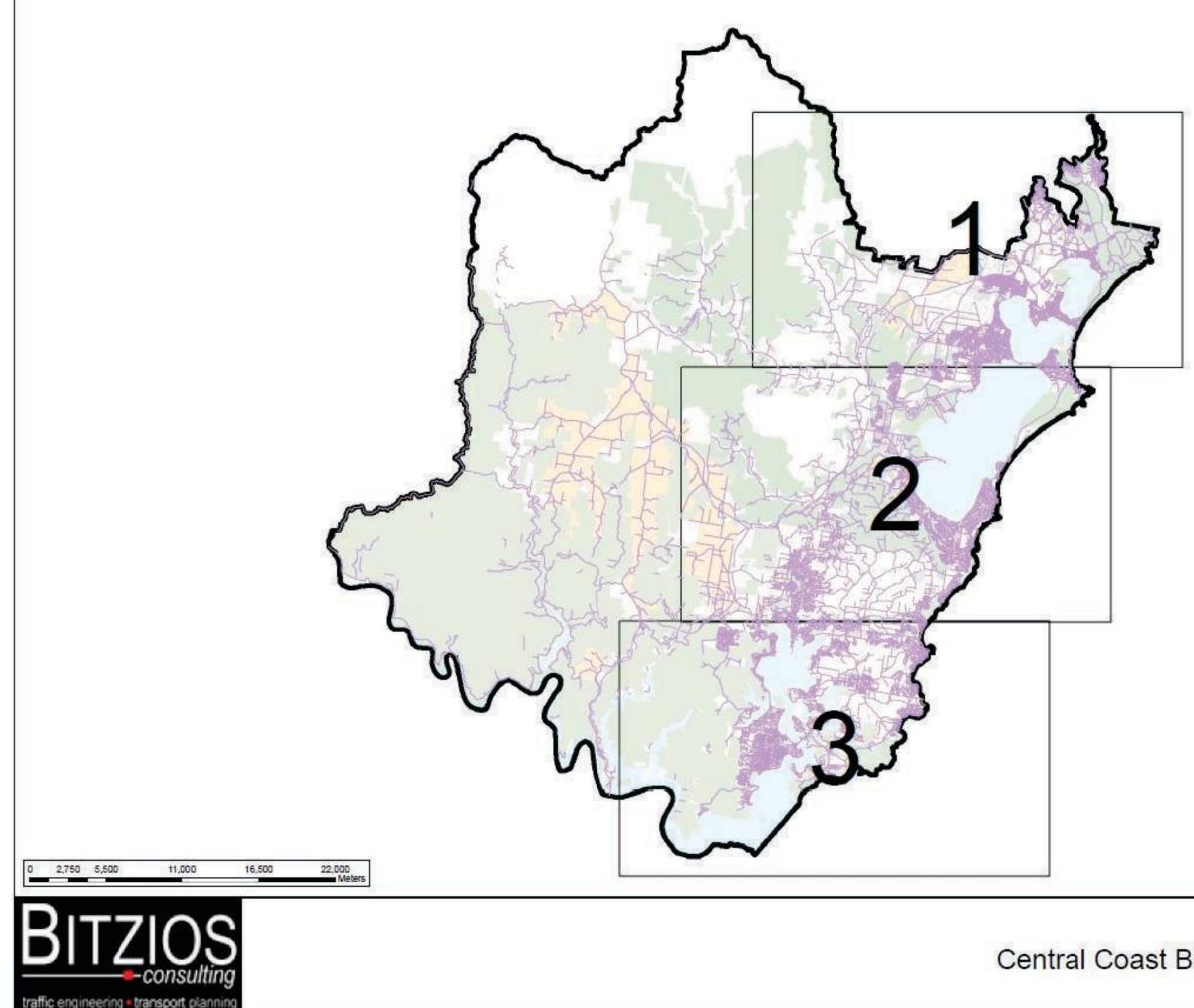
Audit ID	Road Name	Suburb	Rectification Type: Maintenance	Rectification Type: Obstruction	Rectification Type: Crossing Point	Comments	Cost Maintenance		Cost Kerb Ramp	Cost <sub>.</sub> Other	Total Cost
			Maintenance	Obstruction	Crossing Point	TOTAL	\$28,400	Obstruction \$445,000	\$18,000	\$600	\$492,000
70					Neg						
73	TUGGERAH PDE MANN ST	LONG JETTY GOSFORD	Vegetation	Dipoh pointe (perrow peth wells, etc.)	None	kerb ramp too steep	\$0 \$500	\$0 \$10,000	\$2,000	\$0 \$0	\$2,000 \$10,500
	PACIFIC HWY	WYOMING	Vegetation	Pinch points (narrow path, walls, etc.)		narrow point, vegetation, steep ramp	\$500 \$500	\$10,000	\$0 ©0	\$0 \$0	\$10,500 \$500
88 89	PACIFIC HWY PACIFIC HWY	WYOMING	Vegetation	Pollarda Dosta Signa		vegetation in path unused sign pole	\$000 \$0	\$0 \$1,000	\$0 \$0	\$0 \$0	\$500 \$1,000
	PACIFIC HWY	WYOMING	Path condition (Impacting accessibility)	Bollards, Posts, Signs Pinch points (narrow path, walls, etc.)		steep lateral slope, vegetation blocking	\$0 \$400	\$10,000	\$0 \$0	\$0 \$0	\$10,400
	PACIFIC HWY	WYOMING	Path condition (Impacting accessibility)	Plitch points (narrow path, wails, etc.)		gravel path	\$400	\$10,000 \$0	\$0 \$0	\$0 \$0	\$10,400 \$400
101	PACIFIC HWY	WYOMING	Path condition (Impacting accessibility)			no link, walk on road	\$400	\$0 \$0	\$0 \$0	\$0 \$0	\$400
	OCEAN PDE	THE ENTRANCE	Path condition (Impacting accessibility)				\$400	\$0 \$0	\$0 \$0	\$0 \$0	\$400
	PACIFIC HWY	WYOMING	Path condition (Impacting accessibility)			fence missing	\$400	\$0 \$0	\$0 \$0	\$0 \$0	\$400
129	TUGGERAH PDE	THE ENTRANCE	Fault condition (impacting accessibility)	Bollards, Posts, Signs			\$0	\$0 \$1,000	<del>\$0</del> \$0	\$0	\$1,000
152	TUGGERAH PDE	THE ENTRANCE	Path condition (Impacting accessibility)				\$400	\$1,000 \$0	\$0 \$0	\$0 \$0	\$400
150	TUGGERAH PDE	THE ENTRANCE	Path condition (Impacting accessibility)				\$400	\$0 \$0	\$0 \$0	\$0 \$0	\$400
	PACIFIC HWY	WYOMING	Fault condition (impacting accessibility)	Telegraph Pole			\$400 \$0	\$0 \$20,000	\$0 \$0	\$0	\$20,000
167	PACIFIC HWY	WYOMING	Path condition (Impacting accessibility)	Misc.		sharp drop	\$400	\$20,000 \$0	\$0 \$0	\$0 \$0	\$400 \$400
	LYNCH CR	THE ENTRANCE		Bollards, Posts, Signs			\$400 \$0	<del>پ</del> و \$1,000	\$0 \$0	\$0 \$0	\$400
173	CENTRAL COAST HWY	THE ENTRANCE NORTH		Pinch points (narrow path, walls, etc.)			\$0 \$0	\$10,000	\$0 \$0	\$0 \$0	\$10,000
174	MERIDA CL	NARARA					\$0 \$0	\$1,000	\$0 \$0	\$0 \$0	
	GLENNIE ST	WYOMING		Bollards, Posts, Signs			\$0 \$0	\$1,000		\$0 \$0	\$1,000
				Bollards, Posts, Signs					\$0 \$0		\$1,000
191	JARRETT ST	WYOMING		Bollards, Posts, Signs			\$0 \$500	\$1,000	\$0 \$0	\$0 \$0	\$1,000
192	ISIS ST	WYOMING	Vegetation		Mar	a ser second set had second	\$500	\$0 \$0	\$0	\$0 \$0	\$500
196	HALCYON ST	WYOMING			Misc.	non compliant kerb ramp	\$0	\$0 \$0	\$2,000	\$0 \$0	\$2,000
198	ISIS ST	WYOMING			Misc.	kerb ramps non compliant	\$0	\$0 \$0	\$2,000	\$0	\$2,000
204	MAIDENS BRUSH RD	WYOMING			None	no kerb ramps	\$0	\$0	\$2,000	\$0	\$2,000
209	MAIDENS BRUSH RD	WYOMING		Bollards, Posts, Signs			\$0	\$1,000	\$0	\$0	\$1,000
212	HALCYON ST	WYOMING	Path condition (Impacting accessibility)			uneven ground, trip hazard	\$400	\$0	\$0	\$0	\$400
213	HALCYON ST	WYOMING	Vegetation				\$500	\$0	\$0	\$0	\$500
	HALCYON ST	WYOMING			Misc.	non compliant kerb ramps	\$0	\$0	\$2,000	\$0	\$2,000
215	ISIS ST	WYOMING	Vegetation				\$500	\$0	\$0	\$0	\$500
218	JARRETT ST	WYOMING	Vegetation	Misc.			\$500	\$0	\$0	\$0	\$500
219	JARRETT ST	WYOMING	Vegetation				\$500	\$0	\$0	\$0	\$500
	GLENNIE ST	NORTH GOSFORD	Path condition (Impacting accessibility)			uneven ground, no footpath	\$400	\$0	\$0	\$0	\$400
	GLENNIE ST	NORTH GOSFORD			None	no kerb ramps	\$0	\$0	\$2,000	\$0	\$2,000
	GLENNIE ST	NORTH GOSFORD	Vegetation				\$500	\$0	\$0	\$0	\$500
	GLENNIE ST	NORTH GOSFORD	Vegetation				\$500	\$0	\$0	\$0	\$500
	GLENNIE ST	NORTH GOSFORD	Vegetation	Misc.			\$500	\$0	\$0	\$0	\$500
	MANN ST	NORTH GOSFORD		Telegraph Pole			\$0	\$20,000	\$0	\$0	\$20,000
	MANN ST	NORTH GOSFORD		Bollards, Posts, Signs			\$0	\$1,000	\$0	\$0	\$1,000
	HILLS ST	NORTH GOSFORD	Vegetation				\$500	\$0	\$0	\$0	\$500
	MANN ST	NORTH GOSFORD			None	no kerb ramps	\$0	\$0	\$2,000	\$0	\$2,000
	MANN ST	GOSFORD			Signalised	kerb ramps misaligned	\$0	\$0	\$2,000	\$0	\$2,000
	MANN ST	GOSFORD	Misc.			TGSI similar colour to footpath	\$0	\$0	\$0	\$200	\$200
	PACIFIC HWY	WYONG	Path condition (Impacting accessibility)				\$400	\$0	\$0	\$0	\$400
	PACIFIC HWY	TUGGERAH	Path condition (Impacting accessibility)				\$400	\$0	\$0	\$0	\$400
	DONNISON ST	GOSFORD	Misc.			TGSI similar colour to footpath	\$0	\$0	\$0	\$200	\$200
	ERINA ST E	GOSFORD	Path condition (Impacting accessibility)				\$400	\$0	\$0	\$0	\$400
	ERINA ST E	GOSFORD	Path condition (Impacting accessibility)				\$400	\$0	\$0	\$0	\$400
	ALISON RD	WYONG	Vegetation	Bollards, Posts, Signs			\$500	\$1,000	\$0	\$0	\$1,500
	ALISON RD	WYONG	Path condition (Impacting accessibility)				\$400	\$0	\$0	\$0	\$400
	ALISON RD	WYONG	Path condition (Impacting accessibility)				\$400	\$0	\$0	\$0	\$400
	ALISON RD	WYONG	Vegetation				\$500	\$0	\$0	\$0	\$500
337	JOHN WHITEWAY DR	GOSFORD	Misc.			TGSI similar colour to footpath	\$0	\$0	\$0	\$200	\$200
358	VILLAGE WAY	CANTON BEACH	Vegetation				\$500	\$0	\$0	\$0	\$500
359	EVANS RD	CANTON BEACH	Path condition (Impacting accessibility)				\$400	\$0	\$0		\$400

### AUDIT ISSUES Rectification of Existing Issues

Audit ID	Road Name	Suburb	Rectification Type: Maintenance		Rectification Type: Crossing Point	Comments	Cost Maintenance	Cost Obstruction	Cost Kerb Ramp	Cost Other	Total Cost
361	EVANS RD	CANTON BEACH	Vegetation	Pinch points (narrow path, walls, etc.)			\$500	\$10,000	\$0	\$0	\$10,500
	EVANS RD	CANTON BEACH	Path condition (Impacting accessibility)				\$400	\$0	\$0	\$0	\$400
364	EVANS RD	CANTON BEACH		Telegraph Pole			\$0	\$20,000	\$0	\$0	\$20,000
365	EVANS RD	CANTON BEACH	Vegetation				\$500	\$0	\$0	\$0	\$500
367	EVANS RD	CANTON BEACH	Vegetation				\$500	\$0	\$0	\$0	\$500
369	EVANS RD	CANTON BEACH		Bollards, Posts, Signs			\$0	\$1,000	\$0	\$0	\$1,000
372	EVANS RD	CANTON BEACH	Vegetation				\$500	\$0	\$0	\$0	\$500
375	HENRY PARRY DR	WYOMING	Path condition (Impacting accessibility)				\$400	\$0	\$0	\$0	\$400
377	WILFRED BARRETT DR	MAGENTA	Path condition (Impacting accessibility)				\$400	\$0	\$0	\$0	\$400
388	WILFRED BARRETT DR	MAGENTA		Bollards, Posts, Signs			\$0	\$1,000	\$0	\$0	\$1,000
389	WILFRED BARRETT DR	MAGENTA		Bollards, Posts, Signs			\$0	\$1,000	\$0	\$0	\$1,000
390	WILFRED BARRETT DR	MAGENTA		Bollards, Posts, Signs			\$0	\$1,000	\$0	\$0	\$1,000
392	WILFRED BARRETT DR	MAGENTA	Vegetation				\$500	\$0	\$0	\$0	\$500
393	WILFRED BARRETT DR	MAGENTA	Vegetation				\$500	\$0	\$0	\$0	\$500
396	CENTRAL COAST HWY	THE ENTRANCE NORTH		Bollards, Posts, Signs			\$0	\$1,000	\$0	\$0	\$1,000
397	CENTRAL COAST HWY	THE ENTRANCE NORTH		Bollards, Posts, Signs			\$0	\$1,000	\$0	\$0	\$1,000
398	CENTRAL COAST HWY	THE ENTRANCE NORTH		Bollards, Posts, Signs			\$0	\$1,000	\$0	\$0	\$1,000
399	CENTRAL COAST HWY	THE ENTRANCE NORTH		Bollards, Posts, Signs			\$0	\$1,000	\$0	\$0	\$1,000
400	TERILBAH PL	THE ENTRANCE NORTH		Bollards, Posts, Signs			\$0	\$1,000	\$0	\$0	\$1,000
401	TERILBAH PL	THE ENTRANCE NORTH		Bollards, Posts, Signs			\$0	\$1,000	\$0	\$0	\$1,000
402	CENTRAL COAST HWY	THE ENTRANCE NORTH		Bollards, Posts, Signs			\$0	\$1,000	\$0	\$0	\$1,000
403	CENTRAL COAST HWY	THE ENTRANCE NORTH		Bollards, Posts, Signs			\$0	\$1,000	\$0	\$0	\$1,000
404	CENTRAL COAST HWY	THE ENTRANCE NORTH		Bollards, Posts, Signs			\$0	\$1,000	\$0	\$0	\$1,000
407	UNAMED ROAD	THE ENTRANCE NORTH		Bollards, Posts, Signs			\$0	\$1,000	\$0	\$0	\$1,000
410	LYNCH CR	THE ENTRANCE NORTH		Pinch points (narrow path, walls, etc.)			\$0	\$10,000	\$0	\$0	\$10,000
417	FAUNCE ST W	WEST GOSFORD	Vegetation				\$500	\$0	\$0 \$0	\$0	\$500
417	FAUNCE ST W	GOSFORD			Misc.	kerb ramp too steep	\$0	\$0 \$0	\$2,000	\$0 \$0	\$2,000
432	SHOWGROUND RD	GOSFORD		Pinch points (narrow path, walls, etc.)	101150.		\$0	\$10,000	φ <u>2</u> ,000 \$0	\$0 \$0	\$10,000
432	LYNCH CR	THE ENTRANCE		Bollards, Posts, Signs			\$0	\$1,000	\$0 \$0	\$0 \$0	\$1,000
434	DENISON ST	NORAH HEAD	Path condition (Impacting accessibility)				\$400	\$1,000	\$0 \$0	\$0 \$0	\$400
441	BUDGEWOI RD	NORAVILLE	Vegetation				\$400	\$0 \$0	\$0 \$0	\$0 \$0	\$400
	HENRY PARRY DR			Pollarda Daota Signa							
463		GOSFORD	Dath condition (Impositing cooperibility)	Bollards, Posts, Signs			\$0	\$1,000	\$0 ©0	\$0 \$0	\$1,000
467	ALBANY ST N	GOSFORD	Path condition (Impacting accessibility)	Talagraph Dala			\$400	\$0	\$0 ©0		\$400
	ALBANY ST N	GOSFORD		Telegraph Pole			\$0	\$20,000	\$0 ©0	\$0 ©0	
	CHITTAWAY RD	CHITTAWAY BAY		Bollards, Posts, Signs			\$0	\$1,000	\$0 \$0	\$0	
	WYONG RD	CHITTAWAY BAY		Bollards, Posts, Signs			\$0	\$1,000	\$0 \$0	\$0	\$1,000
-		CHITTAWAY BAY	Path condition (Impacting accessibility)				\$400	\$0	\$0	\$0	\$400
480	WYONG RD	CHITTAWAY BAY		Bollards, Posts, Signs			\$0	\$1,000	\$0	\$0	\$1,000
481	WYONG RD	BERKELEY VALE	Vegetation				\$500	\$0 \$0	\$0 \$0	\$0	\$500
482	WYONG RD	BERKELEY VALE	Path condition (Impacting accessibility)	Dellanda Desta Olarra			\$400	\$0 \$1.000	\$0 ©0	\$0 ©0	\$400
483	JAMES WATT DR	CHITTAWAY BAY		Bollards, Posts, Signs			\$0	\$1,000	\$0 \$0	\$0	\$1,000
484	CHITTAWAY RD	CHITTAWAY BAY		Bollards, Posts, Signs			\$0	\$1,000	\$0 \$0	\$0	\$1,000
485	CHITTAWAY RD			Bollards, Posts, Signs			\$0	\$1,000	\$0 ©0	\$0 ©0	\$1,000
488	TUMBI RD			Bollards, Posts, Signs			\$0	\$1,000	\$0	\$0	\$1,000
493	WYONG RD			Bollards, Posts, Signs			\$0	\$1,000	\$0	\$0	\$1,000
494	ROBERTA ST		Vegetation				\$500	\$0	\$0	\$0	\$500
495	EASTERN RD	TUMBI UMBI		Pinch points (narrow path, walls, etc.)			\$0	\$10,000	\$0 \$0	\$0	\$10,000
499	HILLVIEW ST	WOY WOY	Vegetation	Misc.			\$500	\$0	\$0	\$0	\$500
507	THE ENTRANCE ROAD	WAMBERAL		Bollards, Posts, Signs			\$0	\$1,000	\$0	\$0	\$1,000
517	PENROSE CR	ERINA	Path condition (Impacting accessibility)				\$400	\$0	\$0	\$0	\$400
526	BATHURST ST	UMINA BEACH		Bollards, Posts, Signs			\$0	\$1,000	\$0	\$0	\$1,000
530	BATHURST ST	UMINA BEACH	Vegetation				\$500	\$0	\$0	\$0	\$500
532	CENTRAL COAST HWY	ERINA	Vegetation				\$500	\$0	\$0	\$0	\$500
533	CENTRAL COAST HWY	ERINA	Path condition (Impacting accessibility)				\$400	\$0	\$0	\$0	\$400
534	CENTRAL COAST HWY	ERINA	Path condition (Impacting accessibility)				\$400	\$0	\$0	\$0	\$400
535	CENTRAL COAST HWY	ERINA	Vegetation				\$500	\$0	\$0	\$0	
536	CENTRAL COAST HWY	ERINA	Vegetation				\$500	\$0	\$0	\$0	\$500

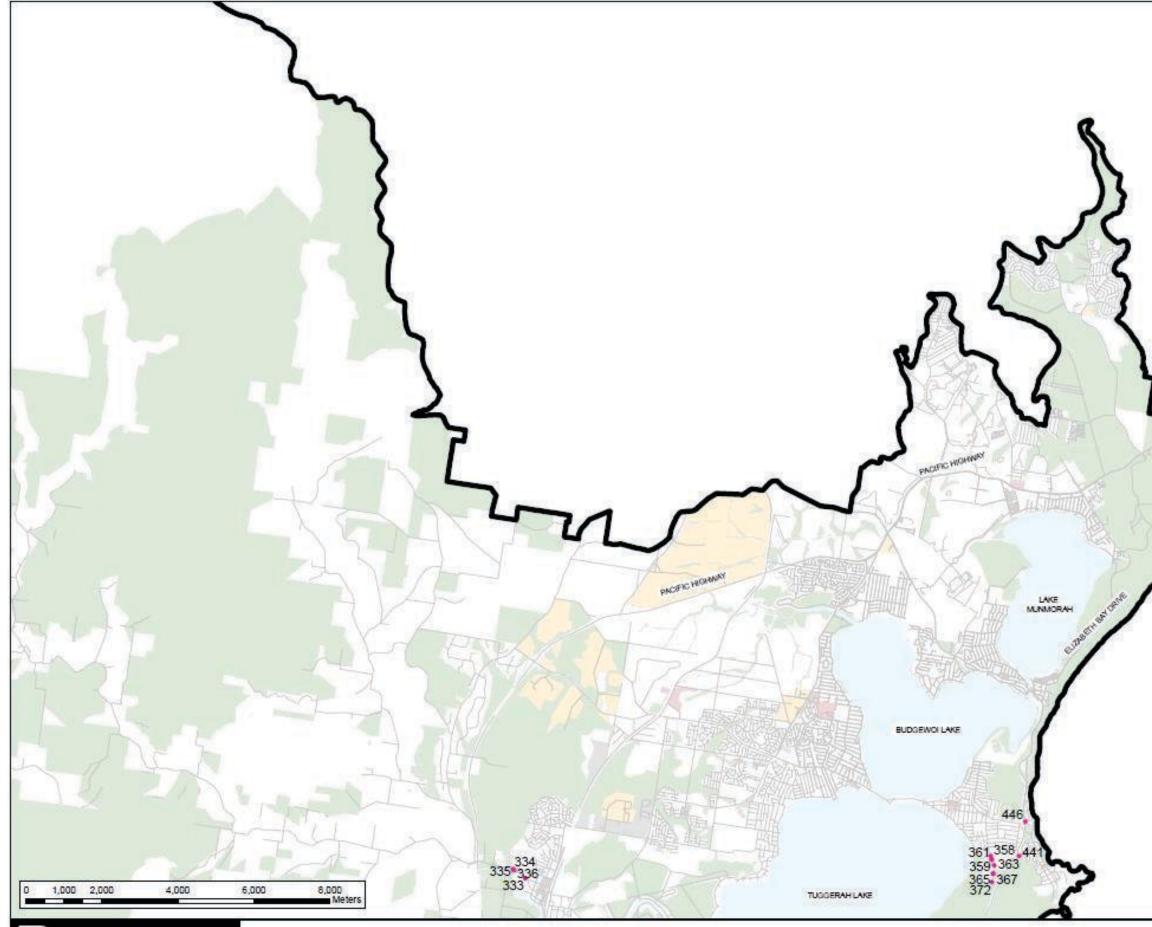
# AUDIT ISSUES Rectification of Existing Issues

Audit ID	Road Name	Suburb	Rectification Type: Maintenance	Rectification Type: Obstruction	Rectification Type: Crossing Point	Comments	Cost Maintenance	Cost Obstruction	Cost Kerb Ramp	Cost Other	Total Cost
591	THE ESPLANADE	ETTALONG BEACH	Maintenance	Pinch points (narrow path, walls, etc.)			\$0	\$10,000	s0	\$0	\$10,000
619	BLACKWALL RD	WOY WOY	Path condition (Impacting accessibility)			Damages reflector	\$400	\$0	\$0	\$0 \$0	\$400
620	BLACKWALL RD	WOY WOY	Path condition (Impacting accessibility)			Damaged reflector	\$400	\$0	\$0	\$0	\$400
630	RAILWAY CR	LISAROW	Vegetation				\$500	\$0	\$0	\$0	\$500
632	ENTERPRISE DR	FOUNTAINDALE		Pinch points (narrow path, walls, etc.)			\$0	\$10,000	\$0	\$0	\$10,000
633	ENTERPRISE DR	FOUNTAINDALE		Pinch points (narrow path, walls, etc.)			\$0	\$10,000	\$0	\$0	\$10,000
634	ENTERPRISE DR	FOUNTAINDALE		Pinch points (narrow path, walls, etc.)			\$0	\$10,000	\$0	\$0	\$10,000
640	DAVISTOWN RD	GREEN POINT	Vegetation	Pinch points (narrow path, walls, etc.)			\$500	\$10,000	\$0	\$0	\$10,500
641	AVOCA DR	PICKETTS VALLEY	Path condition (Impacting accessibility)	Pinch points (narrow path, walls, etc.)			\$400	\$10,000	\$0	\$0	\$10,400
642	AVOCA DR	AVOCA BEACH	Vegetation	Pinch points (narrow path, walls, etc.)			\$500	\$10,000	\$0	\$0	\$10,500
643	AVOCA DR	AVOCA BEACH		Pinch points (narrow path, walls, etc.)			\$0	\$10,000	\$0	\$0	\$10,000
644	AVOCA DR	AVOCA BEACH		Telegraph Pole			\$0	\$20,000	\$0	\$0	\$20,000
645	AVOCA DR	AVOCA BEACH		Pinch points (narrow path, walls, etc.)			\$0	\$10,000	\$0	\$0	\$10,000
647	AVOCA DR	PICKETTS VALLEY		Pinch points (narrow path, walls, etc.)			\$0	\$10,000	\$0	\$0	\$10,000
648	AVOCA DR	KINCUMBER		Pinch points (narrow path, walls, etc.)			\$0	\$10,000	\$0	\$0	\$10,000
649	AVOCA DR	KINCUMBER		Pinch points (narrow path, walls, etc.)			\$0	\$10,000	\$0	\$0	\$10,000
650	AVOCA DR	AVOCA BEACH		Pinch points (narrow path, walls, etc.)			\$0	\$10,000	\$0	\$0	\$10,000
651	AVOCA DR	AVOCA BEACH		Pinch points (narrow path, walls, etc.)			\$0	\$10,000	\$0	\$0	\$10,000
652	AVOCA DR	AVOCA BEACH		Pinch points (narrow path, walls, etc.)			\$0	\$10,000	\$0	\$0	\$10,000
654	AVOCA DR	KINCUMBER		Pinch points (narrow path, walls, etc.)			\$0	\$10,000	\$0	\$0	\$10,000
655	AVOCA DR	KINCUMBER		Pinch points (narrow path, walls, etc.)			\$0	\$10,000	\$0	\$0	\$10,000
656	AVOCA DR	KINCUMBER		Telegraph Pole			\$0	\$20,000	\$0	\$0	\$20,000
658	EMPIRE BAY DR	KINCUMBER		Pinch points (narrow path, walls, etc.)			\$0	\$10,000	\$0	\$0	\$10,000
659	EMPIRE BAY DR	BENSVILLE		Pinch points (narrow path, walls, etc.)			\$0	. ,	\$0	\$0	\$10,000
660	EMPIRE BAY DR	BENSVILLE		Pinch points (narrow path, walls, etc.)			\$0	\$10,000	\$0	\$0	\$10,000
661	MAITLAND BAY DR	BLACKWALL	Path condition (Impacting accessibility)		None	bike path on other side, no crossing	\$400	\$0	\$0	\$0	\$400
673	EMPIRE BAY DR	KINCUMBER SOUTH		Pinch points (narrow path, walls, etc.)			\$0	\$10,000	\$0	\$0	\$10,000
676	EMPIRE BAY DR	DALEYS POINT		Pinch points (narrow path, walls, etc.)			\$0	\$10,000	\$0	\$0	\$10,000



# Central Coast Bike Plan Audit Issues

N





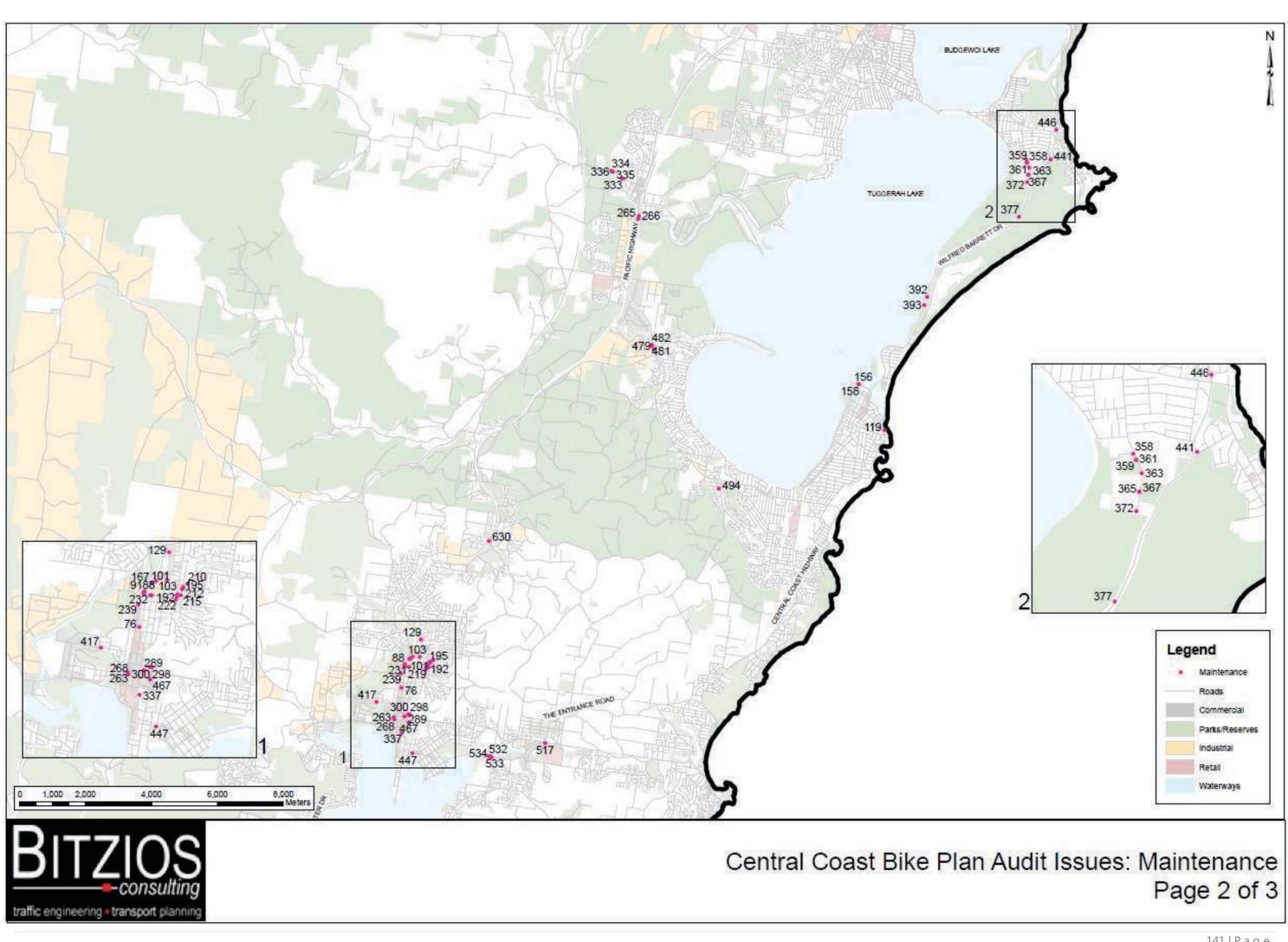
Central Coast Bike Plan Audit Issues: Maintenance

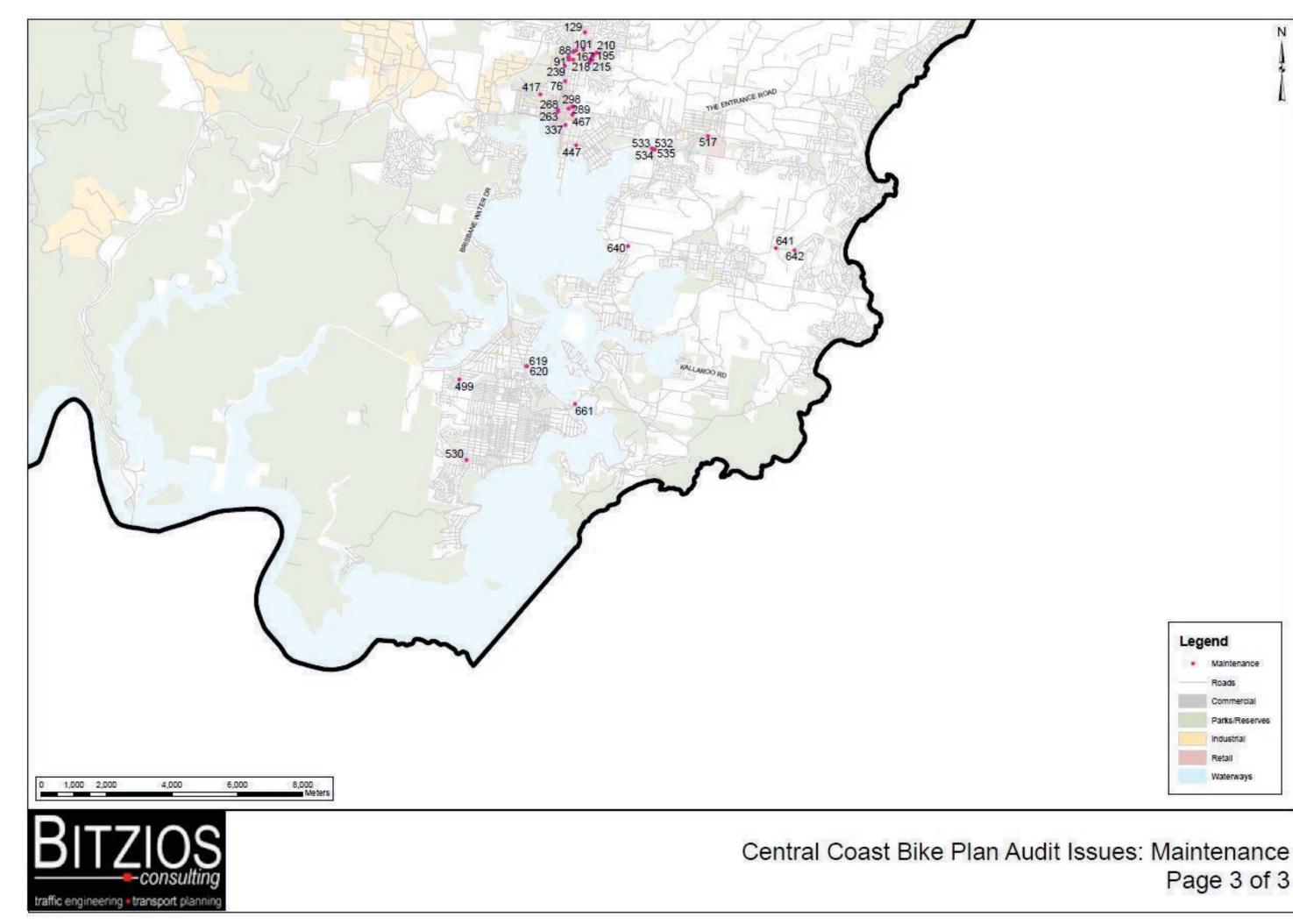
### udit Issues: Maintenance Page 1 of 3





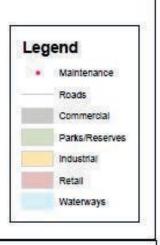




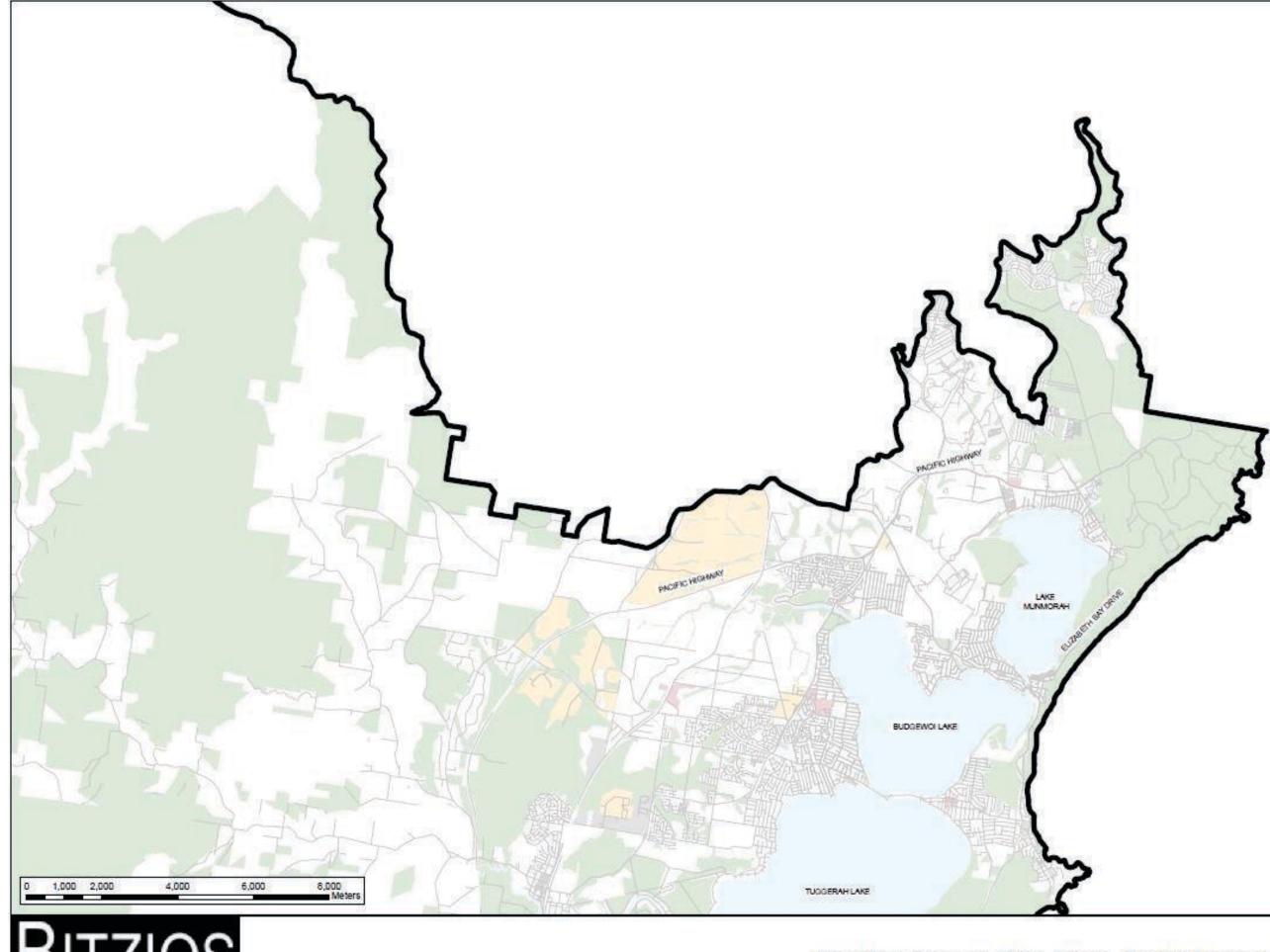




## Page 3 of 3

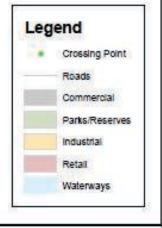


N

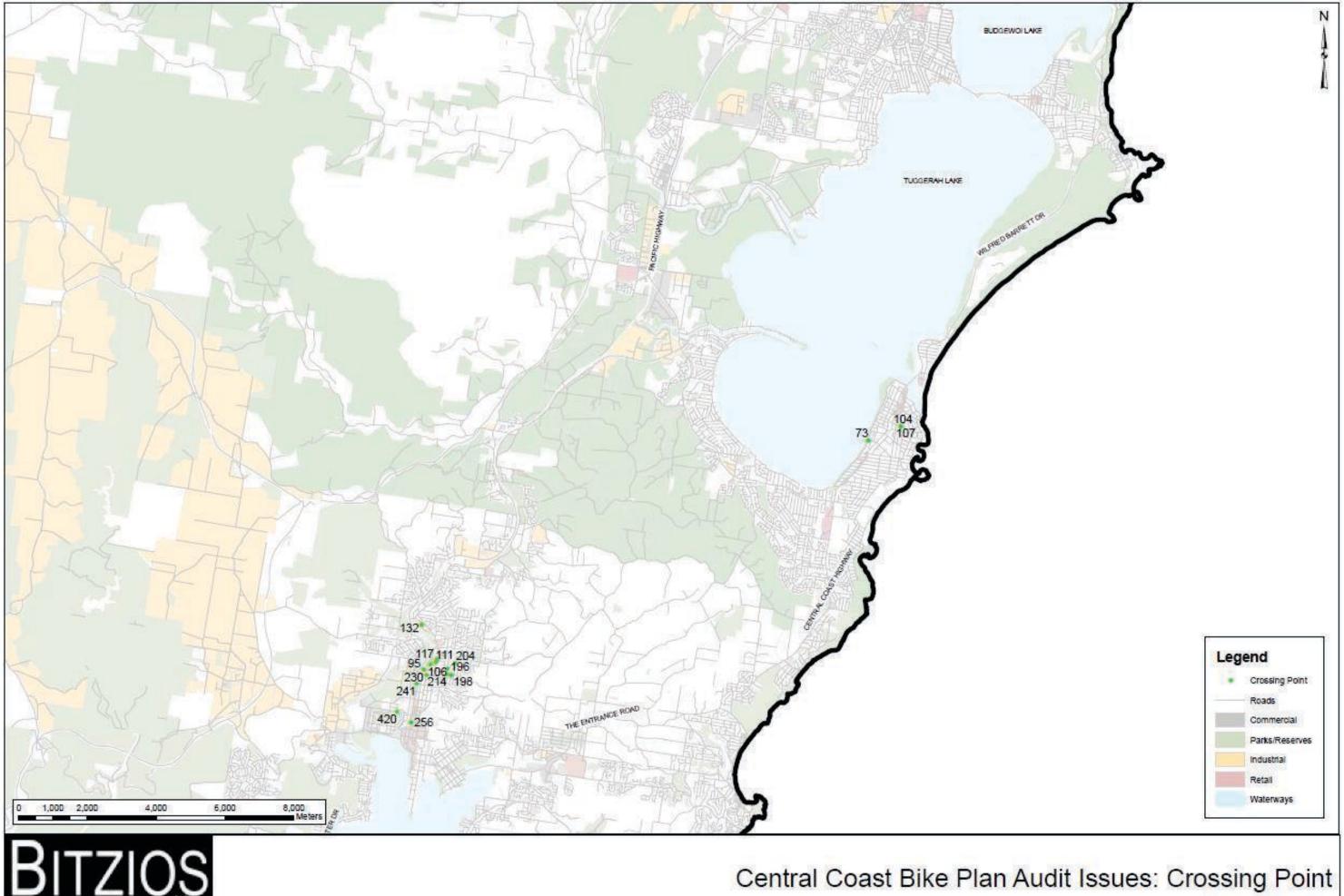


traffic engineering • transport planning

### Central Coast Bike Plan Audit Issues: Crossing Point Page 1 of 3

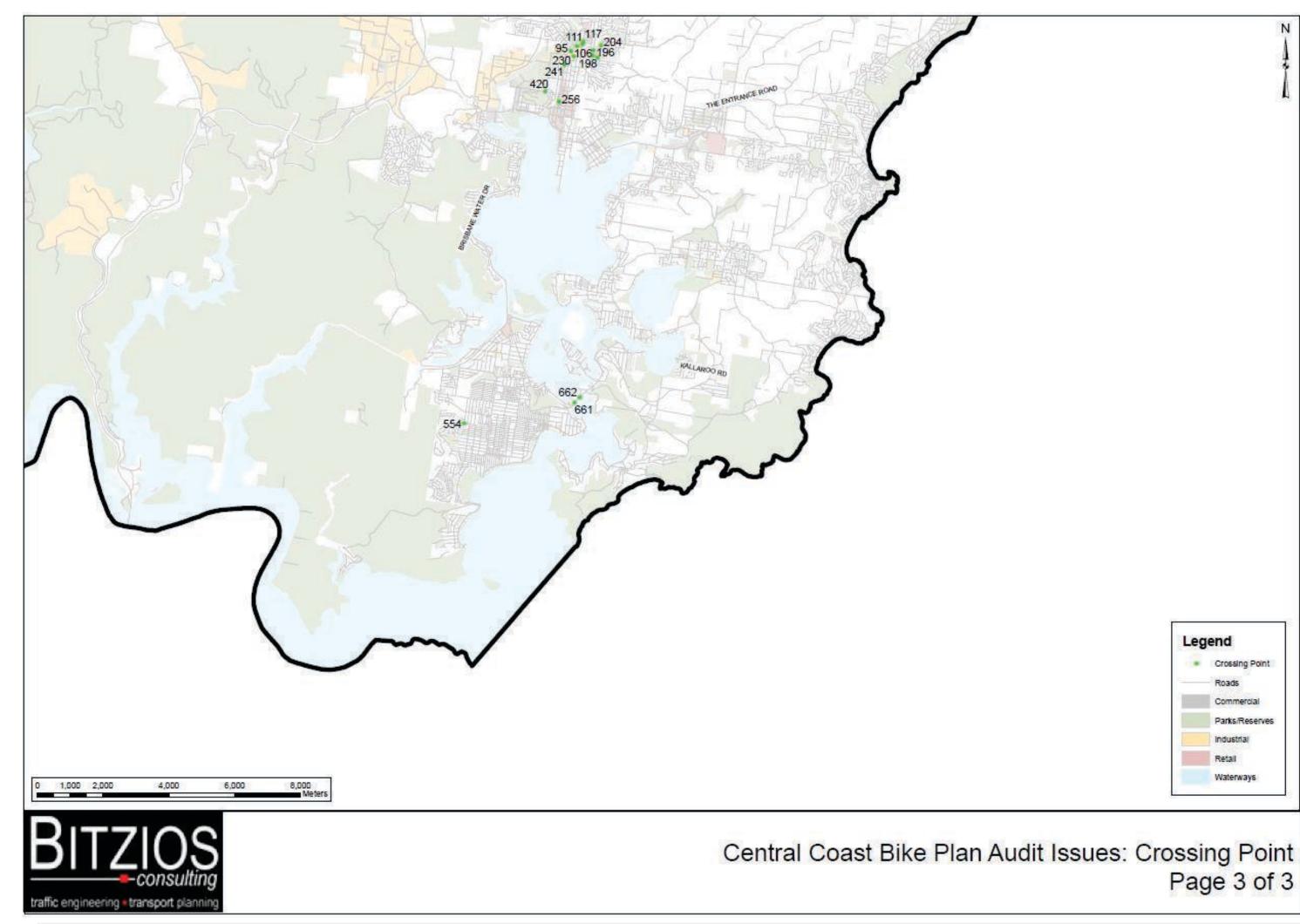






traffic engineering = transport planning

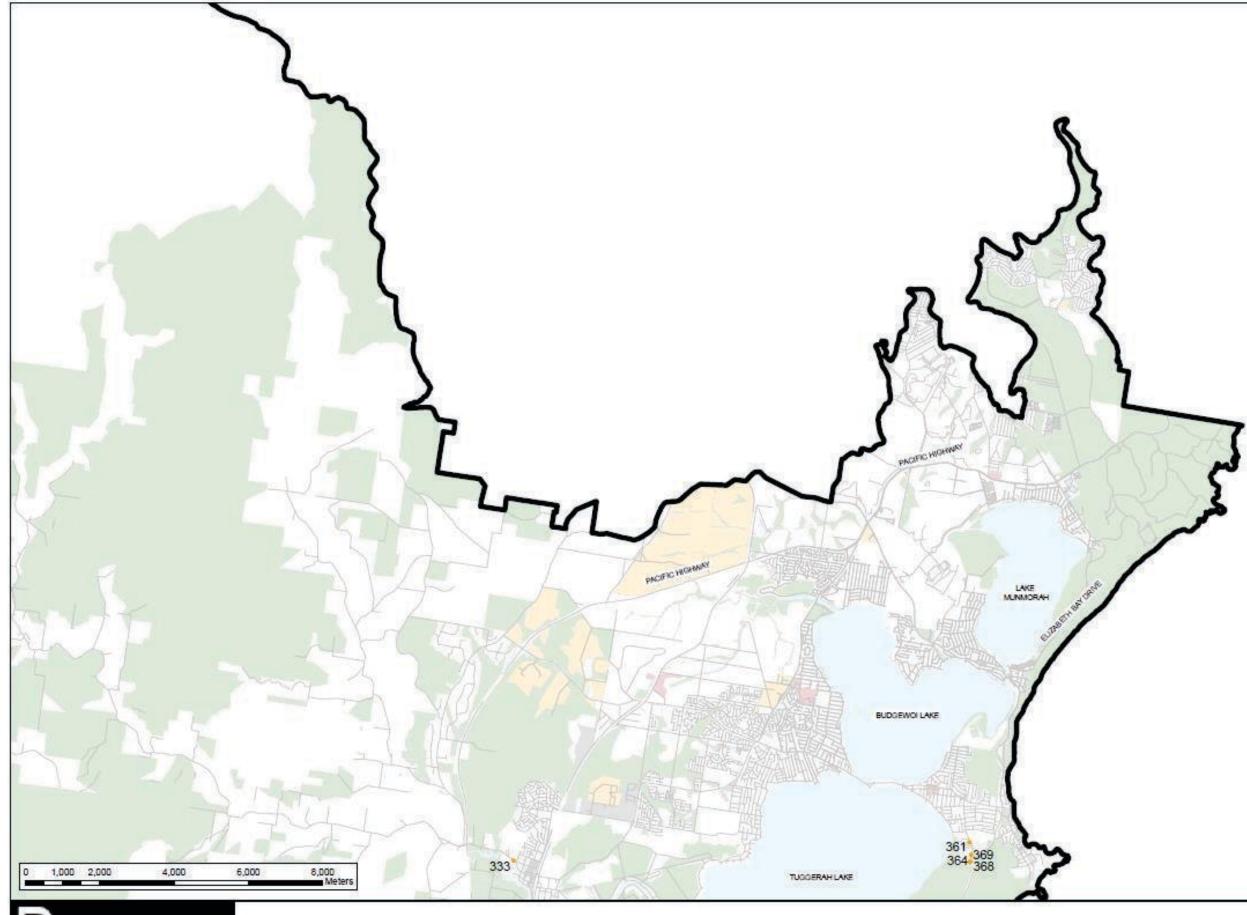
### dit Issues: Crossing Point Page 2 of 3



# Page 3 of 3



N



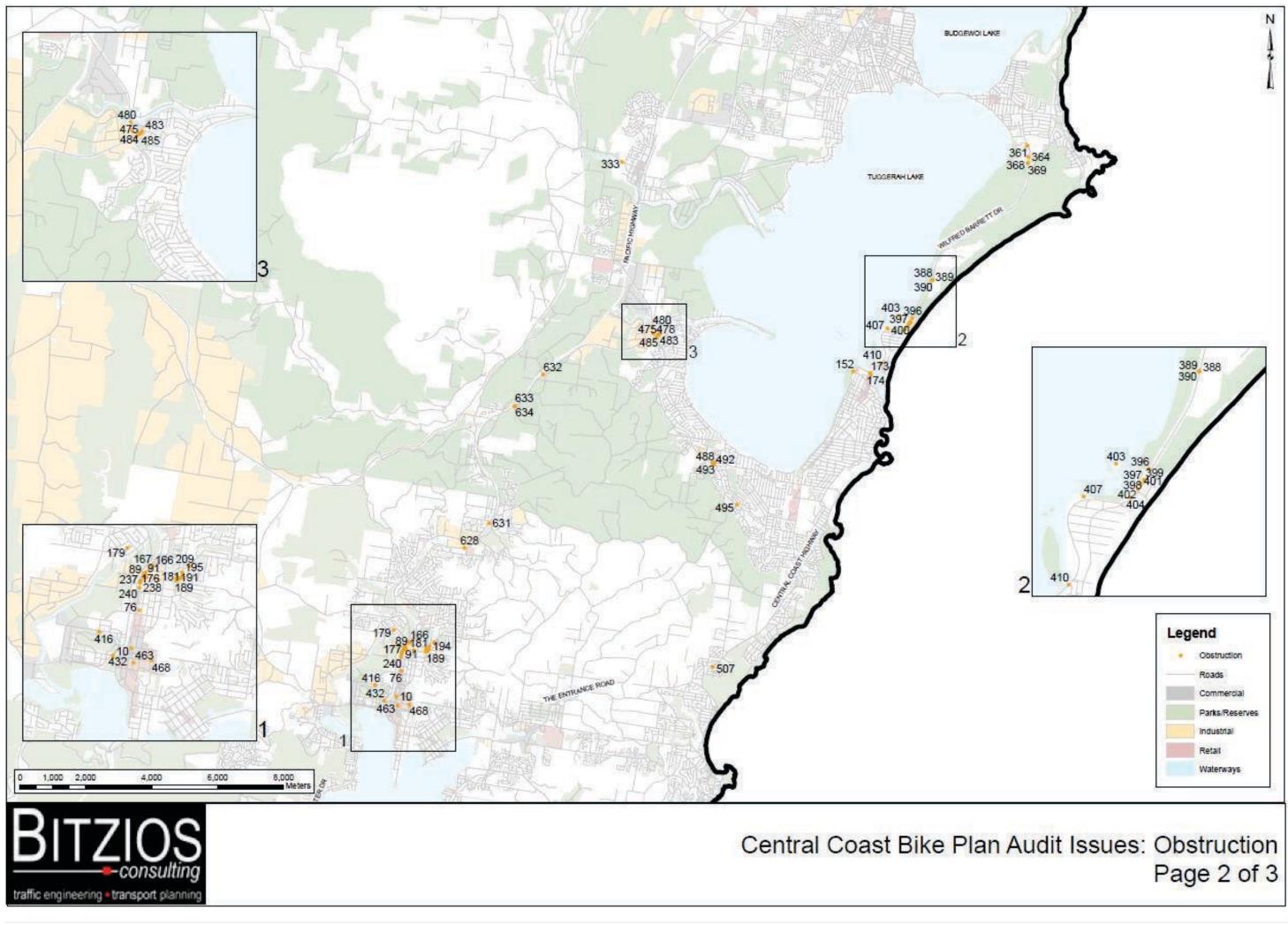


### Retail Waterways Central Coast Bike Plan Audit Issues: Obstructions Page 1 of 3

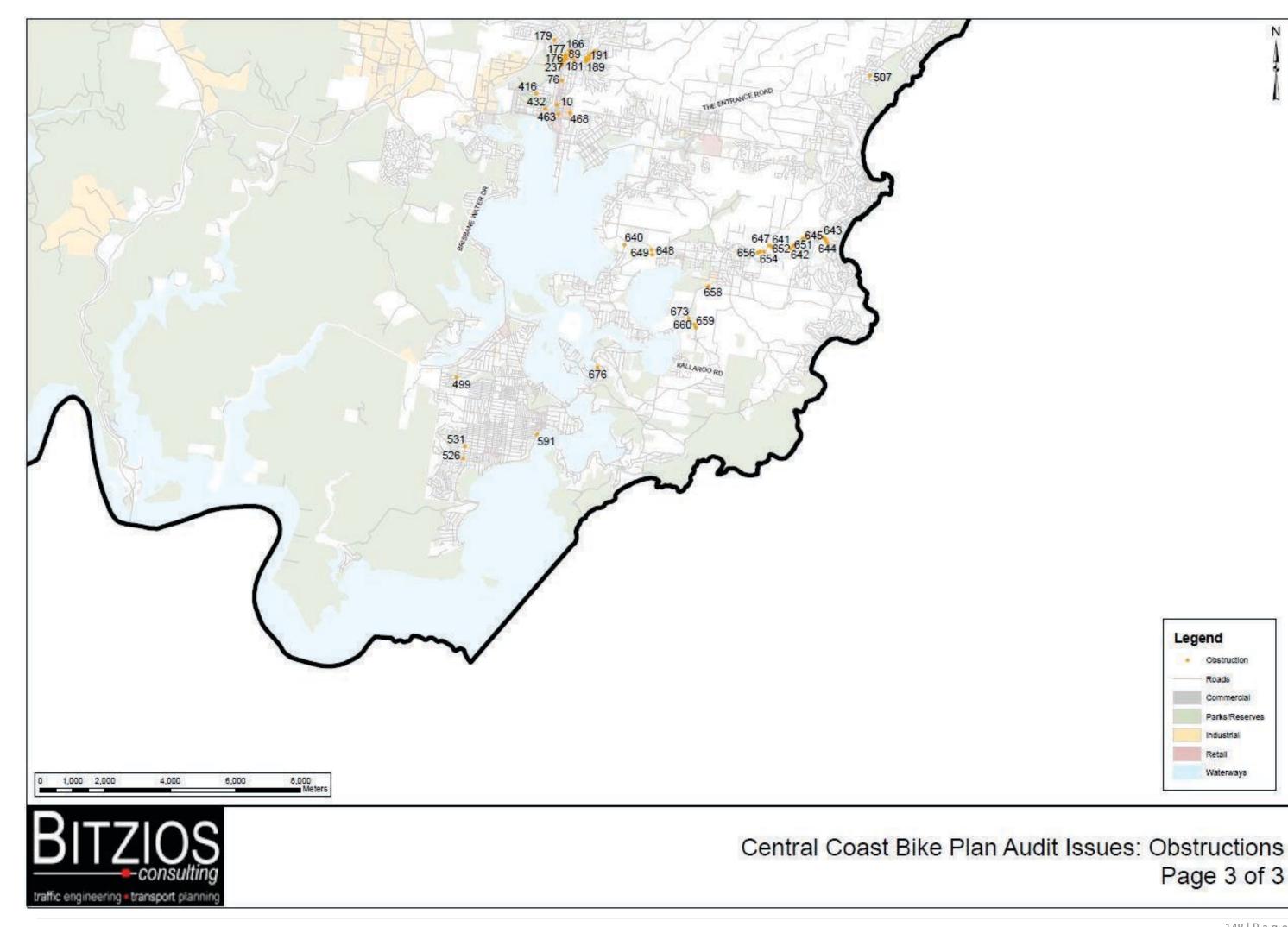
Legend

Obstruction Roads Commercial Parks/Reserves Industrial

N





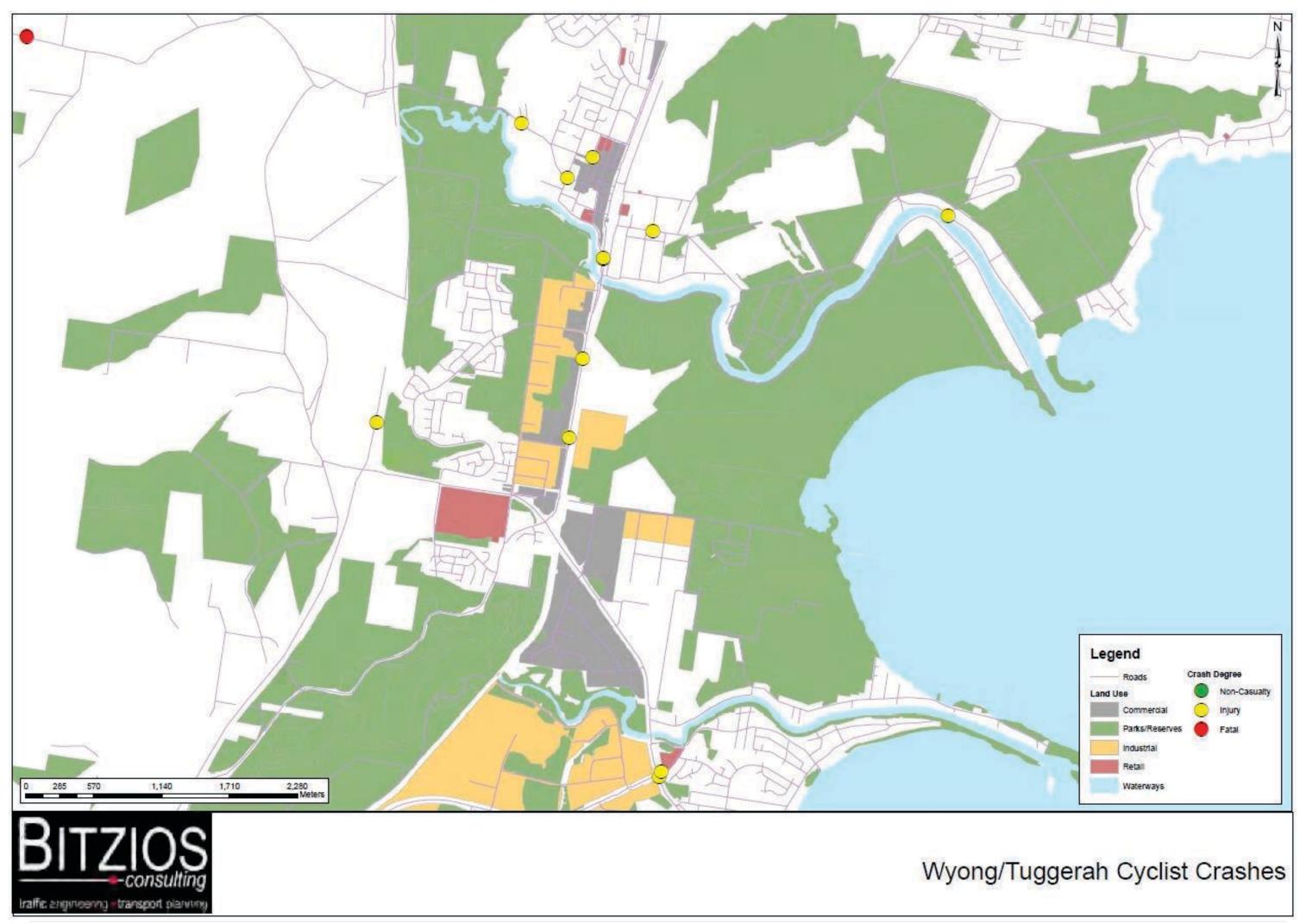


## Page 3 of 3

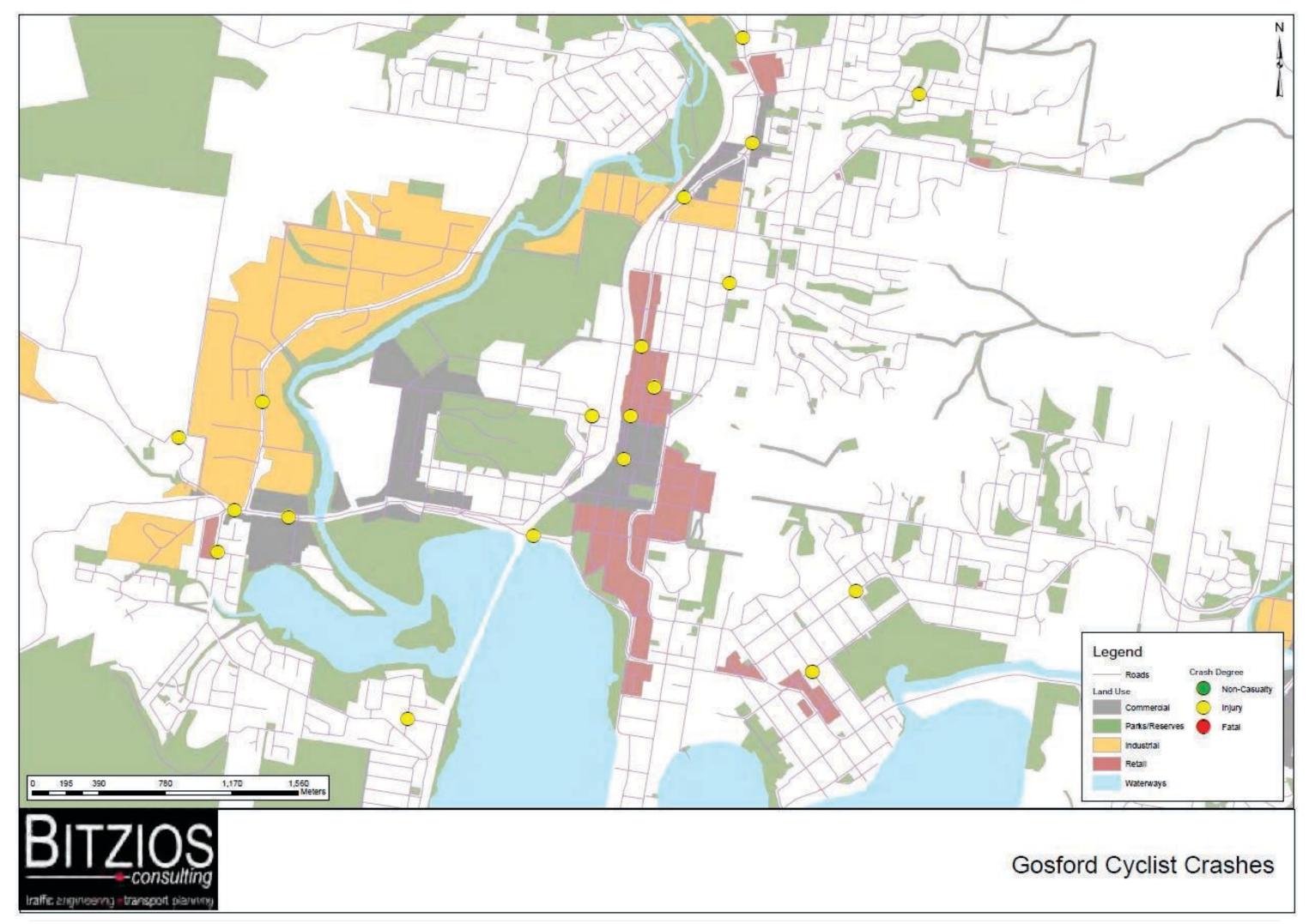


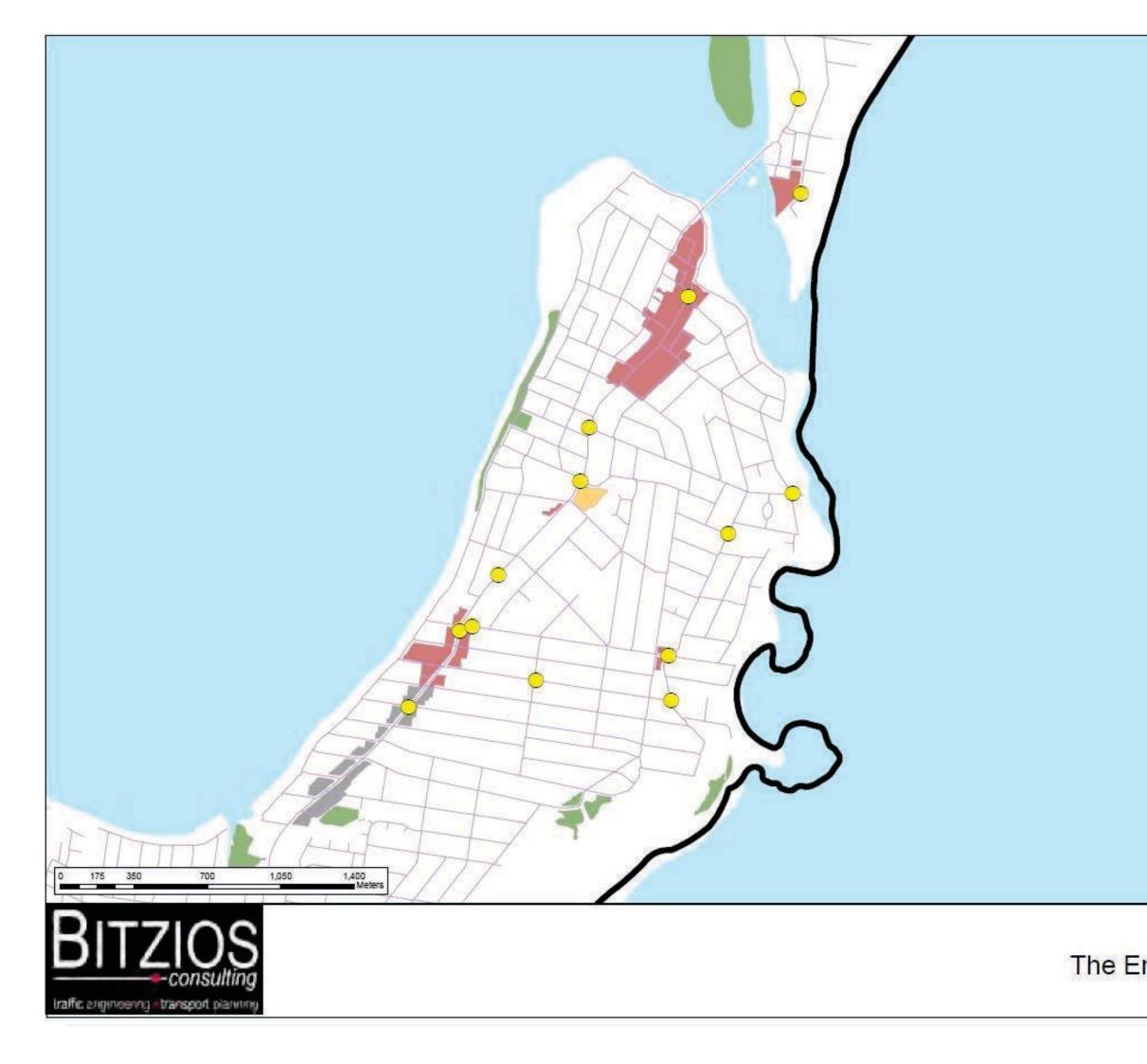


Appendix F: Cyclist crash maps for key centres

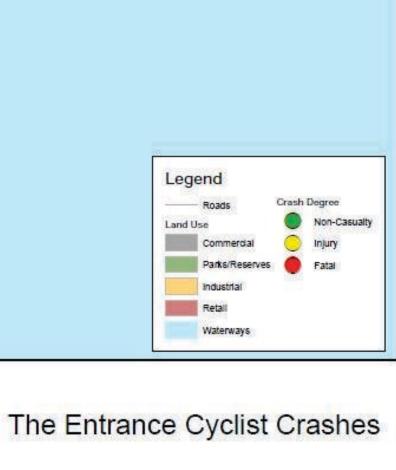




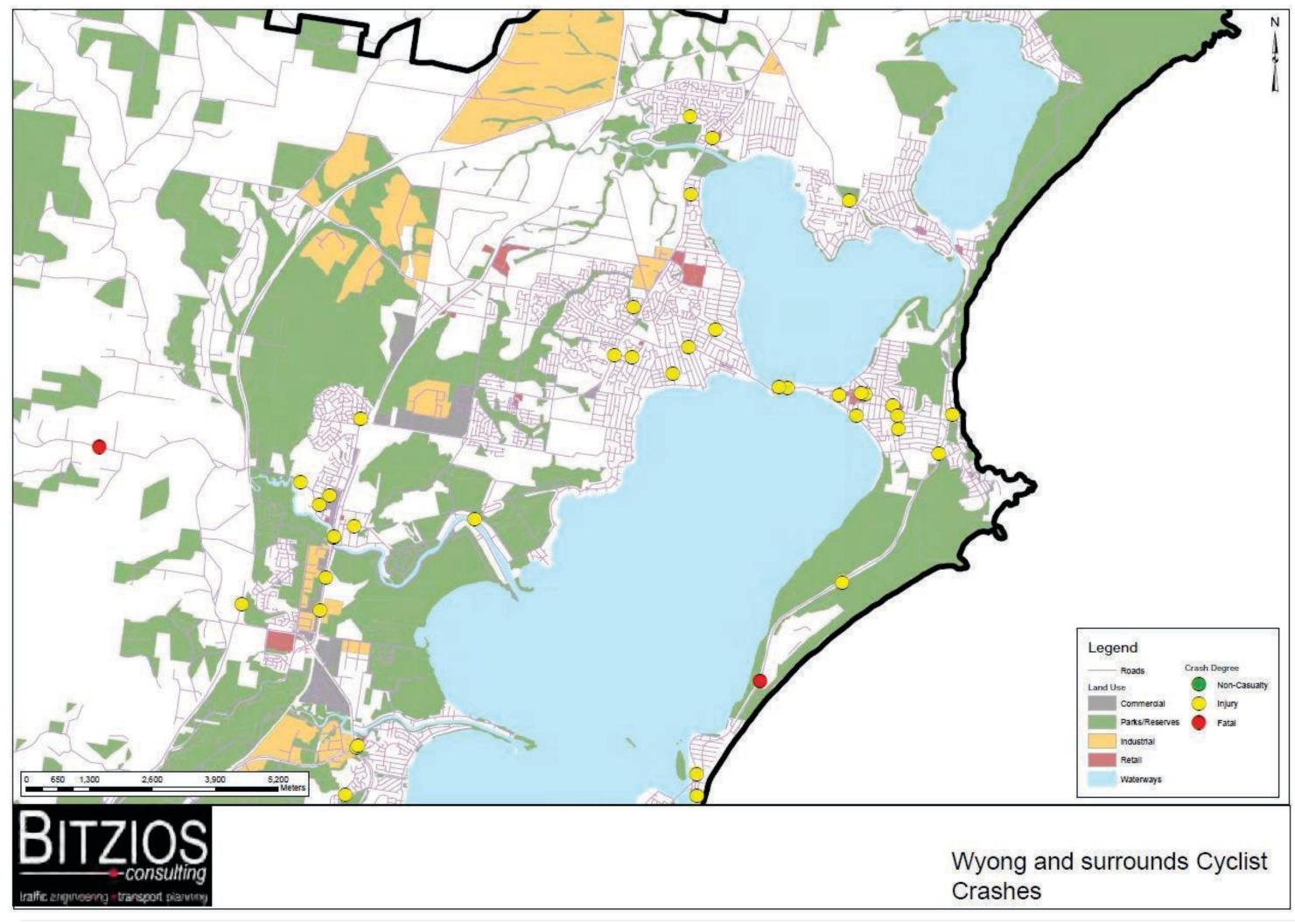






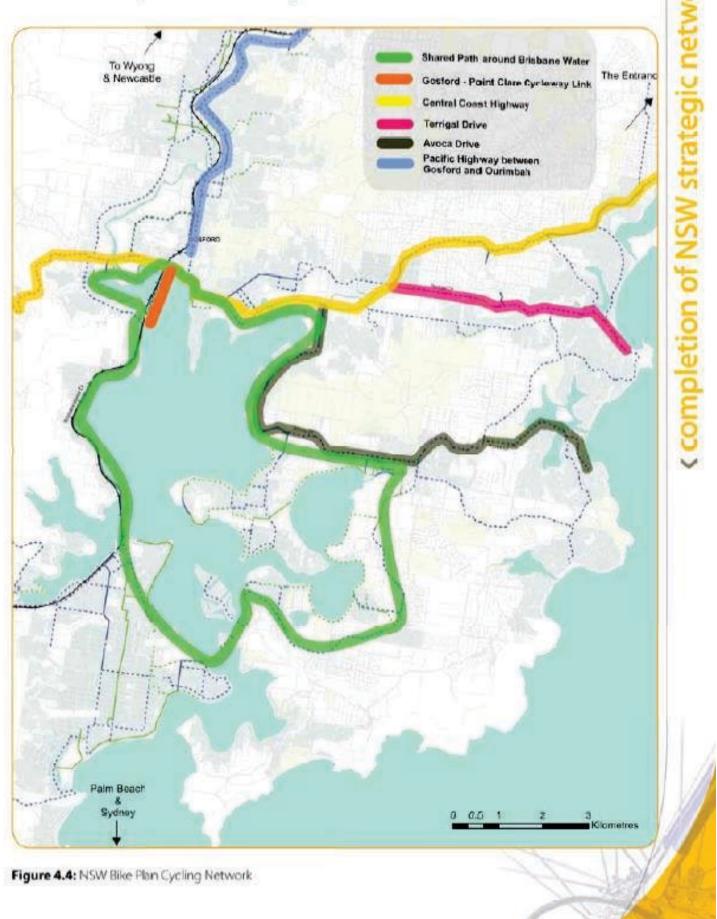






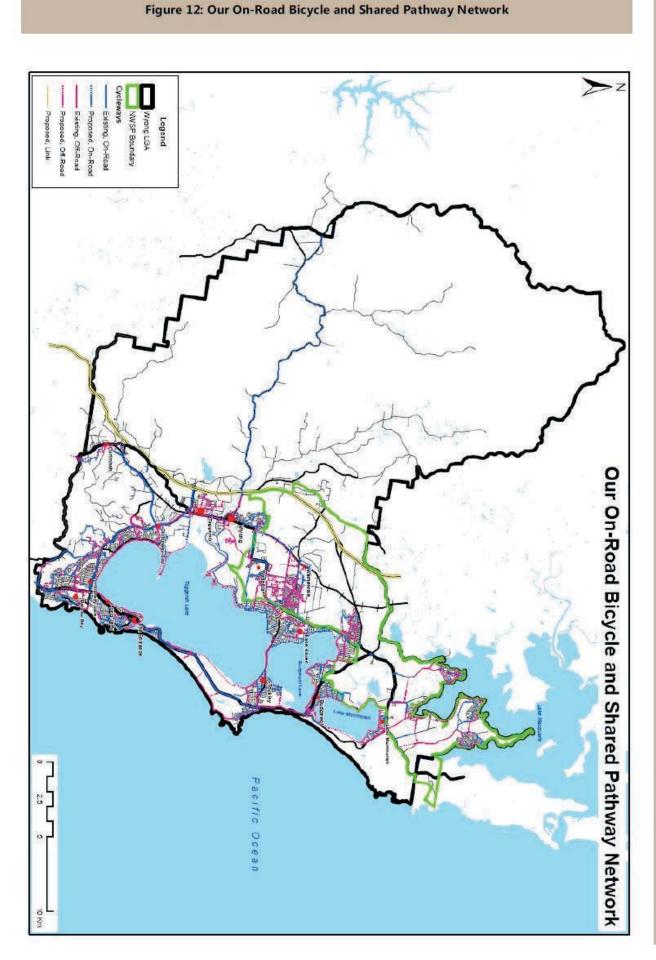
Appendix G: The Gosford Bike Strategy (2014) map

#### Proposed State Strategic Network - NSW Bike Plan 2010



28

Appendix H: Wyong Settlement Strategy (2014) map



Page 72