

FLYING-FOX CAMP MANAGEMENT STRATEGY

Central Coast

Flying-fox Management Strategy

April 2019 | Central Coast Council / NSW Department of Industry - Lands & Forestry





Prepared by Hunter Joint Organisation of Councils for Central Coast Council / NSW Department Industry - Lands & Forestry





Contact Details:

Hunter Councils Environment Division PO Box 3137 THORNTON NSW 2322

Phone: 02 4978 4020 Fax: 02 4966 0588

Email: envirodirector@huntercouncils.com.au

© Hunter Councils 2019 (Strategic Services Australia as legal agent)

Suggested Bibliographic Citation:

Central Coast Council (2019) Central Coast Flying-fox Management Strategy April 2019, Wyong, NSW

This project has been assisted by the New South Wales Government and supported by Local Government NSW.

Disclaimer

This document has been compiled in good faith, exercising all due care and attention. Strategic Services Australia does not accept responsibility for inaccurate or incomplete information. The basis of the document has been developed from the NSW Office of Environment and Heritage "Flying-fox Camp Management Plan Template 2016".

The Office of Environment and Heritage (OEH) has compiled this template in good faith, exercising all due care and attention. No representation is made about the accuracy, completeness or suitability of the information in this publication for any particular purpose. OEH shall not be liable for any damage which may occur to any person or organisation taking action or not on the basis of this publication. Readers should seek appropriate advice when applying the information to their specific needs.

All content in this publication is owned by OEH and is protected by Crown Copyright, unless credited otherwise. It is licensed under the Creative Commons Attribution 4.0 International (CC BY 4.0), subject to the exemptions contained in the licence. The legal code for the licence is available at Creative Commons.

OEH asserts the right to be attributed as author of the original material in the following manner:

© State of New South Wales and Office of Environment and Heritage 2019.

Acknowledgements

Larry Melican – Central Coast Council

Rochelle Lawson – Central Coast Council

Karen Douglas - Central Coast Council

Michael Smith - Central Coast Council

Peter Draper – NSW Department of Industry – Lands & Forestry

Pauline Dunne - Office of Environment & Heritage

Alan Keown - GIS Consultant

Peggy Eby - Ecologist

Narawan Williams - Ecologist

Eva Twarkowski – Hunter Joint Organisation of Councils

Ellen Saxon – Hunter Joint Organisation of Councils

Bradley Nolan – Hunter Joint Organisation of Councils

We acknowledge the involvement of the NSW Department of Industry – Lands & Forestry in the development of this Flying-fox Management Strategy, and the commitment of the Hunter Office in the implementation of relevant actions, as committed by Area Manager, Mr. Tim Deverell in his letter dated 13 February 2017.

We acknowledge the broader input received from Local Council Officers undertaking similar Flying Fox Camp Management Plans in the Hunter Region, as their efforts may have influenced the creation of this Flying-fox Management Strategy.

We acknowledge input by the NSW Office of Environment and Heritage, and consultants Ecosure, in developing the template on which this Flying-fox Management Strategy was based. Peggy Eby also provided advice which was included in the template.

Contents

E	xecuti	ive Summary	7
1	Ov	verview	8
	1.1	Purpose of the Strategy	8
	1.2	Objectives	9
	1.3	Roles and Responsibilities	10
	1.4	Flying-fox Species on the Central Coast	11
2	Fly	ring-Fox Camps of the Central Coast	12
	2.1	Watanobbi Flying-Fox Camp and Surrounds	12
	2.2	Wyoming / Wingello Creek Flying-fox Camp and Surrounds	20
	2.3	North Avoca Flying-fox Camp and Surrounds	28
	2.4	Everglades Wetlands Flying-fox Camp and Surrounds	39
	2.5	Historic Camps in the Central Coast LGA	47
	2.6	Potential New Camps in the Central Coast LGA (or Unknown Existing Camps)	47
3	Со	ontext	48
	3.1	Flying-fox Ecology, Threats and Human Health Considerations	48
	3.2	Flying-fox Population Statistics	51
	3.3	Legislative and Regulatory Context	52
	3.4	Regional Context	53
4	Со	mmunity Consultation	58
	4.1	Methods	58
	4.2	Stakeholders / Interest Groups	59
5	Ma	anagement Opportunities	60
	5.1	Management Approach by Central Coast Council	60
	5.2	Analysis of Camp Management Options	61
	5.3	Strategic Management Actions	68
6	lm	pact Assessment	73
7	Eva	aluation and Review	75
	7.1	Triggers for Strategy Review	75
	7.2	Approval Processes	75
8	Str	rategy Administration	76
	8.1	Monitoring and Access	76
	8.2	Communication	76
	8.3	Funding Commitment	76
9	Re	ferences and Additional Resources	77

Appendix 1: Flying-fox Species Profiles	81
Appendix 2: Rapid Vegetation Assessment	85
Appendix 3: Human and Animal Health	88
Appendix 4: Summary of Key Legislation	91
Appendix 5: Camp Management Options	96
Appendix 6: Management Controls and Guidelines	104
Appendix 7: Example Flying-fox Rescue Protocol	112

Acronyms and Abbreviations

ABLV Australian bat lyssavirus

BFF Black Flying-fox (Pteropus alecto)

BC Act Biodiversity Conservation Act 2016

DI - Lands & Forestry

Į.

Department of Industry – Lands & Forestry (NSW)

DoE Commonwealth Department of the Environment

DPI Department of Primary Industries (NSW)

EP&A Act Environmental Planning and Assessment Act 1979 (NSW)

EPA Environment Protection Authority (NSW)

EPBC Act Environment Protection and Biodiversity Conservation Act 1999 (Commonwealth)

GHFF Grey-headed Flying-fox (Pteropus poliocephalus)

the Guideline Referral Guideline for Management Actions in Grey-headed and Spectacled Flying-fox

Camps 2015 (Commonwealth)

HeV Hendra virus

LGA local government area

LGNSW Local Government NSW

LRFF Little Red Flying-fox (Pteropus scapulatus)

MNES Matters of National Environmental Significance

NPW Act National Parks and Wildlife Act 1974 (NSW)

NPWS National Parks and Wildlife Service (NSW)

OEH Office of Environment and Heritage (NSW)

PEPs Protection of the Environment Policies

POEO Act Protection of the Environment Operations Act 1997 (NSW)

the Policy Flying-fox Camp Management Policy 2015 (NSW)

SEPPs State Environmental Planning Policies

SIS species impact statement

TEC threatened ecological community

Executive Summary

The Central Coast region is fortunate to be an important part of the home range of three Flying-fox species (also known as mega bats or fruit bats). These animals are a critical component of the rich biodiversity of the area as they are pollinators for a stunning range of native plants and disperse seeds over many kilometres.

As part of the Central Coast Council's commitment to value and protect the environment and the ecosystems that comprise local and regional biodiversity, this Flying-fox Management Strategy has been prepared to guide the management of the species on Council and other land.

There are currently four known active Flying-fox 'camps' (or roosting areas) in the Central Coast LGA. Camps at Watanobbi, Everglades and Wingello Creek are located on Council land. The North Avoca Camp is largely located on a Crown Reserve managed by Department of Industry – Lands & Forestry, although overflow from this Camp moves onto both private and Council land.

Highly mobile fauna such as Flying-foxes cannot be contained in reserves or onto specific land tenures, therefore, a strategic plan for their management must be a collaboration with various government land managers. Consequently, the Department of Industry – Lands & Forestry has partnered with Council in the preparation of the Strategy. Community consultation about available management options is an on-going responsibility of Council to the residents of the Central Coast.

Document Note

The NSW Office of Environment & Heritage is working closely with the Councils of the Hunter and Central Coast Region to develop a Hunter & Central Coast Regional Flying-fox Management Strategy that will seek to provide a regional management context that supports individual Camp Management Plans, and provide greater coordination of resources.

Updated foraging models (from those created for the 2013 *Grey-headed Flying-fox Management Strategy for the Lower Hunter*) will be included in the Hunter & Central Coast Regional Flying-fox Management Strategy (expected to be completed in the latter half of 2017) and may therefore supersede the information provided in Section 3.1.

1 Overview

1.1 Purpose of the Strategy

The Central Coast Flying-fox Management Strategy has been compiled by Hunter Joint Organisation of Councils, utilising the NSW Office of Environment and Heritage's Flying-fox Camp Management Plan Template (OEH 2015a) and input from other NSW councils, the Department of Industry – Lands & Forestry (DI - Lands & Forestry) and the Office of Environment and Heritage (OEH).

While the Central Coast Flying-fox Management Strategy has a local focus, collaboration with Hunter Councils Environment Division, OEH and DI - Lands & Forestry is acknowledging that Flying-fox colonies on the Central Coast are part of a broad regional population of three species that extends from South Australia and Victoria to the northern parts of Queensland, Northern Territory and Western Australia. Movement of individuals between camps and even further afield is known to occur, however the factors that influence their movement is not yet well understood.

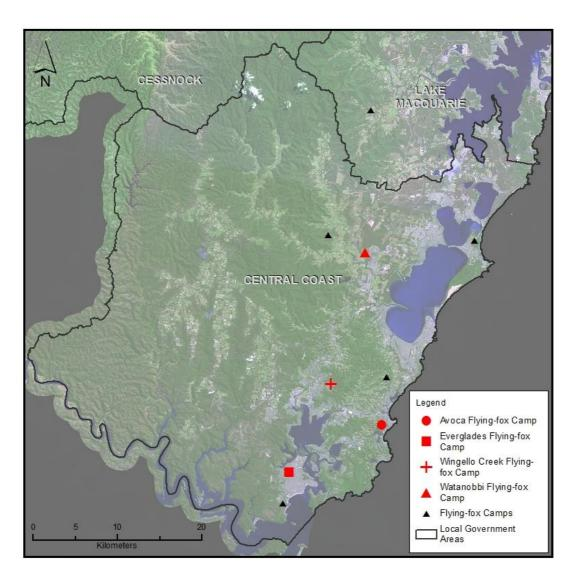
The purpose of this Strategy is to plan for appropriate management actions in accordance with the *Flying-fox Camp Management Policy* (OEH 2015b). This Strategy will enable appropriate land management as per NSW legislation to reduce impacts of Flying-fox camps on Central Coast residents.

As an enduring Strategy, it addresses the known camps, which are currently not causing significant community concern, but will also be applicable in the event of a dramatic increase in the Flying-fox population within the Central Coast Local Government Area (LGA).

This Strategy has been developed as part of a Hunter Regional Project that has developed specific Flying-fox camp management plans for Cessnock City Council, Mid Coast Council, Muswellbrook Council, Singleton Council, Port Stephens Council and Upper Hunter Shire Council. Participating in this project has enabled strong alignment with the actions of other Councils and the creation of active working relationships with these Councils. If a management action undertaken in one jurisdiction affects the roosting behaviour or Flying-foxes, a network of land management / ecology specialists can notify neighbouring Councils of a possible increase in Flying-fox numbers. In addition, Lake Macquarie City Council has recently developed a Camp Management Plan for the Blackalls Park Flying-fox Camp, utilising the State template and processes, and are participating in a regional Flying-fox community education project with all other councils of the region. Central Coast residents can be confident that the actions and information in the Strategy are closely aligned with other NSW councils and current best practice as established by OEH.

There are eight Flying-fox camps known to exist in the LGA (see Map 1), with four of these camps accommodating animals in the past four years. Specific details on the currently occupied sites are provided in this Strategy, but it is noted if any of the historic camps are re-occupied, or new camps are created, they would be managed as per the direction given in this Strategy.

8



Map 1: Flying-fox Camps in the Central Coast LGA (April 2019)

1.2 Objectives

The Central Coast Flying-fox Management Strategy is an initiative of Central Coast Council (Council) taken on behalf of all land managers of existing camps (including NSW Department of Industry – Lands (DI - Lands & Forestry)).

The Strategy has been developed to provide Council and DI - Lands & Forestry a clear framework for the management of Flying-fox camps in the LGA.

The objectives of this Strategy are to:

- minimise impacts to the community, while conserving Flying-foxes and their habitat; and
- enable land managers and other stakeholders to use a range of suitable management responses to sustainably manage the Flying-fox population.

The Strategy provides details on camp sites, Flying-fox species, community engagement and agreed management actions designed to achieve the above-stated objectives.

The objectives of the Strategy are consistent with the *Flying-fox Camp Management Policy* (OEH 2015b).

1.3 Roles and Responsibilities

There are a number of land managers and organisations responsible for the management of Flying-fox species and the four active Flying-fox camps in the Central Coast LGA.

1.3.1 NSW Office of Environment and Heritage

The Office of Environment and Heritage (OEH) is responsible for administering the *Biodiversity Conservation Act 2016*, and for ensuring the impact of any action affecting threatened species is properly assessed. The Grey-headed Flying-fox is a threatened species as listed under the BC Act. Any applications to disrupt a Flying-fox roosting site (camp) would be assessed by OEH Regional Operations Group Hunter Central Coast (ROG-HCC), Planning and Ecosystems and Threatened Species teams.

1.3.2 NSW Department of Industry - Lands

Some Crown land within the LGA is managed by the NSW Department of Industry – Lands. DI - Lands & Forestry is the primary land manager at the North Avoca Flying-fox Camp and subsequently final decisions about how to manage this site are the responsibility of this Department.

1.3.3 Central Coast Council

The Central Coast Council is the primary land owner responsible for managing the Watanobbi and Wingello Creek Camp sites and subsequently final decisions about how to manage these sites are Council's responsibility. As the representative organisation of the local community, the Central Coast Council plays an active role in developing management actions for all known camp sites.

1.3.4 Private Land Owners

Where Flying-fox camps are located on private property, the land holders are required to protect the Flying-foxes and their habitat in the same way that Councils and State agencies are. It is hoped that this Strategy will assist private land owner's understanding of appropriate management activities and the approvals required for undertaking these activities. The Camp sites of Everglades and North Avoca may include private property.

1.4 Flying-fox Species on the Central Coast

There are three species that comprise the regional Flying-fox population (see Table 1). This Strategy refers to all three species, except when specifically addressing the threatened species, the Greyheaded Flying-fox. More information about the species can be found in Appendix 1: Flying-fox Species Profiles.

Table 1: Flying-fox species occurring on the Central Coast

Species name	Range and photo	Status
Black Flying-fox (Pteropus alecto)		Protected under <i>Biodiversity</i> Conservation Act 2016
Grey-headed Flying-fox (Pteropus poliocephalus)	Carry A	Listed as Vulnerable under Environment Protection & Biodiversity Conservation Act 1999 and Biodiversity Conservation Act 2016
Little Red flying- fox (Pteropus scapulatus)		Protected under <i>Biodiversity</i> Conservation Act 2016

2 Flying-Fox Camps of the Central Coast

Flying-foxes are wild animals and highly dynamic in their migratory movements, search for food and selection process for suitable roosting areas. There is very little understanding on how or why Flying-foxes select certain roosting areas, but recent research suggests that food shortages, and proximity to secure food sources and human settlements are significant factors. The number and size of Flying-fox camps is constantly changing throughout NSW, and it is likely that more changes to camps will occur in the coming years.

Council is aware of a total of eight Flying-fox camps in the LGA (of which only four have had recent occupancy). The camps are identified as follows:

- Watanobbi (last known occupancy 2017)
- Wyoming / Wingello Creek (last known occupancy 2017)
- North Avoca (last known occupancy 2017)
- Everglades (last known occupancy 2017)
- Toukley (last known occupancy 1999)
- Jilliby (last known occupancy 2001)
- Matcham (last known occupancy 2002)
- Umina (last known occupancy 2013 only 50 individuals)

Following is specific information on the currently occupied camps within the Central Coast LGA.

2.1 Watanobbi Flying-Fox Camp and Surrounds

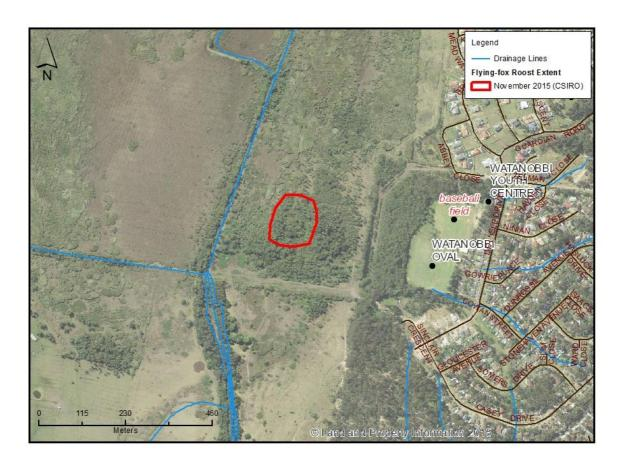
The Watanobbi Flying-fox Camp is located within a wetland complex associated with Porter's Creek. The reserve covers an area of several hundred hectares and spans a number of land tenures.

The Flying-fox Camp is located on 1.5 ha of Council-managed land (zoned E2 Environmental Conservation) inside the larger reserve complex. The Camp is located approximately 400 m from the nearest residential development and approximately the same distance from Watanobbi Oval (see Map 2), and is well protected by surrounding dense vegetation and a series of small drainage lines.

The Camp can be accessed by foot or 4WD via an old unsealed disused road at the end of Sinclair Street. There is no formal public access to the reserve or formal walking tracks throughout the reserve.

Porter's Creek runs through the middle of the reserve. The western side of the Creek was used extensively for dairy grazing which resulted in clearing of natural vegetation and channelisation of the wetland. Exotic grasses, annuals and perennials now dominate the area. The vegetation on the eastern side of Porter's Creek also contains widespread and isolated patches of noxious and environmental weeds.

The size and location of the Flying-fox camp has changed over time. Map 2 shows the location as at 2015 (the date of the last CSIRO census data).



Map 2: Watanobbi Flying-fox Camp in the Porter's Creek wetland complex

2.1.1 Vegetation Communities

Two main vegetation communities occur within the south-eastern corner of the reserve which provides suitable roosting habitat:

- Estuarine Swamp Oak Forest EEC Equivalent: Swamp Oak Floodplain Forest, which is dominated by *Casuarina glauca/Melaleuca ericifolia, Melaleuca stypheloides/ Phragmities australis, Juncus krausii; Baumea juncea; Sporobolus virginicus, Gahnia clarkei, Samolus repens* (Source: Wyong 2016).
- Floodplain Wet Heath- Banksia oblongifolia, Leptospermum polygalifolium, Melaleuca nodosa, Banksia aemula, Melaleuca seiberi, Leptospermum juniperinum, Aotus ericoides, Leptocarpus tenax, Schoenus brevifolius. (Wyong 2016).

The Flying Fox colony predominantly favours the Swamp Oak Floodplain Forest. The site contains widespread and isolated pockets of noxious and environmental weeds including Camphor Laurel, Blackberry, Lantana and Small-leaf Privet (in some areas Small-Leafed Privet has almost completely displaced native vegetation). A Rapid Flora Survey was undertaken on 15 November 2016 and recorded the most common species present within the active Camp and is included in Appendix 2: Rapid Vegetation Assessment.



Photograph 1: Regenerating Floodplain Wet Heath, on western outskirts of the Flying Fox Camp

2.1.2 Flying-fox Habitat

Roosting Areas

Grey-headed Flying-foxes were recently observed roosting in Swamp Oak (Casuarina glauca), Camphor Laurel and Swamp Mahogany (Eucalyptus robusta). Given the size and available roosting habitat, this site has the ability to house many more animals than have been recorded on site to date.

Foraging Areas

The number of flying-foxes present in a camp is primarily driven by the amount and quality of food available in the local area, relative to that available within migration distance (Tidemann 1999; Eby 1991; Roberts et al 2012). Flying-foxes typically feed within 20 km of their roost (Tidemann 1999), and digital maps of feeding habitat for Grey-headed Flying-foxes have been used to summarise feeding resources within 20 km of the Watanobbi camp (Eby and Law 2008).

Approximately 56% of land within 20 km of the site is covered by native forests and woodlands, in patches ranging in size from small remnants to extensive tracts in state forests and conservation reserves. Nearly 5% of native vegetation is warm temperate rainforest containing sparsely-distributed trees and vines that produce fruits known to be consumed by flying-foxes. A further 15% comprises moist forests with rainforest canopy and emergent Turpentine and Sydney Blue Gum. Rainforest fruits produced in these habitats provide consistent food for flying-foxes during late summer and autumn.

Nearly 90% of forested land within 20 km of the Watanobbi camp contains flowering trees visited by the animals. This resource includes extensive tracts of wet sclerophyll forests dominated by Turpentine, Sydney Blue Gum, Mountain Blue Gum, White Mahogany and Blackbutt. In total, 23 species of trees in the flower diet of Grey-headed flying-foxes occur within feeding range of the Watanobbi camp, 19 of these occur in >1% of native vegetation by area (see Table 2). They vary considerably in the amount of nectar they secrete, the frequency and duration of flowering, their seasonal flowering schedules and their area of distribution. Interactions between these characteristics determine the influence they have on the size of the population of animals roosting at Watanobbi. The majority have highly restricted distributions and are likely to have a minor influence on the number of flying-foxes feeding in the area. Six widespread and highly productive species are likely to have a substantial influence (see Table 2).

The majority of influential diet species flower during summer and autumn. The size of the flying-fox population should fluctuate considerably during these months in relation to nectar abundance. Substantial flowering of Blue Gums or Blackbutt should attract relatively large numbers of flying-foxes; and the size of the population is likely to peak during mass flowering of Red Bloodwood or Spotted Gum. In years when the widely-distributed Turpentine flowers well, the period during which the camp is occupied is likely to extend into spring. Native vegetation in the area is unlikely to support populations from late May through August due to the highly-restricted distribution of diet plants that flower in those months. Nonetheless, it is possible for small over-wintering populations to be supported by urban plantings, particularly in years of wide-spread food scarcity in native forests.

Table 2: Characteristics of flowering trees in the diet of the Grey-headed Flying-fox that occur within 20 km of the Watanobbi Camp. Nectar abundance is scored in 4 categories from 0 to 1; the approximate frequency of flowering is also scored in 4 categories relating to % of years; duration of flowering is scored in months. Species likely to play a significant role in determining the number of flying-foxes present in the camp, as assessed by nectar abundance and area of distribution, are highlighted in grey. Species found in <1% of native vegetation have been excluded. See Eby and Law (2008) for further details.

		~ .	flowering ch	aracteristics			bi-m	onthly flo	wering sc	hedule	
Species	Common Name	% area of native vegetation	nectar abundance	frequency (% yrs)	duration (mth)	Dec- Jan	Feb- Mar	Apr- May	Jun- Jul	Aug- Sep	Oct- Nov
Corymbia gummifera	Red Bloodwood	20%	1	0.4	2	Х	Х				
C. maculata	Spotted Gum	20%	1	0.25	4-6		Х	Х			
Eucalyptus deanei	Mountain Blue Gum	25%	0.70	0.70	1	Х	Х	Х			
E. pilularis	Blackbutt	25%	1	0.4	2	Х	Х				
E. saligna	Sydney Blue Gum	40%	0.7	0.7	1	Х	Х				
Syncarpia glomulifera	Turpentine	45%	0.5	0.7	2					Х	Х
Angophora costata	Smooth-barked Apple	15%	0.3	0.4	1						Х
A. floribunda	Rough-barked Apple	15%	0.5	0.4	1	Х					
Banksia serrata	Old Man Banksia	1%	0.5	0.7	2-3	Х	Х	Х			
E. acmenoides	White Mahogany	25%	0.3	0.7	1	Х					Х
E. fibrosa	Broad-leaved Ironbark	1%	0.7	0.4	2	Х					Х
E. paniculata	Grey Ironbark	15%	0.7	0.4	3-4	Х				Х	Х
E. piperita	Sydney Peppermint	5%	0.50	0.40	1	Х					
E. propinqua	Small-fruited Grey Gum	2%	0.5	0.4	2	Х	Х				
E. punctata	Large-fruited Grey Gum	1%	0.30	0.70	1	Х	Х				
E. resinifera	Red Mahogany	2%	0.5	0.4	2	Х	Х				
E. robusta	Swamp Mahogany	5%	1	1	3			Х	Х		
E. siderophloia	Grey Ironbark	5%	1	0.7	2	Х					Х
Melaleuca quinquenervia	Broad-leaved Tea Tree	1%	1	1	3-4		Х	Х			
	1			1		14	10	5	1	2	6

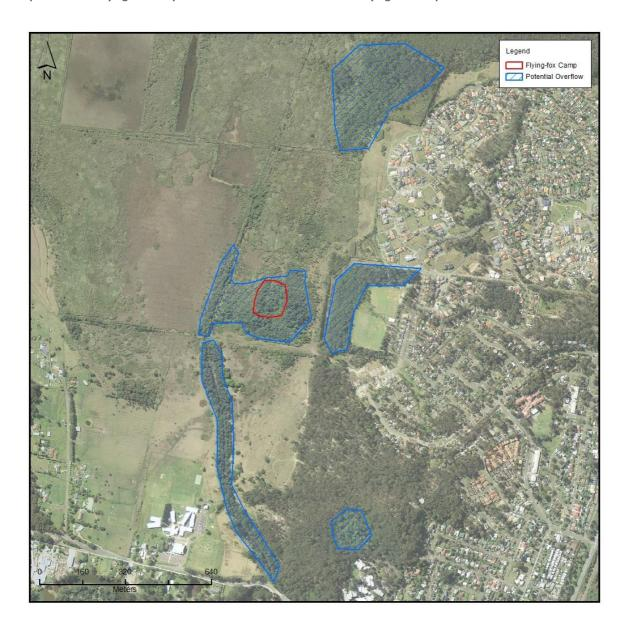
Potential Overflow Roosting Areas

There are a number of areas adjacent to, or within a few kilometres of the Camp which appear to be suitable habitat for Flying-foxes:

- Patches of Paperbark Forest to the north-east of the Camp. There are also patches of potential roosting habitat directly east of the Camp within the residential area;
- Porter's Creek (directly west and south of the Flying-fox Camp) which supports a number of different vegetation communities including Wet Sclerophyll Forest and Swamp Sclerophyll Forest, which are both suitable foraging and roosting habitat.

In addition to these sites, there are a number of heavily vegetated parcels of private land that may prove suitable for Flying-fox roosting and foraging (see Map 3 for details).

Map 3: Potential Flying-fox Camp overflow areas near the Watanobbi Flying-fox Camp



2.1.3 Flying-fox Population at the Watanobbi Flying-fox Camp

CSIRO census information indicates Flying-fox presence at the site varies each year. Most recently, only Grey-headed Flying-foxes have been noted to utilise this Camp, and in relatively small numbers consistently less than 10,000 (see Table 3). The 2017 census surveys were also less than 10,000.

Table 3: Flying-fox population data for Watanobbi Camp (source: CSIRO National Flying-fox census)

	Nov-12	Feb-13	May-13	Aug-13	Nov-13	Feb-14	May-14	Aug-14	Nov-14	Feb-15	May-15	Aug-15	Nov-15	Feb-16	May-16	Aug-16
Hunter Camps (all FF species)	15,387	131,768	44,519	23,649	15,172	97,769	27,533	7,681	130,269	335,279	105,926	112,624	138,593	309,962	176,703	66,784
Watanobbi Camp GHFF	-	-	-	-	-	-	-	-	-	-	2387	-	6800	-	-	-
Watanobbi Camp LRFF	-	-	-	-	-	-	-	-	-	-	0	-	0	-	-	-
Watanobbi Camp BFF	-	-	-	-	-	-	-	-	-	-	0	-	0	-	-	-
% of Hunter Region FF in Watanobbi	0%	0%	0%	0%	0%	0%	0%	0%	0%	0%	2.3%	0%	4.9%	0%	0%	0%

GHFF = Grey Headed Flying-fox; LRFF = Little Red Flying-fox; BFF = Black Flying-fox

Figure 1 provides a graphical presentation of the data presented in Table 3, clearly showing the change in the Flying-fox population at the Watanobbi Camp (and other camps in the LGA) compared to the Flying-fox population at all camps in the Hunter Region.

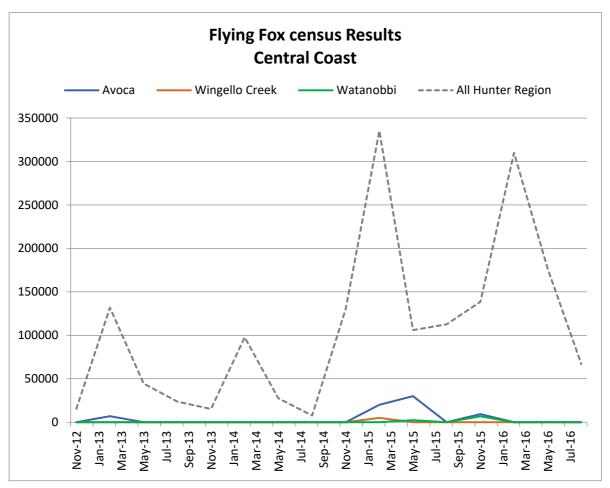


Figure 1: Flying-fox census results for the Central Coast Flying-fox camps compared to the Hunter Region camps. Graph represents all species of Flying-fox counted (Source: CSIRO National Flying-fox census).

2.1.4 Community Interests and Issues Related to the Camp

Council has not received any complaints in recent years related to the Watanobbi Camp.

2.1.5 Management Activities to Date

There has been no requirement to actively manage this site.

2.2 Wyoming / Wingello Creek Flying-fox Camp and Surrounds

The Flying-fox Camp at Wyoming covers approximately 3 ha in Rainforest Road Reserve, which is located between Blackbutt Street and Rainforest Road, Wyoming (see Map 4). Rainforest Road Reserve is part of a 500 ha complex of Coastal Open Space System (COSS) reserves which includes Rumbalara and Katandra Reserves.

The COSS is a network of largely natural reserves which has been part of the former Gosford City Council's response to biodiversity conservation, heritage protection and the retention of vegetation on ridgelines since the early 1980s. Nature based recreation opportunities which do not adversely impact on the values of the system are encouraged as is the use of the reserves for educational and scientific research uses.

Rainforest Road Reserve covers an area of approximately 12 ha, part of which is located to the north of Rainforest Road, with a narrow strip of the reserve extending to the west and south of the Pecan Close cul-de-sac. The reserve is located on Lot 77 DP 262471 which is owned by Central Coast Council.

The reserve contains dense remnant native vegetation in good condition, consistent with Coastal Warm Temperate – Subtropical Rainforest and Narrabeen Moist Rainforest (Bell 2013). Wingello Creek flows from east to west through the reserve and ultimately flows into Narara Creek to the west of Northern Railway. There is also an unnamed drainage line that runs in a south-east direction through the reserve (refer to Map 4). A flood retarding basin is located on Wingello Creek in the western part of the reserve, which is regularly slashed to prevent the growth of woody and shrubby vegetation.

There is no formal walking or bike track through the reserve. Overall access to the reserve is limited and difficult in some areas as a result of the dense vegetation. Access to the southern part of the reserve is however possible via Blackbutt Street with the northern side of the reserve able to be accessed from Fern Close. Access to the western end of the reserve is possible via a right of way at the end of Pecan Road and Warrawilla Road.

Legend Drainage Lines Flying-fox Roost Extent February 2017 (CCC) WYOMING YOUTH OTHERUSE OMMUNITY CENTRE WYOMIN TWYOMING DUTHALL ADELENE COURTHOSTEL ADELENE 4 TREMENT HENRY KENDALLGGARDENS

Map 4: Wyoming / Wingello Creek Flying-fox Camp at Wingello Creek

2.2.1 Vegetation Communities

Rainforest Road Reserve, including the part of the reserve where the Flying-fox Camp is located, supports two vegetation communities:

- Coastal Narrabeen Moist Forest located on the northern and southern sides of the reserve. This is the most dominant vegetation community. (See Photograph 2)
- Coastal Warm Temperate-Sub Tropical Rainforest (Endangered Ecological Community equivalent Lowland Rainforest) – located on the southern edge –where Flying-foxes are roosting and within the center of the reserve

A Rapid Flora Survey was undertaken on 15 November 2016 and recorded the most common species present within the active Camp and is included in Appendix 2: Rapid Vegetation Assessment.



Photograph 2 Southern edge of the reserve - Rapid Flora Survey, dominant species consistent with Coastal Narrabeen Moist Rainforest

2.2.2 Flying-fox Habitat

Roosting Areas

Grey-headed Flying-foxes have been observed roosting:

- within 10 to 20 m of the southern boundary of the reserve, which is relatively open compared to other areas of the Camp;
- in large numbers along the south-eastern edge closest to the property boundaries;
- in smaller groups dispersed across the core of the reserve in a number of different tree species including Turpentine, Pittosporum, the lower branches of Sydney Blue Gums, and Cabbage Tree Palms; and
- approximately 30 m south of Wingello Creek in a dense and protected layer of vegetation comprising vines, shrubs, ferns within both the mid and ground layer.

There is only a single dataset providing details on the roosting location, and this was used to provide the Camp extent in Map 4.

Noise and smell associated with the Flying-fox Camp was less evident during the site visit in November 2016 than at other more open sites. This may be because of the density of the vegetation and the relatively low density of flying-foxes in the reserve.

Foraging Areas

Council's COSS natural reserves comprise a large contiguous areas of bushland containing a number of vegetation communities located to the south, north and east of the Flying-fox Camp. There is a high level of native species richness which has the potential to provide an abundant source of food for Flying-foxes.

The Wyoming Flying-fox Camp is located approximately 7.3 km north-west of the North Avoca Flying-fox Camp, and it is possible that animals from both camps forage in similar areas.

Approximately 55% of land within 20 km of the Wingello Creek site supports native forests and woodlands in patches ranging in size from small remnants to extensive tracts in conservation reserves and state forests. Nearly 3% of native vegetation is warm temperate rainforest containing sparsely-distributed fruiting trees and vines known to be consumed by flying-foxes. A further 8% comprises moist forests with rainforest canopy and emergent Turpentine and Sydney Blue Gum. Rainforest fruits in these habitats provide consistent food for flying-foxes during late summer and autumn.

Approximately 87% of forested land within 20 km of Wingello Creek contains flowering trees visited by the animals. Remnant vegetation immediately surrounding the camp, and to the northwest, contains extensive tracts of wet sclerophyll forests dominated by Turpentine, Sydney Blue Gum and Blackbutt. To the south and west lie dry forests and woodlands on sandstone dominated by species such as Red Bloodwood and Smooth-barked Apple.

In total, 24 species of trees in the flower diet of Grey-headed flying-foxes occur within feeding range of the Wingello Creek camp, 20 of these occur in >1% of native vegetation by area (see Table 4). They vary considerably in the amount of nectar they secrete, the frequency and duration of flowering, their seasonal flowering schedules and their area of distribution. Interactions between these characteristics determine the influence they have on the size of the population of flying-foxes roosting at Wingello Creek. Species with restricted distributions or that produce relatively low volumes of nectar are likely to have a minor influence on the number of flying-foxes feeding in the area. Five widespread and highly productive species are likely to have a substantial influence (see Table 4).

However, significant flowering in 4 species is likely to attract flying-foxes to the Wingello Creek camp during summer and early autumn (see Table 4). The size of the flying-fox population should fluctuate considerably during these months and reach highest number in years when Red Bloodwood flowers heavily. The length of time the camp is occupied is likely to extend to spring in years when the widely-distributed Turpentine flowers well. Native vegetation in the area is unlikely to support winter populations due to the highly-restricted distribution of diet plants that flower in those months. Nonetheless, it is possible for small over-wintering populations to be supported by urban plantings, particularly in years of wide-spread food scarcity in native forests.

Table 4: Characteristics of flowering trees in the diet of Grey-headed Flying-foxes that occur within 20 km of the Wingello Creek Camp. Nectar abundance is scored in 4 categories from 0 to 1; the approximate frequency of flowering is also scored in 4 categories relating to % of years; duration of flowering is scored in months. Species likely to play a significant role in determining the number of flying-foxes present in the camp are highlighted in grey. See Eby and Law (2008) for further details.

			bi-m	onthly flo	wering sc	hedule					
Species	Common Name	% area of native vegetation	nectar abundance	frequency (% yrs)	duration (mth)	Dec- Jan	Feb- Mar	Apr- May	Jun- Jul	Aug- Sep	Oct- Nov
Corymbia gummifera	Red Bloodwood	35%	1	0.4	2	Х	Х				
Eucalyptus deanei	Mountain Blue Gum	25%	0.70	0.70	1	Х	Х				
E. pilularis	Blackbutt	25%	1	0.4	2	Х	Х				
E. saligna	Sydney Blue Gum	30%	0.7	0.7	1	Х	Х				
Syncarpia glomulifera	Turpentine	50%	0.5	0.7	2					Х	Х
Angophora costata	Smooth-barked Apple	30%	0.3	0.4	1						Х
A. floribunda	Rough-barked Apple	10%	0.5	0.4	1	Х					
Banksia integrifolia	Coast Banksia	1%	0.7	1	4			Х	Х	Х	
B. serrata	Old Man Banksia	10%	0.5	0.7	3	Х	Х	Х			
C. maculata	Spotted Gum	10%	1	0.25	4-6		Х	Х			
E. acmenoides	White Mahogany	25%	0.3	0.7	1	Х					Х
E. paniculata	Grey Ironbark	10%	0.7	0.4	3-4	Х				Х	Х
E. piperita	Sydney Peppermint	10%	0.50	0.40	1	Х					
E. propinqua	Small-fruited Grey Gum	1%	0.5	0.4	2	Х	Х				
E. punctata	Large-fruited Grey Gum	5%	0.30	0.70	1	Х	Х				
E. resinifera	Red Mahogany	2%	0.5	0.4	2	Х	Х				
E. robusta	Swamp Mahogany	5%	1	1	3			Х	Х		
E. siderophloia	Grey Ironbark	5%	1	0.7	2	Х					Х
E. tereticornis	Forest Red Gum	1%	1	1	2					Х	Х
Melaleuca quinquenervia	Broad-leaved Tea Tree	1%	1	1	3-4		Х	Х			
				1		13	10	5	2	4	6

Potential Overflow Roosting Areas

The native vegetation in the COSS and natural reserves in the Wyoming area is similar in structure to that in the current Camp site. It is possible that other sites within 6 km of the current camp, particularly those near creeks and rivers and with a similar vegetation structure, would provide suitable roosting and foraging habitat and possible camp relocation.

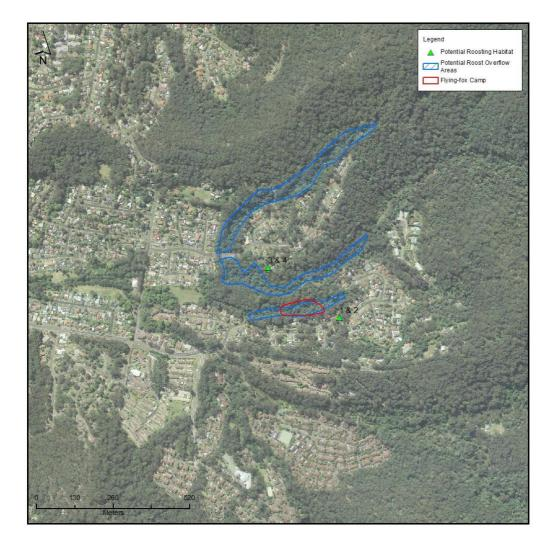
Flying-foxes do not exclusively use roosting trees that are native. Potential roosting habitat species (native and exotic) have been identified on adjacent land and are shown in Table 5 and Map 5.

Table 5: Description of Potential Roosting Overflow Locations adjacent to the Wyoming/Wingello Creek Flying-fox Camp

Site	Species	Roosting/foraging habitat and condition	Roosting/foraging habitat/impact on residential areas and schools
1	Liquidambar	Liquidambar spp.	within 5 m of the dwelling
2	Turpentine	Syncarpia glomulifera	8 m to the dwelling
3	Weeping Bottle Brush	Callistemon salignus	7 m to from the dwelling to the back boundary
4	Jacaranda	Jacaranda spp.	within 10 m from the dwelling

There are a number of sites within 1 km of the Camp that contain similar disturbed and regrowth vegetation (on both private and public land) that may also be suitable as Flying-fox habitat and could act as potential overflow sites (refer to Map 5).

Map 5: Potential Flying-fox Camp overflow areas at Wingello Creek Flying-fox Camp



2.2.3 Flying-fox Population at the Wyoming / Wingello Creek Flying-fox Camp

The National Flying-fox Monitoring Viewer identifies the Wyoming Camp as No. 262. The Flying-fox Camp in Rainforest Road Reserve has, based on Flying-fox census data, only been utilised in 2015, when Grey-headed Flying-foxes were counted there (less than 10,000). Council records have the Flying-fox Camp at the Wingello Creek site prior to 2010, suggesting that that Flying-foxes may continue to return to the Camp in the future. Table 6 provides the specific Census results for the Wingello Creek Camp since 2012.

Table 6: Flying-fox population data for Wyoming/Wingello Creek (source: CSIRO National Flying-fox census)

	Nov-12	Feb-13	May-13	Aug-13	Nov-13	Feb-14	May-14	Aug-14	Nov-14	Feb-15	May-15	Aug-15	Nov-15	Feb-16	May-16	Aug-16
Hunter Camps (all FF species)	15,387	131,768	44,519	23,649	15,172	97,769	27,533	7,681	130,269	335,279	105,926	112,624	138,593	309,962	176,703	66,784
Wyoming / Wingello Creek Camp GHFF	-	-	-	-	-	-	-	-	-	5000	-	-	-	-	-	-
Wyoming / Wingello Creek Camp LRFF	-	-	-	-	-	-	-	-	-	0	-	-	-	-	-	-
Wyoming / Wingello Creek Camp BFF	-	-	-	-	-	-	-	-	-	0	-	-	-	-	-	-
% of Hunter Region FF in Wyoming / Wingello Creek	0%	0%	0%	0%	0%	0%	0%	0%	0%	1.5%	0%	0%	0%	0%	0%	0%

GHFF = Grey Headed Flying-fox; LRFF = Little Red Flying-fox; BFF = Black Flying-fox

2.2.4 Community Interests and Issues Related to the Camp

Flying-foxes camps located close to or within private properties have in some communities in the Hunter Region, has resulted in conflict. Records kept by the previous Gosford Council including only three written complaints about the Wyoming / Wingello Creek Flying-fox Camp between 2004 and 2007. It is however possible that unrecorded verbal complaints were received.

Reported community issues at the Wyoming Camps were loss of amenity due to smell and noise, and property devaluation.

2.2.5 Management Activities to Date

There has been no requirement to actively manage this site.

2.3 North Avoca Flying-fox Camp and Surrounds

The Flying-fox camp located at Lake Shore Drive, North Avoca is located on a Crown Reserve on Lot7329 DP 1166146 adjacent to Avoca Lagoon (see Map 6).

The North Avoca Flying-fox Camp is located on land under the care and control of the DI - Lands & Forestry. During camp occupation, it has been noted that Flying-foxes do sometimes extend onto private lands, adding a level of complexity to the management of the Camp.

The Crown Reserve covers approximately 2.1 ha and joins the Avoca Lagoon Foreshore Reserves (East and West) which are owned and managed by Central Coast Council. There is also a small parcel of Council owned Operational land to the north-west of the Crown Reserve that covers an area of 0.08 ha (see Map 7).

Access to the Reserve is from Lake Shore Drive. There is an informal walking track that extends through Crown Land on the eastern side of Avoca Lagoon. There is also access from the eastern side of Lake Shore Drive. Neighbouring Council reserves provide suitable Flying-fox roosting habitat.

There are two distinct drainage lines, which both feed into Avoca Lagoon. One runs from Terrigal Palm Grove Reserve on the north side of Lake Foreshore Drive and the second drainage line is located north-east of the Reserve.

The extent and depth of water in the lagoon is influenced by rainfall in the catchment and oceanic conditions. In order to reduce the risk of flooding of private and public infrastructure, there is a defined maximum level that the lagoon can reach before it must be artificially released. Avoca Lagoon typically reaches the level at which it must be released twice per year.

PALMGROVE
PALMGROVE
PALMGROVE
RESERVE
RESERVE
RESERVE

LAKESHORE
DRIVE EAST
DRIVE EAST

DRIVE EAST

MULAY ACLOSE
RESERVE

MEIOR

CLANG and Propeny Into pation 2018

Map 6: North Avoca Flying-fox Camp Boundary

Map 7: Land tenure of the North Avoca Flying-fox Camp and surrounds

The Flying-fox camp at North Avoca, which covers approximately 1 ha, is identified on the National Flying-fox monitoring viewer as Avoca (No. 520). Both Grey-Headed Flying-foxes and Black Flyingfoxes have been recorded as utilising the site.

The North Avoca Flying-fox Camp is known to spread at times across Crown Land managed by DI -Lands & Forestry and managed land (zoned Public Recreation), and surrounded by residential development. Specific detail of land tenure is included in Map 7.

Council M anaged Crown Crown Land Drainage Lines Flying-fox Roost Extent November 2016 (HCED)

It is noted that the information on camp extent at the time of developing this Strategy was from 2016.

2.3.1 Vegetation Communities

Based on the Bell 2013 mapping, there are four vegetation communities present with the Crown Reserve where Flying-foxes are roosting (see Table 7 and Map 8).

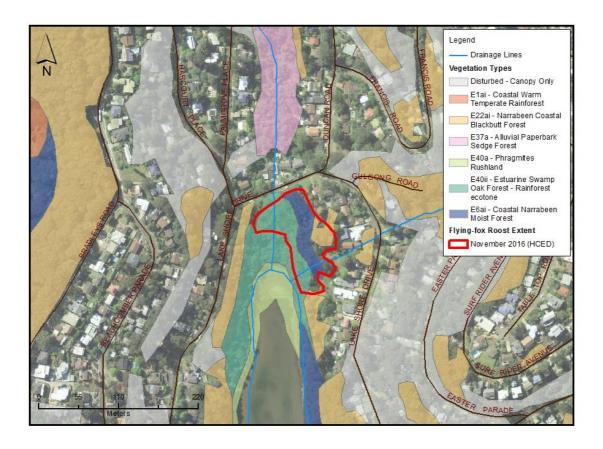
Table 7: Vegetation communities present at the North Avoca Flying-fox Camp

Vegetation Community	Endangered Ecological Equivalent	Location
Swamp Oak Rushland Forest	Swamp Oak Floodplain Forest	Core
Phragmites Rushland	Freshwater Wetland on Coastal Floodplains	Core
Narrabeen Coastal Blackbutt Forest		Eastern side of reserve and south eastern side of reserve
Coastal Narrabeen Moist Forest		Western side of reserve

Dominant plant species recorded within the Flying-fox Camp (i.e. on the northern side of the reserve) are included in Appendix 2: Rapid Vegetation Assessment. It was observed that 90% of the canopy was dead or severely defoliated, providing limited suitable roosting habitat (see Photograph 3 and Photograph 4). A number of reasons may have contributed to the decline of this vegetation community including:

- intermittent increase in Flying-fox numbers roosting within a confined area as a result of regionally abundant food resources; or
- severe widespread infestation of Morning Glory contributing to the decline of the mid and upper stratum.

Map 8: Vegetation types at the North Avoca Flying-fox Camp and surrounds



The mid-storey and upper-storey particularly along the periphery of the Crown Reserve is widespread with Morning Glory infestations preventing recruitment of suitable Flying-fox habitat trees (see Photograph 3).



Photograph 3: Widespread Morning Glory infestations throughout camp site



Photograph 4: Grey-Headed Flying-fox roosting in dead *Melaleuca stypheloides* (Prickly-leaved Tea Tree) on the northern side of the Crown Reserve

2.3.2 Flying-fox Habitat

Roosting Areas

Flying-foxes have been seasonally roosting at the North Avoca site for a minimum of 10 years. In the past this site has been utilised as a seasonal camp and also a maternity roost. Flying-foxes have on occasion left for a few weeks at a time. In mid-2016, most of the Flying-foxes disappeared with approximately 200 remaining in the reserve.

Most Flying-fox activity is observed between February and May each year (during mating season). Historically the site is home to a few thousand Flying-foxes, but a record number of animals were recorded in May 2015 with over 30,000 animals counted in the Census.

Grey-headed Flying-foxes are observed to roost predominantly within the core part of the reserve in dead or severely defoliated *Melaleuca stypheloides*, which is also within close proximity to the waterbody and directly over the drainage line.

Foraging Areas

Foraging habitat identified within the Camp site includes *Alphitonia excelsa* (Red Ash), *Melaleuca quinquenervia* (Broad-leaved Paperbark) and *Archontophoenix cunninghamiana* (Bangalow Palm).

Within 6 km of the Flying-fox Camp large areas of intact contiguous bushland provide important foraging habitat for Flying-foxes. Main foraging areas include:

- Wet Sclerophyll Forests contain significant foraging species including *Eucalyptus saligna* (Sydney Blue Gum), *Syncarpia glomulifera* (Turpentine) and *Eucalyptus pilularis* (Blackbutt);
- Sydney Coastal Dry Sclerophyll Forest contains important foraging species; Corymbia gummifera (Red Bloodwood) and Eucalyptus pilularis (Blackbutt); and
- Coastal Swamp Forests dominated by the important winter flowering species Eucalyptus robusta (Swamp Mahogany).

Approximately 48% of the land area within 20 km of the Avoca site supports native forests and woodlands, in patches ranging in size from small remnants to extensive tracts in conservation reserves and state forests. Nearly 3% of native vegetation is floristically diverse warm temperate-subtropical rainforest containing trees and vines that produce fruit known to be consumed by flying-foxes. A further 8% comprises moist forests with rainforest canopy and emergent Turpentine and Sydney Blue Gum. Rainforest fruits in these habitats provide consistent food for flying-foxes during late summer and autumn.

Approximately 75% of forested land within 20km of Avoca contains flowering trees visited by the animals. Remnant vegetation immediately surrounding the camp, and to the northwest, contains extensive tracts of wet sclerophyll forests dominated by Turpentine, Sydney Blue Gum and Blackbutt. To the south and west lie dry forests and woodlands on sandstone dominated by species such as Red Bloodwood and Smooth-barked Apple.

In total, 23 species of trees in the flower diet of Grey-headed flying-foxes occur within feeding range of the Avoca camp, 20 of these occur in >1% of native vegetation by area (see Table 8). They vary considerably in the amount of nectar they secrete, the frequency and duration of flowering, their seasonal flowering schedules and their area of distribution. Interactions between these characteristics determine the influence they have on the size of the population of flying-foxes roosting at Avoca. Species with restricted distributions or that produce relatively low volumes of nectar are likely to have a minor influence on the number of flying-foxes feeding in the area. Five widespread and highly productive species are likely to have a substantial influence (see Table 8).

Native vegetation within 12 km of the North Avoca camp is primarily wet sclerophyll forest dominated by Turpentine, Sydney Blue Gum, Blackbutt and Mountain Blue Gum. Significant flowering in these 4 species is likely to attract flying-foxes to the Avoca camp during spring, summer and early autumn (see Table 8). The size of the flying-fox population should fluctuate considerably during these months. Forests and woodlands containing the highly productive species, Red Bloodwood, occur >12km from the camp, but may attract large numbers of flying-foxes in years when it flowers heavily. Native vegetation in the area is unlikely to support winter populations due to the highly-restricted distribution of diet plants that flower in those months. Nonetheless, it is possible for small over-wintering populations to be supported by urban plantings, particularly in years when food is scarce in native forests.

Table 8: Characteristics of flowering trees in the diet of Grey-headed Flying-foxes that occur within 20 km of the North Avoca Camp. Nectar abundance is scored in 4 categories from 0 to 1; the approximate frequency of flowering is also scored in 4 categories relating to % of years; duration of flowering is scored in months. Species likely to play a significant role in determining the number of flying-foxes present in the camp, as assessed by nectar abundance and area of distribution, are highlighted in grey. Species found in <1% of native vegetation have been excluded. See Eby and Law (2008) for further details.

		0/	flowering ch	aracteristics			bi-m	onthly flo	wering sc	hedule	
Species	Common Name	% area of native vegetation	nectar abundance	frequency (% yrs)	duration (mth)	Dec- Jan	Feb- Mar	Apr- May	Jun- Jul	Aug- Sep	Oct- Nov
Corymbia gummifera	Red Bloodwood	20%	1	0.4	2	Х	Х				
Eucalyptus deanei	Mountain Blue Gum	25%	0.70	0.70	1	Х	Х				
E. pilularis	Blackbutt	30%	1	0.4	2	Х	Х				
E. saligna	Sydney Blue Gum	30%	0.7	0.7	1	Х	Х				
Syncarpia glomulifera	Turpentine	50%	0.5	0.7	2					Х	Х
Angophora costata	Smooth-barked Apple	25%	0.3	0.4	1						Х
A. floribunda	Rough-barked Apple	10%	0.5	0.4	1	Х					
Banksia integrifolia	Coast Banksia	1%	0.7	1	4			Х	Х	Х	
B. serrata	Old Man Banksia	2%	0.5	0.7	3	Х	Х	Х			
C. maculata	Spotted Gum	10%	1	0.25	4-6		Х	Х			
Eucaluptus acmenoides	White Mahogany	30%	0.3	0.7	1	Х					Х
E. paniculata	Grey Ironbark	10%	0.7	0.4	3-4	Х				Х	Х
E. piperita	Sydney Peppermint	5%	0.50	0.40	1	Х					
E. propinqua	Small-fruited Grey Gum	1%	0.5	0.4	2	Х	Х				
E. punctata	Large-fruited Grey Gum	5%	0.30	0.70	1	Х	Х				
E. resinifera	Red Mahogany	2%	0.5	0.4	2	Х	Х				
E. robusta	Swamp Mahogany	5%	1	1	3			Х	Х		
E. siderophloia	Grey Ironbark	10%	1	0.7	2	Х					Х
E. tereticornis	Forest Red Gum	1%	1	1	2					Х	Х
Melaleuca quinquenervia	Broad-leaved Tea Tree	2%	1	1	3-4		Х	Х			
				1		13	10	5	2	4	6

Potential Overflow Roosting Areas

Flying-foxes have been observed roosting in Forest Oak (*Allocasuarina torulosa*) on private property immediately east of the Crown Reserve. A number of properties east of the Crown Reserve contain mature exotic and native tree species that could potentially provide suitable Flying-fox roosting habitat. There is also potential roosting habitat within the Avoca Lagoon Foreshore Reserve, which is comprised of Casuarina Swamp Woodland.

The potential roosting habitat species (native and exotic) have been identified and are discussed in Table 9, Table 10 and Map 9.

Table 9: Description of Potential Adjacent Roosting Overflow Locations for North Avoca

Site Number	Species	Roosting/foraging habitat and condition	Roosting/foraging habitat/impact on residential areas and schools								
Potential ov	Potential overflow areas adjacent to the Flying-fox Camp										
1	Allocasuarina torulosa	Forest Oak	Flying-foxes roosting in overhanging trees on private property. The tree is on Crown Reserve								
2	Liquidambar spp.	Liquidambar	Roosting								
3	Jacaranda mimosifolia	Jacaranda	Roosting in Jacaranda								
4	Araucaria heterophylla	Norfolk Island Pine	Not currently roosting								
5	Grevillea robusta	Silky Oak	Not currently roosting								

Table 10: Description of Potential Roosting Overflow Locations within 1km of the North Avoca Flying-fox Camp

Site Number	Reserve Name	Location	Roosting/foraging habitat/impact on residential areas and schools									
Potential o	Potential overflow areas within 1 km of the Flying-fox Camp											
1	Terrigal Palmgrove Reserve	Lake Foreshore Drive - 100m north of Crown Reserve	Southern half of the reserve is bound by private property along the western and eastern side of the reserve									
2	Bradley's Road Bushland	Bradley's Road directly 500 m east of the Crown Land Flying-fox camp	Residential dwellings directly behind the reserve and opposite Bradley's Road									
3	Avoca Lagoon Foreshore Reserve	Approximately 200 m south of the Crown Reserve	Immediately adjacent to the reserve									

Within a 6 km radius of the Flying-fox Camp, potential roosting sites include:

- to the south, a number of low lying coastal reserves containing suitable roosting habitat including *Melaleuca sieberi*, Flax-leaved Paperbark (*Melaleuca linariifolia*), Prickly Leaved Tea Tree (*Melaleuca stypheloides*), Cabbage Tree Palm (*Livistona australis*), Swamp Oak (*Casuarina glauca*) and Forest Oak (*Allocasuarina torulosa*) which are part of Coastal Swamp Forests and Coastal Narrabeen Moist Forest;
- to the east of the Camp predominantly on rural properties there are a number of suitable roosting sites along drainage lines containing Coastal Warm Temperate – Subtropical Rainforest; and
- to the north in Terrigal and surrounding suburbs there a number recreational parks, schools and residential properties containing suitable Flying-fox roosting habitat.

Legend

Potential Rosting Habital

Piling-for Camp

Piling-for Camp

Map 9: Potential Flying-fox camp overflow areas at the North Avoca Flying-fox Camp

2.3.3 Flying-fox Population at the North Avoca Flying-fox Camp

The North Avoca Camp has been the largest on the Central Coast with the numbers of Flying-foxes counted in the May 2015 census in the order of 30,000 individuals (See Table 11). More recent counts estimate 10,000 – 15,999 individuals (2017 and 2019 census data).

Table 11: Flying-fox population data for the North Avoca Camp (source: CSIRO National Flying-fox census)

	Nov- 12	Feb-13	May- 13	Aug- 13	Nov- 13	Feb- 14	May- 14	Aug- 14	Nov-14	Feb-15	May-15	Aug-15	Nov-15	Feb-16	May-16	Aug- 16
Hunter Camps (all FF species)	15,387	131,768	44,519	23,649	15,172	97,769	27,533	7,681	130,269	335,279	105,926	112,624	138,593	309,962	176,703	66,784
North Avoca Camp GHFF	-	7000	-	-	-	-	-	-	-	20000	30000	-	8400	-	200	-
North Avoca Camp LRFF	-	0	-	-	-	-	-	-	-	0	0	-	0	-	0	-
North Avoca Camp BFF	-	0	-	-	-	-	-	-	-	0	0	-	900	-	0	-
% of Hunter Region FF in North Avoca	0.0	5.3	0.0	0.0	0.0	0.0	0.0	0.0	0.0	6.0	28.3	0.0	6.7	0.0	0.1	0.0

GHFF = Grey Headed Flying-fox; LRFF = Little Red Flying-fox; BFF = Black Flying-fox

2.3.4 Community Interests and Issues Related to the Camp

The total number of complaints per year remains low varying depending on location, time of year and numbers of Flying-foxes in the Camp.

Community issues at the North Avoca Camp as reported to Council are loss of amenity due to smell and noise, and the potential of property devaluation.

DI - Lands & Forestry has primary responsibility for the management of the land where the North Avoca Flying-fox Camp is located. DI - Lands & Forestry advised that the main community complaints they received relate to:

- impacts to the native vegetation from roosting Flying-foxes;
- weed management; and
- dangerous trees on the property boundary (not necessarily related to Flying-foxes).

2.3.5 Management Activities to Date

No active management activities have been undertaken at this site, although routine land management activities (e.g. removal of dangerous trees) has occurred as required.

2.4 Everglades Wetlands Flying-fox Camp and Surrounds

The Everglades Wetland precinct historically was a sandplain consisting of a series of freshwater and salt water wetlands and exposed sandflats (Brown 2005). From the 1950s to the 1980s most of the wetlands of the sandplains were filled in for urban development. During this time there was also significant infill of Everglades Wetland to enable the development of a golf course.

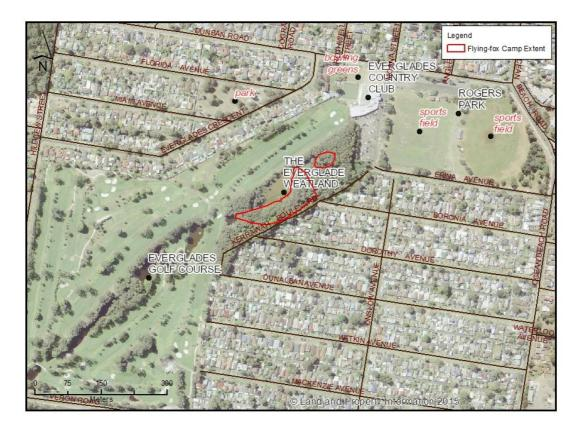
There are four distinct land parcels found in the precinct:

- The Everglades Wetlands reserve is Crown Land under care, control and management of Council (approximately 3 ha of which 0.8 ha is currently underwater). There are no formal access tracks to the Reserve, although a number of informal tracks are present. It is possible to walk along the southern periphery of the reserve along Kerrawah Boulevard;
- the carpark boundary incorporates a formal carpark and a small area of bushland along the western boundary – is Council owned land;
- Everglades Golf Course south-west of the Wetland Reserve is Crown land on lease from the Crown to the Everglades Country Club and consists of a series of lagoons immediately south west of the Wetland Reserve. This parcel of land is mostly cleared but does contain a number of mature Melaleucas; and
- Everglades Golf Course Freehold land owned by Everglades Country Club.

There has been a Bushcare Group active in the Everglades Wetlands for twenty-one years. Central Coast Council and the Bushcare group have been successful in receiving funding from Local Land Services to assist with the restoration and rehabilitation in the Wetlands. The works undertaken with the current and previous grant funds complements the on-going community volunteer bush regeneration works and Council funded contract bush regeneration to restore the native vegetation in the Wetlands.

The arrival of the Grey-headed Flying-foxes has coincided with widespread flowering of Red Bloodwood (*Corymbia gummifera*) in the Hunter and Central Coast region. While the Flying-fox camp is largely located on the Everglades Wetlands land parcel, Flying-foxes have also been observed roosting in Melaleuca trees between the Wetlands and residential developments along Kerrawah Boulevard (see Map 10 and Map 11).

Map 10: Everglades Wetlands Flying-fox Camp Boundary



Map 11: Land tenure of the Everglades Wetlands Flying-fox Camp and surrounds. The Crown land is managed by Council



2.4.1 Vegetation Communities

The entire reserve contains two endangered ecological communities:

- Swamp Sclerophyll Forest (Typha Rushlands) located in the centre of the reserve; and
- Freshwater Wetlands (*Broad-leaved Paperbark –Swamp Oak Saw Sedge Swamp Forests on Coastal Lowlands of the Central Coast and Lower North Coast*) throughout the reserve.

The overall condition of the reserve ranges from poor to good, there is a well-established and mature canopy layer comprising of species including Broad-leaved Paperbark (*Melaleuca quinquenervia*), Swamp Oak (*Casuarina glauca*) and Swamp Mahogany (*Eucalyptus robusta*). The mid-storey is sparse with evidence of native regeneration including Bleeding Heart (*Homalanthus populifolius*), Sandpaper Fig (*Ficus coronata*) and Wild Yellow Jasmine (*Pittosporum revolutum*).

The ground layer has been disturbed particularly along the periphery of the reserve and intermittently through the core of the reserve. Some areas are dominated by introduced species such as Panic Grass (*Ehrharta erecta*) and Fishbone Fern (*Nephrolepis cordifolia*) as well as a number of introduced annual ground covers and grasses (Photograph 5). Native ground cover and mid-storey regeneration is evident throughout the reserve particularly in areas where the Bushcare group has worked (Photograph 6).

A Rapid Flora Survey was undertaken on 15 November 2016 and recorded the most common species present within the active Camp and is included in Appendix 2: Rapid Vegetation Assessment.

2.4.2 Flying-fox Habitat

Roosting Areas

Grey-headed Flying-foxes were observed roosting in well-established mature Broad-leaved Paperbark, Swamp Mahogany and Swamp Oak.

Flying-foxes were observed roosting in two distinct groups. The main group was roosting on the southern side of Boronia Road and a smaller splinter group was roosting on the northern side of Boronia Road.

In 2017, 2700 individuals were estimated to use the camp. The entire reserve contains potential roosting habitat suggesting that there is capacity for a significant increase in Flying-fox numbers.



Photograph 5: Stand of mature Camphor Laurel and Fishbone Fern under-storey along southern boundary



Photograph 6: Melaleuca Forest

Foraging Areas

Both Swamp Mahogany and Broad-leaved Paperbark are high priority food sources that are widespread across the Reserve. These species also occur within the golf course and the carpark areas.

The site is located in a transition zone between wet sclerophyll forests to the north and east, and dry forests and woodlands on Hawkesbury sandstone to the south and west. Turpentine, Sydney Blue Gum, Blackbutt and Mountain Blue Gum dominate the moist forests. Red Bloodwood, Smoothbarked Apple and Sydney Peppermint dominate slopes and ridges on sandstone.

Approximately 67% of land within 20 km of the Everglades camp supports native forests and woodlands. Extensive tracts occur in conservation reserves, notably Brisbane Water and Ku-ring-gai Chase National Parks. Nearly 5% of native vegetation comprises warm temperate rainforest and moist forests with rainforest canopies containing trees and vines that produce fruit known to be consumed by flying-foxes. Rainforest fruits in these habitats provide consistent food for the animals during late summer and autumn.

Approximately 82% of forested land within 20 km of the Everglades Wetland Camp contains flowering trees visited by flying-foxes. In total, 23 species of trees in the flower diet of Grey-headed flying-foxes occur within feeding range of the site, 20 of these occur in >1% of native vegetation by area (see Table 12). They vary considerably in the amount of nectar they secrete, the frequency and duration of flowering, their seasonal flowering schedules and their area of distribution. Interactions between these characteristics determine the influence they have on the size of the population of flying-foxes roosting at the site. Species with restricted distributions or that produce relatively low volumes of nectar are likely to have a minor influence on the number of flying-foxes feeding in the area. Three widespread and highly productive species are likely to have a substantial influence (see Table 12).

Significant flowering of Red Bloodwood and Sydney Peppermint is likely to attract flying-foxes to the Everglades camp during summer and early autumn. The size of the flying-fox population should fluctuate considerably during these months and potentially will reach relatively large numbers in years of mass flowering of Red Bloodwood. Significant flowering of Turpentine may attract flying-foxes during spring. Native vegetation in the area is unlikely to support winter populations due to the highly-restricted distribution of diet plants that flower in those months. Nonetheless, it is possible for small over-wintering populations to be supported by urban plantings, particularly in years when food is scarce in native forests.

Table 12: Characteristics of flowering trees in the diet of Grey-headed Flying-foxes that occur within 20 km of the Everglades Wetland Camp. Nectar abundance is scored in 4 categories from 0 to 1; the approximate frequency of flowering is also scored in 4 categories relating to % of years; duration of flowering is scored in months. Species likely to play a significant role in determining the number of flying-foxes present in the camp, as assessed by nectar abundance and area of distribution, are highlighted in grey. Species found in <1% of native vegetation have been excluded. See Eby and Law (2008) for further details.

		0/	flowering characteristics % area of					onthly flo	wering sc	hedule	
Species	Common Name	% area of native vegetation	nectar abundance	frequency (% yrs)	duration (mth)	Dec- Jan	Feb- Mar	Apr- May	Jun- Jul	Aug- Sep	Oct- Nov
C. gummifera	Red Bloodwood	50%	1	0.4	2	Х	Х				
E. piperita	Sydney Peppermint	20%	0.50	0.40	1	Х					
Syncarpia glomulifera	Turpentine	35%	0.5	0.7	2					Х	Х
Angophora costata	Smooth-barked Apple	40%	0.3	0.4	1						Х
A. floribunda	Rough-barked Apple	10%	0.5	0.4	1	Х					
Banksia integrifolia	Coast Banksia	1%	0.7	1	4			Х	Х	Х	
B. serrata	Old Man Banksia	1%	0.5	0.7	3	Х	Х	Х			
Corymbia eximia	Yellow Bloodwood	1%	0.7	0.4	1						Х
C. maculata	Spotted Gum	5%	1	0.25	4-6		Х	Х			
Eucaluptus acmenoides	White Mahogany	15%	0.3	0.7	1	Х					Х
E. botryoides	Bangalay	1%	0.5	0.7	1	Х					
E. deanei	Mountain Blue Gum	15%	0.70	0.70	1	Х	Х				
E. paniculata	Grey Ironbark	10%	0.7	0.4	3-4	Х				Х	Х
E. pilularis	Blackbutt	15%	1	0.4	2	Х	Х				
E. punctata	Large-fruited Grey Gum	15%	0.30	0.70	1	Х	Х				
E. robusta	Swamp Mahogany	1%	1	1	3			Х	Х		
E. saligna	Sydney Blue Gum	15%	0.7	0.7	1	Х	Х				
E. siderophloia	Grey Ironbark	5%	1	0.7	2	Х					Х
E. tereticornis	Forest Red Gum	5%	1	1	2					Х	Х
Melaleuca quinquenervia	Broad-leaved Tea Tree	1%	1	1	3-4		Х	Х			
				1		12	8	5	2	4	7

Potential Overflow Roosting Areas

Much of the vegetation throughout the low lying coastal foreshore areas of Woy Woy has been cleared for urban development. This has reduced potential suitable roosting habitat for Flying-foxes in this area. There are a few remaining remnant bushland parcels containing Swamp Oak Woodland and suitable foraging and roosting habitat and include:

- Everglades Golf Course immediately south west of the Flying-fox camp which is dominated by Broad-leaved Paperbark and Swamp Mahogany;
- a small drainage reserve approximately 500 m south west of the Flying -fox camp;
- a small Council drainage reserve on Warrumunga Road, Woy Woy bound by residential dwellings, approximately 800 m south west of the Flying-fox camp;
- residential properties directly east of the Flying-fox camp contains suitable roosting and foraging species including Jacaranda, mango trees, fig trees and avocado trees; and
- residential properties to the north where there is native vegetation regrowth providing potential foraging and roosting habitat.

A number of potential roosting habitat species (native and exotic) have been identified adjacent to the camp and are discussed in Table 13 and Map 12.

Table 13: Description of Potential Roosting Overflow Locations Adjacent to the Everglades Wetland Flying-fox Camp

Site Number	Species	Roosting/foraging habitat and condition	Roosting/foraging habitat/impact on residential areas and schools
1	Melaleuca quinquenervia	Broad-leaved Paperbark	Flying-foxes currently not roosting
2	Ficus coronata	Sandpaper Fig	Within the road reserve opposite the Everglade Wetlands
3	Cinnamomum camphora	Camphor Laurel	Flying-foxes roosting in Camphor Laurel in the reserve
4	Melaleuca quinquenervia, Jacaranda mimosifolia	Broad-leaved Paperbark Jacaranda	Flying-foxes currently not roosting

Map 12: Potential Flying-fox camp overflow areas at the Everglades Wetland Flying-fox Camp



2.4.3 Flying-fox Population at the Everglades Wetlands Flying-fox Camp

Grey-headed Flying-foxes were observed roosting at this site for the first time in February 2017. Greater Sydney Local Land Services completed an initial count estimating that there were between 800 to 1000 Grey-headed Flying-foxes. There are anecdotal reports that flying-foxes last camped in the Everglades Wetlands around 2002, however the camp is reported to have remained 'a short time only'. There are also reports that Grey-headed Flying-foxes regularly foraged in the vegetation along Kahibah Creek.

2.4.4 Community Interests and Issues Related to the Camp

While no complaints have been received by Council about the Everglades Wetland Camp, Council has worked in partnership with local wildlife rehabilitators to hold sessions in April 2017 to inform the community about the ecology and behaviour of Flying-foxes as well as the possible reasons that the camp has been reactivated. The information sessions have been well attended by the local community, with no conflict with the Camp being articulated at those sessions.

2.4.5 Management Activities to Date

There have been no 'on-ground' management activities specifically aimed at management for the Everglades Wetlands Flying-fox Camp. Community bush regeneration by the local Bushcare group has however aimed to improve the condition of the native vegetation and habitat at Everglades Wetlands for over twenty years. Bush regeneration works have been suspended while the Camp is active. This situation will be reviewed when the Flying-foxes are no longer using the Everglades Wetlands Camp.

2.5 Historic Camps in the Central Coast LGA

In addition to the four Flying-fox camps discussed above, there are a number of other historical camps that are included in the CSIRO Flying-fox census, or noted on the NSW Atlas of Living Australia. These camps are located in:

- Toukley last known occupancy 1999 where 3,000 individuals were counted (data retrieved from BioNet);
- Jilliby last known occupancy 2001 where 20,000 individuals were counted (data retrieved from BioNet);
- Matcham last known occupancy 2002 where 50,000 individuals were counted (data retrieved from BioNet); and
- Umina last known occupancy 2013 only 50 individuals were counted (data retrieved from Flying-fox census).

Although these camps have not supported a Flying-fox population in recent years, they may in the future. Management required at the sites will be as per the management actions outlined in Table 18.

2.6 Potential New Camps in the Central Coast LGA (or Unknown Existing Camps)

As new Flying-fox camps are established in the Central Coast LGA, they will fall under the controls of this Strategy and any management activities required to be undertaken will be drawn from the approved management actions included in Table 17.

3 Context

3.1 Flying-fox Ecology, Threats and Human Health Considerations

3.1.1 Ecological Role of Flying-foxes

Flying-foxes, along with some birds, make a unique contribution to ecosystem health through their ability to move seeds and pollen over long distances (Southerton et al. 2004). This contributes directly to the reproduction, regeneration and viability of forest ecosystems (DoE 2016a).

It is estimated that a single Flying-fox can disperse up to 60,000 seeds in one night (ELW&P 2015). Some plants, particularly *Corymbia spp.*, have adaptations suggesting they rely more heavily on nocturnal visitors such as bats for pollination than daytime pollinators (Southerton et al. 2004).

Grey-headed Flying-foxes may travel 100 km in a single night with a foraging radius of up to 50 km from their camp (McConkey et al. 2012), and have been recorded travelling over 500 km in two days between camps (Roberts et al. 2012). In comparison bees, another important pollinator, move much shorter foraging distances of generally less than one kilometer (Zurbuchen et al. 2010).

Long-distance seed dispersal and pollination makes Flying-foxes critical to the long-term persistence of many plant communities (Westcott et al. 2008; McConkey et al. 2012), including eucalypt forests, rainforests, woodlands and wetlands (Roberts et al. 2006). Seeds that are able to germinate away from their parent plant have a greater chance of growing into a mature plant (EHP 2012). Long-distance dispersal also allows genetic material to be spread between forest patches that would normally be geographically isolated (Parry-Jones & Augee 1992; Eby 1991; Roberts 2006). This genetic diversity allows species to adapt to environmental change and respond to disease pathogens. Transfer of genetic material between forest patches is particularly important in the context of contemporary fragmented landscapes.

Flying-foxes are considered 'keystone' species given their contribution to the health, longevity and diversity among and between vegetation communities. These ecological services ultimately protect the long-term health and biodiversity of Australia's bushland and wetlands. In turn, native forests act as carbon sinks, provide habitat for other fauna and flora, stabilise river systems and catchments, add value to production of hardwood timber, honey and fruit (e.g. bananas and mangoes) (Fujita 1991), and provide recreational and tourism opportunities worth millions of dollars each year (EHP 2012; ELW&P 2015).

More details on the three Flying-fox species are included in Appendix 1: Flying-fox Species Profiles.

3.1.2 Flying-foxes in Urban Areas

Flying-foxes appear to be roosting and foraging in urban areas more frequently. There are many possible drivers for this, as summarised by Tait et al. (2014):

- loss of native habitat and urban expansion
- opportunities presented by year-round food availability from native and exotic species found in expanding urban areas (e.g. flowering of Spotted Gums, Red Bloodwood, and Broadleaved Paperbark)
- disturbance events such as drought, fires, cyclones (typically food and water sources are more secure around human settlements)
- human disturbance or culling at non-urban roosts or orchards (making roosts where these activities are not occurring more attractive)

- urban effects on local climate (in winter months, urban roosts may be warmer than rural camps due to the 'heat island' effect)
- refuge from predation (less predators reside in urban settings)
- movement advantages, e.g. ease of maneuvering in flight due to the open nature of the habitat or ease of navigation due to landmarks and lighting

3.1.3 Flying-foxes Under Threat

Flying-foxes roosting and foraging in urban areas more frequently can give the impression that their populations are increasing; however, the Grey-headed Flying-fox is in decline across its range and in 2001 was listed as Vulnerable by both the Australian Government and the NSW Government.

Counts over the previous decade suggest that the national population may have declined by up to 30%. It is also estimated that the population would continue to decrease by at least 20% in the next three Flying-fox generations given the continuation of the current rate of habitat loss and culling.

The main threat to Grey-headed Flying-foxes is clearing or modification of native vegetation. This threatening process removes appropriate roosting and breeding sites and limits the availability of natural food resources, particularly winter—spring feeding habitat in north-eastern NSW. The urbanisation of the coastal plains of south-eastern Queensland and northern NSW has seen the removal of annually-reliable winter feeding sites, and this threatening process continues.

There is a wide range of ongoing threats to the national survival (possibility of extinction) of the Grey-headed Flying-fox species, including:

- · habitat loss and degradation
- conflict with humans (including culling at orchards)
- infrastructure-related mortality (e.g. entanglement in barbed wire fencing and fruit netting, power line electrocution, etc.)
- predation by native and introduced animals
- exposure to extreme natural events such as cyclones, drought and heat waves

Flying-foxes have limited capacity to respond to these threats and recover from large population losses due to their slow sexual maturation, small litter size, long gestation and extended maternal dependence (McIlwee & Martin 2002).

3.1.4 Flying-foxes and Heat Stress

Heat stress affects Flying-foxes when temperatures reach 42°C or more. Over the past two decades, a number of documented heat stress events have resulted in significant Flying-fox mortality.

While there is conflicting advice about how or whether to intervene during a heat stress event at a Flying-fox camp, it should be noted that human presence in a camp at such times can increase the stress and activity levels of Flying-foxes present, potentially leading to greater harm. Any response to a heat stress event should be undertaken as an organised and monitored response. It is recommended that data is collected after the heat stress event and provided to scientists able to analyse the data and to help the Office of Environment and Heritage share best practice management techniques as they are developed. The data collected will help improve future advice.

When ambient temperatures rise above 35°C Flying-foxes tend to alter their behaviour to reduce exposure to heat. A range of behaviours may be exhibited, depending on multiple variables in their environment. The impacts of heat stress events are likely to vary site by site, and can depend on

conditions in the preceding days. Ambient temperature alone may thus not be a sound indicator of a heat stress event, and Flying-fox behaviour may provide more reliable information. As flying-foxes experience heat stress, they are likely to exhibit a series of behaviours indicating progressive impact of that stress, including:

- clustering or clumping;
- panting;
- licking wrists and wing membranes;
- descending to lower levels of vegetation or to the ground.

Some of these behaviours may occur outside of heat stress events.

Black Flying-foxes tend to start dying above ~42°C, and Grey-headed Flying-foxes above ~43°C

3.1.5 Approval to Assist Flying-foxes During Heat Stress Events

One must be licensed to rehabilitate fauna under the *Biodiversity Conservation Act 2016* to undertake any assistance activities. Any licence (or Statutory role) must specifically endorse the person or group as being able to care for Flying-foxes.

What to do in a Heat Stress Event

During a heat stress event, Flying-foxes will likely occupy the coolest microhabitats available to them at that temperature, and disturbance may move Flying-foxes into less desirable locations. Great care should be taken to avoid unnecessarily disturbing Flying-foxes at this time.

- Spraying animals in the camp Spraying of specific individuals by hand can cool highly
 distressed animals. However, care must be taken not to disturb other Flying-foxes, as this
 may cause them to leave the shelter of their relatively cool microhabitats and increase their
 body temperature, further stressing them.
 - Flying-foxes should not be approached if they show any indication that they are trying to move away or escape from the presence of the sprayer. Highly heat-stressed individuals that do not respond to spraying should be observed for 15 minutes before undertaking a second round of spraying. The individual may then be removed from the camp after a period of observation by experienced wildlife rehabilitators for further treatment.
- Removing animals from a camp and rehydration therapy Animals that are severely affected by a heat stress event may need intensive cooling and rehydration. In some cases this may necessitate removal of the animal from the camp to a quiet and shady location.

3.1.6 Human Health

Flying-foxes, like all animals, carry bacteria and other microorganisms in their guts, some of which are potentially pathogenic to other species. Direct contact with faecal material should be avoided and general hygiene measures taken to reduce the low risk of gastrointestinal and other disease.

Contamination of water supplies by any animal excreta (birds, amphibians and mammals such as Flying-foxes) poses a health risk to humans. Household tanks should be designed to minimise potential contamination, such as using first flush diverters to divert contaminants before they enter water tanks. Trimming vegetation overhanging the catchment area (e.g. the roof of a house) will also reduce wildlife activity and associated potential contamination. Tanks should also be appropriately maintained and flushed, and catchment areas regularly cleaned to remove potential contaminants.

Public water supplies are regularly monitored for harmful microorganisms, and are filtered and disinfected before being distributed. Management plans for community supplies should consider whether any large congregation of animals, including Flying-foxes, occurs near the supply or

catchment area. Where they do occur, increased frequency of monitoring should be considered to ensure early detection and management of contaminants.

Flying-foxes, like all animals, carry pathogens that may pose human health risks. Many of these are viruses which cause only asymptomatic infections in Flying-foxes themselves but may cause significant disease in other animals that are exposed. In Australia the most well-defined of these include Australian bat lyssavirus (ABLV), Hendra virus (HeV) and Menangle virus. Specific information on these viruses is provided in Appendix 3: Human and Animal Health.

Outside of an occupational cohort, including wildlife rehabilitators and vets, human exposure to these viruses is extremely rare and similarly transmission rates and incidence of human infection are very low. In addition, HeV infection in humans apparently requires transfer from an infected intermediate equine host and direct transmission from bats to humans has not been reported. Thus despite the fact that human infection with these agents can be fatal, the probability of infection is extremely low and the overall public health risk is judged to be low (Qld Health 2016).

More detail on diseases and Flying-foxes is included in Appendix 3: Human and Animal Health.

3.2 Flying-fox Population Statistics

3.2.1 Grey-headed Flying-fox National Population

Fly-out counts are acknowledged by the scientific community to be the best method currently available of obtaining reliable and reproducible estimates of abundance (if not actual population counts) for Flying-foxes. The available data for 1989 and 1998-2001 has been obtained using the same survey techniques that are widely acknowledged to be appropriate for estimating the abundance of this species.

The data available from the fly-out counts conducted should be regarded as estimates of abundance, rather than precise population counts.

The surveys of 1998-2001 have been much more comprehensive than the 1989 survey in terms of the number of roosts and extent of geographical range included. Despite the significantly increased knowledge of the species roost sites and survey effort, the estimates of abundance obtained indicate a decline in the abundance of the species. Using the maximum estimate from the 1998-2001 surveys (400,000) and the minimum estimate of abundance in 1989 (566,000), the rate of decline of Grey-headed Flying-foxes since 1989 has been in the order of 30%.

A number of experts commented that the projected habitat clearance in northern NSW is the primary ongoing threat to Grey-headed Flying-foxes. One expert stated that annually reliable winter resources are limited in distribution to a narrow coastal strip in northern NSW and Queensland. These coastal areas are targeted for intensive residential development to cater for a projected 25% increase in the human population over the next decade.

3.2.2 Central Coast Flying-fox Population

The National Flying-fox Monitoring Program commenced on the Central Coast in 2013 and includes four Camps of Watanobbi, North Avoca, Everglades, and Wyoming. The site of the Wambina Nature Reserve Camp has also been included in the surveys since 2013 however Flying-foxes have not been recorded at this site since commencement surveys. OEH staff, local council, volunteer ecologists and wildlife rehabilitators assist with the count. The program aimed to establish a reliable benchmark on the size of Flying-fox populations in 2013 and monitor population trends in subsequent years.

The numbers of Flying-foxes (of all species) recorded since 2013 demonstrate a substantial fluctuation in population across the four camps. Factors outside the local area and indeed the

region may affect the numbers of individuals in a camp at any one time. Since the breaking of the drought (and food shortage) in 2010, the Lower Hunter Region of NSW has experienced a number of Eucalyptus flowering events. This is likely to have attracted a large number of Flying-foxes to the region at these times.

The most common species recorded in the Central Coast Council area is the Grey-headed Flying-fox with Black Flying-foxes also observed at the North Avoca Camp.

3.3 Legislative and Regulatory Context

It is acknowledged that at the time of preparing this Management Strategy, the NSW State Government was preparing to overhaul environmental protection legislation and some of the references below are likely to change post July 2017.

The Grey-Headed Flying-fox is listed as a Vulnerable species under the *Environment Protection and Biodiversity Conservation Act* 1999 (EPBC Act) and is therefore considered a 'Matter of National Environmental Significance' and is protected under Commonwealth law.

In 2001, the Grey-headed Flying-fox was listed as a Vulnerable species under the NSW *Threatened Species Conservation Act* 1995 (now the *Biodiversity Conservation Act* 2016). This listing was based on scientific evidence indicating a significant decline in the population of the species and that it is "likely to become endangered unless the circumstances and factors threatening its survival or evolutionary development cease to operate" (NSW Scientific Committee 2001).

This means that if present processes continue the species could become extinct. A draft national recovery plan has also been prepared for the species (DECCW 2009, Geolink 2013). Provisions in the *Biodiversity Conservation Act* 2016 and *Environmental Planning and Assessment Act* 1979 mean that actions likely to adversely affect the species generally require approval or licensing, and that potential impacts on the species require assessment.

OEH prepared the *Flying-fox Camp Management Policy* in 2015, which is intended to empower land managers, primarily local councils, to work with their communities to manage Flying-fox camps effectively. It provides the framework within which OEH will make regulatory decisions. The Policy encourages local councils and other land managers to prepare camp management plans for sites where the local community is affected.

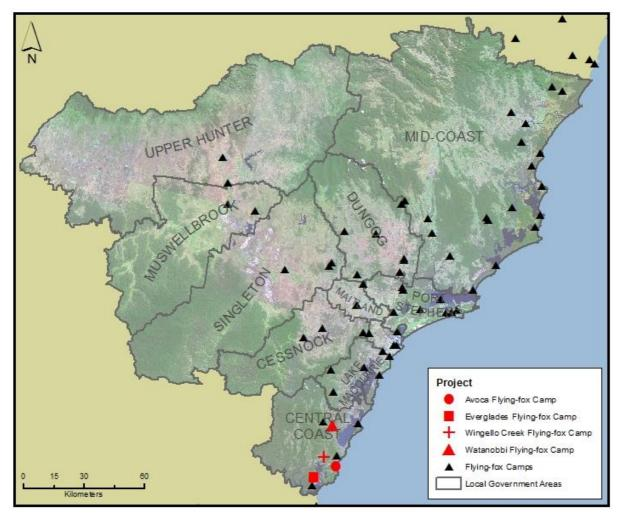
There are numerous State-based legislative instruments that manage and control actions related to Flying-foxes and their habitat, these are discussed below, and in Appendix 4: Summary of Key Legislation

3.4 Regional Context

The Hunter & Central Coast region is home to 58 known Flying-fox camps (see Map 13), 53 of which have observed Flying-foxes roosting in them since 2012. It is highly likely that there are additional camps throughout the vegetated areas (private land and National Parks / State Forest) of the region that are well away from human settlements and are currently unaccounted in the CSIRO National Flying-fox camp Census.

The 2013 Grey-headed Flying-fox Management Strategy for the Lower Hunter developed by GEOlink stated that in the Lower Hunter there were six camps considered critical to Flying-fox survival in the Lower Hunter (these being: Millfield, Martinsville, Morisset, Blackbutt Reserve, Anna Bay, Medowie and Tocal). None of these critical sites are managed via a Camp Management Plan and are currently not subject to conflict with human settlements.

Map 13: Known Flying-fox Camps throughout the Hunter & Central Coast region



The 2013 Strategy also stated that a further six camps (Black Hill, Belmont, Glenrock, Hannan Street, Italia Road and Raymond Terrace) were not critical to survival in the Lower Hunter, and reflecting on changes in Flying-fox roosting patterns in the past 4 years we now know that Black Hill and Hannan Street are no longer utilised as camps, and the Raymond Terrace Camp is now listed as a Nationally Significant site given the number of Flying-foxes now utilising the site for roosting and mating / maternity activities.

During 2012-2017, Flying-fox roosting patterns have changed rapidly throughout the region, with a number of previously important camps being abandoned and small camps becoming much more significant for roosting and breeding of Flying-foxes. The development of local Camp Management Plans and a Regional Strategy will assist councils to address community concerns and work to reduce the possibility of new areas of conflict arising with increased growth of the Central Coast and Hunter Regions.

Ongoing research into Flying-fox behaviour appears to indicate that food shortages precede the abandonment of traditional camps and the creation of new camps. Following the 2010 Flying-fox food shortage (associated with a severe drought in NSW), the number of camps in Sydney increased from 7 to 22. Occupancy of these new camps did not appear to reduce when food supply increased, suggesting that once roosting and feeding patterns change, the roosting behaviour has been adapted and in most cases does not revert back to previous behaviour. This has also played out in the Hunter Region.

Overall the location and extent of Flying-fox camps in NSW has changed significantly since 2002. At that time camps were mostly found in the north of the State, however, in 2015 following food shortages and subsequent flowering events, the Flying-fox population spread south and west. A number of new camps were created inland and on the NSW South Coast. Since 2015, the majority of new camps created have been in vegetated areas quite close to urban areas.

Regional Flying-fox Foraging Preferences

Work is currently being undertaken to identify key Flying-fox foraging areas throughout the region to progress work conducted by GEOLink in 2013. The incorporation of this information into Council's land use plans (and equivalent planning documents) will assist Council to, where possible, preserve areas of high value Flying-fox foraging vegetation, and potentially protect areas suitable for Flying-fox roosting (i.e. not be located in close proximity to human settlements). Although Flying-foxes are wild animals and it is not possible to predict where they will choose to roost, if there are no alternatives to the current conflict camp sites, it can be guaranteed the animals will not move of their own accord.

Flying-foxes have a preference for different native plants, which are productive in each bi-month, although species richness varies through the year. Broad seasonal patterns in the number of productive species are in keeping with other regional areas (Eby & Law 2008). The greatest proportion of dietary species flowers in December and January (14 species, 52%) and species richness reaches low levels from late autumn to early spring (4 species, 15%). Table 14 provides details on the Bi-monthly flowering phenologies of GHFF diet plants found in the Lower Hunter & Central Coast region (based on 2013 vegetation data).

Specific foraging preference assessment has been conducted on the known Camps in Central Coast with details of these provided in earlier sections of this Management Strategy (see Section 2.1.2 for details on Watanobbi; Section 2.2.2 for details on Wyoming / Wingello Creek; Section 2.3.2 for details on North Avoca; and Section 2.4.2 for details on Everglades).

Table 14: Bi-monthly flowering phenologies of GHFF diet plants found in the Lower Hunter & Central Coast region (source: Geolink 2013)

Species	Dec-Jan	Feb-Mar	Apr-May	Jun-Jul	Aug-Sep	Oct-Nov
Angophora costata						Х
A. floribunda	Х					
Banksia integrifolia			Х	Х	х	
Corymbia eximia						х
C. gummifera		х				
C. maculata		х	х	х		
Eucalyptus acmenoides	Х					Х
E. albens				х	Х	
E. amplifolia						Х
E. botryoides	Х					
E. camaldulensis	Х					
E. deanii	Х	х				
E. fibrosa	Х					Х
E. longifolia			х			
E. moluccana		х				
E. paniculata	Х					Х
E. parramattensis	Х					
E. pilularis	Х	Х				
E. piperita	Х					
E. punctata	Х	х				
E. resinifera	Х	х				
E. robusta			х	х		
E. saligna	х	х				
E. siderophloia	Х					Х
E. tereticornis					х	Х
M. quinquenervia		х	х			
S. glomulifera					х	Х

Based on Table 14, there are only 6 species of tree that flower in winter that are preferential food sources for Grey-headed Flying-foxes, as such these species should be subject to protection to assist with Grey-headed Flying-fox survival in the region.

Additionally, a large number of fruit trees are preferred feed trees for Flying-foxes, with 38 species of rainforest trees and lianas in the fruit diet of Grey-headed Flying-foxes occurring within the Lower Hunter & Central Coast region (see Table 15).

Table 15: Fruits in the diet of GHFF that occur in the Lower Hunter & Central Coast region (source: Geolink 2013)

Family Name	Species Name	Common Name
GYMNOSPERMAE		
Podocarpaceae	Podocarpus elatus	Plum Pine
ANGIOSPERMAE		
Apocynaceae	Melodinus australis	Southern Melodinus
Arecaceae	Archontophoenix cunninghamiana	Bangalow Palm
	Livistona australis	Cabbage Palm
Avicenniaceae	Avicennia marina	Grey Mangrove
Caprifoliaceae	Sambucus australasica	Yellow Elderberry
Chenopodiaceae	Rhagodia candolleana	Seaberry Saltbush
Cunoniaceae	Schizomeria ovata	Crabapple
Ebenaceae	Diospyros pentamera	Myrtle Ebony
Ehretiaceae	Ehretia acuminata	Koda
Elaeocarpaceae	Elaeocarpus obovatus	Hard Quandong
	E. reticulatus	Blueberry Ash
Escalloniacae	Polyosma cunninghamii	Featherwood
Icacinaceae	Pennantia cunninghamii	Brown Beech
Meliaceae	Melia azedarach	White Cedar
Monimiaceae	Hedycarya angustifolia	Native Mulberry
Moraceae	Ficus coronata	Creek Sandpaper Fig
	F. fraseri	Sandpaper Fig
	F. macrophylla	Moreton Bay Fig
	F. obliqua	Small-leaved Fig
	F. rubiginosa	Rusty Fig

Based on the foraging modeling, there is evidence to suggest likely food shortages during the winter months. The chance of large (short term) population increases in January – to April due to flowering events should be expected.

If Council wanted to reduce possible impacts on Flying-foxes due to food shortages in Winter months (and potentially reduce conflict with residents due to Flying-foxes foraging in back yards) the opportunity exists to undertake planting and restoration of reserves that support winter flowering plant species, such as *Banksia integrifolia*, *Corymbia maculata*, *Eucalyptus albens*, and *Eucalyptus robusta*.

4 Community Consultation

4.1 Methods

Community consultation with respect to Flying-fox camp management on the Central Coast shall be undertaken in accordance with the Central Coast Council Engagement Framework. The principles of planned community engagement activities are to:

- Listen to the needs and aspirations of the community;
- Understand the opinions, views, interests, issues and potential barriers to participation and be consistent in the approach to engagement;
- Understand the values and rights of each individual and be open and clear about what is being asked;
- Respond be genuine, consider and value the input and close the loop with feedback; and
- Learn from each other, value strengths and build relationships with trust and integrity.

Council is proposing an online survey tool designed specifically to address general Flying-fox management issues (called Flying Fox Engage). The survey seeks to:

- inform the community about the Flying-fox Management Strategy and its objectives;
- gather feedback from the community (those directly impacted or just interested) on the options available around Flying-fox camp management;
- collect useable information on how those options might be enacted (tangible information relating to "how to");
- to improve awareness and manage expectations around the management of Flying-fox camps locally; and
- to give the community a sense of control in the management of camps, helping to reduce the potential for outrage when action takes place.

There are a number of additional engagement methods available to Council depending on the purpose of the engagement. Where Council seeks to engage with communities affected by the presence of Flying-foxes, the engagement methods will be drawn from the following options:

- Face-to-face (e.g. door-knocking, group discussion, drop-in centres, facilitated sessions or conferences);
- On-line (e.g. website, social media, e-panels, ask the experts, online surveys); and
- Passive (signage, articles, media, pamphlets).

4.2 Stakeholders / Interest Groups

There are a range of stakeholders and interest groups who may be directly or indirectly affected by Flying-fox camps in the LGA. The groups in Table 16 are identified as the audience for the community engagement outlined above.

Table 16: Stakeholders and groups with an interest in Flying-foxes on the Central Coast

Audience	Justification
All residents and visitors to the Central Coast	Flying-fox roosting and foraging can be heard and seen by many in the community at various times of the year
Residents living in proximity to a camp	Potential for negative interactions between residents and flying-foxes
Business owners in proximity to a camp	Potential for negative interactions between business owners and their customers and flying-foxes
Civic leaders and influencers (including local, state and federal politicians)	Civic leaders need to be responsive to community concerns and manage legislative risk through Council's management activities
Indigenous community	Significance of Flying-foxes in local indigenous heritage held by the Bahtabah Local Aboriginal Land Council, Biraban Local Aboriginal Land Councils and the Darkinjung Local Aboriginal Land Council
Schools in proximity to a camp (administration, teachers, parents and students)	Potential for health concerns
Hospitals, medical practices, Dept. of Health	Interested in human health issues related to Flying-fox / human contact in general
Equine facilities within 20 km of a camp and equine veterinarians	Hendra virus risk and appropriate mitigation measures can be communicated
Orchardists and fruit growers within 20 km of a camp	Flying-foxes can cause crop damage
Airport managers	Aircraft can accidently strike Flying-foxes
Wildlife rehabilitators, rehabilitators and conservation organisations	Provides support to bats through promotion, protection, information, nurture and conservation activities
Researchers that have an interest in Flying- fox behaviour, biology and conservation	Information gathered by the community or Council can support research programs
Media Newcastle Herald Central Coast Express Advocate Community News ABC Local Radio SEA FM STAR FM 2GO	Local media should be encouraged to deliver timely and correct information to the Central Coast community

5 Management Opportunities

5.1 Management Approach by Central Coast Council

Flying-fox Culling

All Flying-fox species are protected species under the *Biodiversity Conservation Act 2016*, and the Grey-Headed Flying-fox is both a federally listed and NSW listed threatened species, and as such, culling of any Flying-foxes is an unlawful activity.

Culling is not considered a viable camp management action as it is inconsistent with the:

- Commonwealth Environment Protection & Biodiversity Conservation Act 1999;
- •
- NSW Biodiversity Conservation Act 2016
- Firearms Act 1996 or section 96G of the Crimes Act 1900;
- NSW Flying-fox Management Policy 2015; and
- objectives of this Management Strategy.

Culling is considered scientifically ineffective (due to the mobility of the species) and not a preferred management option by the majority of the Central Coast community.

Central Coast Council has developed this LGA-wide strategy to guide the management of Flying-fox conflict issues and to ensure that a consistent approach to addressing issues is applied throughout the LGA regardless of which camp is causing the conflict.

To ensure all appropriate options are available for consideration, this section of the Flying-fox Management Strategy provides details on the available management activities, and details from Council as to whether they are considered suitable for use on the Central Coast (see Table 17). Council has, through the development of this Strategy, assessed the currently occupied camps and management issues that could be applied to develop a list of Strategic Management Actions (see Table 18) and have determined the "trigger" or "catalyst" necessary for Council to consider implementing the management action. Further detail on all Camp Management Options is included in Appendix 5: Camp Management Options.

The intent of this Strategy is to signal to the community the conditions that need to be present prior to any given management action being undertaken. It is noted that the Strategy and the management actions (and their triggers) will be reviewed annually, or if there is a significant change to Flying-fox behaviour in the LGA (see Section 7 for specific details).

5.2 Analysis of Camp Management Options

The NSW Flying-fox Camp Management Policy 2015 and Camp Management Plan Template 2016 provide details on acceptable management activities to manage and mitigate human / bat conflict at camp sites. The management actions are grouped into three levels, as discussed following.

Routine camp management actions (Level 1 actions)

Routine camp management includes actions such as:

- removal of tree limbs or whole trees that pose a genuine health and safety risk, as determined by a qualified arborist;
- weed removal, including removal of priority weeds under the *Biosecurity Act* 2015 or species listed as undesirable by a council;
- trimming of under-storey vegetation or the planting of vegetation;
- minor habitat augmentation for the benefit of the roosting animals;
- mowing of grass and similar grounds-keeping actions that will not create a disturbance to roosting Flying-foxes (by avoiding critical times of the year such as birthing); and
- application of mulch or removal of leaf litter or other material on the ground.

Creation of buffers (Level 2 actions)

Creation of buffers can be effective as management actions to nudge Flying-fox populations away from urban settlements. The intention is to create a physical or visual separation from the camp and actively manage vegetation structure and composition to discourage Flying-foxes from roosting close to built areas.

Actions include:

- clearing or trimming canopy trees at the camp boundary to create a buffer; and
- disturbing animals at the boundary of the camp to encourage roosting away from human settlement.

Camp disturbance or dispersal (Level 3 actions)

Camp dispersal is an action that aims to intentionally move entire camps from one location to another by clearing vegetation or dispersing animals through disturbance by noise, water, smoke or light.

In a review of past flying-fox dispersal actions between 1990 and 2013, Roberts and Eby (2013) found that dispersal attempts were not successful in reducing the number of flying-foxes in a local area, even with substantial financial resourcing. Camp dispersal is challenging for a number of reasons:

- it can be expensive and requires an on-going financial commitment;
- dispersal may result in relocating the animals to nearby vegetation rather than resolving the issue and conflict locally. Past disturbances in Australia have always failed to remove Flyingfoxes from the local area;
- it is not possible to predict where replacement camps would form;
- attempts to disperse camps are often contentious in the local community;
- disturbing Flying-foxes may have an adverse impact on animal health; and
- the cumulative impacts of Flying-fox camp dispersals may negatively impact on the conservation of the species and the ecosystem services Flying-foxes provide.

Table 17 provides details on the various management options available, an assessment of cost and effectiveness of the action to address the various conflict issues. Table 17 also provides details of the assessment undertaken by DI - Lands & Forestry and Council as to the suitability of the actions to be included in the Management Strategy. Section 5.3: Strategic Management Actions, provides

details of the management actions that will be undertaken through the implementation of the Management Strategy.

Table 17: Analysis of management options

Management Option	Relevant Impacts	Cost	Advantages	Disadvantages	Suitability Determination
Level 1 Actions					
Education and awareness programs	Fear of disease Noise Smell Faecal drop	\$	Low cost, promotes conservation of FFs, contributes to attitude change which may reduce general need for camp intervention, increasing awareness and providing options for landholders to reduce impacts can be an effective long-term solution, can be undertaken quickly, will not impact on ecological or amenity value of the site.	Education and advice itself will not mitigate all issues, and may be seen as not doing enough.	This action was deemed suitable.
Property modification (e.g. car cover, pool cover, clothesline cover, air conditioners, double glaze windows, etc.)	Noise Smell Faecal drop Health/wellbeing Property devaluation Lost rental return	\$-\$\$	Property modification is one of the most effective ways to reduce amenity impacts of a camp without dispersal (and associated risks), relatively low cost, promotes conservation of FFs, can be undertaken quickly, will not impact on the site, may add value to the property.	May be cost-prohibitive for private landholders, unlikely to fully mitigate amenity issues in outdoor areas. Costs could be borne through Council / DI - Lands & Forestry receiving funding support through grants enabling cost sharing or resident subsidies.	This action was deemed suitable for residents adjacent to the camp. It is noted that should funding become available, these subsidies can be further explored.

Management Option	Relevant Impacts	Cost	Advantages	Disadvantages	Suitability Determination
Service subsidies (e.g. access to water gurney, etc.)	Noise Smell Faecal drop Health/wellbeing Property devaluation Lost rental return	\$-\$\$	May encourage tolerance of living near a camp, promotes conservation of FFs, can be undertaken quickly, will not impact on the site, would reduce the need for property modification.	May be costly across multiple properties and would incur ongoing costs, may set unrealistic community expectations for other community issues, effort required to determine who would receive subsidies.	This action was deemed suitable for residents adjacent to the camp. It is noted that should funding become available, these subsidies can be further explored.
Routine camp management	Health/wellbeing	\$	Will allow property maintenance, likely to improve habitat, could improve public perception of the site, will ensure safety risks of a public site can be managed. Weed removal has the potential to reduce roost availability and reduce numbers of roosting FFs. To avoid this, weed removal should be staged and alternative roost habitat planted, otherwise activities may constitute a Level 3 action.	Will not generally mitigate amenity impacts for nearby landholders.	This action was deemed suitable.
Provision of artificial roosting habitat	All	\$-\$\$	If successful in attracting FFs away from high conflict areas, artificial roosting habitat in low conflict areas will assist in mitigating all impacts, generally low cost, can be undertaken quickly, promotes FF conservation.	Would need to be combined with other measures (e.g. buffers/alternative habitat creation) to mitigate impacts, previous attempts have had limited success. Ongoing maintenance of structures may be required.	This action may be suitable, although limited success has been experienced by Camp Managers to date. Remains an option for consideration.

Management Option	Relevant Impacts	Cost	Advantages	Disadvantages	Suitability Determination
Protocols to manage incidents	Health/wellbeing	\$	Low cost, will reduce actual risk of negative human/pet–FF interactions, promotes conservation of FFs, can be undertaken quickly, will not impact the site.	Will not generally mitigate amenity impacts.	This action will be included as a risk management response by all responsible land managers.
Research	All	\$	Supporting research to improve understanding may contribute to more effectively mitigating all impacts, promotes FF conservation.	Generally cannot be undertaken quickly, management trials may require further cost input.	This action was deemed more suitable to be included in a regional strategy or plan.
Appropriate land-use planning	All	\$	Likely to reduce future conflict, promotes FF conservation. Identification of degraded sites that may be suitable for long-term rehabilitation for FFs could facilitate offset strategies should clearing be required under Level 2 actions.	Will not generally mitigate current impacts, land-use restrictions may impact the landholder.	This action was deemed suitable.
Do nothing	Nil	Nil	No resource expenditure.	Will not mitigate impacts and unlikely to be considered acceptable by the community.	This action is likely to be employed at sites where there is no Flying-fox / human conflict.
Level 2 Actions					
Buffers through vegetation removal	Noise Smell Health/wellbeing Property devaluation Lost rental return	\$-\$\$	Will reduce impacts, promotes FF conservation, can be undertaken quickly, limited maintenance costs.	Will impact the site, will not generally eliminate impacts, vegetation removal may not be favoured by the community.	This action was deemed suitable, however its applicability at particular sites may be limited.

Management Option	Relevant Impacts	Cost	Advantages	Disadvantages	Suitability Determination
Buffers without vegetation removal (visual, noise or smell deterrents)	Noise Smell Health/wellbeing Damage to vegetation Property devaluation Lost rental return	\$\$	Successful creation of a buffer will reduce impacts, promotes FF conservation, can be undertaken quickly, options without vegetation removal may be preferred by the community.	May impact the site, buffers will not generally eliminate impacts, maintenance costs may be significant, often logistically difficult, limited trials so likely effectiveness unknown.	This action was deemed suitable, however its applicability at particular sites may be limited.
Level 3 Actions					
Nudging	All	\$\$- \$\$\$	If nudging is successful this may mitigate all impacts.	Costly, FFs will continue attempting to re-colonise the area unless combined with habitat modification/ deterrents. Experience at other camps is that this option has had limited success.	Refer to Flying-fox Camp Management Code of Practice 2018 for authorisation required.
Passive dispersal through vegetation management	All at that site but not generally appropriate for amenity impacts only (see Section 8)	\$\$- \$\$\$	If successful can mitigate all impacts at that site, compared with active dispersal: less stress on FFs, less ongoing cost, less restrictive in timing with ability for evening vegetation removal.	Costly, will impact site, risk of removing habitat before outcome known, potential to splinter the camp creating problems at other locations (although less than active dispersal), potential welfare impacts, disturbance to community, negative public perception, unknown conservation impacts, unpredictability makes budgeting and risk assessment difficult, may increase disease risk (see Section 7.1), potential to impact on aircraft safety.	This action was deemed unsuitable.

Management Option	Relevant Impacts	Cost	Advantages	Disadvantages	Suitability Determination
Passive dispersal through water management	All at that site but not generally appropriate for amenity impacts only (see Section 8)	\$\$- \$\$\$	Potential advantages as per with passive dispersal through vegetation removal, however likelihood of success unknown.	Potential disadvantages as per passive dispersal through vegetation removal, however likelihood of success unknown.	This action was deemed unsuitable.
Active dispersal	All at that site but not generally appropriate for amenity impacts only	\$\$\$	If successful can mitigate all impacts at that site, often stated as the preferred method for impacted community members.	May be very costly, often unsuccessful, ongoing dispersal generally required unless combined with habitat modification, potential to splinter the camp creating problems in other locations, potential for significant animal welfare impacts, disturbance to community, negative public perception, unknown conservation impacts, unpredictability makes budgeting and risk assessment difficult, may increase disease risk (see Section 7.1), potential to impact on aircraft safety.	This action was deemed unsuitable.

5.3 Strategic Management Actions

The strategic management priorities included in Table 18 have been determined after consideration of ecological requirements, legislative / policy controls, and land manager responsibilities. The actions have been grouped into the major thematic areas of:

- Governance
- Routine Management
- Infrastructure
- Restoration and Rehabilitation
- Monitoring
- Flying-fox Species Management
- Resident Assistance
- Community Education

The actions included in Table 18 are directly linked to the management actions discussed in Table 17, but have been identified as potential options for implementation at any Flying-fox camps requiring active management, depending on conditions and funding provision. Responsibility for the implementation of these actions will be shared across the various land managers as required. Details of these responsibilities are included in the table.

The management actions included in Table 18 are subject to change following community consultation and any of the review triggers established in Section 7 Evaluation and Review.

Table 18: Management Actions

Action ID	Issue	Actions & guidelines	Responsibility	Trigger / Catalyst for commencement	Council Budget					
1. Resid	1. Resident Assistance									
1.1	Car / clothes- line / swimming pool covers	Provision of these items based upon selection criteria during times of high population occupancy	Council	For residents within 500 m of a camp that has > 20,000 FFs	Subject to grants and other funding					
1.2	Access to gurney / water cleaners to remove bat excrement	Access provided only when trigger reached	Council	For residents within 500 m of a camp that has > 50,000 FFs	Subject to grants and other funding					
1.3	Subsidy support for affected residents to install double glazed windows or air- conditioners	Access provided only when trigger reached	Council	For residents within 500 m of a camp that has > 50,000 FFs	Subject to grants and other funding					

Action ID	Issue	Actions & guidelines	Responsibility	Trigger / Catalyst for commencement	Council Budget	
2. Community Education / Engagement						
2.1	Community Consultation (Flying Fox Engage)	Online survey	Council	Immediately and when assessed as being required in future	Staff time	
2.2	Community Education Kit (written resources)	Develop a kit to assist residents to understand FF movement patterns and reduce conflicts with camps	Council and Hunter JO	Immediately	Staff time	
2.3	Face-to-face engagement through "pop up" consultation sessions	Answer questions and listen to community concerns about FF	Council	On-going as required	Staff time	
2.4	Landcare group engagement	Advise groups on the legislative requirements for working near FF camps	Council	Immediately	Staff time	
3. Resto	ration & Rehabilita	tion				
3.1	Assess native recruitment potential away from boundary	Assessment of vegetation condition improvement in core of site, to make boundary less attractive for roosting (e.g. plant Casuarina glauca)	Land manager	A site assessment recommends that a buffer is needed	Subject to grant or other funding	
3.2	Develop site action plan in consultation with OEH to encourage Flying -fox roosting habitat	Identify and target high priority noxious and environmental weeds to encourage regeneration of roosting habitat	Land manager	A site assessment recommends that the site could be improved for FF habitat	As funds are available	
3.3	Implement Site Action Plans to improve Flying - fox habitat	Planting of suitable roosting habitat in cleared and highly disturbed areas	Land manager	A site assessment recommends that the site could be improved for FF habitat	As funds are available	
4. Infrastructure						

Action ID	Issue	Actions & guidelines	Responsibility	Trigger / Catalyst for commencement	Council Budget	
4.1	Signage	Interpretive Signage	Land manager	High potential for FF- human interactions becomes apparent	Subject to grant or other funding	
4.2	Artificial roosts	Natural or artificial structures installed into camp	Land manager	A site assessment recommends that the site could be improved for FF habitat	As funds are available	
5. Flying	g-fox Species Mana	gement				
5.1	Flying-fox rehabilitator response	Respond to calls of injured or dead Flying-foxes	Rehabilitator organisations	Report of injured or stressed animals	Not required	
5.2	Rehabilitator alerts (notification of upcoming events, e.g management activities, heat stress, etc.)	Notification of residents and Rehabilitators of any events that will impact on camp site or Flying-fox population	OEH and other networks	Predicted or known events	Not required	
6. Routi	ne Maintenance					
6.1	Land Management/ Weed Control	Develop a protocol for routine land management activities near camps	Council	A site assessment recommends that land management activities may have an impact on the camp	Staff time	
6.2	Dangerous Trees	Assess impacts on camp and consider required approvals	Land manager	Dangerous trees are reported or noticed upon asset inspections	Staff time	
6.3	Cleaning of Excrement	Use of high pressure water cleaners to remove faecal matter from sidewalks, etc	Land manager	When necessary	Maintenance budget	
7. Monitoring						
7.1	Flying-fox Census	Quarterly Flying-fox animal counts to assist with determining likely national population	CSIRO / Council	Quarterly	Staff time	

Action ID	Issue	Actions & guidelines	Responsibility	Trigger / Catalyst for commencement	Council Budget
7.2	Wildlife / Rehabilitation data collection	Collection and provision of count information, and other data collected when responding to calls	Wildlife / Rehabilitation	Opportunistic	Not required
7.3	Central Coast Bird Observers data collection	Collection and provision of count information, and other data collected	Central Coast Bird Observers	Opportunistic	Not required
7.4	Central Coast Council management data	Collection and dissemination of data related to Flying-foxes, and vegetation that may impact on local or regional Flying-fox populations	Council	Opportunistic	Staff time
8. Gove	rnance				
8.1	Land Use Planning	Provision of spatial information on camps and foraging habitat for planning assessments	Council	As soon as the information is available	Staff time
8.2	Develop and implement Vegetation Management Plans for camp sites	Develop comprehensive Vegetation Management Plans for all camps to manage the control of priority noxious and environmental weeds and address potential environmental management issues (such as nutrient runoff and sedimentation)	Council	As deemed necessary for each camp location	Staff time
8.3	Flying-fox Management Strategy review	Review in 4 years / when FF numbers increase past current capacity	Council	5 yearly	Staff time
8.4	Protocol Development	Fire Management	Council / RFS	2019 commencement	Hunter JO funding
		Heat Stress	Council / OEH		

Action ID	Issue	Actions & guidelines	Responsibility	Trigger / Catalyst for commencement	Council Budget
		Community Response to dead / injured animals	Wildlife Rehabilitators		
		School	Council / Department of Education		
		Hospital	Council / Department of Health		
		Equine	Council / Equine Industry		
		Viticulture	Council / Viticulture Industry		
		Routine Maintenance	Council / OEH		
8.5	Development of Camp Management Plans at specific sites	Use OEH template to develop management actions	Land Manager (in consultation with Council if not on Council land)	If the population and human conflict issues warrant a specific management plan	Staff time

If any of the management actions included in Table 18 require either DI - Lands & Forestry or Council to have authorisation from the Environmental Agency head, this must be sourced prior to works being undertaken.

Management controls on the implementation of any action that directly impacts on the camp and the Flying-foxes are included in Appendix 6: Management Controls and Guidelines. Details of the Protocol for managing dead or injured Flying-foxes is included in Appendix 7: Example Flying-fox Rescue Protocol.

6 Impact Assessment

The majority of actions considered appropriate for application in the Central Coast region are considered Level 1 (routine management actions) as the Land Managers have determined the cost and ongoing issues with Level 3 management actions including nudging, dispersal or culling are inappropriate for use in the LGA and will not be undertaken whilst this current Flying-fox Management Strategy is in force. Giving consideration to the various land managers/ownership, the following guidance is given for any activities undertaken inside or adjacent to Flying-fox camps on the Central Coast (Table 19).

Table 19: Environmental approvals required for various management actions

Land Tenure	Land Management Responsibility	Type of Action	Consent required
Council	Council	Level 1, 2 and 3 actions authorised by the Flying-fox Camp Management Code of Practice	No additional approval needed
		Actions not authorized by the Flying-fox Camp Management Code of Practice	Biodiversity Conservation Licence under the BC Act
Crown	DI-Lands or other	Level 1, 2 and 3 actions authorised by the Flying-fox Camp Management Code of Practice	No additional approval needed
		Actions not authorized by the Flying-fox Camp Management Code of Practice	Biodiversity Conservation Licence under the BC Act
	Council	Level 1, 2 and 3 actions authorised by the Flying-fox Camp Management Code of Practice	No additional approval needed
		Actions not authorized by the Flying-fox Camp Management Code of Practice	Biodiversity Conservation Licence under the BC Act
Private	Private	Level 1	No approval if the action is covered in this Strategy (unless there is chance of harm to Grey-headed Flying-foxes or their habitat). See below.
		Level 2 and 3	A Biodiversity Conservation Licence under the BC Act may provide a defense against compliance action for harm to threatened species, populations, or communities or their habitats. It is up to the proponent to assess the risk of harm to threatened biodiversity. A BC licence may not be required if the assessment indicates that the works or activities are unlikely to

cause harm; or if an existing consent, approval, or certificate, for example, provides a defense against compliance
action if harm occurs.

7 Evaluation and Review

7.1 Triggers for Strategy Review

The Strategy will have a scheduled review 4-yearly (or if Council resolves to review earlier), which will include evaluation of management actions undertaken.

The following may trigger a reactive review of the Strategy:

- changes to relevant policy/legislation;
- new management techniques becoming available;
- outcomes of research that may influence the Strategy;
- incidents associated with a camp;
- community feedback on the Strategy; or
- establishment of a new camp that requires different management actions than those included in the Strategy.

7.2 Approval Processes

Any substantial changes to the Strategy or the Strategy Management Actions will be managed through normal Council processes required to amend strategic documents. Any recommended changes to the Strategy should receive concurrence from the NSW Department of Industry – Lands prior to being submitted to Council for approval.

8 Strategy Administration

This Strategy has been developed in partnership by Council and DI - Lands & Forestry. As land managers and the organisations responsible for servicing the local community, the Strategy will be jointly managed by all parties as detailed below.

8.1 Monitoring and Access

Council and DI - Lands & Forestry will continue to allow site access to CSIRO, LLS and Council to undertake the quarterly Flying-fox Census activities. Wildlife Rehabilitators will be able to access the sites as required to attend to the animals, and record information of relevance to Council, OEH and CSIRO.

Additional monitoring and data collection will occur as opportunities arise.

8.2 Communication

Council and Department of Industry - Lands & Forestry will communicate regularly on management activities across camp sites and the Flying-fox population in the region.

8.3 Funding Commitment

Central Coast Council, and the Department of Industry – Lands & Forestry both have responsibilities to ensure appropriate funding is available to undertake management actions included in this plan. The Plan will operate from 2017 – 2027 and therefore each organisation should ensure funding is identified to finance the management actions listed in camp management plans.

However, DI – Lands & Forestry can only commit funds to areas of critical risk such as public safety issues. Departmental funding will be dependent on application to the DI – Lands & Forestry administered Public Reserves Management Fund Program. Submissions to this program are prioritised on a State-wide basis.

It is expected that an annual work plan, including budget items will be developed by the project team and implemented as required.

9 References and Additional Resources

Aich, P, Potter, AA and Griebel, PJ 2009, 'Modern approaches to understanding stress and disease susceptibility: A review with special emphasis on respiratory disease', *International Journal of General Medicine*, vol. 2, pp. 19–32.

AIHW 2012, *Risk factors contributing to chronic disease*, Cat no. PHE 157, Australian Institute of Health and Welfare, viewed 12 January 2016,

www.aihw.gov.au/WorkArea/DownloadAsset.aspx?id=10737421546.

Australian Museum 2010, *Little Red Flying-fox*, viewed 12 January 2016, <u>australianmuseum.net.au/little-red-flying-fox</u>.

AVA 2015, *Hendra virus*, Australian Veterinary Association, viewed 12 January 2016, www.ava.com.au/hendra-virus.

<u>Birt, P 2000,</u> 'Summary information on the status of the Grey-headed (*Pteropus poliocephalus*) and Black (

CDC 2014, Hendra virus disease (HeV): Transmission, Centers for Disease Control and Prevention, updated 17 March 2014, viewed 12 January 2016, www.cdc.gov/vhf/hendra/transmission/index.html.

Churchill, S 2008, Australian Bats, Allen & Unwin, Crows Nest, NSW.

DECCW 2009, *Draft National Recovery Plan for the Grey-headed Flying-fox* Pteropus poliocephalus, prepared by Dr Peggy Eby for Department of Environment, Climate Change and Water NSW, Sydney, viewed 12 January 2016,

www.environment.nsw.gov.au/resources/threatenedspecies/08214dnrpflyingfox.pdf.

DoE 2013, Matters of National Environmental Significance: Significant Impact Guidelines 1.1, Environment Protection and Biodiversity Conservation Act 1999, Australian Government Department of the Environment, www.environment.gov.au/system/files/resources/42f84df4-720b-4dcf-b262-48679a3aba58/files/nes-guidelines 1.pdf.

DoE 2015, Referral guideline for management actions in grey-headed and spectacled flying-fox camps, Australian Government Department of the Environment, Canberra, viewed 12 January 2016, www.environment.gov.au/system/files/resources/6d4f8ebc-f6a0-49e6-a6b6-82e9c8d55768/files/referral-guideline-flying-fox-camps.pdf.

DoE 2016a, *Pteropus poliocephalus in Species Profile and Threats Database*, Australian Government Department of the Environment, Canberra, viewed 12 January 2016, www.environment.gov.au/cgibin/sprat/public/publicspecies.pl?taxon_id=186.

DPI 2013, *Australian bat lyssavirus*, June 2013 Primefact 1291 2nd edition, Department of Primary Industries, NSW, viewed 12 January 2016,

www.dpi.nsw.gov.au/ data/assets/pdf file/0011/461873/Australian-Bat-lyssavirus.pdf.

DPI 2014, *Hendra virus*, June 2014 Primefact 970 9th edition, Department of Primary Industries, NSW, viewed 12 January 2016,

www.dpi.nsw.gov.au/ data/assets/pdf file/0019/310492/hendra virus primefact 970.pdf.

DPI 2015a, *Hendra virus*, Department of Primary Industries, NSW, viewed 12 January 2016, www.dpi.nsw.gov.au/agriculture/livestock/horses/health/general/hendra-virus.

Eby, P 1991, 'Seasonal movements of Grey-headed Flying-foxes, *Pteropus poliocephalus* (Chiroptera: Pteropodidae) from two maternity roosts in northern New South Wales', *Wildlife Research*, vol. 18, pp. 547–59.

Eby, P 2000, 'The results of four synchronous assessments of relative distribution and abundance of Grey-headed Flying-fox *Pteropus poliocephalus*', Proceedings from workshop to assess the status of the Grey-headed Flying-fox in New South Wales, pp. 66–77.

Ecosure 2011, 'Hendra Virus Risk Assessment for the Gold Coast Equine Precinct: Residual Risk Report', unpublished report to City of Gold Coast.

Ecosure 2016 missing

Edson, D, Field, H, McMichael, L, Jordan, D, Kung, N, Mayer, D and Smith, C 2015, 'Flying-fox Roost Disturbance and Hendra Virus Spillover Risk', *PLoS ONE*, vol. 10, no. 5, viewed 12 January 2016, www.ncbi.nlm.nih.gov/pmc/articles/PMC4446312/pdf/pone.0125881.pdf.

EHP 2012, Living with Wildlife – Flying-foxes, Department of Environment and Heritage Protection, Queensland, updated 14 May 2012, viewed 12 January 2016, www.ehp.qld.gov.au/wildlife/livingwith/flyingfoxes/importance.html.

ELW&P 2015, Flying-foxes, Department of Environment, Land, Water and Planning, State of Victoria.

EPA 2013, Noise Guide for Local Government, Environment Protection Authority, Sydney.

GeoLINK 2012, Lorn Flying-fox management strategy, report prepared for Maitland City Council.

Henry, JP and Stephens-Larson, P 1985, 'Specific effects of stress on disease processes' in Moberg, GP (ed.), *Animal Stress*, American Physiological Society, pp.161–175.

IUCN 2015, *Little red flying-fox*, International Union for the Conservation of Nature, www.iucnredlist.org.

Lunney, D, Richards, G and Dickman, C 2008, *Pteropus poliocephalus*, The IUCN Red List of Threatened Species 2008: e.T18751A8554062, dx.doi.org/10.2305/IUCN.UK.2008.RLTS.T18751A8554062.en.

Markus, N 2002, 'Behaviour of the Black Flying-fox *Pteropus alecto*: 2. Territoriality and courtship', *Acta Chiropterologica*, vol. 4, no. 2, pp.153–166.

Markus, N and Blackshaw, JK 2002, 'Behaviour of the Black Flying-fox *Pteropus alecto*: 1. An ethogram of behaviour, and preliminary characterisation of mother-infant interactions', *Acta Chiropterologica*, vol. 4, no. 2, pp. 137–152.

Markus, N and Hall, L 2004, 'Foraging behaviour of the black flying-fox (*Pteropus alecto*) in the urban landscape of Brisbane, Queensland', *Wildlife Research*, vol. 31, no. 3, pp. 345-355.

McCall, BJ, Field, H, Smith, GA, Storie, GJ and Harrower, BJ 2005, 'Defining the risk of human exposure to Australian bat lyssavirus through potential non-bat animal infection', *CDI*, vol. 29, no. 2, pp. 200–203, www.health.gov.au/internet/main/publishing.nsf/content/cda-cdi2902-pdf-cnt.htm/\$FILE/cdi2902k.pdf.

McConkey, KR, Prasad, S, Corlett, RT, Campos-Arceiz, A, Brodie, JF, Rogers, H and Santamaria, L 2012, 'Seed dispersal in changing landscapes', *Biological Conservation*, vol. 146, pp. 1–13, doi:10.1016/j.biocon.2011.09.018.

McGuckin, MA and Blackshaw, AW 1991, 'Seasonal changes in testicular size, plasma testosterone concentration and body weight in captive flying-foxes (*Pteropus poliocephalus* and *P. scapulatus*)', *Journal of Reproduction and Fertility*, vol. 92, pp. 339–346.

McIlwee, AP and Martin, IL 2002, 'On the intrinsic capacity for increase of Australian flying-foxes', *Australian Zoologist*, vol. 32, no. 1.

Milne, DJ and Pavey, CR 2011, 'The status and conservation of bats in the Northern Territory', in Law, B, Eby, P, Lunney, D and Lumsden, L (eds), *The Biology and Conservation of Australasian Bats*, Royal Zoological Society of NSW, Mosman, NSW, pp. 208–225.

NSW Health 2013, *Rabies and Australian Bat Lyssavirus Infection*, NSW Health, North Sydney, viewed 12 January 2016, www.health.nsw.gov.au/Infectious/factsheets/Pages/Rabies-Australian-Bat-Lyssavirus-Infection.aspx.

OEH 2011a, *Grey-headed Flying-fox vulnerable species listing: NSW Scientific Committee final determination*, Office of Environment and Heritage, Sydney, viewed 12 January 2016, www.environment.nsw.gov.au/determinations/GreyheadedFlyingFoxVulSpListing.htm.

OEH 2011b, NSW Code of Practice for Injured, Sick and Orphaned Protected Fauna, Office of Environment and Heritage, Sydney, viewed 12 January 2016,

www.environment.nsw.gov.au/resources/wildlifelicences/110004FaunaRehab.pdf.

OEH 2012, NSW Code of Practice for Injured, Sick and Orphaned Flying-foxes, Office of Environment and Heritage, Sydney, viewed 12 January 2016,

www.environment.nsw.gov.au/resources/wildlifelicences/120026flyingfoxcode.pdf.

OEH 2015a, Flying-fox Camp Management Plan Template 2015, Office of Environment & Heritage, Sydney, viewed 12 January 2016,

www.environment.nsw.gov.au/resources/threatenedspecies/150102-flyingfoxcamp-template.pdf.

OEH 2015b, *Flying-fox Camp Management Policy 2015*, Office of Environment and Heritage, Sydney, viewed 12 January 2016, www.environment.nsw.gov.au/resources/threatenedspecies/150070-flyingfoxcamp-policy.pdf.

OEH 2015d, *GHFF threatened species profile*, Office of Environment and Heritage, Sydney, viewed 12 January 2016, www.environment.nsw.gov.au/threatenedSpeciesApp/profile.aspx?id=10697

Parry-Jones, KA and Augee, ML 1992, 'Movements of the Grey-headed Flying Foxes (*Pteropus poliocephalus*) to and from a colony site on the central coast of New South Wales', *Wildlife Research*, vol. 19, pp. 331–40.

Pierson, ED and Rainey, WE 1992, 'The biology of flying foxes of the genus Pteropus: A Review', in: Wilson, DE and GL Graham (eds), *Pacific Island Flying Foxes: Proceedings of an International Conservation Conference*, US Department of the Interior – Biological Report no. 90, pp. 1–17.

Qld Health 2016, *Bats and Human Health*, Queensland Health, viewed 12 January 2016, www.health.qld.gov.au/communicablediseases/hendra.asp

Ratcliffe, F 1932, 'Notes on the Fruit Bats (Pteropus spp.) of Australia', *Journal of Animal Ecology*, vol. 1, no. 1, pp. 32–57.

Roberts, BJ 2006, Management of Urban Flying-fox Roosts: Issues of Relevance to Roosts in the Lower Clarence, NSW, Valley Watch Inc, Maclean.

Roberts, BJ, Catterall, CP, Eby, P and Kanowski, J 2012, 'Long-Distance and Frequent Movements of the Flying-Fox *Pteropus poliocephalus*: Implications for Management', *PLoS ONE*, vol. 7, no. 8, e42532.

Roberts, BJ and Eby, P 2013, Review of past flying-fox dispersal actions between 1990-2013, viewed 1 April 2019, www.environment.nsw.gov.au/resources/animals/flying-fox-2014-subs/flyingfoxsub-jenny-beatson-part2.pdf

Roberts, B, Kanowski, J and Catterall, C 2006, *Ecology and Management of Flying-fox Camps in an Urbanising Region*, Rainforest CRC Tropical Forest Landscapes, Issue 5, viewed 12 January 2016, www.rainforest-crc.jcu.edu.au/issues/ITFL flyingfox.pdf.

SEQ Catchments 2012, *Management and Restoration of flying-fox Roosts: Guidelines and Recommendations*, SEQ Catchments Ltd funded by the Australian Government's Caring for Our Country, viewed 12 January 2016, www.environment.nsw.gov.au/resources/animals/flying-fox-2014-subs/flyingfoxsub-jenny-beatson-part3.pdf.

Shinwari, MW, Annand, EJ, Driver, L, Warrilow, D, Harrower, B, Allcock, RJN, Pukallus, D, Harper J, Bingham, J, Kung, N and Diallo, IS 2014, 'Australian bat lyssavirus infection in two horses', *Veterinary Microbiology*, vol. 173, pp. 224–231.

Southerton, SG, Birt, P, Porter, J and Ford, HA 2004, 'Review of gene movement by bats and birds and its potential significance for eucalypt plantation forestry', *Australian Forestry*, vol. 67, no. 1, pp. 45–54.

Tait, J, Perotto-Baldivieso, HL, McKeown, A and Westcott, DA 2014, 'Are Flying-Foxes Coming to Town? Urbanisation of the Spectacled Flying-Fox (*Pteropus conspicillatus*) in Australia', *PLoS ONE*, vol. 9, no. 10, e109810, doi:10.1371/journal.pone.0109810.

Vardon, MJ and Tidemann, CR 1999, 'Flying-foxes (*Pteropus alecto* and *P. scapulatus*) in the Darwin region, north Australia: patterns in camp size and structure', *Australian Journal of Zoology*, vol. 47, pp. 411–423.

Webb, N and Tidemann, C 1995, 'Hybridisation between black (*Pteropus alecto*) and grey-headed (*P. poliocephalus*) flying-foxes (Megachiroptera: Pteropodidae)', *Australian Mammalogy*, vol. 18, pp. 19–26.

Webb, NJ and Tidemann, CR 1996, 'Mobility of Australian flying-foxes, *Pteropus* spp. (Megachiroptera): evidence from genetic variation', *Proceedings of the Royal Society London Series B*, vol. 263, pp. 497–502.

Westcott, DA, Dennis, AJ, Bradford, MG, McKeown, A and Harrington, GN 2008, 'Seed dispersal processes in Australia's Wet Tropics rainforests', in Stork, N and Turton, S, *Living in a dynamic tropical forest landscape*, Blackwells Publishing, Malden, pp. 210–223.

Zurbuchen, A, Landert, L, Klaiber, J, Muller, A, Hein, S and Dorn, S 2010, 'Maximum foraging ranges in solitary bees: only few individuals have the capability to cover long-foraging distances', *Biological Conservation*, vol. 142, no. 3, pp. 669–676.

Appendix 1: Flying-fox Species Profiles

Black flying-fox (Pteropus alecto)



Figure 2: Black Flying-fox indicative species distribution, adapted from OEH 2015a

The Black Flying-fox (BFF) (Figure 2) has traditionally occurred throughout coastal areas from Shark Bay in Western Australia, across Northern Australia, down through Queensland and into NSW (Churchill 2008; OEH 2015a). Since it was first described there has been a substantial southerly shift by the BFF (Webb & Tidemann 1995). This shift has consequently led to an increase in indirect competition with the threatened GHFF, which appears to be favouring the BFF (DoE 2016a).

They forage on the fruit and blossoms of native and introduced plants (Churchill 2008; OEH 2015a), including orchard species at times.

BFF are largely nomadic animals with movement and local distribution influenced by climatic variability and the flowering and fruiting patterns of their preferred food plants. Feeding commonly occurs within 20 km of the camp site (Markus & Hall 2004).

BFF usually roost beside a creek or river in a wide range of warm and moist habitats, including lowland rainforest gullies, coastal stringybark forests and mangroves. During the breeding season camp sizes can change significantly in response to the availability of food and the arrival of animals from other areas.

Grey-headed Flying-fox (Pteropus poliocephalus)

Figure 3: Grey-headed flying-fox indicative species distribution, adapted from OEH 2015a

The grey-headed flying-fox (GHFF) (Figure 3) is found throughout eastern Australia, generally within 200 km of the coast, from Finch Hatton in Queensland to Melbourne, Victoria (OEH 2015d). This species now ranges into South Australia and has been observed in Tasmania (DoE 2016a). It requires foraging resources and camp sites within rainforests, open forests, closed and open woodlands (including melaleuca swamps and banksia woodlands). This species is also found throughout urban and agricultural areas where food trees exist and will raid orchards at times, especially when other food is scarce (OEH 2015a).

All the GHFF in Australia are regarded as one population that moves around freely within its entire national range (Webb & Tidemann 1996; DoE 2015). GHFF may travel up to 100 km in a single night with a foraging radius of up to 50 km from their camp (McConkey et al. 2012). They have been recorded travelling over 500 km over 48 hours when moving from one camp to another (Roberts et al. 2012). GHFF generally show a high level of fidelity to camp sites, returning year after year to the same site, and have been recorded returning to the same branch of a particular tree (SEQ Catchments 2012). This may be one of the reasons Flying-foxes continue to return to small urban bushland blocks that may be remnants of historically-used larger tracts of vegetation.

The GHFF population has a generally annual southerly movement in spring and summer, with their return to the coastal forests of north-east NSW and south-east Queensland in winter (Ratcliffe 1932; Eby 1991; Parry-Jones & Augee 1992; Roberts et al. 2012). This results in large fluctuations in the number of GHFF in NSW, ranging from as few as 20% of the total population in winter up to around 75% of the total population in summer (Eby 2000). They are widespread throughout their range during summer, but in spring and winter are uncommon in the south. In autumn they occupy primarily coastal lowland camps and are uncommon inland and on the south coast of NSW (DECCW 2009).

There is evidence the GHFF population declined by up to 30% between 1989 and 2000 (Birt 2000; Richards 2000 cited in OEH 2011a). There is a wide range of ongoing threats to the survival of the GHFF, including habitat loss and degradation, deliberate destruction associated with the commercial horticulture industry, conflict with humans, infrastructure-related mortality (e.g. entanglement in barbed wire fencing and fruit netting, power line electrocution, etc.) and competition and hybridisation with the BFF (DECCW 2009). For these reasons it is listed as vulnerable to extinction under NSW and federal legislation (see Section 4).

Little red flying-fox (Pteropus scapulatus)

Figure 4: Little red flying-fox indicative species distribution, adapted from OEH 2015a

The little red flying-fox (LRFF) (Figure 4) is widely distributed throughout northern and eastern Australia, with populations occurring across northern Australia and down the east coast into Victoria.

The LRFF forages almost exclusively on nectar and pollen, although will eat fruit at times and occasionally raids orchards (Australian Museum 2010). LRFF often move sub-continental distances in search of sporadic food supplies. The LRFF has the most nomadic distribution, strongly influenced by availability of food resources (predominantly the flowering of eucalypt species) (Churchill 2008), which means the duration of their stay in any one place is generally very short.

Habitat preferences of this species are quite diverse and range from semi-arid areas to tropical and temperate areas, and can include sclerophyll woodland, melaleuca swamplands, bamboo, mangroves and occasionally orchards (IUCN 2015). LRFF are frequently associated with other *Pteropus* species. In some colonies, LRFF individuals can number many hundreds of thousands and they are unique among *Pteropus* species in their habit of clustering in dense bunches on a single branch. As a result, the weight of roosting individuals can break large branches and cause significant structural damage to roost trees, in addition to elevating soil nutrient levels through faecal material (SEQ Catchments 2012).

Throughout its range, populations within an area or occupying a camp can fluctuate widely. There is a general migration pattern in LRFF, whereby large congregations of over one million individuals can be found in northern camp sites (e.g. Northern Territory, North Queensland) during key breeding periods (Vardon & Tidemann 1999). LRFF travel south to visit the coastal areas of south-east Queensland and NSW during the summer months. Outside these periods LRFF undertake regular movements from north to south during winter–spring (July–October) (Milne & Pavey 2011).

Reproduction

Black and grey-headed flying-foxes

Males initiate contact with females in January with peak conception occurring around March to April/May; this mating season represents the period of peak camp occupancy (Markus 2002). Young (usually a single pup) are born six months later from September to November (Churchill 2008). The birth season becomes progressively earlier, albeit by a few weeks, in more northerly populations (McGuckin & Blackshaw 1991), however out of season breeding is common with births occurring later in the year.

Young are highly dependent on their mother for food and thermoregulation. Young are suckled and carried by the mother until approximately four weeks of age (Markus & Blackshaw 2002). At this time they are left at the camp during the night in a crèche until they begin foraging with their mother in January and February (Churchill 2008) and are usually weaned by six months of age around March. Sexual maturity is reached at two years of age with a life expectancy up to 20 years in the wild (Pierson & Rainey 1992).

As such, the critical reproductive period for GHFF and BFF is generally from August (when females are in final trimester) to the end of peak conception around April. Dependent pups are usually present from September to March (see Figure 5).

Little red flying-fox

The LRFF breeds approximately six months out of phase with the other flying-foxes. Peak conception occurs around October to November, with young born between March and June (McGuckin & Blackshaw 1991; Churchill 2008) (Figure 5). Young are carried by their mother for approximately one month then left at the camp while she forages (Churchill 2008). Suckling occurs for several months while young are learning how to forage. LRFF generally birth and rear young in temperate areas (rarely in NSW).

	Jan	Feb	Mar	Apr	May	Jun	Jul	Aug	Sep	Oct	Nov	Dec
GHFF												
BFF												
LRFF												

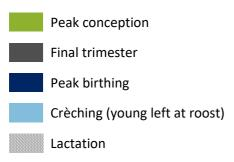


Figure 5: Indicative flying-fox reproductive cycle. Note that LRFF rarely birth and rear young in NSW. The breeding season of all species is variable between years and location, and expert assessment is required to accurately determine phases in the breeding cycle and inform appropriate management timing.

Appendix 2: Rapid Vegetation Assessment

The rapid vegetation assessments undertaken identified the dominant species present throughout the various stratum, as described below.

Watanobbi Camp

Species	Common Name	Stratum	Percentage Cover*
Rubus fruticosus	Blackberry	Ground	4
Casuarina glauca	Swamp Oak	Upper	3
Melaleuca sieberi	-	Mid	2
Ligustrum sinense	Small-leaf Privet	Mid	1
Cinnamomum camphora	Camphor Laurel	Upper	1
Carex appressa	Tall Sedge	Ground	1
Commelina cyanea	Scurvy Grass	Ground	2
Persicaria decipens	Slender Knotweed	Ground	2
Pteridium esculentum	Bracken Fern	Mid	3
Melaleuca nodosa	Prickly-leaved Paperbark	Mid	1
Other Species recorded outside th	e 20 x 20m quadrat		
Ligustrum sinense	Small-leaved Privet	Upper	5
Cinnamomum camphora	Camphor laurel	Upper	3
Parsonsia straminea	Common Silkpod	Upper	2
Casuarina glauca	Swamp Oak	Upper	2
Melaleuca spp.	Paperbark	Mid	2
Ligustrum sinense	Small-leaf Privet	Mid	2
Ligustrum sinense	Small-leaf Privet	Ground	4

^{*=} Exotic Species, Percentage Cover - 1= <5%, 2=5-25%, 3=25-50%, 4=50-75%, 5=>75%, += Endangered species

Wyoming / Wingello Creek Camp

Species	Common Name	Stratum	Percentage Cover*
Syncarpia glomulifera	Turpentine	Upper	1
Livistona australis	Cabbage Tree Palm	Upper	3
Archontophoenix cunninghamiana	Bangalow Palm	Upper	2
Eucalytus saligna	Sydney Blue Gum	Upper	1
Cissus antarctica	Water Vine	Mid	3

^{*=} Exotic Species, Percentage Cover - 1= <5%, 2=5-25%, 3=25-50%, 4=50-75%, 5=>75%, += Endangered species

North Avoca Camp

Species	Common Name	Stratum	Percentage Cover*
Melaleuca stypheloides	Prickly-leaved Tea Tree	Upper	2
Allocasuarina torulosa	Forest Oak	Upper	2
Archontophoenix cunninghamiana	Bangalow Palm	Upper	2
Melaleuca quinquenervia	Broad-leaved Paperbark	Upper	1
Casuarina glauca	Swamp Oak	Upper	2
Ipomea indica	Morning Glory	Mid	4
*Solanum mauritianum	Wild Tobacco	Mid	2
*Verbena bonariensis	Purpletop	Mid	1
Phragmites australis		Mid	2
Alphitonia excelsa	Red Ash	Mid	
Parsonsia straminea	Common Silkpod	Mid	
+Melaleuca biconvexa	Biconvex Paperbark	Mid	1
Musa spp.	Banana Plant	Mid	1

^{*=} Exotic Species, Percentage Cover - 1= <5%, 2=5-25%, 3=25-50%, 4=50-75%, 5=>75%, += Endangered species

Everglades Camp

Species	Common Name	Stratum	Percentage Cover*
Melaleuca quinquenervia	Broad-leaved Paperbark	Upper	4
Ficus coronata	Sandpaper Fig	Mid	2
Casuarina glauca	Swamp Oak	Upper	1
Hydrocotylebonariensis	Large-leaved Pennywort	Ground	3
Commelina cynaea	Scurvy Weed	Ground	2
Glochidion ferdinandi	Cheese Tree	Mid	1
Livistona australis	Cabbage Tree Palm	Ground	1
Viola hederacea	Ivy-leaved Violet	Ground	3
Persicaria decipens	Slender Knotweed	Ground	3
Other Species recorded outside the	e 20 x 20m quadrat		
Eucalyptus robusta	Swamp Mahogany	Upper	
Pteridium esculentum	Bracken Fern	Ground	
Breynia oblongifolia	Coffee Bush	Mid	
Cinnamomum camphora	Camphor Laurel	Upper	
Homalanthus populifolius	Bleeding Heart	Mid	
Pittosporum revolutum	Sweet Pittosporum	Mid	

^{*=} Exotic Species, Percentage Cover - 1= <5%, 2=5-25%, 3=25-50%, 4=50-75%, 5=>75%, += Endangered species

Appendix 3: Human and Animal Health

Flying-foxes, like all animals, carry pathogens that may pose human health risks. Many of these are viruses which cause only asymptomatic infections in Flying-foxes themselves but may cause significant disease in other animals that are exposed. In Australia the most well-defined of these include Australian bat lyssavirus (ABLV), Hendra virus (HeV) and Menangle virus.

Outside of an occupational cohort, including wildlife rehabilitators and vets, human exposure to these viruses is extremely rare and similarly transmission rates and incidence of human infection are very low. In addition, HeV infection in humans apparently requires transfer from an infected intermediate equine host and direct transmission from bats to humans has not been reported. Thus despite the fact that human infection with these agents can be fatal, the probability of infection is extremely low and the overall public health risk is judged to be low (Qld Health 2016).

Disease and flying-fox management

A recent study at several camps before, during and after disturbance (Edson et al. 2015) showed no statistical association between HeV prevalence and flying-fox disturbance. However the consequences of chronic or ongoing disturbance and harassment and its effect on HeV infection were not within the scope of the study and are therefore unknown.

The effects of stress are linked to increased susceptibility and expression of disease in both humans (AIHW 2012) and animals (Henry & Stephens-Larson 1985; Aich et. al. 2009), including reduced immunity to disease.

Therefore it can be assumed that management actions which may cause stress (e.g. dispersal), particularly over a prolonged period or at times where other stressors are increased (e.g. food shortages, habitat fragmentation, etc.), are likely to increase the susceptibility and prevalence of disease within the flying-fox population, and consequently the risk of transfer to humans.

Furthermore, management actions or natural environmental changes may increase disease risk by:

- forcing flying-foxes into closer proximity to one another, increasing the probability of disease transfer between individuals and within the population
- resulting in abortions and/or dropped young if inappropriate methods are used during critical periods of the breeding cycle. This will increase the likelihood of direct interaction between flying-foxes and the public, and potential for disease exposure
- adoption of inhumane methods with potential to cause injury which would increase the likelihood of the community coming into contact with injured/dying flying-foxes.

The potential to increase disease risk should be carefully considered as part of a full risk assessment when determining the appropriate level of management and the associated mitigation measures required.

Australian bat lyssavirus

ABLV is a rabies-like virus that may be found in all flying-fox species on mainland Australia. It has also been found in an insectivorous microbat and it is assumed it may be carried by any bat species. The probability of human infection with ABLV is very low with less than 1% of the flying-fox population being affected (DPI 2013) and transmission requiring direct contact with an infected animal that is secreting the virus. In Australia three people have died from ABLV infection since the virus was identified in 1996 (NSW Health 2013).

Domestic animals are also at risk if exposed to ABLV. In 2013, ABLV infections were identified in two horses (Shinwari et al. 2014). There have been no confirmed cases of ABLV in dogs in Australia; however, transmission is possible (McCall et al. 2005) and consultation with a veterinarian should be sought if exposure is suspected.

Transmission of the virus from bats to humans is through a bite or scratch, but may have potential to be transferred if bat saliva directly contacts the eyes, nose, mouth or broken skin. ABLV is unlikely to survive in the environment for more than a few hours, especially in dry environments that are exposed to sunlight (NSW Health 2013).

Transmission of closely related viruses suggests that contact or exposure to bat faeces, urine or blood does not pose a risk of exposure to ABLV, nor does living, playing or walking near bat roosting areas (NSW Health 2013).

The incubation period in humans is assumed similar to rabies and variable between two weeks and several years. Similarly the disease in humans presents essentially the same clinical picture as classical rabies. Once clinical signs have developed the infection is invariably fatal. However, infection can easily be prevented by avoiding direct contact with bats (i.e. handling). Pre-exposure vaccination provides reliable protection from the disease for people who are likely to have direct contact with bats, and it is generally a mandatory workplace health and safety requirement that all persons working with bats receive pre-vaccination and have their level of protection regularly assessed. Like classical rabies, ABLV infection in humans also appears to be effectively treated using post-exposure vaccination and so any person who suspects they have been exposed should seek immediate medical treatment. Post-exposure vaccination is usually ineffective once clinical manifestations of the disease have commenced.

If a person is bitten or scratched by a bat they should:

- wash the wound with soap and water for at least five minutes (do not scrub)
- contact their doctor immediately to arrange for post-exposure vaccinations.

If bat saliva contacts the eyes, nose, mouth or an open wound, flush thoroughly with water and seek immediate medical advice.

Hendra virus

Flying-foxes are the natural host for Hendra virus (HeV), which can be transmitted from flying-foxes to horses. Infected horses sometimes amplify the virus and can then transmit it to other horses, humans and on two occasions, dogs (DPI 2014). There is no evidence that the virus can be passed directly from flying-foxes to humans or to dogs (AVA 2015). Clinical studies have shown cats, pigs, ferrets and guinea pigs can carry the infection (DPI 2015a).

Although the virus is periodically present in flying-fox populations across Australia, the likelihood of horses becoming infected is low and consequently human infection is extremely rare. Horses are thought to contract the disease after ingesting forage or water contaminated primarily with flying-fox urine (CDC 2014).

Humans may contract the disease after close contact with an infected horse. HeV infection in humans presents as a serious and often fatal respiratory and/or neurological disease and there is currently no effective post-exposure treatment or vaccine available for people. The mortality rate in horses is greater than 70% (DPI 2014). Since 1994, 81 horses have died and four of the seven people infected with HeV have lost their lives (DPI 2014).

Previous studies have shown that HeV spillover events have been associated with foraging flying-foxes rather than camp locations. Therefore risk is considered similar at any location within the range of flying-fox species and all horse owners should be vigilant. Vaccination of horses can protect

horses and subsequently humans from infection (DPI 2014), as can appropriate horse husbandry (e.g. covering food and water troughs, fencing flying-fox foraging trees in paddocks, etc.).

Although all human cases of HeV to date have been contracted from infected horses and direct transmission from bats to humans has not yet been reported, particular care should be taken by select occupational groups that could be uniquely exposed. For example, persons who may be exposed to high levels of HeV via aerosol of heavily contaminated substrate should consider additional PPE (e.g. respiratory filters), and potentially dampening down dry dusty substrate.

Menangle virus

Menangle virus (also known as bat paramyxovirus no. 2) was first isolated from stillborn piglets from a NSW piggery in 1997. Little is known about the epidemiology of this virus, except that it has been recorded in flying-foxes, pigs and humans (AVA 2015). The virus caused reproductive failure in pigs and severe febrile (flu-like) illness in two piggery workers employed at the same Menangle piggery where the virus was recorded (AVA 2015). The virus is thought to have been transmitted to the pigs from flying-foxes via an oral–faecal matter route (AVA 2015). Flying-foxes had been recorded flying over the pig yards prior to the occurrence of disease symptoms. The two infected piggery workers made a full recovery and this has been the only case of Menangle virus recorded in Australia.

General health considerations

Flying-foxes, like all animals, carry bacteria and other microorganisms in their guts, some of which are potentially pathogenic to other species. Direct contact with faecal material should be avoided and general hygiene measures taken to reduce the low risk of gastrointestinal and other disease.

Contamination of water supplies by any animal excreta (birds, amphibians and mammals such as flying-foxes) poses a health risk to humans. Household tanks should be designed to minimise potential contamination, such as using first flush diverters to divert contaminants before they enter water tanks. Trimming vegetation overhanging the catchment area (e.g. the roof of a house) will also reduce wildlife activity and associated potential contamination. Tanks should also be appropriately maintained and flushed, and catchment areas regularly cleaned to remove potential contaminants.

Public water supplies are regularly monitored for harmful microorganisms, and are filtered and disinfected before being distributed. Management plans for community supplies should consider whether any large congregation of animals, including flying-foxes, occurs near the supply or catchment area. Where they do occur, increased frequency of monitoring should be considered to ensure early detection and management of contaminants.

Appendix 4: Summary of Key Legislation

OEH recommends that councils and other land managers prepare a Camp Management Plan, regardless of the legislation under which the proposed management activities are to be assessed. This will ensure that the land manager and surrounding communities are clear about the proposed management, and that appropriate consideration is given to the conservation and welfare of threatened species, the needs and interests of the surrounding community, and a range of other factors.

Local Government Legislation

Local government is required to prepare planning schemes (including Environmental Planning Instruments and Development Control Plans) consistent with provisions under the *Environmental Planning and Assessment Act* 1979 (EP&A Act).

Local Environment Plans are environmental planning instruments that are legal documents and that relate to a local government area. Other environmental planning instruments, such as State Environmental Planning Policies (SEPPs), may relate to the whole or part of the state. A development control plan provides detailed planning and design guidelines to support the planning controls in a Local Environment Plan, but they are not legal documents.

Planning schemes enable a local government authority to manage growth and change in their local government area (LGA) through land use and administrative definitions, zones, overlays, infrastructure planning provisions, assessment codes and other administrative provisions. A planning scheme identifies the kind of development requiring approval, as well as zoning all areas within the LGA based on the environmental values and development requirements of that land. Planning schemes could potentially include a Flying-fox habitat overlay, and may designate some habitat as Flying-fox conservation areas.

State Government Legislation

Flying-fox Camp Management Policy 2015

The Flying-fox Camp Management Policy 2015 (the Policy) has been developed to empower land managers, primarily local councils, to work with their communities to manage Flying-fox camps effectively. It provides the framework within which OEH will make regulatory decisions. In particular, the Policy strongly encourages local councils and other land managers to prepare Camp Management Plans for sites where the local community is affected.

Biodiversity Conservation Act 2016

The purpose of the *Biodiversity Conservation Act* 2016 (BC Act) is to conserve biodiversity and maintain a healthy, productive and resilient environment. The Grey-headed Flying-fox is listed as threatened under the BC Act (see also Why the Grey-headed Flying-fox is listed as a threatened species).

An assessment of impacts is required for any threatened species or their habitat or ecological community that may be impacted by actions proposed in the Plan.

Section 6.12 of the Act requires that a Biodiversity Development Assessment Report is prepared to assess whether the proposed action is likely to have a significant effect on any threatened species or their habitats, or ecological community (note, this is therefore not just applicable to flying-foxes). A species impact statement (SIS) is an available option to the proponent for activities under Part 5 of the EP&A Act. (Appendix A in the Policy provides a flow chart for this process).

National Parks and Wildlife Act 1974

The *National Parks and Wildlife Act 1974* (NPW Act) provides for the conservation of nature, objects, places or features of cultural value and the management of land reserved under this Act.

Note that OEH is unlikely to support any actions proposed in a Camp Management Plan that involves dispersal of Flying-foxes from lands under National Parks and Wildlife Service (NPWS) control.

Prevention of Cruelty to Animals Act 1979

It may be an offence under this Act if there is evidence of unreasonable/unnecessary torment associated with management activities. Adhering to welfare and conservation measures provided in Section 10.3 will ensure compliance with this Act.

Environmental Planning and Assessment Act 1979

The objects of the *Environmental Planning and Assessment Act 1979* (EP&A Act) are to encourage proper management, development and conservation of resources, for the purpose of the social and economic welfare of the community and a better environment. It also aims to share responsibility for environmental planning between different levels of government and promote public participation in environmental planning and assessment.

The EP&A Act is administered by the NSW Department of Planning and Environment.

Development control plans under the Act should consider flying-fox camps so that planning, design and construction of future developments is appropriate to avoid future conflict.

Development under Part 4 of the Act does not require licensing under the BC Act.

Where public authorities such as local councils undertake development under Part 5 of the EP&A Act (known as 'development without consent' or 'activity'), assessment and licensing under the BC Act may not be required. However a full consideration of the development's potential impacts on threatened species will be required in all cases.

Where flying-fox camps occur on private land, land owners are not eligible to apply for development under Part 5 of the EP&A Act. Private land owners should contact Council to explore management options for camps that occur on private land.

Rural Fires Act 1997

The objects of this Act are to prevent, mitigate and suppress bushfires and coordinate bush firefighting, while protecting persons from injury or death, and reduce property damage from fire. A permit is generally required from the Rural Fire Service for any fires in the open that are lit during the local Bush Fire Danger Period as determined each year. This may be relevant for fires used to disperse Flying-foxes, or for any burning associated with vegetation management.

Protection of the Environment Operations Act 1997

The main object of the Protection of the Environment Operations Act 1997 (POEO Act) is to set out explicit protection of the environment polices (PEPs) and adopt more innovative approaches to reducing pollution.

The use of smoke as a dispersal mechanism may constitute 'chemical production' under Schedule 1, clause 8 of the POEO Act, so this type of dispersal activity may require a licence under Chapter 3 of the Act.

The POEO Act also regulates noise including 'offensive noise'. The Protection of the Environment Operations (Noise Control) Regulation 2008 (Part 4, Division 2) provides information on the types of noise that can be 'offensive' and for which the Environment Protection Authority (EPA) can issue fines. This may include noise generated as a part of dispersal activities. It is best to discuss the types of noise makers and the sound levels and times these will be generated, along with identified noise receptors, with Council prior to any dispersal. Detailed advice and guidance on noise regulation can be found in the EPA's Noise guide for local government (EPA 2013).

Crown Lands Act 1989

The principles of Crown land management include the observance of environmental protection principles and the conservation of its natural resources, including water, soil, flora, fauna and scenic quality. Any works on land that is held or reserved under the *Crown Lands Act 1989* (including vegetation management and dispersal activities) are an offence under the Act without prior authorisation obtained through the Department of Industry - Lands & Forestry.

Local Government Act 1993

The primary purpose of this Act is to provide the legal framework for an effective, efficient and environmentally responsible, open system of local government. Most relevant to flying-fox management is that it also provides encouragement for the effective participation of local communities in the affairs of local government and sets out guidance on the use and management of community land which may be applicable to land which requires management of Flying-foxes.

State Environmental Planning Policies

SEPPs are environmental planning instruments which address specific planning issues within NSW. These SEPPs often remove power from local councils in order to control specific types of development or development in specific areas. SEPPs often transfer decision-making from Council to the Planning Minister. While there may be others, some of the SEPPs likely to apply at some flying-fox camps are outlined below.

SEPP - Coastal Management

This policy provides additional protection for coastal wetlands by requiring development consent to be obtained before any clearing, draining, filling or construction of levees can occur on a mapped wetland. Camps are unlikely to fall within the bounds of a SEPP 14 wetland, but additional restrictions for vegetation management in these areas may be required if they do.

SEPP 19 - Bushland in Urban Areas

The aim of this policy is to protect and preserve bushland within urban areas which are defined in Schedule 1 of the SEPP. Broadly, this covers most LGAs within the Greater Sydney Region. It does not cover:

- land reserved or dedicated under the National Parks and Wildlife Act 1974
- state forests, flora reserves or timber reserves under the Forestry Act 1916
- land to which SEPP (Western Sydney Parklands) 2009 applies.

Bushland within the designated LGAs may not be disturbed without the consent of the council unless the disturbance is for: bushfire hazard reduction, facilitating recreational use of the bushland in accordance with a plan of management referred to in clause 8 of the policy and essential infrastructure such as electricity, sewerage, gas or main roads. If the land owned by the proponent is

zoned as SEPP 19 bushland, council approval would be required under this SEPP. Council should be contacted to discuss any potential disturbance associated with camp management.

Commonwealth Government Legislation

Environment Protection and Biodiversity Conservation Act 1999

The Commonwealth's *Environment Protection and Biodiversity Conservation Act 1999* (EPBC Act) provides protection for the environment, specifically matters of national environmental significance (MNES). A referral to the Commonwealth DoE is required under the EPBC Act for any action that is likely to significantly impact on an MNES.

MNES under the EPBC Act that relate to Flying-foxes include:

- world heritage sites (where those sites contain Flying-fox camps or foraging habitat)
- wetlands of international importance (where those wetlands contain Flying-fox camps or foraging habitat)
- nationally threatened species and ecological communities.

The Grey-headed Flying-fox (*Pteropus poliocephalus*; GHFF) is listed as a vulnerable species under the EPBC Act, meaning it is an MNES. It is also considered to have a single national population. DoE has developed the Referral guideline for management actions in GHFF and SFF¹ camps (DoE 2015) (the Guideline) to guide whether referral is required for actions pertaining to the GHFF.

The Guideline defines a nationally important GHFF camp as one that has either:

- contained ≥10,000 GHFF in more than one year in the last 10 years, or
- been occupied by more than 2500 GHFF permanently or seasonally every year for the last 10 years.

Provided that management at nationally important camps follows the mitigation standards below, DoE has determined that a significant impact to the population is unlikely, and referral is not likely to be required.

Referral will be required if a significant impact to any other MNES is considered likely as a result of management actions outlined in the Plan. Self-assessable criteria are available in the Significant Impact Guidelines 1.1 (DoE 2013) to assist in determining whether a significant impact is likely; otherwise consultation with DoE will be required.

Mitigation standards

- The action must not occur if the camp contains females that are in the late stages of pregnancy or have dependent young that cannot fly on their own.
- The action must not occur during or immediately after climatic extremes (heat stress event2, cyclone event3), or during a period of significant food stress4.

¹ spectacled flying-fox (*P. conspicillatus*)

² A 'heat stress event' is defined for the purposes of the Australian Government's <u>Referral guideline for management actions in GHFF and SFF camps</u> as a day on which the maximum temperature does (or is predicted to) meet or exceed 38°C.

³ A 'cyclone event' is defined as a cyclone that is identified by the Australian Bureau of Meteorology (www.bom.gov.au/cyclone/index.shtml).

⁴ Food stress events may be apparent if large numbers of low body weight animals are being reported by wildlife carers in the region.

- Disturbance must be carried out using non-lethal means, such as acoustic, visual and/or physical disturbance or use of smoke.
- Disturbance activities must be limited to a maximum of 2.5 hours in any 12 hour period, preferably at or before sunrise or at sunset.
- Trees are not felled, lopped or have large branches removed when flying-foxes are in or near to a tree and likely to be harmed.
- The action must be supervised by a person with knowledge and experience relevant to the
 management of flying-foxes and their habitat, who can identify dependent young and is
 aware of climatic extremes and food stress events. This person must make an assessment of
 the relevant conditions and advise the proponent whether the activity can go ahead
 consistent with these standards.

Appendix 5: Camp Management Options

Following is a description of the various Camp Management Options discussed in Section 5 of the Flying-fox Management Strategy.

Level 1 actions: routine camp management

Education and awareness programs

This management option involves undertaking a comprehensive and targeted flying-fox education and awareness program to provide accurate information to the local community about flying-foxes.

Such a program would include managing risk and alleviating concern about health and safety issues associated with flying-foxes, options available to reduce impacts from roosting and foraging flying-foxes, an up-to-date program of works being undertaken at the camp, and information about flying-fox numbers and flying-fox behaviour at the camp.

Residents should also be made aware that faecal drop and noise at night is mainly associated with plants that provide food, independent of camp location. Staged removal of foraging species such as fruit trees and palms from residential yards, or management of fruit (e.g. bagging, pruning) will greatly assist in mitigating this issue.

Collecting and providing information should always be the first response to community concerns in an attempt to alleviate issues without the need to actively manage flying-foxes or their habitat. Where it is determined that management is required, education should similarly be a key component of any approach. See also Section 3 and incorporate an education and awareness program into any community engagement plan.



Figure 1: Possible components of an education program

An education program may include components shown in Figure 1.

The likelihood of improving community understanding of flying-fox issues is high. However, the extent to which that understanding will help alleviate conflict issues is probably less so. Extensive

education for decision-makers, the media and the broader community may be required to overcome negative attitudes towards flying-foxes.

It should be stressed that a long-term solution to the issue resides with better understanding flying-fox ecology and applying that understanding to careful urban planning and development.

Property modification without subsidies

The managers of land on which a flying-fox camp is located would promote or encourage the adoption of certain actions on properties adjacent or near to the camp to minimise impacts from roosting and foraging flying-foxes (note that approval may be required for some activities, refer to Section 4 for further information):

- Create visual/sound/smell barriers with fencing or hedges. To avoid attracting flying-foxes, species selected for hedging should not produce edible fruit or nectar-exuding flowers, should grow in dense formation between two and five metres (Roberts 2006) (or be maintained at less than 5 metres). Vegetation that produces fragrant flowers can assist in masking camp odour where this is of concern.
- Manage foraging trees (i.e. plants that produce fruit/nectar-exuding flowers) within properties through pruning/covering with bags or wildlife friendly netting, early removal of fruit, or tree replacement.
- Cover vehicles, structures and clothes lines where faecal contamination is an issue, or remove washing from the line before dawn/dusk.
- Move or cover eating areas (e.g. BBQs and tables) within close proximity to a camp or foraging tree to avoid contamination by flying-foxes.
- Install double-glazed windows, insulation and use air-conditioners when needed to reduce noise disturbance and smell associated with a nearby camp.
- Follow horse husbandry and property management guidelines provided at the NSW Department of Primary Industries Hendra virus web page (DPI 2015a).
- Include suitable buffers and other provisions (e.g. covered car parks) in planning of new developments.
- Turn off lighting at night which may assist flying-fox navigation and increase fly-over impacts.
- Consider removable covers for swimming pools and ensure working filter and regular chlorine treatment.
- Appropriately manage rainwater tanks, including installing first-flush systems.
- Avoid disturbing flying-foxes during the day as this will increase camp noise.

The cost would be borne by the person or organisation who modifies the property; however, opportunities for funding assistance (e.g. environment grants) may be available for management activities that reduce the need to actively manage a camp.

Property modification subsidies

Fully funding or providing subsidies to property owners for property modifications may be considered (subject to State Government Funding) to manage the impacts of the flying-foxes. Providing subsidies to install infrastructure may improve the value of the property, which may also offset concerns regarding perceived or actual property value or rental return losses.

The level and type of subsidy would need to be agreed to by the entity responsible for managing the flying-fox camp.

Service subsidies

This management option involves providing property owners with a subsidy to help manage impacts on the property and lifestyle of residents (may be considered subject to State Government Funding). The types of services that could be subsidised include clothes washing, cleaning outside areas and property, car washing or power bills.

Critical thresholds of flying-fox numbers at a camp and distance to a camp may be used to determine when subsidies would apply.

Routine camp maintenance and operational activities

Examples of routine camp management actions are provided in the Policy. These include:

- removal of tree limbs or whole trees that pose a genuine health and safety risk, as determined by a qualified arborist
- weed removal, including removal of priority weeds under the *Biosecurity Act* 2015, or species listed as undesirable by a council
- trimming of understorey vegetation or the planting of vegetation
- minor habitat augmentation for the benefit of the roosting animals
- mowing of grass and similar grounds-keeping actions that will not create a major disturbance to roosting flying-foxes
- application of mulch or removal of leaf litter or other material on the ground.

Protocols should be developed for carrying out operations that may disturb flying-foxes, which can result in excess camp noise. Such protocols could include limiting the use of disturbing activities to certain days or certain times of day in the areas adjacent to the camp, and advising adjacent residents of activity days. Such activities could include lawn-mowing, using chainsaws, whipper-snippers, using generators and testing alarms or sirens.

Revegetation and land management to create alternative habitat

This management option involves revegetating and managing land to create alternative flying-fox roosting habitat through improving and extending existing low-conflict camps or developing new roosting habitat in areas away from human settlement.

Selecting new sites and attempting to attract flying-foxes to them has had limited success in the past, and ideally habitat at known camp sites would be dedicated as a flying-fox reserve. However, if a staged and long-term approach is used to make unsuitable current camps less attractive, whilst concurrently improving appropriate sites, it is a viable option (particularly for the transient and less selective LRFF). Supporting further research into flying-fox camp preferences may improve the potential to create new flying-fox habitat.

When improving a site for a designated flying-fox camp, preferred habitat characteristics detailed in Section 6.4 should be considered.

Foraging trees planted amongst and surrounding roost trees (excluding in/near horse paddocks) may help to attract flying-foxes to a desired site. They will also assist with reducing foraging impacts in residential areas. Consideration should be given to tree species that will provide year-round food, increasing the attractiveness of the designated site. Depending on the site, the potential negative impacts to a natural area will need to be considered if introducing non-indigenous plant species.

The presence of a water source is likely to increase the attractiveness of an alternative camp location. Supply of an artificial water source should be considered if unavailable naturally, however this may be cost-prohibitive.

Potential habitat mapping using camp preferences (see Section 6.4) and suitable land tenure can assist in initial alternative site selection. A feasibility study would then be required prior to site designation to assess likelihood of success and determine the warranted level of resource allocated to habitat improvement.

Provision of artificial roosting habitat

This management option involves constructing artificial structures to augment roosting habitat in current camp sites or to provide new roosting habitat. Trials using suspended ropes have been of limited success as flying-foxes only used the structures that were very close to the available natural roosting habitat. It is thought that the structure of the vegetation below and around the ropes is important.

Protocols to manage incidents

This management option involves implementing protocols for managing incidents or situations specific to particular camps. Such protocols may include 'bat watch' patrols at sites that host vulnerable people, management of pets at sites popular for walking dogs or heat stress incidents (when the camp is subjected to extremely high temperatures leading to flying-foxes changing their behaviour and/or dying).

Participation in research

This management option involves participating in research to improve knowledge of flying-fox ecology to address the large gaps in our knowledge about flying-fox habits and behaviours and why they choose certain sites for roosting. Further research and knowledge sharing at local, regional and national levels will enhance our understanding and management of flying-fox camps.

Appropriate land-use planning

Land-use planning instruments may be able to be used to ensure adequate distances are maintained between future residential developments and existing or historical flying-fox camps. While this management option will not assist in the resolution of existing land-use conflict, it may prevent issues for future residents.

Property acquisition

Property acquisition may be considered if negative impacts cannot be sufficiently mitigated using other measures. This option will clearly be extremely expensive, however is likely to be more effective than dispersal and in the long-term may be less costly.

Do nothing

The management option to 'do nothing' involves not undertaking any management actions in relation to the flying-fox camp and leaving the situation and site in its current state.

Level 2 actions: in-situ management

Buffers

Buffers can be created through vegetation removal and/or the installation of permanent/semi-permanent deterrents.

Creating buffers may involve planting low-growing or spiky plants between residents or other conflict areas and the flying-fox camp. Such plantings can create a visual buffer between the camp and residences or make areas of the camp inaccessible to humans.

Buffers greater than 300 metres are likely to be required to fully mitigate amenity impacts (SEQ Catchments 2012). The usefulness of a buffer to mitigate odour and noise impacts generally declines if the camp is within 50 metres of human habitation (SEQ Catchments 2012), however any buffer will assist and should be as wide as the site allows.

Buffers through vegetation removal

Vegetation removal aims to alter the area of the buffer habitat sufficiently so that it is no longer suitable as a camp. The amount required to be removed varies between sites and camps, ranging from some weed removal to removal of most of the canopy vegetation.

Any vegetation removal should be done using a staged approach, with the aim of removing as little native vegetation as possible. This is of particular importance at sites with other values (e.g. ecological or amenity), and in some instances the removal of any native vegetation will not be appropriate. Thorough site assessment (further to desktop searches) will inform whether vegetation management is suitable (e.g. can impacts to other wildlife and/or the community be avoided?).

Removing vegetation can also increase visibility into the camp and noise issues for neighbouring residents which may create further conflict.

Suitable experts should be consulted to assist selective vegetation trimming/removal to minimise vegetation loss and associated impacts.

The importance of under- and mid-storey vegetation in the buffer area for flying-foxes during heat stress events also requires consideration.

Buffers without vegetation removal

Permanent or semi-permanent deterrents can be used to make buffer areas unattractive to flying-foxes for roosting, without the need for vegetation removal. This is often an attractive option where vegetation has high ecological or amenity value.

While many deterrents have been trialled in the past with limited success, there are some options worthy of further investigation:

- Visual deterrents Visual deterrents such as plastic bags, fluoro vests (GeoLINK 2012) and balloons (Ecosure 2016, pers. comm.) in roost trees have shown to have localised effects, with flying-foxes deterred from roosting within 1–10 metres of the deterrents. The type and placement of visual deterrents would need to be varied regularly to avoid habituation.
- Noise emitters on timers Noise needs to be random, varied and unexpected to avoid flying-foxes habituating. As such these emitters would need to be portable, on varying timers and a diverse array of noises would be required. It is likely to require some level of additional disturbance to maintain its effectiveness, and ways to avoid disturbing flyingfoxes from desirable areas would need to be identified. This is also likely to be disruptive to nearby residents.
- Smell deterrents For example, bagged python excrement hung in trees has previously had a localised effect (GeoLINK 2012). The smell of certain deterrents may also impact nearby residents, and there is potential for flying-foxes to habituate.
- Canopy-mounted water sprinklers This method has been effective in deterring flying-foxes during dispersals (Ecosure personal experience), and a current trial in Queensland is showing promise for keeping flying-foxes out of designated buffer zones. This option can be

logistically difficult (installation and water sourcing) and may be cost-prohibitive. Design and use of sprinklers need to be considerate of animal welfare and features of the site. For example, misting may increase humidity and exacerbate heat stress events, and overuse may impact other environmental values of the site.

Note that any deterrent with a high risk of causing inadvertent dispersal may be considered a Level 3 action.

The use of visual deterrents, in the absence of effective maintenance, could potentially lead to an increase in rubbish in the natural environment.

Noise attenuation fencing

Noise attenuation fencing could be installed in areas where the camp is particularly close to residents. This may also assist with odour reduction, and perspex fencing could be investigated to assist fence amenity. Although expensive to install, this option could negate the need for habitat modification, maintaining the ecological values of the site, and may be more cost-effective than ongoing management.

Level 3 actions: disturbance or dispersal

Nudging

Noise and other low intensity active disturbance restricted to certain areas of the camp can be used to encourage flying-foxes away from high conflict areas. This technique aims to actively 'nudge' flying-foxes from one area to another, while allowing them to remain at the camp site.

Unless the area of the camp is very large, nudging should not be done early in the morning as this may lead to inadvertent temporary dispersal of flying-foxes from the entire camp site and increased stress on the animals. Disturbance during the day should be limited in frequency and duration (e.g. up to four times per day for up to 10 minutes each) to avoid welfare impacts. As with dispersal, it is also critical to avoid periods when dependent young are present (as identified by a flying-fox expert).

Dispersal

Dispersal aims to encourage a camp to move to another location, through either disturbance or habitat modification. However, experience shows that flying-foxes rarely move more than 600m from the original camp site.

There is a range of potential risks, costs and legal implications that are greatly increased with dispersal (compared with in-situ management as above). These include:

- impact on animal welfare and flying-fox conservation;
- splintering the camp into other locations nearby that are equally or more problematic;
- shifting the issue to another area within the locality;
- impact on habitat value;
- effects on the flying-fox population, including disease status and associated public health risk;
- impacts to nearby residents associated with ongoing dispersal attempts;
- excessive initial and/or ongoing capacity and financial investment;
- negative public perception and backlash;
- increased aircraft strike risk associated with changed flying-fox movement patterns; and

 unsuccessful management requiring multiple attempts, which may exacerbate all of the above.

Despite these risks, there are some situations where camp dispersal may be considered. Dispersal can broadly be categorised as 'passive' or 'active' as detailed below.

Passive dispersal

Removing vegetation in a staged manner can be used to passively disperse a camp, by gradually making the habitat unattractive so that flying-foxes will disperse of their own accord over time with little stress (rather than being more forcefully moved with noise, smoke, etc.). This is less stressful to flying-foxes, and greatly reduces the risk of splinter colonies forming in other locations (as flying-foxes are more likely to move to other known sites within their camp network when not being forced to move immediately, as in active dispersal).

Generally, a significant proportion of vegetation needs to be removed in order to achieve dispersal of flying-foxes from a camp or to prevent camp re-establishment. For example, 400 flying-foxes abandoned a camp in Bundall, Queensland once 70% of the canopy/mid-storey and 90% of the understorey had been removed (Ecosure 2011). The animals did not leave the local area and formed 3 new camps with no reduction in the population size or resolution to the community conflict (Roberts and Eby 2013). Ongoing maintenance of the site is required to prevent vegetation structure returning to levels favourable for colonisation by flying-foxes. Importantly, at nationally important camps (defined in Section 4.2.1) sufficient vegetation must be retained to accommodate the maximum number of flying-foxes recorded at the site.

This option may be preferable in situations where the vegetation is of relatively low ecological and amenity value, and alternative known permanent camps are located nearby with capacity to absorb the additional flying-foxes. While the likelihood of splinter colonies forming is lower than with active dispersal, if they do form following vegetation modification there will no longer be an option to encourage flying-foxes back to the original site. This must be carefully considered before modifying habitat.

There is also potential to make a camp site unattractive by removing access to water sources. However at the time of writing this method had not been trialled so the likelihood of this causing a camp to be abandoned is unknown. It would also likely only be effective where there are no alternative water sources in the vicinity of the camp.

Active dispersal through disturbance

Dispersal is more effective when a wide range of tools are used on a randomised schedule with animals less likely to habituate (Ecosure pers. obs. 1997–2015). Each dispersal team member should have at least one visual and one aural tool that can be used at different locations on different days (and preferably swapped regularly for alternate tools). Exact location of these and positioning of personnel will need to be determined on a daily basis in response to flying-fox movement and behaviour, as well as prevailing weather conditions (e.g. wind direction for smoke drums).

Active dispersal will be disruptive for nearby residents given the timing and nature of activities, and this needs to be considered during planning and community consultation.

This method does not explicitly use habitat modification as a means to disperse the camp, however if dispersal is successful, some level of habitat modification should be considered. This will reduce the likelihood of flying-foxes attempting to re-establish the camp and the need for follow-up dispersal as a result. Ecological and aesthetic values will need to be considered for the site, with options for modifying habitat the same as those detailed for buffers above.

Early dispersal before a camp is established at a new location

This management option involves monitoring local vegetation for signs of flying-foxes roosting in the daylight hours and then undertaking active or passive dispersal options to discourage the animals from establishing a new camp. Even though there may only be a few animals initially using the site, this option is still treated as a dispersal activity, however it may be simpler to achieve dispersal at these new sites than it would in an established camp. It may also avoid considerable issues and management effort required should the camp be allowed to establish in an inappropriate location.

It is important that flying-foxes feeding overnight in vegetation are not mistaken for animals establishing a camp.

Maintenance dispersal

Maintenance dispersal refers to active disturbance following a successful dispersal to prevent the camp from re-establishing. It differs from initial dispersal by aiming to discourage occasional overflying individuals from returning, rather than attempting to actively disperse animals that have been recently roosting at the site. As such, maintenance dispersal may have fewer timing restrictions than initial dispersal, provided that appropriate mitigation measures are in place (see Section 10).

Unlawful activities

Culling

Culling is addressed here as it is often raised by community members as a preferred management method; however, culling is contrary to the purpose of the BC Act and will not be permitted as a method to manage flying-fox camps.

Appendix 6: Management Controls and Guidelines

Stop work triggers

The management program will cease and will not recommence or progress to subsequent levels without consulting OEH if:

- any of the animal welfare triggers occur on more than two days during the program, such as unacceptable levels of stress (see Table 20)
- there is a flying-fox injury or death
- a new camp/camps appear to be establishing
- impacts are created or exacerbated at other locations
- there appears to be potential for conservation impacts (e.g. reduction in breeding success identified through independent monitoring)
- standard measures to avoid impacts (detailed in Section 10.3) cannot be met.

Management may also be terminated at any time if:

- unintended impacts are created for the community around the camp
- allocated resources are exhausted.

Dispersal will cease if:

- in the opinion of the land manager or OEH, there is ongoing proliferation of splinter colonies in unsuitable locations (as determined by the land manager or OEH)
- splinter camps become established in inappropriate locations and for ecological, social or other reasons, a dispersal at the splinter location is not appropriate (as determined by the land manager or OEH).

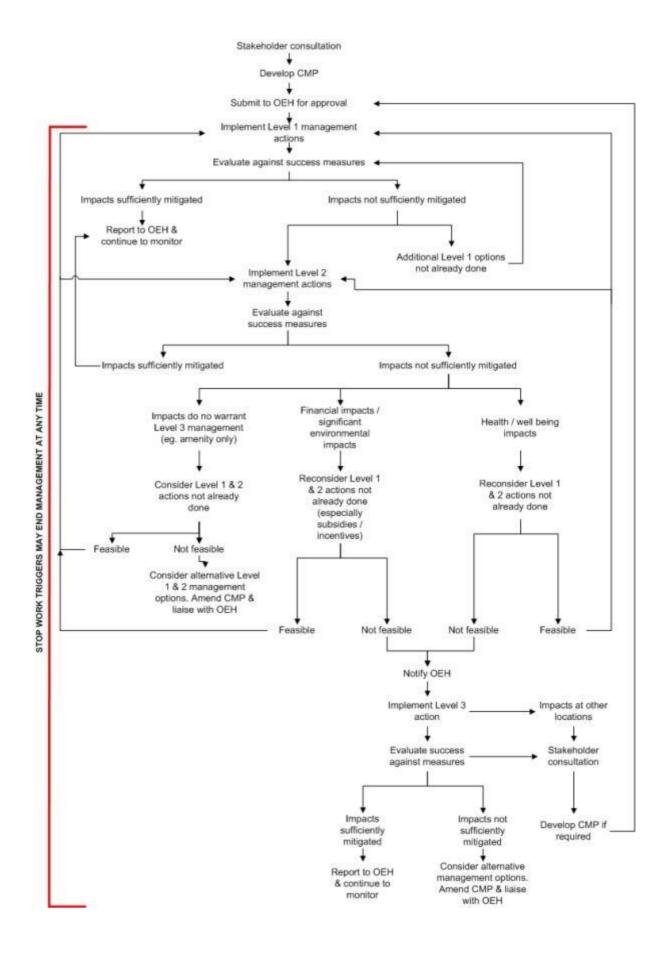
If a dispersal program is stopped it may be permanently abandoned and other strategies considered, or reassessed and resumed in consultation with OEH.

Planned action for potential impacts during management

Table 20: A person with experience in flying-fox behaviour will monitor for welfare triggers and direct works in accordance with the criteria below

Welfare trigger	Signs	Action
Unacceptable levels of stress	If any individual is observed: panting saliva spreading located on or within 2 m of the ground	Works to cease for the day.
Fatigue	In-situ management more than 30% of the camp takes flight individuals are in flight for more than 5 minutes flying-foxes appear to be leaving the camp Dispersal low flying laboured flight settling despite dispersal efforts	In-situ management Works to cease and recommence only when flying-foxes have settled* / move to alternative locations at least 50 m from roosting animals. Dispersal Works to cease for the day.
Injury/death	a flying-fox appears to have been injured/killed on site (including aborted foetuses) any flying-fox death is reported within 1 km of the dispersal site that appears to be related to the dispersal females in final trimester dependent/crèching young present loss of condition evident	Works to cease immediately and OEH notified AND rescheduled OR adapted sufficiently so that significant impacts (e.g. death/injury) are highly unlikely to occur, as confirmed by an independent expert) OR stopped indefinitely and alternative management options investigated.

^{*} maximum of two unsuccessful attempts to recommence work before ceasing for the day.



Standard Measures to Avoid Impacts

The following mitigation measures will be complied with at all times during Plan implementation.

All Management Activities

- All personnel will be appropriately experienced, trained and inducted. Induction will include each person's responsibilities under this Plan.
- All personnel will be briefed prior to the action commencing each day, and debriefed at the end of the day.
- Works will cease and OEH consulted in accordance with the 'stop work triggers' section of the Plan.
- Large crews will be avoided where possible.
- The use of loud machinery and equipment that produces sudden impacts/noise will be limited. Where loud equipment (e.g. chainsaws) is required they will be started away from the camp and allowed to run for a short time to allow flying-foxes to adjust.
- Activities that may disturb flying-foxes at any time during the year will begin as far from the camp as possible, working towards the camp gradually to allow flying-foxes to habituate.
- Any activity likely to disturb flying-foxes so that they take flight will be avoided during the day during the sensitive GHFF/BFF birthing period (i.e. when females are in final trimester or the majority are carrying pups, generally August December) and avoided altogether during crèching (generally November/December to February). Where works cannot be done at night after fly-out during these periods, it is preferable they are undertaken in the late afternoon close to or at fly-out. If this is also not possible, a person experienced in flying-fox behaviour will monitor the camp for at least the first two scheduled actions (or as otherwise deemed to be required by that person) to ensure impacts are not excessive and advise on the most appropriate methods (e.g. required buffer distances, approach, etc.).
- OEH will be immediately contacted if LRFF are present between March and October, or are identified as being in final trimester / with dependent young.
- Non-critical maintenance activities will ideally be scheduled when the camp is naturally
 empty. Where this is not possible (e.g. at permanently occupied camps) they will be
 scheduled for the best period for that camp (e.g. when the camp is seasonally lower in
 numbers and breeding will not be interrupted, or during the non-breeding season, generally
 May to July).
- Works will not take place in periods of adverse weather including strong winds, sustained
 heavy rains, in very cold temperatures or during periods of likely population stress (e.g. food
 bottlenecks). Wildlife rehabilitators will be consulted to determine whether the population
 appears to be under stress.
- Works will be postponed on days predicted to exceed 35°C (or ideally 30°C), and for one day
 following a day that reached ≥35°C. If an actual heat stress event has been recorded at the
 camp or at nearby camps, a rest period of several weeks will be scheduled to allow affected
 flying-foxes to fully recover. See the OEH fact sheet on 'Responding to heat stress in flyingfox camps'.

- Evening works may commence after fly-out. Noise generated by the works should create a
 first stage disturbance, with any remaining flying-foxes taking flight. Works should be paused
 at this stage to monitor for any remaining flying-foxes (including crèching young, although
 December February should be avoided for this reason) and ensure they will not be
 impacted. All Level 1 and 2 works (including pack up) will cease by 0100 to ensure flyingfoxes returning early in the morning are not inadvertently dispersed. Works associated with
 Level 3 actions may continue provided flying-foxes are not at risk of being harmed.
- If impacts at other sites are considered, in OEH's opinion, to be a result of management
 actions under this Plan, assistance will be provided by the proponent to the relevant land
 manager to ameliorate impacts. Details of this assistance are to be developed in
 consultation with OEH.
- Any proposed variations to works detailed in the Plan will be approved, in writing, by OEH before any new works occur.
- OEH may require changes to methods or cessation of management activities at any time.
- Ensure management actions and results are recorded to inform future planning. See the OEH fact sheet on Monitoring, evaluating and reporting.

It is the responsibility of the land manager and contractors to conduct a risk assessment and determine workplace health and safety requirements; however, minimum requirements are provided following.

Human safety

- All personnel to wear protective clothing including long sleeves and pants; additional items
 such as eye protection and a hat are also recommended. People working under the camp
 should wash their clothes daily. Appropriate hygiene practices will be adopted such as
 washing hands with soap and water before eating/smoking.
- All personnel who may come into contact with flying-foxes will be vaccinated against Australian bat lyssavirus with current titre.
- A wash station will be available on site during works along with an anti-viral antiseptic (e.g. Betadine) should someone be bitten or scratched.
- Details of the nearest hospital or doctor who can provide post-exposure prophylaxis will be kept on site.

Post-works

- Reports for Level 1 actions will be provided to OEH annually. Reports for Level 2 and 3
 actions will be submitted to OEH one month after commencement of works and then
 quarterly for the life of the Plan (up to five years) (for all Level 3 actions and in periods
 where works have occurred for Level 2 actions). Each report is to include:
 - o results of pre- and post-work population monitoring
 - o any information on new camps that have formed in the area
 - impacts at other locations that may have resulted from management, and suggested amelioration measures
 - an assessment of how the flying-foxes reacted to the works, with particular detail on the most extreme response and average response, outlining any recommendations for what aspects of the works went well and what aspects did not work well

- o further management actions planned including a schedule of works
- o an assessment of how the community responded to the works, including details on the number and nature of complaints before and after the works
- detail on any compensatory plantings undertaken or required
- expenditure (financial and in-kind costs)
- o Plan evaluation and review (see Section 12).

All Level 2 and 3 Actions

Prior to works

- Residents adjacent to the camp will be individually notified one week prior to on-ground
 works commencing. This will include information on what to do if an injured or orphaned
 flying-fox is observed, a reminder not to participate in or interfere with the program, and
 details on how to report unusual flying-fox behaviour/daytime sightings. Relevant contact
 details will be provided (e.g. Program Coordinator). Resident requests for retention of
 vegetation and other concerns relating to the program will be taken into consideration.
- Where the Plan is being implemented by Council, information will be placed on Council's website along with contact information.
- OEH will be notified at least 48 hours before works commence.
- A protocol, in accordance with the NSW Code of Practice for Injured, Sick and Orphaned
 Flying-foxes (OEH 2012), for flying-fox rescue will be developed including contact details of
 rescue and rehabilitation organisations. This protocol will be made available to all relevant
 staff, residents and volunteers prior to the action commencing. See Appendix 7: Example
 Flying-fox Rescue Protocol for an example protocol.
- A licensed wildlife rehabilitator will be notified prior to beginning works in the event that rescue/care is required.
- Monitoring
- A flying-fox expert (identified in section 13.3) will undertake an on-site population assessment prior to, during works and after works have been completed, including:
 - o number of each species
 - ratio of females in final trimester
 - approximate age of any pups present including whether they are attached or likely to be crèched
 - visual health assessment
 - o mortalities.
- Counts will be done at least:
 - o once immediately prior to works
 - o daily during works
 - immediately following completion
 - o one month following completion
 - o 12 months following completion.

During works

- A flying-fox expert (identified in section 13.3) will attend the site as often as OEH considers
 necessary to monitor flying-fox behaviour and ensure compliance with the Plan and the
 Policy. They must also be able to identify pregnant females, flightless young, individuals in
 poor health and be aware of climatic extremes and food stress events. This person will make
 an assessment of the relevant conditions and advise the supervisor/proponent whether the
 activity can go ahead.
- Deterrents in buffer areas will be assessed by a flying-fox expert so those that may cause inadvertent dispersal (e.g. canopy-mounted sprinklers) are not used during fly-in.
- At least one flying-fox rest day with no active management will be scheduled fortnightly, preferably weekly. Static deterrents (e.g. canopy-mounted sprinklers) may still be used on rest days.

Vegetation Trimming / Removal

- Dead wood and hollows will be retained on site where possible as habitat.
- Vegetation chipping is to be undertaken as far away from roosting flying-foxes as possible (at least 100 metres).

Canopy Vegetation Trimming / Removal

Prior to works

• Trees to be removed or lopped will be clearly marked (e.g. with flagging tape) prior to works commencing, to avoid unintentionally impacting trees to be retained.

During works

- Any tree lopping, trimming or removal is undertaken under the supervision of a suitably
 qualified arborist (minimum qualification of Certificate III in Horticulture (Arboriculture) who
 is a member of an appropriate professional body such as the National Arborists Association).
- Trimming will be in accordance with relevant Australian Standards (e.g. AS4373 Pruning of Amenity Trees), and best practice techniques used to remove vegetation in a way that avoids impacting other fauna and remaining habitat.
- No tree in which a flying-fox is roosting will be trimmed or removed. Works may continue in trees adjacent to roost trees only where a person experienced in flying-fox behaviour assesses that no flying-foxes are at risk of being harmed. A person experienced in flying-fox behaviour is to remain on site to monitor, when canopy trimming/removal is required within 50 metres of roosting flying-foxes.
- While most females are likely to be carrying young (generally September January)
 vegetation removal within 50 metres of the camp will only be done in the evening after flyout, unless otherwise advised by a flying-fox expert.
- Tree removal as part of management will be offset at a ratio of at least 2:1. Where
 threatened vegetation removal is required, the land manager will prepare an Offset Strategy
 to outline a program of restoration works in other locations (in addition to existing
 programs). The strategy will be submitted to OEH for approval at least two months prior to
 commencing works.

Bush Regeneration

- All works will be carried out by suitably qualified and experienced bush regenerators, with at least one supervisor knowledgeable about flying-fox habitat requirements (and how to retain them for Level 1 and 2 actions) and trained in working under a camp.
- Vegetation modification, including weed removal, will not alter the conditions of the site such that it becomes unsuitable flying-fox habitat for Level 1 and 2 actions.
- Weed removal should follow a mosaic pattern, maintaining refuges in the mid- and lower storeys at all times.
- Weed control in the core habitat area will be undertaken using hand tools only (or in the evening after fly-out while crèching young are not present).
- Species selected for revegetation will be consistent with the habitat on site, and in buffer areas or conflict areas should be restricted to small shrubs/under-storey species to reduce the need for further roost tree management in the future.

Appendix 7: Example Flying-fox Rescue Protocol

Development of a flying-fox rescue protocol may be conditioned as part of a threatened species licence issued under the *Biodiversity Conservation Act* 2016. The following may be used as a template, and this may be proactively submitted with your Plan.

Note that a protocol does not negate the requirement to have a licensed rehabilitator present at times specified above. When developing such a protocol you should seek input from the rehabilitator you plan to work with to ensure the protocol aligns with their preferred rescue approach.

Reference documents:

OEH 2012, NSW Code of Practice for Injured, Sick and Orphaned Flying-foxes, Office of Environment and Heritage, Sydney.

OEH 2011b, NSW Code of Practice for Injured, Sick and Orphaned Protected Fauna, Office of Environment and Heritage, Sydney.

Purpose

These work instructions are intended for Australian bat lyssavirus (ABLV)-vaccinated fauna spotter catchers (FSCs) or wildlife rescue personnel on site during dispersal activities to monitor, capture or provide first aid treatment for sick or injured flying-foxes that may require human intervention for their survival. Flying-fox rescue must only be attempted by personnel trained and experienced in flying-fox rescue and handling.

This work instruction provides rescuers with information regarding capture and first aid until a flying-fox is in the specialist care of a veterinarian or person qualified in wildlife rehabilitation.

Requirements

FSC and wildlife rescue personnel involved in flying-fox rescue must:

- be trained and experienced in rescue and handling
- be vaccinated against ABLV (titre levels checked at least once every two years)
- be aware of the hazards and risks of coming into contact with all bats
- utilise appropriate PPE and equipment for capture, transport and treatment of flying-foxes
- undertake a risk assessment before carrying out a rescue do not endanger yourself or others during a rescue
- have the contact details for a local veterinarian or bat rehabilitator who will accept the sick or injured flying-fox.

Human first aid

All bats in Australia should be viewed as potentially infected with ABLV. If bitten or scratched by a bat, immediately wash the wound with soap and water (do not scrub) and continue for at least five minutes, followed by application of an antiseptic with anti-viral action (e.g. Betadine), and immediate medical attention (post-exposure vaccinations may be required). Similarly medical attention should be immediately sought if exposed to an animal's saliva or excreta through the eyes, nose or mouth.

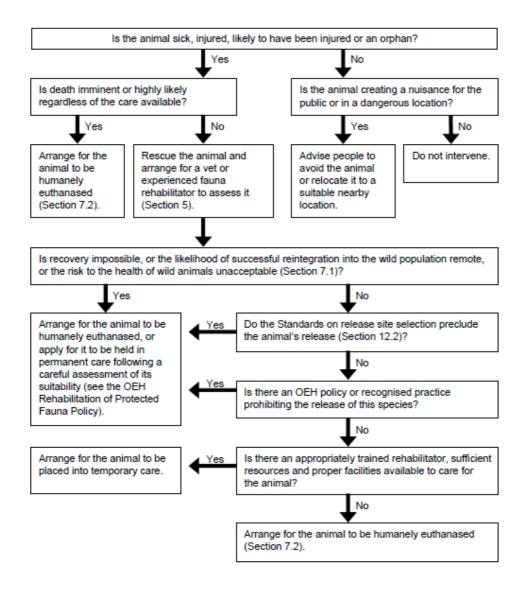
Equipment

- lidded plastic carry basket or 'pet-pack' with bedding (juveniles) / transport container with hanging perch, tall enough for bat to hang without hitting its head (in accordance with Section 5.1 of the NSW Code of Practice for Injured, Sick and Orphaned Flying-foxes (OEH 2012))
- warm water bottle / cold brick
- wraps /towels
- teats for small bottle
- extension pole or broom
- bat first aid kit juice drink/glucose powder, syringes, cloths for wounds, Betadine/saline, dummy for baby bats. FFs only to be offered liquids under advice from a licensed wildlife rehabilitator.

Work instructions

Case assessment

Observe, assess and then determine if/what intervention is required using the decision tree in the NSW Code of Practice for Injured, Sick and Orphaned Protected Fauna (OEH 2011), included overleaf.



Personnel should approach stressed flying-foxes cautiously. If flying-foxes panic or fly this will waste energy; retreat and continue to monitor behaviour.

- 1. Dehydration: Eyes dull or depressed in skull, change to skin elasticity, skin stays pinched, animal cold, wing membranes dry, mouth dry.
- 2. Heat stress: wing fanning, shade seeking, clustering/clumping, salivating, panting, roosting at the base of trees, on the ground, falling from tree.
- 3. Obvious injury: bleeding, broken bones.

Rescue instructions

As per Section 4 of the NSW Code of Practice for Injured, Sick and Orphaned Flying-foxes (OEH 2012):

- i. The objective is to rescue a flying-fox while minimising further stress and injury to the animal.
- ii. Before a rescue attempt, rescuers must assess the risks to the flying-fox from environmental hazards and from capture.
- iii. Rescuers must employ the correct rescue equipment for the condition and location of the flying-fox, and be trained in its use.

Example scenarios

- 1. Bat low in tree:
 - o quickly place towel around bat before it can move away
 - o grab hold of feet, toes may curl over rescuers fingers
 - o place in carry basket / transport container.
- 2. Bat high in tree:
 - o place pole wrapped in towel in front of bat
 - o coax bat onto towel
 - o once on towel, quickly move away from branches and lower to ground
 - once on ground, cover with towel and place into carry basket / transport container.
- 3. A bat caught on barbed wire fence:
 - o two people only one to restrain with towel, while the other untangles
 - o put towels on the wire strands under or around to avoid further entanglement
 - o if the membrane has dried onto wire, syringe or spray water onto wing
 - o use pliers or wire cutter if necessary.

Animal first aid

Physical assessment: Keep animal wrapped and head covered, only expose one part at a time. Examine head. Unwrap one wing and extend. Wrap and extend other wing. Check legs. Examine front and back of body.

Dehydration: Offer water/juice (low acid juice only, e.g. apple/mango) orally with syringe (under supervision/advice from licensed wildlife rehabilitator ONLY).

Heat stress: Reduce temperature in heat exhausted bats by spraying wings with tepid water.

Hypothermia: May be seen in pups separated from mother – keep head covered and warm core body temperature slowly by placing near (not on) warm water bottle covered by towel.

Bleeding: Clean wounds with room temperature saline or diluted Betadine.

Transport to veterinarian / wildlife rehabilitator

See Section 5 of the NSW Code of Practice for Injured, Sick and Orphaned Flying-foxes (OEH 2012) summarised below.

Objective

To transport a flying-fox so as to minimise further stress and injury to the animal.

Standards

- a. The transport container must be tall enough for the flying-fox to hang by its feet without hitting its head on the floor.
- b. The container must be designed, set up and secured to prevent injuries to the flying-fox. The sides of the container must prevent the flying-fox from poking its head or wings out.
- c. The container must be designed to prevent the flying-fox from escaping.
- d. The flying-fox must be allowed to hang by its feet from the top of the container or if it is unable to hang, wrapped in material (e.g. sheet or flannel) and placed in a sling so its feet are higher than its head.
- e. The container must be kept at a temperature which is appropriate for the age and condition of the flying-fox. A range of 25–27°C is appropriate for an adult. A temperature of 28°C is appropriate for an orphan. A cool or warm water bottle may be required.
- f. The container must be ventilated so air can circulate around the flying-fox.
- g. The container must minimise light, noise and vibrations and prevent contact with young children and pets.
- h. During transport, a container holding a flying-fox must have a clearly visible warning label that says 'Warning live bat'.
- i. A flying-fox must not be transported in the back of an uncovered utility vehicle or a car boot that is separate from the main cabin.

Guidelines

- Flying-fox transport should be the sole purpose of the trip and undertaken in the shortest possible time.
- The fauna rehabilitation group's contact details should be written on the transport container in case of an emergency.